

North American Wetlands Conservation Act Progress Report 2010~2011

North American Wetlands Conservation Act Reporting Requirements

This document fulfills the requirements of Sections 10 and 16 of the North American Wetlands Conservation Act of 1989.

Sec. 10. REPORT TO CONGRESS.

The Secretary shall report to the appropriate Committees on the implementation of this Act. The report shall include—
(1) a biennial assessment of—

- (A) the estimated number of acres of wetlands and habitat for waterfowl and other migratory birds that were restored, protected, or enhanced during such two-year period by Federal, State, and local agencies and other entities in the United States, Canada, and Mexico;
- (B) trends in the populations size and distribution of North American migratory birds;
- (C) the status of efforts to establish agreements with nations in the western hemisphere pursuant to section 16; and
- (D) wetlands conservation projects funded under this Act, listed and identified by type, conservation mechanism (such as acquisition, easement, or lease), location, and duration.
- (2) an annual assessment of the status of wetlands conservation projects, including an accounting of expenditures by Federal, State, and other United States entities, and expenditures by Canadian and Mexican sources to carry out these projects.

Sec. 16. OTHER AGREEMENTS.

(a) The Secretary shall undertake with the appropriate officials of nations in the western hemisphere to establish agreements, modeled after the [North American Waterfowl Management] Plan or the [Tripartite] Agreement, for the protection of migratory birds identified in section 13(a)(5) of the Fish and Wildlife Conservation Act of 1980 (16 U.S.C. 2912(a)). When any such agreements are reached, the Secretary shall make recommendations to the appropriate Committees on legislation necessary to implement the agreements.



photo: Greater White-fronted Geese/Gary Kramer, USFWS

Table of Contents

North American Wetlands Conservation Act Reporting Requirements	•	 ٠		•	•	•	•	•	٠	1 1 1
Abbreviations Used in Tables										. 1
United States Projects										. 2
Canadian Projects										. 9
Mexican Projects										. 11
Migratory Bird Trends										. 1 2
International Agreements										. 1 4
United States Conservation Mechanisms										. 1 5
Canadian Conservation Mechanisms										. 2 1
Mexican Conservation Mechanisms										. 2 3
U.S. NAWCA Grant Project Highlights										. 2 4
Federal and Partner Dollars Invested in the United States										. 2 6
Federal and Partner Dollars Invested in Canada										. 3 3
Federal and Partner Dollars Invested in Mexico										. 3 5
Financial Statements										. 3 8
North American Wetlands Conservation Council Membership										. 3 9
Migratory Bird Conservation Commission Membership										.40

Abbreviations Used in Tables

U.S. States/Territories Canadian Provinces AR Arkansas AB Alberta British Columbia AZArizona BCCA California MB Manitoba CO Colorado NB New Brunswick Newfoundland CTConnecticut NF DE Delaware Nova Scotia NS Northwest Territories FL Florida NT GA Georgia ON Ontario Iowa Prince Edward Island IΑ PE ID Idaho QC Ouebec Illinois Saskatchewan ILSK ΙN Indiana YT Yukon Territories KS Kansas Mexican States KY Kentucky LA Louisiana Massachusetts **BCN** MA Baja California Norte Maryland BCS Baja California Sur MD Maine Campeche ME CAM Chihuahua ΜI Michigan **CHIH** Chiapas MN Minnesota CHIS MO Missouri COAH Coahuila Durango MS Mississippi DGO Montana Michoacan MT **MICH** NC North Carolina NAY **Nayarit** ND North Dakota NLNuevo Leon NE Nebraska Q.ROO Ouintana Roo New Hampshire Sinaloa NH SIN NJ New Jersey SLP San Luis Potosi Sonora NM New Mexico SON NY New York TAB Tabasco **Tamaulipas** OR Oregon **TAMPS** Tlaxcala RI Rhode Island TLAX South Carolina Veracruz SC VER SD South Dakota YUC Yucatan TN Tennessee ZAC Zacatecas TXTexas UT Utah Other VA Virginia VT Vermont IBA Important Bird Area WA Washington Joint Venture JV WI Wisconsin NWR National Wildlife Refuge WY Wyoming Wildlife Management Area **WMA** WPA Waterfowl Production Area **Project Type** P Protected Η Habitat Management (e.g.,

restoration and/or enhancement)

Other

O

Project Title		State/ erritory	Protected Acres	Restored Acres	Enhanced Acres	Date Approved
AR - LA - MS Wetlands Conservation I AR - LA - MS Wetlands Conservation II AR River Valley Wetlands Restoration I White & Cache Rivers Wetlands Conservation	Totals	AR,MS AR,LA AR AR	39,833 1,257 0 1,255 42,345	0 0 1,412 10 1,422	80 1,752 0 25 1,857	3/10/10 3/9/11 6/9/10 3/9/11
Sonoran Wetlands Restoration II	Totals	AZ,CA	0 0	862 862	2,382 2,382	9/9/09
Butte & Colusa Basins Wetlands II Coastal Marin Wetlands Restoration II Dos Rios Ranch Goodyear Duck Club Enhancement Grasslands Wetland Enhancement II Grasslands Wetland Enhancement II Grasslands Wetland Restoration & Upland Enhancement Grissom - Wetland Habitat Improvement Klamath Basin Wetlands II Mid - Valley Wetland Habitat I North Sacramento Valley Wetland Habitat IV Northeastern CA Wetlands Habitat I Northeastern CA Wetlands Habitat I Northern Tulare/San Joaquin Basins III Palco Marsh Enhancement Redwood Coast Wetlands San Pablo Bay Tidal Wetlands Habitat Restoratio Save the Bay Tidal Marsh Transition Zone: Ravenswood SF2 Salt Pond Sonoran Wetlands Restoration II Southern San Joaquin Valley Wetland Habitat I Suisun Marsh Managed Wetland Enhancement III		CA C	1,454 27 582 0 0 0 0 0 0 439 257 0 0 0 0 0 0	646 525 175 0 0 15 111 121 2,780 580 0 66 228 422 0 415 3,073 25 862 936 0	5,212 0 0 340 920 753 129 110 8,735 5,693 5,815 420 4,307 4,571 39 1,116 1,984 320 2,382 3,253 10,860	9/9/09 3/9/11 9/15/10 6/9/10 6/9/10 6/10/09 6/9/10 6/10/09 3/9/11 3/10/10 9/9/09 6/10/09 9/15/10 3/10/10 6/10/09 6/9/10 9/9/09 6/10/09
Tulare Basin Wetlands Restoration	Totals	CA	321 3,080	741 11,721	1,592 58,551	3/10/10
Heyborne Conservation Easement North Park Wetland Conservation Partnership Platte River Confluence II Platte River Wetlands Partnership III Purdy Ranch Playa & Native Grasslands Conservation San Luis Valley Rio Grande Initiative II San Luis Valley Rio Grande Initiative III White River Valley Irrigated Ranchlands Conservation	Totals	CO CO,NE CO,WY CO CO CO	700 6,869 1,839 4,548 8,684 1,695 1,875 1,373 27,583	0 0 106 1,501 0 0 0	0 2,910 2,389 893 0 1,150 102 0	6/10/09 9/15/10 3/10/10 3/9/11 6/9/10 9/9/09 3/9/11 6/9/10
Barn Island WMA Expansion	Totals	СТ	71 71	0	0	6/9/10
DE Bayshores Land Protection & Climate Chang Adaptation		DE	664	0	0	9/15/10
Great Cypress Swamp Restoration II	Totals	DE	0 664	1,239 1,239	0 0	6/10/09

Project Title	1	State/ erritory	Protected Acres	Restored Acres	Enhanced Acres	Date Approved
North FL Wetlands Conservation IV St. Johns River Headwaters I St. Johns River Headwaters II West Loxahatchee Slough Restoration	Totals	FL FL FL FL	749 2,282 350 0 3,381	0 0 0 652 652	0 0 0 1,041 1,041	9/9/09 3/10/10 9/15/10 6/10/09
Rayonier - Murff Tract Habitat Conservation II	Totals	GA	6,856 6,856	0 0	0 0	3/10/10
Chichaqua Bottoms Enhancement Des Moines River Valley Wetlands Prairie Lakes Wetland Initiative IV Prairie Lakes Wetland Initiative V Upper IA Prairie Pothole Partnership I Upper IA Prairie Pothole Partnership II	Totals	IA IA IA IA IA	0 2,438 1,586 1,199 885 428 6,536	0 0 0 305 21 38 364	188 889 1,853 2,130 119 296 5,475	6/10/09 9/9/09 3/10/10 9/15/10 9/9/09 3/9/11
Henry's Fork III Middle Snake River Conservation Teton Basin V	Totals	ID ID ID,WY	1,520 841 1,308 3,669	510 900 1,382 2,792	0 1,682 68 1,750	9/15/10 3/10/10 9/9/09
Dekalb County Potholes Otter Lake Sangamon Bay & Treadway Lake Permanent Conservation Easements Wet Meadow Restoration at Hennepin & Hopper Lakes	Totals	IL IL IL	80 40 658 0 778	0 182 0 120 302	0 0 0 0	6/10/09 6/10/09 6/9/10 6/9/10
Field B Habitat Wabash River Habitat Protection	Totals	IN IN	0 3,615 3,615	200 194 394	698 268 966	6/10/09 3/10/10
Slate Creek Wetlands Steele Playas	Totals	KS KS	0 160 160	173 0 173	0 160 160	6/9/10 6/10/09
Ballard County WMA Wetland Enhancement	Totals	KY	70 70	0 0	168 168	6/9/10
AR - LA - MS Wetlands Conservation II Atchafalaya Wetlands Enhancement LA Coastal Wetlands V Pointe - Aux - Chenes - Grand Bayou I Vermilion Bay Coastal Wetlands Restoration West Pontchartrain - Maurepas Swamp IBA Hab	itat	LA,AR LA LA LA LA	1,257 385 1,600 0 0 1,914	0 0 1,440 3,180 7,605 0	1,752 30 0 0 0 25	3/9/11 6/10/09 9/9/09 9/9/09 3/9/11 3/9/11
Conservation Effort MS Delta WMA Wetland Habitat Enhancements Broussard Wetlands Enhancement Gulf Coast Wetlands Restoration & Enhancemen		LA,MS LA,TX LA,TX	4,524 78 0 9,758	25 0 6,772 19,022	4,299 315 50 6,471	3/10/10 6/9/10 9/15/10

Project Title	State/ Territory	Protected Acres	Restored Acres	Enhanced Acres	Date Approved
Beaver Brook/Broad Brook Watersheds Habitat Protection - Northampton	MA	96	0	0	6/10/09
Buzzards Bay: Little River	MA	134	0	0	3/9/11
Buzzards Bay: Lower Weweantic	MA	128	0	0	3/9/11
Buzzards Bay: Mattapoisett River Wetlands	MA	116	0	0	6/9/10
Chelsea Creek Wetlands & Habitat Conservation	MA	16	7	2	3/9/11
Emergent Wetland Restoration at Burrage Pond WM	A MA	101	245	245	6/10/09
Great Marsh Habitat Protection	MA	210	0	0	3/9/11
Sheffield - Egremont Agricultural, Ecological & Scenic Corridor - Wetland Habitat	MA	29	0	0	6/9/10
Upper Great Marsh Tidal Marsh Restoration	MA	0	450	0	6/9/10
Tot	tals	829	702	247	
Blackwater Pools 3 & 5 Wetland Restoration	MD	85	56	0	6/9/10
Tot	tals	85	56	0	
Acadia Archipelago	ME	1,101	0	0	9/15/10
Amherst Community Forest	ME	200	0	0	6/10/09
Central Penjajawoc Property Acquisition	ME	75	0	0	6/9/10
Cobscook Bay - Bold Coast Area II	ME	974	0	0	3/9/11
Grants Meadow III	ME	150	0	0	6/10/09
Great Heath Ecological Reserve Expansion	ME	366	0	0	6/9/10
Heads of the Estuaries Partnership - ME: Habitat Protection I	ME	952	0	0	9/9/09
Hunter Cove - Rangeley Lake	ME	209	0	0	6/9/10
Mason Bay Coastal Conservation Area III - Upper White Creek Salt Marsh	ME	30	0	0	6/9/10
Mason Bay Coastal Wetlands & Waterbird Conservation II	ME	63	0	0	6/10/09
Ocean Point Preserve Project	ME	21	0	0	6/9/10
Piscataquis River/Alder Stream Wetlands	ME	9,428	0	0	9/9/09
Piscataquis River/Alder Stream Wetlands II	ME	6,049	2,193	0	3/9/11
Restoration & Enhancement of Waterbird Nesting Habitat on ME Coast Islands	ME	15	7	4	6/10/09
Smelt Brook Conservation Area	ME	30	0	0	6/9/10
Watkins Crooked River Easement Acquisition	ME	475	0	0	6/10/09
West Grand Lake Community Forest I	ME	13,050	0	0	9/9/09
Tot	tals	33,189	2,200	4	
Headwater Wetlands of the Paw Paw River, MI	MI	59	0	0	6/10/09
Schultz Lake Wetland Enhancement	MI	0	0	38	6/9/10
Southeastern Lake MI Coastal Habitat	MI	978	1,239	506	9/9/09
Tot	tals	1,037	1,239	544	

Project Title	State/ Territory	Protected Acres	Restored Acres	Enhanced Acres	Date Approved
Big Kandi WPA Land Acquisitions Border Prairie Wetlands II	MN MN	60 1,360	0	0 117	6/10/09 9/9/09
Fenmont WMA	MN	1,300	40	0	6/9/10
Glacial Ridge Prairie Landscape Expansion	MN	4,288	470	0	3/9/10
Kirby Addition to Chub Lake WMA Complex	MN	156	0	0	6/10/09
Madrena WMA Addition	MN	160	0	0	6/9/10
MN Prairie Pothole Restoration Partnership	MN	0	40	0	6/10/09
Prairie Storm WPA Addition	MN	78	0	0	6/10/09
Raslynn Waterfowl Complex Addition	MN	88	0	0	6/9/10
Rich Valley Waterfowl Complex Addition	MN	80	0	0	6/9/10
Southern MN Marshes	MN	0	0	1,119	6/10/09
Wild Wings WMA Addition	MN	50	0	0	6/9/10
Wolf Lake WPA	MN	0	0	148	6/9/10
Glaciated Wetlands & Prairies of ND & MN	MN,ND	11,717	0	0	3/9/11
Prairies Without Borders I	MN,ND,SD	3,226	0	0	9/9/09
Prairies Without Borders II	MN,ND,SD	2,630	0	0	9/15/10
	Totals	23,894	550	1,384	
Conservation in the Confluence II	MO	1,181	0	929	9/15/10
Mingo Basin Partnership I	MO	279	1,950	0	9/9/09
	Totals	1,460	1,950	929	
AR - LA - MS Wetlands Conservation I	MS,AR	39,833	0	80	3/10/10
MS Delta WMA Wetland Habitat Enhancements I	,	4,524	25	4,299	3/10/10
Theodore Roosevelt NWR Complex Wetland Hab Restoration	oitat MS	0	450	0	6/9/10
Theodore Roosevelt NWR Complex Wetlands Restoration & Enhancement II	MS	2,752	0	840	9/9/09
	Totals	47,109	475	5,219	
Big Hole Restoration & Protection II	MT	10,158	24	0	9/9/09
Centennial Valley Restoration & Protection II	MT	4,090	125	0	3/10/10
Crazy Woman Bison Ranch Conservation Easeme		2,466	0	0	6/9/10
Lower Yellowstone Wetlands Conservation I	MT	2,780	156	70	3/9/11
Pilster Reservoir/Wetlands Restoration & Enhancement	MT	0	130	0	6/10/09
Rocky Mountain Front Protection III	MT	20,745	0	0	9/15/10
Teller Wetland-Riparian Restoration	MT	0	142	35	6/10/09
	Totals	40,239	577	105	
Carteret County, NC Coastal Initiative	NC Tadala	1,105	0	0	9/15/10
	Totals	1,105	0	0	
Big Oxbow Island Wetland Acquisition I	ND	703	0	0	6/10/09
Big Oxbow Wetland Acquisition II	ND	481	0	0	9/15/10
Chase Lake Area Wetland IX	ND	24,928	255	7,530	9/9/09
Glaciated Wetlands & Prairies of ND & MN	ND,MN	11,717	0	0	3/9/11
MO Coteau Habitat Conservation VIII	ND	16,229	0	0	9/9/09
MO Coteau Habitat Conservation IX	ND	16,138	0	0	9/15/10
ND Great Plains VI	ND	13,954	1,175	276	9/9/09
ND Northern Prairie	ND ND SD	51,214	111	3,928	9/15/10
Prairies Without Borders I	ND,MN,SD	3,226	0	0	9/9/09
Prairies Without Borders II	ND,MN,SD Totals	2,630	0 1 541	0 11,733	9/15/10
	iotais	141,220	1,541	11,/33	

Project Title	т	State/ erritory	Protected Acres	Restored Acres	Enhanced Acres	Date Approved
Lower Platte River Wetlands Conservation Platte River Confluence II Platte River Confluence III Rainwater Basin Phase V	Totals	NE NE,CO NE NE	292 1,839 1,889 265 4,285	517 106 61 679 1,363	4,388 2,389 0 0 6,777	9/9/09 3/10/10 9/15/10 3/10/10
Pawtuckaway River Greenway II Schoodac Brook - Trumbull Pond Land Protection	Totals	NH NH	175 343 518	0 0 0	0 0 0	6/9/10 6/10/09
Cox Hall Creek Wetland Restoration	Totals	NJ	0 0	87 87	200 200	6/9/10
Riparian & Wetlands Restoration In the Jemez Mountains	T 1	NM	0	220	0	6/9/10
:	Totals		0	220	0	
Lake Ontario Watershed & Coastal Wetland Protection I		NY	7,162	0	0	3/9/11
Padanarum Preserve Lake Champlain Wetlands III	Totals	NY NY,VT	513 82,204 89,879	0 344 344	0 0 0	6/10/09 9/9/09
Lake County Closed Basin III South Yamhill River - Turner Bottoms Wetland Restoration & Enhancement		OR OR	0 225	3,747 191	1,520 34	9/9/09 6/10/09
Living Floodplains of Northwest OR & Southwest WA		OR,WA	143	395	664	9/9/09
Living Floodplains of Northwest OR & Southwest WA II		OR	109	376	345	9/15/10
Living Floodplains of Northwest OR & Southwest WA III		OR	400	295	180	3/9/11
Lower Columbia Ecoregion V	Totals	OR,WA	766 1,643	210 5,214	180 2,923	9/9/09
Crandall Swamp	Totals	RI	306 306	0 0	0 0	6/10/09
Ace Basin: Edisto River Corridor IV Ace Basin: Edisto River Corridor V Dewees Island Old House Lagoon Restoration & Enhancement		SC SC SC	3,005 2,220 0	0 0 0	0 0 120	3/10/10 3/9/11 6/9/10
Old Dominion Plantation Wetlands Restoration SC Low Country Wetlands Initiative I Winyah Bay Protection II Winyah Bay Protection III	Totals	SC SC SC SC	0 3,612 5,736 2,166 16,739	0 0 0 0 0	126 4,784 0 0 5,030	6/10/09 9/9/09 9/9/09 9/15/10
Harvey Dunn Grassland Preservation III Harvey Dunn Grassland Preservation IV Prairies Without Borders I Prairies Without Borders II SD Prairie Coteau II		SD SD,MN,ND SD,MN,ND SD,MN,ND SD	1,884 2,397 3,226 2,630 2,688 12,825	0 0 0 0 1,700 1,700	0 0 0 0 20,000 20,000	3/10/10 3/9/11 9/9/09 9/15/10 3/10/10

U.S. North American Wetlands Conservation Act Projects Arrayed by State Acres Protected, Restored, and Enhanced in Fiscal Years 2010-2011

[Section 10(1)(A)]


Project Title	State/ Territory	Protected Acres	Restored Acres	Enhanced Acres	Date Approved
Freeman Tract Acquisition - Shelton Ferry Wetlands Upper Wolf River - Spinolo Tract Acquisition	TN TN	77 154 231	0 0 0	0 0 0	6/10/09 6/9/10
Austin's Woods IV Broussard Wetlands Enhancement Coastal Prairie Wetlands Restoration/Acquisition III Deadwater - Neches River NWR Gulf Coast JV Mottled Duck Conservation Plan IV Gulf Coast Wetlands Restoration & Enhancement III TX Chenier Plain Coastal Refuges - Cade Ranch TX Chenier Plain Wetland Restoration & Enhancement of Private & Public Lands III TX Chenier Plain Wetlands Improvement II Wetlands Restoration & Enhancement of Private &	TX TX,LA TX TX TX TX TX TX TX TX,LA TX TX TX TX	1,113 78 320 2,090 0 1,000 0 0 65	0 0 1,215 0 2,085 6,772 0 325	0 315 3,500 0 1,465 50 0 1,200	9/15/10 6/9/10 9/9/09 9/15/10 6/9/10 9/15/10 3/10/10 3/9/11
Public Lands - TX Gulf Coast VII Wetlands Restoration & Enhancement of Private & Public Lands - TX Gulf Coast VIII	TX	0	1,000	2,025	9/15/10
Tota	ls	4,666	14,117	14,066	
Great Salt Lake Wetlands IV Tota	UT ls	116 116	100 100	12,314 12,314	3/10/10
Chincoteague Flats Wetland Restoration - Chincoteague NWR	VA	0	0	1,161	6/10/09
Lower Rappahannock River IV Southern Tip Ecological Partnership III Tota	VA VA	1,246 772 2,018	0 821 821	0 10 1,171	9/9/09 9/9/09
Lake Champlain Wetlands III Tota	VT,NY	82,204 82,204	344 344	0 0	9/9/09
Chehalis Wildlife Area Expansion Crockett Lake East Wetlands Deer Lagoon Wetlands Ephrata Lake Acquisition Living Floodplains of Northwest OR & Southwest WA	WA WA WA WA WA,OR	76 138 31 560 143	40 0 0 0 395	0 0 0 0 664	6/9/10 6/9/10 6/10/09 6/9/10 9/9/09
Lower Columbia Ecoregion V Samish River Riparian & Wetland Protection II Total	WA,OR WA	766 65 1,779	210 0 645	180 0 844	9/9/09 6/10/09
Glacial Habitat Restoration Area V Leopold/Pine Island IBA Lower Chippewa River Land Acquisition Marsh Road Acquistion & Restoration of the Lower Wolf River Bottom Wildlife Area	WI WI WI	868 80 182 45	459 0 153 45	87 0 0 0	6/9/10 6/10/09 6/10/09 6/9/10
Meadow Valley Flowage Wetland Enhancement II Mukwonago - Fox River Watershed Initiative Northwest WI Wetland & Grassland II Scuppernong River Habitat Area III Southcentral WI Prairie Pothole Initiative V Southeast WI Coastal Habitat Initiative V WI Private Land Wetland Restoration Tota	WI WI WI WI WI WI WI	0 1,631 0 0 1,310 902 0 5,018	0 0 210 100 1,526 369 425 3,286	655 2,522 0 100 818 620 0 4,802	6/9/10 9/15/10 6/9/10 6/10/09 3/9/11 3/9/11 6/9/10

Multistate projects are listed in every state/territory where they occur. All acres are shown in each listing.

U.S. North American Wetlands Conservation Act Projects Arrayed by State Acres Protected, Restored, and Enhanced in Fiscal Years 2010-2011

[Section 10(1)(A)]

Project Title	State/	Protected	Restored	Enhanced	Date
	Territory	Acres	Acres	Acres	Approved
Platte River Wetlands Partnership III Purple Sage Ranch Oxbow Wetland Restoration	WY,CO	4,548	1,501	893	3/9/11
	WY	0	89	0	6/9/10
Teton Basin V	WY,ID Totals	1,308 5,856	1,382 2,972	68 961	9/9/09



Multistate projects are listed in every state/territory where they occur. All acres are shown in each listing. photo: Double-crested Cormorant/Gary Kramer, USFWS

Project Title	Province/ Territory	Protected Acres	Restored Acres	Enhanced Acres	Date Approved
British Columbia Pacific Coast & Canadian Intermountain JV	AB,BC	2,204	0	7,084	6/15/11
Canadian Prairie/Parkland & Western Boreal Habitat Program	AB,BC,MB, NT,SK,YT	227,677	0	43,286	6/9/10
Canadian Prairie/Parkland & Western Boreal Habitat Program	AB,BC,MB, NT,SK,YT	122,951	0	7,411	6/15/11
Haottat i Togram	Totals	352,832	0	57,781	
British Columbia Pacific Coast & Canadian Intermountain JV	BC	2,505	0	7,100	6/9/10
British Columbia Pacific Coast & Canadian Intermountain JV	BC,AB	2,204	0	7,084	6/15/11
British Columbia: Canadian Intermountain & Pacific Coast Wetland-Associated Habitat	BC	239	0	1,867	6/15/11
Canadian Prairie/Parkland & Western Boreal Habitat Program	BC,AB,MB, NT,SK,YT	227,677	0	43,286	6/9/10
Canadian Prairie/Parkland & Western Boreal Habitat Program	BC,AB,MB, NT,SK,YT	122,951	0	7,411	6/15/11
	Totals	355,576	0	66,748	
Canadian Prairie/Parkland & Western Boreal Habitat Program	MB,AB,BC, NT,SK,YT	227,677	0	43,286	6/9/10
Canadian Prairie/Parkland & Western Boreal Habitat Program	MB,AB,BC, NT,SK,YT	122,951	0	7,411	6/15/11
Potholes Plus Program Potholes Plus Project	MB MB	7,200 7,000	0	220 200	6/15/11 6/9/10
	Totals	364,828	0	51,117	0/9/10
Eastern Habitat Joint Venture Wetlands Conservation	NB,NF,NS, ON,PE,QC	7,770	0	4,639	6/9/10
Eastern Habitat Joint Venture Wetlands Conservation	NB,NF,NS, ON,PE,QC	4,931	0	2,665	6/15/11
Quebec & Atlantic: Protecting Wetland & Upla Habitat		2,200	0	0	6/15/11
Havitat	Totals	14,901	0	7,304	
Eastern Habitat Joint Venture Wetlands Conservation	NF,NB,NS, ON,PE,QC	7,770	0	4,639	6/9/10
Eastern Habitat Joint Venture Wetlands Conservation	NF,NB,NS, ON,PE,QC	4,931	0	2,665	6/15/11
Quebec & Atlantic: Protecting Wetland & Upla Habitat		2,200	0	0	6/15/11
	Totals	14,901	0	7,304	
Eastern Habitat Joint Venture Wetlands Conservation	NS,NB,NF, ON,PE,QC	7,770	0	4,639	6/9/10
Eastern Habitat Joint Venture Wetlands Conservation	NS,NB,NF, ON,PE,QC	4,931	0	2,665	6/15/11
Quebec & Atlantic: Protecting Wetland & Upla Habitat		2,200	0	0	6/15/11
11aUltat	Totals	14,901	0	7,304	

Project Title	Province/ Territory	Protected Acres	Restored Acres	Enhanced Acres	Date Approved
Canadian Prairie/Parkland & Western Boreal Habitat Program	NT,AB,BC, MB,SK,YT	227,677	0	43,286	6/9/10
Canadian Prairie/Parkland & Western Boreal Habitat Program	NT,AB,BC	122,951	0	7,411	6/15/11
naonat Piogram	MB,SK,YT Totals	350,628	0	50,697	
Eastern Habitat Joint Venture Wetlands Conservation	ON,NB,NF, NS,PE,QC	7,770	0	4,639	6/9/10
Eastern Habitat Joint Venture Wetlands Conservation	ON,NB,NF, NS,PE,QC	4,931	0	2,665	6/15/11
Conservation	Totals	12,701	0	7,304	
Eastern Habitat Joint Venture Wetlands Conservation Eastern Habitat Joint Venture Wetlands Conservation Quebec & Atlantic: Protecting Wetland & Upland Habitat	PE,NB,NF, NS,ON,QC	7,770	0	4,639	6/9/10
	PE,NB,NF, NS,ON,QC	4,931	0	2,665	6/15/11
		2,200	0	0	6/15/11
Tiuotut	Totals	14,901	0	7,304	
Eastern Habitat Joint Venture Wetlands Conservation	QC,NB,NF, NS,ON,PE	7,770	0	4,639	6/9/10
Eastern Habitat Joint Venture Wetlands Conservation	QC,NB,NF, NS,ON,PE	4,931	0	2,665	6/15/11
Quebec & Atlantic: Protecting Wetland & Upl Habitat		1,450	0	155	6/9/10
Quebec & Atlantic: Protecting Wetland & Upl Habitat	and QC,NB,NF, NS,PE	2,200	0	0	6/15/11
Table 1	Totals	16,351	0	7,459	
Canadian Prairie/Parkland & Western Boreal Habitat Program	SK,AB,BC, MB,NT,YT	227,677	0	43,286	6/9/10
Canadian Prairie/Parkland & Western Boreal Habitat Program	SK,AB,BC, MB,NT,YT	122,951	0	7,411	6/15/11
Thubhat I fogram	Totals	350,628	0	50,697	
Canadian Prairie/Parkland & Western Boreal Habitat Program	YT,AB,BC, MB,NT,SK	227,677	0	43,286	6/9/10
Canadian Prairie/Parkland & Western Boreal Habitat Program	YT,AB,BC, MB,NT,SK	122,951	0	7,411	6/15/11
	Totals	350,628	0	50,697	

Project Title		State	Protected Acres	Restored Acres	Enhanced Acres	Date Approved
Joint Initiative for the Restoration of the Colorado River Delta III	o E	BCN,SON	1,000	882	0	3/10/10
River Detta III	Totals		1,000	882	0	
Conservation of the Pacific Brant Wintering Habi in the Vizcaino Wetlands		BCS	226,314	0	0	3/9/11
Habitat Protection for Migratory Birds in Bahia Magdalena-Almejas Wetland Complex II		BCS	1,134	0	0	3/9/11
Magaalena-Minejas Wedana Complex II	Totals		227,448	0	0	
Protection & Management of Laguna Babicora II	Totals	СНІН	5,930 5,930	0 0	29,652 29,652	3/9/11
Protection, Enhancement & Management at Lagu Santiaguillo	ına	DGO	7,410	1,235	0	3/10/10
Santiagumo	Totals		7,410	1,235	0	
Multi-Institutional Initiative for the Conservation. Management of Lake Cuitzeo	/	MICH	0	0	55,968	3/10/10
Management of Lake Cuitzeo	Totals		0	0	55,968	
Legal Conservation Mechanisms, Planning & Habitat Restoration at Marismas Nacionales		NAY	0	19,760	0	3/10/10
	Totals		0	19,760	0	
Conservation of Priority Wetlands in the Yucatan Peninsula II	Q.	ROO,YUC	988	0	0	3/9/11
rennisula II	Totals		988	0	0	
Protection, Restoration & Management of Critica Anatid Habitat at Ensenada De Pabellones	.1	SIN	2,964	618	0	3/10/10
Anatid Habitat at Ensenada De Pabellones	Totals		2,964	618	0	
Joint Initiative for the Restoration of the Colorado River Delta III	o S	SON,BCN	1,000	882	0	3/10/10
River Delta III	Totals		1,000	882	0	
Hydrology Enhancement for Restoration of Habit	tat,	TAMPS	0	2,621	0	3/10/10
North Branch Laguna Anda La Piedra Land Protection & Restoration in the Rio Bravo		TAMPS	22,230	2,223	0	3/10/10
Delta - Laguna Madre II Protection & Restoration on the Rio Bravo Delta Laguna Madre II	-	TAMPS	12,350	1,235	0	3/9/11
Restoration & Creation of Fresh Water Wetlands		TAMPS	0	721	0	3/9/11
Adjacent to Laguna Madre	Totals		34,580	6,800	0	
Restoration & Alternatives for the Sustainability of	of	VER	49	49	0	3/9/11
the Alvarado Lagoon System	Totals		49	49	0	

Migratory Bird Trends [Section 10(1)(B)]

The U.S. Fish and Wildlife Service, in conjunction with states, the Canadian Wildlife Service, provincial governments, and other partners, conducts breeding-ground surveys annually to estimate the size of duck breeding populations. Specialized surveys track trends in the populations of other harvested migratory species, such as the mourning dove and the American woodcock. We use the North American Breeding Bird Survey, conducted on approximately 2,900 routes in the United States and Canada by thousands of volunteers, to monitor changes in the distribution and abundance of many other migratory bird species that use wetlands and associated habitats.

Wetland numbers and conditions at the time of the breeding-ground survey were excellent in the U.S. prairies, with an estimate for the north-central region of 2.9 million ponds in 2010 and 3.2 million ponds in 2011; the average estimate was 1.6 million ponds from 1974 to 2010. With some exceptions (e.g., fair to poor conditions were observed in the parklands and boreal forests of Alberta), wetland conditions were good to excellent across the entire survey region in 2011. The total estimate for the U.S. and Canadian prairies was 8.1 million ponds in 2011. This estimate was 22 percent above the 2010 estimate of 6.7 million ponds and 62 percent above the long-term average of 5 million ponds.

The estimate of mallard abundance was 9.2 million individuals in 2011, which was 9 percent above the 2010 estimate of 8.4 million individuals and 22 percent above the long-term average of 7.5 million individuals. The gadwall abundance estimate was 3.3 million individuals in 2011, which was similar to the 2010 estimate and 80 percent above the long-term average of 1.8 million individuals. Estimated abundance was 2.1 million individuals for the American wigeon, which was 14 percent below the 2010 estimate of 2.4 million individuals and 20 percent below the long-term average of 2.6 million individuals. In 2011, the estimate of green-winged teal abundance was 2.9 million individuals, 17 percent below the 2010 estimate of 3.5 million individuals, but 47 percent above the long-term average of 2.0 million individuals. Blue-winged teal estimated abundance was 8.9 million individuals in 2011, 41 percent higher than the 2010 estimate of 6.3 million individuals and 91 percent higher than the long-term average of 4.7 million individuals. For northern pintails in 2011, estimated abundance was 4.4 million individuals, which was 26 percent above the 2010 estimate of 3.5 million individuals but similar to the long-term average. The estimate of abundance for the northern shoveler was 4.6 million individuals in 2011, 14 percent above the 2010 estimate of 4.1 million individuals and 98 percent above the long-term average of 2.3 million individuals. Redhead abundance estimate was 1.4 million individuals in 2011, 27 percent above the 2010 estimate of 1.1 million individuals and 106 percent above the long-term average of 0.7 million individuals. The estimated abundance of 0.7 million individuals for the canvasback was similar to that of 2010, but 21 percent above the long-term average of 0.6 million individuals. Estimated abundance for the two scaup species combined was 4.3 million individuals, which was similar to that of 2010, but 15 percent below the long-term average of 5.1 million individuals. Excluding scoters, eiders, long-tailed ducks, mergansers, and wood ducks, the estimate of total abundance for ducks was 45.6 million individuals in 2011, an 11 percent increase over the 2010 estimate of 40.9 million individuals, and 35 percent higher than the long-term average of 33.8 million individuals.

Primary abundance estimates decreased by 10 percent for seven and increased by 10 percent for ten goose populations in 2010-2011.

Populations of Mississippi Flyway giant, Atlantic and Aleutian Canada geese; western Arctic/Wrangel Island snow geese, and Pacific white-fronted geese all showed positive ten-year trends. Abundance estimates for tundra swan western population showed no trend, but the eastern population showed a negative ten-year trend. The dusky Canada goose population remains a concern, with a trend averaging 3 percent/year; however, the 2011 spring population estimate of 11,800 dusky Canada goose was 24 percent higher than the 2010 estimate of 9,500 individuals. Aleutian Canada geese, which were listed as endangered in 1967, increased an average of 3 percent per year; the estimate for 2011 is well above the 1996 estimate of 20,700 individuals. Estimates of the mid-continent white-fronted geese population increased by 22 percent from 583,200 individuals in 2010 to 709,800 individuals in 2011. Some goose populations (e.g., temperate-nesting Canada geese, greater and lesser snow geese, and Ross's geese) continued to be overabundant in 2010-2011.

The mourning dove call-count survey has been running for 46 years in the Eastern, Central, and Western Management Units (EMU, CMU, and WMU). From 1966–2011, there was a trend of 0.4 percent/year for the number of



photo: Blue-winged Teal/Gary Kramer, USFWS

doves heard per route in hunting states of the EMU. However, during the same period, there was a trend of 1.1 percent per year for the number of doves heard per route in non-hunting states and for the number of doves seen per route in hunting and non-hunting states of the EMU. The survey data also showed long-term negative trends for the number of doves heard per route and the number of doves seen per route in the CMU (heard 0.8 percent, seen 1.4 percent) and WMU (heard 0.3 percent, seen 1.5 percent). Two-year and ten-year trends were highly variable for doves heard and seen in hunting and non-hunting states of the EMU. Negative trends were detected for doves heard in 2010-2011 (5.9 percent) and 2002-2011 (1.2 percent) in the CMU; but the evidence for two-year and 10-year trends for doves seen was inconclusive. A 10-year trend of 2.3 percent was detected for doves heard in the WMU, but there was inconclusive evidence for the two-year trend of doves heard and for the two-year and 10-year trends of doves seen in this management unit.

In 2010 and 2011, breeding population indices derived through the American Woodcock Singing-Ground Survey did not change in the Eastern and Central Management Regions. There was no trend for woodcocks heard in the Eastern and Central Management regions in 2001-2011. However, both management regions showed trends of about 1 percent per year in 1968-



2011. The 2010 woodcock recruitment index for the U.S. portion of the Eastern Management Region was 1.2 percent higher than the 2009 index, but was 10.2 percent below the long-term average. In 2010, the recruitment index of the U.S. portion of the Central Management Region was 30.2 percent higher than the 2009 index, but still 2.1 percent lower than the long-term regional index.

Trends of other migratory bird species varied widely. Of all species groups, grassland birds have exhibited the most consistent negative trends since the late 1960s. Presently, 48 percent of grassland nesting species are of conservation concern, including four endangered populations. Negative population trends have been associated with the extensive loss and degradation of grassland habitats mostly because of conversion to agriculture. Restoration of native grasses and planting of dense-nesting cover under the North American Waterfowl Management Plan, funded through the North American Wetlands Conservation Act, has produced positive effects on the density of breeding birds and their reproductive success in the Prairie Pothole Region. These and other programs, such as the Conservation Reserve Program and Partners in Flight, are of critical importance for species of conservation concern.

About 21 percent of wetland/open-water-dependent migratory bird species showed increasing and about 16 percent showed decreasing long-term population trends. However, data from the North American Breeding Bird Survey are scant for many of these species, and conclusions about trends should be viewed with caution.

Throughout North America there were significant decreasing trends for about 39 percent of species breeding in successional or scrub habitats; while about 29 percent of species breeding in woodland habitats showed significant increasing trends in 1966-2009. However, 37 species that breed in woodland habitats exhibited significant long-term decreasing population trends. Populations of about 67 percent of species breeding in urban habitats have significantly decreased since 1966, while about 33 percent of urbannesting species have significantly increased across North America.

The above species groups contain short-distance migrants and Neotropical migrants. Short-distance migrants breed and winter north of the U.S.-Mexico border, while Neotropical migrants winter south of the border. In certain areas where the number of short-distance migrant species is highest, such as the northeast United States, Great Lakes states, and the Canadian prairie, negative population trends predominate for this group. In all, about 42 percent of these species exhibited significant decreasing trends. Regional population trends of Neotropical migrants are complex and patterns are difficult to discern. Yet 41 percent of Neotropical migrant species have shown significant negative trends since the late 1960s.

For many species, the extent to which population trends are driven by the destruction and degradation of wintering habitats south of the United States is unknown. However, experts believe habitat loss south of the U.S. border is contributing to the decline of some of these species. International cooperation is needed to assure the conservation of habitats used by migratory birds throughout their annual cycles. Through continental programs such as the North American Waterfowl Management Plan and North American Wetlands Conservation Act grant program, we can foster international cooperation for the conservation of migratory birds and their habitats.

photo: Mourning Dove/Gary Kramer, USFWS

International Agreements [Section 10(1)(C)]

No progress has been made to establish additional agreements with other nations in the Western Hemisphere for the protection of Migratory Birds.



photo: photo: Snowy Egret/Gary Kramer, USFWS

Project Title	State	Project Type	Conservation Mechanisms	Acres	Years Duration	Date Approved
AR - LA - MS Wetlands Conservation I	AR,MS	Р,Н,О	Easement Fee Title	37,624 2,209	Perpetuity Perpetuity	3/10/10
AR - LA - MS Wetlands Conservation II White & Cache Rivers Wetlands Conservation	AR,LA AR	P,H,O P,H	Easement Easement Fee Title	1,257 818 437	Perpetuity Perpetuity Perpetuity	3/9/11 3/9/11
Butte & Colusa Basins Wetlands II Coastal Marin Wetlands Restoration II Dos Rios Ranch Mid - Valley Wetland Habitat I North Sacramento Valley Wetland Habitat IV Tulare Basin Wetlands Restoration	CA CA CA CA CA	P,H,O P,H,O P,H P,H,O P,H,O P,H,O	Easement Fee Title Fee Title Easement Fee Title Fee Title	1,454 27 582 439 257 321	Perpetuity Perpetuity Perpetuity Perpetuity Perpetuity Perpetuity	9/9/09 3/9/11 9/15/10 3/10/10 9/9/09 3/10/10
Heyborne Conservation Easement North Park Wetland Conservation Partnership Platte River Confluence II	CO CO CO,NE	P,O P,H,O P,H,O	Easement Easement Easement Fee Title	700 6,869 1,727 112	Perpetuity Perpetuity Perpetuity Perpetuity	6/10/09 9/15/10 3/10/10
Platte River Wetlands Partnership III Purdy Ranch Playa & Native Grasslands Conservation	CO,WY CO	P,H,O P	Easement Easement	4,548 8,684	Perpetuity Perpetuity	3/9/11 6/9/10
San Luis Valley Rio Grande Initiative II San Luis Valley Rio Grande Initiative III White River Valley Irrigated Ranchlands Conservation	CO CO	P,H,O P,H,O P	Easement Easement Easement	1,695 1,875 1,373	Perpetuity Perpetuity Perpetuity	9/9/09 3/9/11 6/9/10
Barn Island WMA Expansion	CT	P,O	Fee Title	71	Perpetuity	6/9/10
DE Bayshores Land Protection & Climate Change Adaptation	DE	P	Easement	664	Perpetuity	9/15/10
North FL Wetlands Conservation IV St. Johns River Headwaters I	FL FL	P P	Fee Title Easement Fee Title	749 1,825 457	Perpetuity Perpetuity Perpetuity	9/9/09 3/10/10
St. Johns River Headwaters II	FL	P	Easement	350	Perpetuity	9/15/10
Rayonier - Murff Tract Habitat Conservation II	GA	P	Fee Title	6,856	Perpetuity	3/10/10
Des Moines River Valley Wetlands Prairie Lakes Wetland Initiative IV Prairie Lakes Wetland Initiative V Upper IA Prairie Pothole Partnership I Upper IA Prairie Pothole Partnership II	IA IA IA IA	P,H P,H,O P,H P,H,O P,H,O	Fee Title Fee Title Fee Title Fee Title Fee Title	2,438 1,586 1,199 885 428	Perpetuity Perpetuity Perpetuity Perpetuity Perpetuity	9/9/09 3/10/10 9/15/10 9/9/09 3/9/11
Henry's Fork III Middle Snake River Conservation	ID ID	P,H,O P,H,O	Easement Easement Fee Title	1,520 479 362	Perpetuity Perpetuity Perpetuity	9/15/10 3/10/10
Teton Basin V	ID,WY	Р,Н,О	Easement	1,308	Perpetuity	9/9/09
Dekalb County Potholes Otter Lake Sangamon Bay & Treadway Lake Permanent Conservation Easements	IL IL IL	P,O P,H,O P,O	Fee Title Fee Title Easement	80 40 658	Perpetuity Perpetuity Perpetuity	6/10/09 6/10/09 6/9/10
Wabash River Habitat Protection	IN	Р,Н,О	Fee Title	3,615	Perpetuity	3/10/10
Steele Playas	KS	Р,Н,О	Fee Title	160	Perpetuity	6/10/09


Project Title	State	Project Type	Conservation Mechanisms	Acres	<i>Y</i> ears Duration	Date Approved
Ballard County WMA Wetland Enhancement	KY	Р,Н,О	Easement	70	Perpetuity	6/9/10
AR - LA - MS Wetlands Conservation II	LA,AR	Р,Н,О	Easement	1,257	Perpetuity	3/9/11
Atchafalaya Wetlands Enhancement	LA	P,H,O	Easement	385	Perpetuity	6/10/09
Broussard Wetlands Enhancement	LA,TX	P,H,O	Fee Title	78	Perpetuity	6/9/10
LA Coastal Wetlands V	LA	P,H,O	Easement	1,600	Perpetuity	9/9/09
MS Delta WMA Wetland Habitat Enhancements II	LA,MS	P,H,O	Easement	4,524	Perpetuity	3/10/10
West Pontchartrain - Maurepas Swamp IBA Habitat Conservation Effort	LA	Р,Н	Easement Fee Title	82 1,832	Perpetuity Perpetuity	3/9/11
Beaver Brook/Broad Brook Watersheds Habitat Protection - Northampton	MA	P	Fee Title	96	Perpetuity	6/10/09
Buzzards Bay: Mattapoisett River Wetlands	MA	P	Fee Title	116	Perpetuity	6/9/10
Buzzards Bay: Little River	MA	P,O	Easement	47	Perpetuity	3/9/11
•		,	Fee Title	86	Perpetuity	
Buzzards Bay: Lower Weweantic	MA	P,O	Easement	68	Perpetuity	3/9/11
•			Fee Title	61	Perpetuity	
Chelsea Creek Wetlands & Habitat Conservation	MA	P,H	Fee Title	16	Perpetuity	3/9/11
Emergent Wetland Restoration at Burrage Pond WMA	MA	P,H,O	Easement	101	Perpetuity	6/10/09
Great Marsh Habitat Protection	MA	P	Fee Title	210	Perpetuity	3/9/11
Sheffield - Egremont Agricultural, Ecological &	MA	P	Easement	20	Perpetuity	6/9/10
Scenic Corridor - Wetland Habitat			Fee Title	9	Perpetuity	
Blackwater Pools 3 & 5 Wetland Restoration	MD	Р,Н,О	Easement	85	Perpetuity	6/9/10
Acadia Archipelago	ME	P	Easement Fee Title	483 618	Perpetuity Perpetuity	9/15/10
Amherst Community Forest	ME	P,O	Easement	200	Perpetuity	6/10/09
Central Penjajawoc Property Acquisition	ME	P	Easement	15	Perpetuity	6/9/10
			Fee Title	60	Perpetuity	
Cobscook Bay - Bold Coast Area II	ME	P,O	Easement	237	Perpetuity	3/9/11
.,		, -	Fee Title	737	Perpetuity	
Grants Meadow III	ME	P	Fee Title	150	Perpetuity	6/10/09
Great Heath Ecological Reserve Expansion	ME	P,O	Fee Title	366	Perpetuity	6/9/10
Heads of the Estuaries Partnership - ME: Habitat	ME	P	Easement	605	Perpetuity	9/9/09
Protection I			Fee Title	347	Perpetuity	
Hunter Cove - Rangeley Lake	ME	P	Fee Title	209	Perpetuity	6/9/10
Mason Bay Coastal Conservation Area III - Upper White Creek Salt Marsh	ME	P,O	Fee Title	30	Perpetuity	6/9/10
Mason Bay Coastal Wetlands & Waterbird Conservation II	ME	P,O	Fee Title	63	Perpetuity	6/10/09
Ocean Point Preserve Project	ME	P,O	Fee Title	21	Perpetuity	6/9/10
Piscataquis River/Alder Stream Wetlands	ME	P	Easement	6,643	Perpetuity	9/9/09
•			Fee Title	2,785	Perpetuity	
Piscataquis River/Alder Stream Wetlands II	ME	P,O	Easement	3,856	Perpetuity	3/9/11
			Fee Title	2,193	Perpetuity	
Restoration & Enhancement of Waterbird Nesting Habitat on ME Coast Islands	ME	Р,Н,О	Fee Title	15	Perpetuity	6/10/09
Smelt Brook Conservation Area	ME	P,O	Fee Title	30	Perpetuity	6/9/10
Watkins Crooked River Easement Acquisition	ME	P,O	Easement	475	Perpetuity	6/10/09
West Grand Lake Community Forest Î	ME	P,O	Easement	13,050	Perpetuity	9/9/09

Project Title	State	Project Type	Conservation Mechanisms	Acres	Years Duration	Date Approved
Headwater Wetlands of the Paw Paw River, MI	MI	P,O	Easement Fee Title	20 39	Perpetuity Perpetuity	6/10/09
Southeastern Lake MI Coastal Habitat	MI	Р,Н,О	Easement Fee Title	173 805	Perpetuity Perpetuity	9/9/09
Big Kandi WPA Land Acquisitions Border Prairie Wetlands II	MN MN	P,O P,H,O	Fee Title Easement Fee Title	60 381 979	Perpetuity Perpetuity Perpetuity	6/10/09 9/9/09
Kirby Addition to Chub Lake WMA Complex Glacial Ridge Prairie Landscape Expansion	MN MN	P,O P,H	Fee Title Easement Fee Title	156 75 4,213	Perpetuity Perpetuity Perpetuity	6/10/09 3/9/11
Glaciated Wetlands & Prairies of ND & MN	MN,ND	P,O	Easement Fee Title	6,365 5,352	Perpetuity Perpetuity	3/9/11
Madrena WMA Addition Prairie Storm WPA Addition Prairies Without Borders I	MN MN MN,ND,SD	P,O P,O P,O	Fee Title Fee Title Easement	160 78 2,527	Perpetuity Perpetuity Perpetuity	6/9/10 6/10/09 9/9/09
Prairies Without Borders II	MN,ND,SD	P,O	Fee Title Easement Fee Title	699 2,375 255	Perpetuity Perpetuity Perpetuity	9/15/10
Raslynn Waterfowl Complex Addition Rich Valley Waterfowl Complex Addition Wild Wings WMA Addition	MN MN MN	P,O P,O P,O	Fee Title Fee Title Fee Title	88 80 50	Perpetuity Perpetuity Perpetuity	6/9/10 6/9/10 6/9/10
Conservation in the Confluence II Mingo Basin Partnership I	MO MO	P,H,O P,H	Easement Easement	1,181 279	Perpetuity Perpetuity	9/15/10 9/9/09
AR - LA - MS Wetlands Conservation I	MS,AR	Р,Н,О	Easement Fee Title	37,624 2,209	Perpetuity Perpetuity	3/10/10
MS Delta WMA Wetland Habitat Enhancements II Theodore Roosevelt NWR Complex Wetlands Restoration & Enhancement II	MS,LA MS	P,H,O P,H,O	Easement Easement Fee Title	4,524 1,952 800	Perpetuity Perpetuity Perpetuity	3/10/10 9/9/09
Big Hole Restoration & Protection II Centennial Valley Restoration & Protection II	MT MT	P,H,O P,H	Easement Easement Fee Title	10,158 3,040 1,050	Perpetuity Perpetuity Perpetuity	9/9/09 3/10/10
Crazy Woman Bison Ranch Conservation Easement Lower Yellowstone Wetlands Conservation I	MT	P P,H,O	Easement Easement Fee Title	2,466 450 2,330	Perpetuity Perpetuity Perpetuity	6/9/10 3/9/11
Rocky Mountain Front Protection Project III	MT	P	Easement	20,745	Perpetuity	9/15/10
Carteret County, NC Coastal Initiative	NC	P,O	Easement Fee Title	1,035 70	Perpetuity Perpetuity	9/15/10

Project Title	State	Project Type	Conservation Mechanisms	Acres	<i>Y</i> ears Duration	Date Approved
Big Oxbow Island Wetland Acquisition I	ND	P	Fee Title	703	Perpetuity	6/10/09
Big Oxbow Wetland Acquisition II	ND	P,O	Fee Title	481	Perpetuity	9/15/10
Chase Lake Area Wetland IX	ND	P,H,O	Easement	5,027	Perpetuity	9/9/09
			Lease	19,901	< 10 Years	
Glaciated Wetlands & Prairies of ND & MN	ND,MN	P,O	Easement	6,365	Perpetuity	3/9/11
			Fee Title	5,352	Perpetuity	
MO Coteau Habitat Conservation VIII	ND	P,O	Easement	8,712	Perpetuity	9/9/09
			Lease	7,517	< 10 Years	
MO Coteau Habitat Conservation IX	ND	P,O	Easement	8,503	Perpetuity	9/15/10
			Lease	7,635	< 10 Years	
ND Great Plains VI	ND	P,H,O	Easement	1,090	Perpetuity	9/9/09
			Lease	12,864	< 10 Years	
ND Northern Prairie	ND	P,H,O	Easement	2,156	Perpetuity	9/15/10
			Lease	49,058	< 10 Years	
Prairies Without Borders I	ND,MN,SD	P,O	Easement	2,527	Perpetuity	9/9/09
Desiries Wides A Desident H	ND MALCD	D.O.	Fee Title	699	Perpetuity	0/15/10
Prairies Without Borders II	ND,MN,SD	P,O	Easement	2,375	Perpetuity	9/15/10
			Fee Title	255	Perpetuity	
Lower Platte River Wetlands Conservation	NE	Р,Н,О	Easement	70	Perpetuity	9/9/09
Lower Flatte Kiver Wetlands Conservation	NE	1,11,0	Fee Title	222	Perpetuity	9/9/09
Platte River Confluence II	NE,CO	Р,Н,О	Easement	1,727	Perpetuity	3/10/10
Platte River Confluence III	NE NE	P,H,O	Easement	1,539	Perpetuity	9/15/10
That terror community in	T\L	1,11,0	Fee Title	350	Perpetuity	3/13/10
Rainwater Basin V	NE	P,H,O	Fee Title	240	Perpetuity	3/10/10
		-,,-	Lease	25	10 - 25 Years	0, 20, 20
Pawtuckaway River Greenway II	NH	P	Fee Title	175	Perpetuity	6/9/10
Schoodac Brook - Trumbull Pond Land Protection	NH	P,O	Easement	343	Perpetuity	6/10/09
Lake Champlain Wetlands III	NY,VT	P,O	Easement	68,920	Perpetuity	9/9/09
			Fee Title	13,284	Perpetuity	
Lake Ontario Watershed & Coastal Wetland	NY	P,O	Fee Title	7,162	Perpetuity	3/9/11
Protection I			n m: 1	-10		614.010.0
Padanarum Preserve	NY	P	Fee Title	513	Perpetuity	6/10/09
Living Floodplains of Northwest OR & Southwest	OR,WA	P,H,O	Fee Title	143	Perpetuity	9/9/09
WA	OR, WH	1,11,0	1 cc 11tic	173	respectancy	212102
Living Floodplains of Northwest OR & Southwest WA II	OR	Р,Н,О	Fee Title	109	Perpetuity	9/15/10
Living Floodplains of Northwest OR & Southwest	OR	Р,Н,О	Fee Title	400	Perpetuity	3/9/11
WA III Lower Columbia Ecoregion V	OR,WA	Р,Н,О	Fee Title	766	Perpetuity	9/9/09
South Yamhill River - Turner Bottoms Wetland	OR, WA	Р,П,О Р,Н	Easement	225	Perpetuity	6/10/09
Restoration & Enhancement	OK	1,11	Lascillent	443	respectanty	0/10/09
restolation & Liminochiont						
Crandall Swamp	RI	P	Fee Title	306	Perpetuity	6/10/09

Project Title	State	Project Type	Conservation Mechanisms	Acres	<i>Y</i> ears Duration	Date Approved
Ace Basin: Edisto River Corridor IV	SC	P,O	Easement Fee Title	2,677 328	Perpetuity	3/10/10
Ace Basin: Edisto River Corridor V	SC	Р,О	Easement Fee Title	2,008 212	Perpetuity Perpetuity Perpetuity	3/9/11
SC Low Country Wetlands Initiative I Winyah Bay Protection II	SC SC	P,H,O P	Easement Easement Fee Title Lease	3,612 3,483 442 1,811	Perpetuity Perpetuity Perpetuity Perpetuity 26 - 99 Years	9/9/09 9/9/09
Winyah Bay Protection III	SC	P,O	Easement Fee Title	1,701 465	Perpetuity Perpetuity	9/15/10
Harvey Dunn Grassland Preservation III	SD	P,O	Easement Fee Title	1,133 751	Perpetuity Perpetuity	3/10/10
Harvey Dunn Grassland Preservation IV	SD	P,O	Easement Fee Title	1,414 983	Perpetuity Perpetuity	3/9/11
Prairies Without Borders I	SD,MN,ND	P,O	Easement Fee Title	2,527 699	Perpetuity Perpetuity	9/9/09
Prairies Without Borders II	SD,MN,ND	P,O	Easement Fee Title	2,375 255	Perpetuity Perpetuity	9/15/10
SD Prairie Coteau II	SD	Р,Н,О	Easement Fee Title	1,850 838	Perpetuity Perpetuity	3/10/10
Freeman Tract Acquisition - Shelton Ferry Wetlands Upper Wolf River - Spinolo Tract Acquisition	TN TN	P P	Fee Title Fee Title	77 154	Perpetuity Perpetuity	6/10/09 6/9/10
Austin's Woods IV	TX	P	Easement Fee Title	48 1,065	Perpetuity Perpetuity	9/15/10
Broussard Wetlands Enhancement Coastal Prairie Wetlands Restoration/Acquisition III Deadwater - Neches River NWR	TX	P,H,O P,H P	Fee Title Fee Title Fee Title	78 320 2,090	Perpetuity Perpetuity Perpetuity	6/9/10 9/9/09 9/15/10
TX Chenier Plain Coastal Refuges - Cade Ranch Wetlands Restoration & Enhancement of Private & Public Lands - TX Gulf Coast VII	TX TX	P,O P,H,O	Fee Title Easement	1,000 65	Perpetuity Perpetuity	3/10/10 3/10/10
Great Salt Lake Wetlands IV	UT	Р,Н,О	Fee Title	116	Perpetuity	3/10/10
Lower Rappahannock River IV	VA	P	Easement Fee Title	1,068 178	Perpetuity Perpetuity	9/9/09
Southern Tip Ecological Partnership III	VA	Р,Н,О	Easement Fee Title	762 10	Perpetuity Perpetuity	9/9/09
Lake Champlain Wetlands III	VT,NY	P,O	Easement Fee Title	68,920 13,284	Perpetuity Perpetuity	9/9/09
Chehalis Wildlife Area Expansion Crockett Lake East Wetlands Deer Lagoon Wetlands Ephrata Lake Acquisition Living Floodplains of Northwest OR & Southwest	WA WA WA WA,OR	P,H,O P P P,O P,H,O	Fee Title Fee Title Easement Fee Title Fee Title	76 138 31 560 143	Perpetuity Perpetuity Perpetuity Perpetuity Perpetuity	6/9/10 6/9/10 6/10/09 6/9/10 9/9/09
WA Lower Columbia Ecoregion V Samish River Riparian & Wetland Protection II	WA,OR WA	P,H,O P,O	Fee Title Fee Title	766 65	Perpetuity Perpetuity	9/9/09 6/10/09

Project Title	State	Project Type	Conservation Mechanisms	Acres	<i>Y</i> ears Duration	Date Approved
Glacial Habitat Restoration Area V	WI	Р,Н,О	Easement Fee Title	200 668	Perpetuity Perpetuity	6/9/10
Marsh Road Acquistion & Restoration of the Lower Wolf River Bottom Wildlife Area	WI	Р,Н,О	Fee Title	45	Perpetuity	6/9/10
Mukwonago - Fox River Watershed Initiative	WI	P,H,O	Fee Title	1,631	Perpetuity	9/15/10
Leopold/Pine Island IBA	WI	P	Fee Title	80	Perpetuity	6/10/09
Lower Chippewa River Land Acquisition	WI	P,H	Fee Title	182	Perpetuity	6/10/09
Southeast WI Coastal Habitat Initiative V	WI	P,H,O	Easement	30	Perpetuity	3/9/11
			Fee Title	872	Perpetuity	
Southcentral WI Prairie Pothole Initiative V	WI	P,H,O	Easement	13	Perpetuity	3/9/11
			Fee Title	1,297	Perpetuity	
Platte River Wetlands Partnership III	WY,CO	Р,Н,О	Easement	4,548	Perpetuity	3/9/11
Teton Basin V	WY,ID	P,H,O	Easement	1,308	Perpetuity	9/9/09



Multistate projects are listed in every state/territory where they occur. All acres are shown in each listing. photo: Lesser Scaup/Gary Kramer, USFWS

Project Title	Province/ Territory	Project Type	Conservation Mechanisms	Acres	<i>Y</i> ears Duration <i>A</i>	Date Approved
British Columbia Pacific Coast & Canadian Intermountain JV	AB,BC	Р,Н,О	Agreements Fee Title	2,004 200	20 - 30 Years Perpetuity	6/15/11
Canadian Prairie/Parkland & Western Boreal Habitat Program	AB,BC,MB, NT,SK,YT	Р,Н,О	Agreements Fee Title		10 - 50 Years Perpetuity	6/9/10
Canadian Prairie/Parkland & Western Boreal Habitat Program	AB,BC,MB, NT,SK,YT	Р,Н,О		121,745 1,206	10 - 50 Years Perpetuity	6/15/11
British Columbia Pacific Coast & Canadian Intermountain JV	BC	Р,Н,О	Agreements Fee Title	2,230 275	20 - 30 Years Perpetuity	6/9/10
British Columbia Pacific Coast & Canadian Intermountain JV	BC,AB	Р,Н,О	Agreements Fee Title	2,004 200	20 - 30 Years Perpetuity	6/15/11
British Columbia: Canadian Intermountain & Pacific Coast Wetland-Associated Habitat	BC	Р,Н,О	Fee Title	239	Perpetuity	6/15/11
Canadian Prairie/Parkland & Western Boreal Habitat Program	BC,AB,MB, NT,SK,YT	Р,Н,О	Agreements Fee Title	206,173 21,504	10 - 50 Years Perpetuity	6/9/10
Canadian Prairie/Parkland & Western Boreal Habitat Program	BC,AB,MB, NT,SK,YT	Р,Н,О		121,745 1,206	10 - 50 Years Perpetuity	6/15/11
Canadian Prairie/Parkland & Western Boreal Habitat Program	MB,AB,BC, NT,SK,YT	Р,Н,О	Agreements Fee Title	206,173 21,504	10 - 50 Years Perpetuity	6/9/10
Canadian Prairie/Parkland & Western Boreal Habitat Program	MB,AB,BC, NT,SK,YT	Р,Н,О		121,745 1,206	10 - 50 Years Perpetuity	6/15/11
Potholes Plus Program Potholes Plus Project	MB MB	P,H,O P,H,O	Easement Easement	7,200 7,000	Perpetuity Perpetuity	6/15/11 6/9/10
Eastern Habitat Joint Venture Wetlands Conservation	NB,NF,NS, ON,PE,QC	Р,Н,О	Agreements Fee Title	3,300 4,470	10 - 30 Years Perpetuity	6/9/10
Eastern Habitat Joint Venture Wetlands Conservation	NB,NF,NS, ON,PE,QC	Р,Н,О	Agreements Fee Title	2,300 2,631	10 - 30 Years Perpetuity	6/15/11
Quebec & Atlantic: Protecting Wetland & Upland Habitat	NB,NF,NS, PE,QC	Р,Н,О	Fee Title	2,200	Perpetuity	6/15/11
Eastern Habitat Joint Venture Wetlands Conservation	NF,NB,NS, ON,PE,QC	Р,Н,О	Agreements Fee Title	3,300 4,470	10 - 30 Years Perpetuity	6/9/10
Eastern Habitat Joint Venture Wetlands Conservation	NF,NB,NS, ON,PE,QC	Р,Н,О	Agreements Fee Title	2,300 2,631	10 - 30 Years Perpetuity	6/15/11
Quebec & Atlantic: Protecting Wetland & Upland Habitat	NF,NB,NS, PE,QC	Р,Н,О	Fee Title	2,200	Perpetuity	6/15/11
Eastern Habitat Joint Venture Wetlands Conservation	NS,NB,NF, ON,PE,QC	Р,Н,О	Agreements Fee Title	3,300 4,470	10 - 30 Years Perpetuity	6/9/10
Eastern Habitat Joint Venture Wetlands Conservation	NS,NB,NF, ON,PE,QC	Р,Н,О	Agreements Fee Title	2,300 2,631	10 - 30 Years Perpetuity	6/15/11
Quebec & Atlantic: Protecting Wetland & Upland Habitat	NS,NB,NF, PE,QC	Р,Н,О	Fee Title	2,200	Perpetuity	6/15/11
Canadian Prairie/Parkland & Western Boreal Habitat Program	NT,AB,BC, MB,SK,YT	Р,Н,О	Agreements Fee Title	206,173 21,504	10 - 50 Years Perpetuity	6/9/10
Canadian Prairie/Parkland & Western Boreal Habitat Program	NT,AB,BC, MB,SK,YT	Р,Н,О	Agreements Fee Title	121,745 1,206	10 - 50 Years Perpetuity	6/15/11
Eastern Habitat Joint Venture Wetlands Conservation	ON,NB,NF, NS,PE,QC	Р,Н,О	Agreements Fee Title	3,300 4,470	10 - 30 Years Perpetuity	6/9/10
Eastern Habitat Joint Venture Wetlands Conservation	ON,NB,NF, NS,PE,QC	Р,Н,О	Agreements Fee Title	2,300 2,631	10 - 30 Years Perpetuity	6/15/11

Project Title	Province/ Territory	-	Conservation Mechanisms	Acres	<i>Y</i> ears Duration <i>P</i>	Date Approved
Eastern Habitat Joint Venture Wetlands Conservation	PE,NB,NF, NS,ON,QC	Р,Н,О	Agreements Fee Title	3,300 4,470	10 - 30 Years Perpetuity	6/9/10
Eastern Habitat Joint Venture Wetlands Conservation	PE,NB,NF, NS,ON,QC	Р,Н,О	Agreements Fee Title	2,300 2,631	10 - 30 Years Perpetuity	6/15/11
Quebec & Atlantic: Protecting Wetland & Upland Habitat	PE,NB,NF, NS,QC	Р,Н,О	Fee Title	2,200	Perpetuity	6/15/11
Eastern Habitat Joint Venture Wetlands Conservation	QC,NB,NF, NS,ON,PE	Р,Н,О	Agreements Fee Title	3,300 4,470	10 - 30 Years Perpetuity	6/9/10
Eastern Habitat Joint Venture Wetlands Conservation	QC,NB,NF, NS,ON,PE	Р,Н,О	Agreements Fee Title	2,300 2,631	10 - 30 Years Perpetuity	6/15/11
Quebec & Atlantic: Protecting Wetland & Upland Habitat	QC	Р,Н,О	Fee Title	1,450	Perpetuity	6/9/10
Quebec & Atlantic: Protecting Wetland & Upland Habitat	QC,NB,NF, NS,PE	Р,Н,О	Fee Title	2,200	Perpetuity	6/15/11
Canadian Prairie/Parkland & Western Boreal Habitat Program	SK,AB,BC, MB,NT,YT	Р,Н,О	Agreements Fee Title	206,173 21,504	10 - 50 Years Perpetuity	6/9/10
Canadian Prairie/Parkland & Western Boreal Habitat Program	SK,AB,BC, MB,NT,YT	Р,Н,О	Agreements Fee Title	121,745 1,206	10 - 50 Years Perpetuity	6/15/11
Canadian Prairie/Parkland & Western Boreal Habitat Program	YT,AB,BC, MB,NT,SK	Р,Н,О	Agreements Fee Title	206,173 21,504	10 - 50 Years Perpetuity	6/9/10
Canadian Prairie/Parkland & Western Boreal	YT,AB,BC, MB,NT,SK	Р,Н,О	Agreements Fee Title	121,745 1,206	10 - 50 Years Perpetuity	6/15/11



Multistate projects are listed in every province/territory where they occur. All acres are shown in each listing. photo: Ross' Geese/Gary Kramer, USFWS

Project Title	State	Project Type	Conservation Mechanisms	Acres	<i>Y</i> ears Duration <i>F</i>	Date Approved
Joint Initiative for the Restoration of the Colorado River Delta III	BCN,SON	Р,Н,О	Easement	1,000	50 Years	3/10/10
Conservation of the Pacific Brant Wintering Habitat in the Vizcaino Wetlands Habitat Protection for Migratory Birds in Bahia Magdalena-Almejas Wetland Complex II	BCS BCS	P,O P	Agreement Fee Title Fee Title	207,480 18,834 1,134	26 - 99 Years Perpetuity Perpetuity	3/9/11 3/9/11
Protection & Management of Laguna Babicora II	СНІН	Р,Н,О	Easement	5,930	20 Years	3/9/11
Protection, Enhancement & Management at Laguna Santiaguillo	DGO	P,H	Agreements	7,410	20 Years	3/10/10
Conservation of Priority Wetlands in the Yucatan Peninsula II	Q.ROO,YUC	P	Fee Title	988	Perpetuity	3/9/11
Protection, Restoration & Management of Critical Anatid Habitat at Ensenada De Pabellones	SIN	Р,Н	Easement	2,964	10 - 15 Years	3/10/10
Joint Initiative for the Restoration of the Colorado River Delta III	SON,BCN	Р,Н,О	Easement	1,000	50 Years	3/10/10
Land Protection & Restoration in the Rio Bravo Delta - Laguna Madre II	TAMPS	P,H	Easement	22,230	26 - 99 Years	3/10/10
Protection & Restoration on the Rio Bravo Delta - Laguna Madre II	TAMPS	P,H	Easement	12,350	Perpetuity	3/9/11
Restoration & Alternatives for the Sustainability of the Alvarado Lagoon System	VER	Р,Н,О	Fee Title	49	Perpetuity	3/9/11
Conservation of Priority Wetlands in the Yucatan Peninsula II	YUC,Q.ROO	P	Fee Title	988	Perpetuity	3/9/11



Multistate projects are listed in every state where they occur. All acres are shown in each listing. photo: Willet/Gary Kramer, USFWS


U.S. NAWCA Grant Project Highlights

San Luis Valley Rio Grande Initiative Phase III

Grantee: Rio Grande Headwaters Land Trust Launched in 2007, the San Luis Valley Rio Grande Initiative is a collaborative, community-based effort to conserve the area's riparian corridor, associated wetlands and senior water rights. With a grant of \$1,000,000 and matching funds of \$3,281,850, the initiative expanded permanent land protection around core wetland conservation areas through acquisition of four river corridor conservation easements, protecting 1,875 acres of private land, including 844 wetland acres and four river miles of the Rio Grande. To date, more than 22,000 acres have been protected through this initiative.

Photos: Green Ranch Rocky River Ranch

Credit: Rio Grande Headwaters Land Trust



Teton Basin Phase V

Grantee: Teton Regional Land Trust
Objectives of this project, phase five in an ongoing
effort, were to conserve and restore key wetland and
associated upland habitats, and address a key element
for increasing waterfowl nesting: restoring and
protecting highly functional upland habitat in proximity
to protected wetlands. With a grant of \$1,000,000 and
matching funds of \$3,394,327, project partners protected
and restored wetlands and uplands that provide valuable
nesting, migration and wintering habitat for priority
wetland birds such as the long-billed curlew, sandhill
crane and trumpeter swan and waterfowl such as mallard
and wigeon.

Photo:

Teton V Breckinridge Credit: Emily Nichols



Great Marsh Habitat Protection

Grantee: Massachusetts Audubon Society
With a grant of \$1,000,000 and matching funds of
\$2,116,000, the Massachusetts Audubon Society and its
partners in the Great Marsh Habitat Protection project
acquired and protected more than 200 acres of salt marsh
and upland buffer in the middle of the 25,000-acre Great
Marsh ecosystem, the largest salt marsh complex in
New England and the largest salt marsh on the eastern
seaboard north of Long Island. Grant and match parcels
provide critical, high-quality habitat for numerous bird
species of conservation priority, as well as federally and
state-listed threatened and endangered species.

Photos:

Great Marsh from McHugh Land McHugh Marsh

Credit: Massachusetts Audubon Society



South Carolina Lowcountry Initiative

Grantee: Ducks Unlimited, Inc.

The strategy of this initiative is to build on the long-standing network of public and private conservation lands within key watersheds that will provide critical wetland and upland habitat for waterfowl, waterbirds, shorebirds, landbirds and other wetland dependent wildlife and plants. With a grant of \$1,000,000 and matching funds of \$3,243,798, Ducks Unlimited and its partners protected and/or enhanced four sites of important wetland, associated upland and riparian habitats.

Photos:

Arcadia Plantation-Fairfield Pond Enhancement Tom Yawkey WMA Enhancement Credit: Ducks Unlimited, Inc.



Project Title	State/ Territory	Project Type	Grant Amount	Partner Amount	Total Amount	Date Approved
AR - LA - MS Wetlands Conservation I AR - LA - MS Wetlands Conservation II AR River Valley Wetlands Restoration I	AR,MS AR,LA AR	P,H,O P,H,O H	\$989,150 \$999,917 \$75,000	\$2,563,784 \$2,053,042 \$108,000	\$3,552,934 \$3,052,959 \$183,000	3/10/10 3/9/11 6/9/10
White & Cache Rivers Wetlands Conservation	AR otals	P,H	\$985,000 \$3,049,067	\$2,151,150 \$6,875,976	\$3,136,150 \$9,925,043	3/9/11
Sonoran Wetlands Restoration II	AZ,CA	Н,О	\$1,000,000 \$1,000,000	\$2,249,535 \$2,249,535	\$3,249,535 \$3,249,535	9/9/09
Butte & Colusa Basins Wetlands II	CA	Р,Н,О	\$1,000,000	\$5,667,246	\$6,667,246	9/9/09
Coastal Marin Wetlands Restoration II	CA	P,H,O	\$998,900	\$2,540,952	\$3,539,852	3/9/11
Dos Rios Ranch	CA	P,H	\$1,000,000	\$7,059,497	\$8,059,497	9/15/10
Goodyear Duck Club Enhancement	CA	Н,О	\$75,000	\$75,000	\$150,000	6/9/10
Grasslands Wetland Enhancement	CA	Н,О	\$75,000	\$151,016	\$226,016	6/9/10
Grasslands Wetland Enhancement II	CA	Н,О	\$75,000	\$99,060	\$174,060	6/10/09
Grasslands Wetland Restoration & Upland Enhancement	CA	Н,О	\$75,000	\$77,960	\$152,960	6/9/10
Grissom - Wetland Habitat Improvement	CA	Н,О	\$75,000	\$130,482	\$205,482	6/10/09
Klamath Basin Wetlands II	CA	Н,О	\$1,000,000	\$2,250,223	\$3,250,223	3/9/11
Mid - Valley Wetland Habitat I	CA	Р,Н,О	\$1,000,000	\$2,010,634	\$3,010,634	3/10/10
North Sacramento Valley Wetland Habitat IV	CA	P,H,O	\$1,000,000	\$2,079,118	\$3,079,118	9/9/09
Northeastern CA Wetland Enhancement II	CA	Н,О	\$75,000	\$200,000	\$275,000	6/10/09
Northeastern CA Wetlands Habitat I	CA	Н,О	\$1,000,000	\$1,155,850	\$2,155,850	9/15/10
Northern Tulare/San Joaquin Basins III	CA	Н,О	\$1,000,000	\$2,114,602	\$3,114,602	3/10/10
Palco Marsh Enhancement	CA	Н,О	\$75,000	\$150,000	\$225,000	6/10/09
Redwood Coast Wetlands	CA	Н,О	\$999,686	\$2,432,674	\$3,432,360	6/9/10
San Pablo Bay Tidal Wetlands Habitat Restoration I		Н,О	\$1,000,000	\$1,478,223	\$2,478,223	9/9/09
Save the Bay Tidal Marsh Transition Zone: Ravenswood SF2 Salt Pond	CA	Н	\$75,000	\$175,000	\$250,000	6/10/09
Sonoran Wetlands Restoration II	CA,AZ		\$1,000,000.00			9/9/09
Southern San Joaquin Valley Wetland Habitat I	CA	Н,О	\$1,000,000	\$1,084,531	\$2,084,531	3/9/11
Suisun Marsh Managed Wetland Enhancement III	CA	H,O	\$1,000,000	\$1,005,884	\$2,005,884	9/15/10
Tulare Basin Wetlands Restoration To	CA otals	P,H,O	\$1,000,000 \$14,598,586	\$2,051,699 \$36,239,186	\$3,051,699 \$50,837,772	3/10/10
W. 1	GO	D.O.	# 75.000	0240.211	# 40 4 011	6/10/00
Heyborne Conservation Easement	CO	P,O	\$75,000	\$349,211	\$424,211	6/10/09
North Park Wetland Conservation Partnership Platte River Confluence II	CONE	P,H,O	\$997,360 \$725,000	\$4,412,899	\$5,410,259	9/15/10
Platte River Wetlands Partnership III	CO,NE CO,WY	P,H,O P,H,O	\$999,945	\$1,834,153 \$2,098,132	\$2,559,153 \$3,098,077	3/10/10 3/9/11
Purdy Ranch Playa & Native Grasslands Conservation	CO,W I	P P	\$75,000	\$1,794,500	\$1,869,500	6/9/10
San Luis Valley Rio Grande Initiative II	CO	P,H,O	\$1,000,000	\$3,248,800	\$4,248,800	9/9/09
San Luis Valley Rio Grande Initiative III	CO	P,H,O	\$1,000,000	\$3,223,850	\$4,223,850	3/9/11
White River Valley Irrigated Ranchlands Conservation	СО	P	\$75,000	\$3,044,000	\$3,119,000	6/9/10
Т	otals		\$4,947,305	\$20,005,545	\$24,952,850	
Barn Island WMA Expansion	CT	P,O	\$75,000	\$3,135,000	\$3,210,000	6/9/10
Т	otals		\$75,000	\$3,135,000	\$3,210,000	
DE Bayshores Land Protection & Climate Change Adaptation	DE	P	\$900,000	\$2,501,456	\$3,401,456	9/15/10
Great Cypress Swamp Restoration II	DE otals	Н,О	\$75,000 \$975,000	\$112,313 \$2,613,769	\$187,313 \$3,588,769	6/10/09

Project Title	1	State/ erritory	Project Type	Grant Amount	Partner Amount	Total Amount	Date Approved
North FL Wetlands Conservation IV St. Johns River Headwaters I St. Johns River Headwaters II West Loxahatchee Slough Restoration	Totals	FL FL FL FL	P P P H	\$1,000,000 \$1,000,000 \$1,000,000 \$75,000 \$3,075,000	\$2,100,500 \$2,000,000 \$2,005,000 \$150,000 \$6,255,500	\$3,100,500 \$3,000,000 \$3,005,000 \$225,000 \$9,330,500	9/9/09 3/10/10 9/15/10 6/10/09
Rayonier - Murff Tract Habitat Conservation II	Totals	GA	P	\$1,000,000 \$1,000,000	\$10,437,425 \$10,437,425	\$11,437,425 \$11,437,425	3/10/10
Chichaqua Bottoms Enhancement Des Moines River Valley Wetlands Prairie Lakes Wetland Initiative IV Prairie Lakes Wetland Initiative V Upper IA Prairie Pothole Partnership I Upper IA Prairie Pothole Partnership II	Totals	IA IA IA IA IA	H,O P,H P,H,O P,H P,H,O P,H,O	\$56,750 \$1,000,000 \$1,000,000 \$1,000,000 \$1,000,000 \$1,000,000 \$5,056,750	\$56,750 \$3,549,100 \$3,701,015 \$2,442,917 \$2,727,900 \$2,025,000 \$14,502,682	\$113,500 \$4,549,100 \$4,701,015 \$3,442,917 \$3,727,900 \$3,025,000 \$19,559,432	6/10/09 9/9/09 3/10/10 9/15/10 9/9/09 3/9/11
Henry's Fork III Middle Snake River Conservation Teton Basin V	Totals	ID ID ID,WY	P,H,O P,H,O P,H,O	\$1,000,000 \$1,000,000 \$1,000,000 \$3,000,000	\$2,015,910 \$6,999,139 \$4,751,709 \$13,766,758	\$3,015,910 \$7,999,139 \$5,751,709 \$16,766,758	9/15/10 3/10/10 9/9/09
Dekalb County Potholes Otter Lake Sangamon Bay & Treadway Lake Permanent Conservation Easements Wet Meadow Restoration at Hennepin & Hopper Lakes		IL IL IL	P,O P,H,O P,O H,O	\$75,000 \$75,000 \$75,000 \$75,000	\$417,500 \$175,000 \$138,100 \$152,400	\$492,500 \$250,000 \$213,100 \$227,400	6/10/09 6/10/09 6/9/10
	Totals			\$300,000	\$883,000	\$1,183,000	
Field B Habitat Wabash River Habitat Protection	Totals	IN IN	Н,О Р,Н,О	\$10,932 \$1,000,000 \$1,010,932	\$16,732 \$2,383,417 \$2,400,149	\$27,664 \$3,383,417 \$3,411,081	6/10/09 3/10/10
Slate Creek Wetlands Steele Playas	Totals	KS KS	Н,О Р,Н,О	\$75,000 \$55,000 \$130,000	\$314,448 \$81,700 \$396,148	\$389,448 \$136,700 \$526,148	6/9/10 6/10/09
Ballard County WMA Wetland Enhancement	Totals	KY	Р,Н,О	\$75,000 \$75,000	\$277,900 \$277,900	\$352,900 \$352,900	6/9/10
AR - LA - MS Wetlands Conservation II Atchafalaya Wetlands Enhancement LA Coastal Wetlands V Pointe - Aux - Chenes - Grand Bayou I Vermilion Bay Coastal Wetlands Restoration West Pontchartrain - Maurepas Swamp IBA Habi Conservation Effort MS Delta WMA Wetland Habitat Enhancements Broussard Wetlands Enhancement Gulf Coast Wetlands Restoration & Enhancement	II	LA,AR LA	P,H,O P,H,O P,H,O H H,O P,H P,H,O P,H,O	\$999,917 \$56,824 \$1,000,000 \$1,000,000 \$1,000,000 \$1,000,000 \$999,384 \$75,000 \$1,000,000 \$7,131,125	\$2,053,042 \$167,630 \$2,068,823 \$2,545,817 \$2,782,531 \$8,802,280 \$5,900,566 \$97,836 \$2,168,705 \$26,587,230	\$3,052,959 \$224,454 \$3,068,823 \$3,545,817 \$3,782,531 \$9,802,280 \$6,899,950 \$172,836 \$3,168,705 \$33,718,355	3/9/11 6/10/09 9/9/09 9/9/09 3/9/11 3/9/11 3/10/10 6/9/10 9/15/10

Project Title	State/ Territory	Project Type	Grant Amount	Partner Amount	Total Amount	Date Approved
Beaver Brook/Broad Brook Watersheds Habitat Protection - Northampton	MA	P	\$75,000	\$155,000	\$230,000	6/10/09
Buzzards Bay: Little River	MA	P,O	\$925,025	\$4,240,000	\$5,165,025	3/9/11
Buzzards Bay: Lower Weweantic	MA	P,O	\$796,306	\$806,100	\$1,602,406	3/9/11
Buzzards Bay: Mattapoisett River Wetlands	MA	P	\$75,000	\$380,000	\$455,000	6/9/10
Chelsea Creek Wetlands & Habitat Conservation	MA	P,H	\$1,663,150	\$5,604,100	\$7,267,250	3/9/11
Emergent Wetland Restoration at Burrage Pond WMA	MA MA	P,H,O	\$75,000	\$299,100	\$374,100	6/10/09
Great Marsh Habitat Protection	MA	P	\$1,000,000	\$2,116,000	\$3,116,000	3/9/11
Sheffield - Egremont Agricultural, Ecological & Scenic Corridor - Wetland Habitat	MA	P	\$75,000	\$3,920,000	\$3,995,000	6/9/10
Upper Great Marsh Tidal Marsh Restoration	MA	Н,О	\$75,000	\$141,992	\$216,992	6/9/10
Tota	als		\$4,759,481	\$17,662,292	\$22,421,773	
Blackwater Pools 3 & 5 Wetland Restoration Tota	MD als	Р,Н,О	\$75,000 \$75,000	\$131,240 \$131,240	\$206,240 \$206,240	6/9/10
Acadia Archipelago	ME	P	\$1,000,000	\$4,450,000	\$5,450,000	9/15/10
Amherst Community Forest	ME	P,O	\$75,000	\$107,500	\$182,500	6/10/09
Central Penjajawoc Property Acquisition	ME	P	\$75,000	\$149,471	\$224,471	6/9/10
Cobscook Bay - Bold Coast Area II	ME	P,O	\$1,000,000	\$2,202,240	\$3,202,240	3/9/11
Grants Meadow III	ME	P	\$75,000	\$264,467	\$339,467	6/10/09
Great Heath Ecological Reserve Expansion	ME	P,O	\$59,500	\$106,500	\$166,000	6/9/10
Heads of the Estuaries Partnership - ME: Habitat I Protection	ME	Р	\$1,000,000	\$3,236,500	\$4,236,500	9/9/09
Hunter Cove - Rangeley Lake	ME	P	\$75,000	\$1,802,559	\$1,877,559	6/9/10
Mason Bay Coastal Conservation Area III - Upper White Creek Salt Marsh	ME	P,O	\$75,000	\$83,500	\$158,500	6/9/10
Mason Bay Coastal Wetlands & Waterbird Conservation II	ME	P,O	\$75,000	\$82,000	\$157,000	6/10/09
Ocean Point Preserve Project	ME	P,O	\$75,000	\$388,455	\$463,455	6/9/10
Piscataquis River/Alder Stream Wetlands	ME	P	\$1,000,000	\$2,048,718	\$3,048,718	9/9/09
Piscataquis River/Alder Stream Wetlands II	ME	P,O	\$1,000,000	\$2,137,900	\$3,137,900	3/9/11
Restoration & Enhancement of Waterbird Nesting Habitat on ME Coast Islands	ME	Р,Н,О	\$75,000	\$106,280	\$181,280	6/10/09
Smelt Brook Conservation Area	ME	P,O	\$75,000	\$584,750	\$659,750	6/9/10
Watkins Crooked River Easement Acquisition	ME	P,O	\$75,000	\$136,750	\$211,750	6/10/09
West Grand Lake Community Forest I	ME	P,O	\$1,000,000	\$5,825,000	\$6,825,000	9/9/09
Tota	als		\$6,809,500	\$23,712,590	\$30,522,090	
Headwater Wetlands of the Paw Paw River, MI	MI	P,O	\$72,458	\$100,000	\$172,458	6/10/09
Schultz Lake Wetland Enhancement	MI	H,O	\$39,148	\$39,326	\$78,474	6/9/10
Southeastern Lake MI Coastal Habitat	MI	P,H,O	\$989,000	\$2,096,865	\$3,085,865	9/9/09
Tota		- ,, 0	\$1,100,606	\$2,236,191	\$3,336,797	2.2.22

28

Project Title	State/ Territory	Project Type	Grant Amount	Partner Amount	Total Amount	Date Approved
Big Kandi WPA Land Acquisitions	MN	P,O	\$75,000	\$150,000	\$225,000	6/10/09
Border Prairie Wetlands II	MN	P,H,O	\$1,000,000	\$2,411,592	\$3,411,592	9/9/09
Fenmont WMA	MN	Н,О	\$75,000	\$162,566	\$237,566	6/9/10
Glacial Ridge Prairie Landscape Expansion	MN	P,H	\$1,000,000	\$2,482,689	\$3,482,689	3/9/11
Glaciated Wetlands & Prairies of ND & MN	MN,ND	P,O	\$1,000,000	\$1,068,997	\$2,068,997	3/9/11
Kirby Addition to Chub Lake WMA Complex	MN	P,O	\$75,000	\$703,000	\$778,000	6/10/09
Madrena WMA Addition	MN	P,O	\$75,000	\$277,000	\$352,000	6/9/10
MN Prairie Pothole Restoration Partnership	MN	H,O	\$75,000	\$80,000	\$155,000	6/10/09
Prairie Storm WPA Addition	MN	P,O	\$75,000	\$153,500	\$228,500	6/10/09
Prairies Without Borders I	MN,ND,SD	P,O	\$1,000,000	\$1,155,128	\$2,155,128	9/9/09
Prairies Without Borders II	MN,ND,SD	P,O	\$1,000,000	\$1,060,600	\$2,060,600	9/15/10
Raslynn Waterfowl Complex Addition	MN	P,O	\$75,000	\$211,600	\$286,600	6/9/10
Rich Valley Waterfowl Complex Addition	MN	P,O	\$75,000	\$186,000	\$261,000	6/9/10
Southern MN Marshes	MN	Н,О	\$75,000	\$194,488	\$269,488	6/10/09
Wild Wings WMA Addition	MN	P,O	\$75,000	\$99,866	\$174,866	6/9/10
Wolf Lake WPA	MN	Н,О	\$75,000	\$233,875	\$308,875	6/9/10
	Totals		\$5,825,000	\$10,630,901	\$16,455,901	
Conservation in the Confluence II	MO	P,H,O	\$997,755	\$2,866,937	\$3,864,692	9/15/10
Mingo Basin Partnership I	MO	P,H	\$1,000,000	\$2,285,082	\$3,285,082	9/9/09
*	Totals	,	\$1,997,755	\$5,152,019	\$7,149,774	
AR - LA - MS Wetlands Conservation I	MS,AR	Р,Н,О	\$989,150	\$2,563,784	\$3,552,934	3/10/10
MS Delta WMA Wetland Habitat Enhancements I		P,H,O	\$999,384	\$5,900,566	\$6,899,950	3/10/10
Theodore Roosevelt NWR Complex Wetland Habitat Restoration	MS	Н,О	\$75,000	\$106,022	\$181,022	6/9/10
Theodore Roosevelt NWR Complex Wetlands Restoration & Enhancement II	MS	Р,Н,О	\$921,209	\$4,688,502	\$5,609,711	9/9/09
	Totals		\$2,984,743	\$13,258,874	\$16,243,617	
Big Hole Restoration & Protection II	MT	Р,Н,О	\$1,000,000	\$3,793,520	\$4,793,520	9/9/09
Centennial Valley Restoration & Protection II	MT	P,H	\$1,000,000	\$3,540,283	\$4,540,283	3/10/10
Crazy Woman Bison Ranch Conservation Easeme	nt MT	P	\$75,000	\$155,000	\$230,000	6/9/10
Lower Yellowstone Wetlands Conservation I	MT	P,H,O	\$785,951	\$1,804,739	\$2,590,690	3/9/11
Pilster Reservoir/Wetlands Restoration & Enhancement	MT	Н,О	\$75,000	\$129,400	\$204,400	6/10/09
Rocky Mountain Front Protection III	MT	P	\$1,000,000	\$9,284,000	\$10,284,000	9/15/10
Teller Wetland-Riparian Restoration	MT	Н,О	\$75,000	\$96,662	\$171,662	6/10/09
	Totals		\$4,010,951	\$18,803,604	\$22,814,555	
Carteret County, NC Coastal Initiative	NC Totals	P,O	\$1,000,000 \$1,000,000	\$3,454,000 \$3,454,000	\$4,454,000 \$4,454,000	9/15/10
Big Oxbow Island Wetland Acquisition I	ND	P	\$75,000	\$917,000	\$992,000	6/10/09
Big Oxbow Wetland Acquisition II	ND	P,O	\$282,539	\$282,739	\$565,278	9/15/10
Chase Lake Area Wetland IX	ND	P,H,O	\$1,000,000	\$1,170,047	\$2,170,047	9/9/09
Glaciated Wetlands & Prairies of ND & MN	ND,MN	P,O	\$1,000,000	\$1,068,997	\$2,068,997	3/9/11
MO Coteau Habitat Conservation VIII	ND	P,O	\$1,000,000	\$1,133,200	\$2,133,200	9/9/09
MO Coteau Habitat Conservation IX	ND	P,O	\$1,000,000	\$1,078,976	\$2,078,976	9/15/10
ND Great Plains VI	ND	P,H,O	\$719,470	\$828,588	\$1,548,058	9/9/09
ND Northern Prairie	ND	P,H,O	\$1,000,000	\$1,222,425	\$2,222,425	9/15/10
Prairies Without Borders I	ND,MN,SD	P,O	\$1,000,000	\$1,155,128	\$2,155,128	9/9/09
Prairies Without Borders II	ND,MN,SD	P,O	\$1,000,000	\$1,060,600	\$2,060,600	9/15/10
•	Totals		\$8,077,009	\$9,917,700	\$17,994,709	


Project Title	State/ Territor	Project y Type	Grant Amount	Partner Amount	Total Amount	Date Approved
Lower Platte River Wetlands Conservation Platte River Confluence II Platte River Confluence III Rainwater Basin Phase V	NE NE,CO NE NE	P,H,O P,H,O P,H,O P,H,O	\$1,000,000 \$725,000 \$997,038 \$1,000,000 \$3,722,038	\$1,309,816 \$1,834,153 \$2,190,535 \$1,092,602 \$6,427,106	\$2,309,816 \$2,559,153 \$3,187,573 \$2,092,602 \$10,149,144	9/9/09 3/10/10 9/15/10 3/10/10
Pawtuckaway River Greenway II Schoodac Brook - Trumbull Pond Land Protection	NH NH otals	P P,O	\$41,500 \$75,000 \$116,500	\$313,500 \$862,000 \$1,175,500	\$355,000 \$937,000 \$1,292,000	6/9/10 6/10/09
Cox Hall Creek Wetland Restoration	NJ otals	Н,О	\$75,000 \$75,000	\$85,000 \$85,000	\$160,000 \$160,000	6/9/10
Riparian & Wetlands Restoration In the Jemez Mountains	NM	Н,О	\$75,000	\$507,352	\$582,352	6/9/10
10	otals		\$75,000	\$507,352	\$582,352	
Lake Champlain Wetlands III Lake Ontario Watershed & Coastal Wetland Protection I Padanarum Preserve	NY,VT NY	P,O P,O	\$1,000,000 \$1,000,000	\$20,404,970 \$9,793,502	\$21,404,970 \$10,793,502	9/9/09 3/9/11
	NY otals	P	\$75,000 \$2,075,000	\$442,825 \$30,641,297	\$517,825 \$32,716,297	6/10/09
Lake County Closed Basin III South Yamhill River - Turner Bottoms Wetland Restoration & Enhancement	OR OR	H,O P,H	\$1,000,000 \$75,000	\$1,535,398 \$985,847	\$2,535,398 \$1,060,847	9/9/09 6/10/09
Living Floodplains of Northwest OR & Southwest WA	OR,WA	Р,Н,О	\$1,000,000	\$2,004,735	\$3,004,735	9/9/09
Living Floodplains of Northwest OR & Southwest WA II	OR	Р,Н,О	\$1,000,000	\$2,012,086	\$3,012,086	9/15/10
Living Floodplains of Northwest OR & Southwes WA III	OR	Р,Н,О	\$1,000,000	\$2,065,551	\$3,065,551	3/9/11
Lower Columbia Ecoregion V	OR,WA	Р,Н,О	\$991,930 \$5,066,930	\$2,048,837 \$10,652,454	\$3,040,767 \$15,719,384	9/9/09
Crandall Swamp	RI otals	P	\$75,000 \$75,000	\$482,300 \$482,300	\$557,300 \$557,300	6/10/09
Ace Basin: Edisto River Corridor IV Ace Basin: Edisto River Corridor V Dewees Island Old House Lagoon Restoration &	SC SC SC	P,O P,O H,O	\$1,000,000 \$979,320 \$75,000	\$18,322,950 \$11,934,400 \$95,137	\$19,322,950 \$12,913,720 \$170,137	3/10/10 3/9/11 6/9/10
Enhancement Old Dominion Plantation Wetlands Restoration SC Low Country Wetlands Initiative I Winyah Bay Protection II Winyah Bay Protection III	SC SC SC SC	H P,H,O P P,O	\$69,500 \$1,000,000 \$1,000,000 \$1,000,000 \$5,123,820	\$85,688 \$3,313,718 \$14,311,718 \$12,305,078 \$60,368,689	\$155,188 \$4,313,718 \$15,311,718 \$13,305,078 \$65,492,509	6/10/09 9/9/09 9/9/09 9/15/10
Harvey Dunn Grassland Preservation III Harvey Dunn Grassland Preservation IV Prairies Without Borders I Prairies Without Borders II SD Prairie Coteau II	SD SD,MN,N SD,MN,N SD SD		\$1,000,000 \$1,000,000 \$1,000,000 \$1,000,000 \$825,000 \$4,825,000	\$1,056,312 \$1,064,527 \$1,155,128 \$1,060,600 \$2,726,000 \$7,062,567	\$2,056,312 \$2,064,527 \$2,155,128 \$2,060,600 \$3,551,000 \$11,887,567	3/10/10 3/9/11 9/9/09 9/15/10 3/10/10

U.S. North American Wetlands Conservation Act Projects Arrayed by State Federal and Partner Dollars Invested in Fiscal Years 2010-2011 [Section 10(2)]

Project Title	State/ Territory	Project Type	Grant Amount	Partner Amount	Total Amount	Date Approved
Freeman Tract Acquisition - Shelton Ferry Wetlands Upper Wolf River - Spinolo Tract Acquisition Total	TN TN	P P	\$75,000 \$75,000 \$150,000	\$178,292 \$170,850 \$349,142	\$253,292 \$245,850 \$499,142	6/10/09 6/9/10
Austin's Woods IV Broussard Wetlands Enhancement Coastal Prairie Wetlands Restoration/Acquisition III Deadwater - Neches River NWR Gulf Coast JV Mottled Duck Conservation Plan IV Gulf Coast Wetlands Restoration & Enhancement III TX Chenier Plain Coastal Refuges - Cade Ranch TX Chenier Plain Wetland Restoration & Enhancement of Private & Public Lands III TX Chenier Plain Wetlands Improvement II Wetlands Restoration & Enhancement of Private & Public Lands - TX Gulf Coast VII Wetlands Restoration & Enhancement of Private & Public Lands - TX Gulf Coast VIII	TX TX,LA TX TX TX TX TX TX TX,LA TX TX TX TX TX	P P,H,O P,H P H,O H,O P,O H,O P,H,O	\$1,000,000 \$75,000 \$850,000 \$1,000,000 \$32,000 \$1,000,000 \$1,000,000 \$999,900 \$998,543 \$999,947 \$998,000	\$3,034,000 \$97,836 \$1,393,557 \$2,356,847 \$87,000 \$2,168,705 \$2,041,194 \$2,127,773 \$2,128,369 \$2,100,271 \$1,596,609	\$4,034,000 \$172,836 \$2,243,557 \$3,356,847 \$119,000 \$3,168,705 \$3,041,194 \$3,127,673 \$3,126,912 \$3,100,218 \$2,594,609	9/15/10 6/9/10 9/9/09 9/15/10 6/9/10 9/15/10 3/10/10 3/10/10 3/10/10 9/15/10
Total	als		\$8,953,390	\$19,132,161	\$28,085,551	
Great Salt Lake Wetlands IV Tota	UT als	Р,Н,О	\$1,000,000 \$1,000,000	\$2,467,291 \$2,467,291	\$3,467,291 \$3,467,291	3/10/10
Chinocteague Flats Wetland Restoration -	VA	Н,О	\$75,000	\$77,970	\$152,970	6/10/09
Chincoteague NWR Lower Rappahannock River IV Southern Tip Ecological Partnership III Tota	VA VA	Р Р,Н,О	\$1,000,000 \$919,774 \$1,994,774	\$3,318,000 \$2,467,920 \$5,863,890	\$4,318,000 \$3,387,694 \$7,858,664	9/9/09 9/9/09
Lake Champlain Wetlands III Tota	VT,NY als	P,O	\$1,000,000 \$1,000,000	\$20,404,970 \$20,404,970	\$21,404,970 \$21,404,970	9/9/09
Chehalis Wildlife Area Expansion Crockett Lake East Wetlands Deer Lagoon Wetlands Ephrata Lake Acquisition Living Floodplains of Northwest OR & Southwest WA Lower Columbia Ecoregion V Samish River Riparian & Wetland Protection II Tota	WA WA WA WA,OR WA,OR WA	P,H,O P P P,O P,H,O P,H,O	\$75,000 \$75,000 \$75,000 \$75,000 \$1,000,000 \$991,930 \$75,000 \$2,366,930	\$192,000 \$412,500 \$75,000 \$175,000 \$2,004,735 \$2,048,837 \$166,000 \$5,074,072	\$267,000 \$487,500 \$150,000 \$250,000 \$3,004,735 \$3,040,767 \$241,000 \$7,441,002	6/9/10 6/9/10 6/10/09 6/9/10 9/9/09 9/9/09 6/10/09
Glacial Habitat Restoration Area V Leopold/Pine Island IBA Lower Chippewa River Land Acquisition Marsh Road Acquistion & Restoration of the Lower Wolf River Bottom Wildlife Area Meadow Valley Flowage Wetland Enhancement II Mukwonago - Fox River Watershed Initiative Northwest WI Wetland & Grassland II Scuppernong River Habitat Area III Southcentral WI Prairie Pothole Initiative V	WI WI WI WI WI WI WI	P,H,O P,H P,H,O H,O P,H,O H P,H,O	\$1,000,000 \$75,000 \$75,000 \$52,000 \$75,000 \$1,000,000 \$68,646 \$75,000 \$1,000,000	\$2,307,654 \$225,000 \$239,500 \$98,700 \$80,708 \$5,911,586 \$68,646 \$75,000 \$4,508,920	\$3,307,654 \$300,000 \$314,500 \$150,700 \$155,708 \$6,911,586 \$137,292 \$150,000 \$5,508,920	6/9/10 6/10/09 6/10/09 6/9/10 6/9/10 9/15/10 6/9/10 6/10/09 3/9/11
Southeast WI Coastal Habitat Initiative V WI Private Land Wetland Restoration Total	WI WI als	Р,Н,О Н	\$1,000,000 \$50,000 \$4,470,646	\$3,094,988 \$65,500 \$16,676,202	\$4,094,988 \$115,500 \$21,146,848	3/9/11 6/9/10

U.S. North American Wetlands Conservation Act Projects Arrayed by State Federal and Partner Dollars Invested in Fiscal Years 2010-2011 [Section 10(2)]

Project Title	State/ Territory	Project Type	Grant Amount	Partner Amount	Total Amount	Date Approved
Platte River Wetlands Partnership III	WY,CO	P,H,O	\$999,945	\$2,098,132	\$3,098,077	3/9/11
Purple Sage Ranch Oxbow Wetland Restoration	WY	Н	\$50,000	\$250,958	\$300,958	6/9/10
Teton Basin V	WY,ID	P,H,O	\$1,000,000	\$4,751,709	\$5,751,709	9/9/09
Т	Totals		\$2,049,945	\$7,100,799	\$9,150,744	



Multistate projects are listed in every state/territory where they occur. All funding is shown with each listing. photo: Western Tanager/Gary Kramer, USFWS

Canadian North American Wetlands Conservation Act Projects Arrayed by Province Federal and Partner Dollars Invested in Fiscal Years 2010-2011 [Section 10(2)]

Project Title	Province/ Territory	Project Type	Grant Amount	Partner Amount	Total Amount	Date Approved
British Columbia Pacific Coast & Canadian Intermountain JV	AB,BC	Р,Н,О	\$2,154,344	\$2,354,344	\$4,508,688	6/15/11
Canadian Prairie/Parkland & Western Boreal Habitat Program	AB,BC,MB, NT,SK,YT	Р,Н,О	\$17,840,887	\$31,485,387	\$49,326,274	6/9/10
Canadian Prairie/Parkland & Western Boreal Habitat Program	AB,BC,MB, NT,SK,YT	Р,Н,О	\$15,726,709	\$21,445,709	\$37,172,418	6/15/11
——————————————————————————————————————	Totals		\$35,721,940	\$55,285,440	\$91,007,380	
British Columbia Pacific Coast & Canadian Intermountain JV	BC	Р,Н,О	\$2,427,416	\$4,362,899	\$6,790,315	6/9/10
British Columbia Pacific Coast & Canadian Intermountain JV	BC,AB	Р,Н,О	\$2,154,344	\$2,354,344	\$4,508,688	6/15/11
British Columbia: Canadian Intermountain & Pacific Coast Wetland-Associated Habitat	BC	Р,Н,О	\$515,663	\$1,932,980	\$2,448,643	6/15/11
Canadian Prairie/Parkland & Western Boreal Habitat Program	BC,AB,MB, NT,SK,YT	Р,Н,О	\$17,840,887	\$31,485,387	\$49,326,274	6/9/10
Canadian Prairie/Parkland & Western Boreal Habitat Program	BC,AB,MB, NT,SK,YT	Р,Н,О	\$15,726,709	\$21,445,709	\$37,172,418	6/15/11
e e e e e e e e e e e e e e e e e e e	Totals		\$38,665,019	\$61,581,319	\$100,246,338	
Canadian Prairie/Parkland & Western Boreal Habitat Program	MB,AB,BC, NT,SK,YT	Р,Н,О	\$17,840,887	\$31,485,387	\$49,326,274	6/9/10
Canadian Prairie/Parkland & Western Boreal Habitat Program	MB,AB,BC, NT,SK,YT	Р,Н,О	\$15,726,709	\$21,445,709	\$37,172,418	6/15/11
Potholes Plus Program Potholes Plus Project	MB MB	P,H,O P,H,O	\$656,298 \$500,000	\$1,273,702 \$1,190,000	\$1,930,000 \$1,690,000	6/15/11 6/9/10
-	Totals	1,11,0	\$34,723,894	\$55,394,798	\$90,118,692	0/ // 10
Eastern Habitat Joint Venture Wetlands Conservation	NB,NF,NS, ON,PE,QC	Р,Н,О	\$4,126,607	\$10,399,707	\$14,526,314	6/9/10
Eastern Habitat Joint Venture Wetlands Conservation	NB,NF,NS, ON,PE,QC	Р,Н,О	\$3,662,424	\$5,287,762	\$8,950,186	6/15/11
Quebec & Atlantic: Protecting Wetland & Upland Habitat		Р,Н,О	\$843,812	\$1,599,188	\$2,443,000	6/15/11
	Totals		\$8,632,843	\$17,286,657	\$25,919,500	
Eastern Habitat Joint Venture Wetlands Conservation	NF,NB,NS, ON,PE,QC	Р,Н,О	\$4,126,607	\$10,399,707	\$14,526,314	6/9/10
Eastern Habitat Joint Venture Wetlands Conservation	NF,NB,NS, ON,PE,QC	Р,Н,О	\$3,662,424	\$5,287,762	\$8,950,186	6/15/11
Quebec & Atlantic: Protecting Wetland & Upland Habitat		Р,Н,О	\$843,812	\$1,599,188	\$2,443,000	6/15/11
	Totals		\$8,632,843	\$17,286,657	\$25,919,500	
Eastern Habitat Joint Venture Wetlands Conservation	NS,NB,NF, ON,PE,QC	Р,Н,О	\$4,126,607	\$10,399,707	\$14,526,31	6/9/10
Eastern Habitat Joint Venture Wetlands Conservation	NS,NB,NF, ON,PE,QC	Р,Н,О	\$3,662,424	\$5,287,762	\$8,950,186	6/15/11
Quebec & Atlantic: Protecting Wetland & Upland PE,QC Habitat		Р,Н,О	\$843,812	\$1,599,188	\$2,443,000	6/15/11
	Totals		\$8,632,843	\$17,286,657	\$25,919,500	

Canadian North American Wetlands Conservation Act Projects Arrayed by Province Federal and Partner Dollars Invested in Fiscal Years 2010-2011 [Section 10(2)]

Project Title	Province/ Territory	Project Type	Grant Amount	Partner Amount	Total Amount	Date Approved
Canadian Prairie/Parkland & Western Boreal Habitat Program	NT,AB,BC, MB,SK,YT	Р,Н,О	\$17,840,887	\$31,485,387	\$49,326,274	6/9/10
Canadian Prairie/Parkland & Western Boreal Habitat Program	NT,AB,BC, MB,SK,YT	Р,Н,О	\$15,726,709	\$21,445,709	\$37,172,418	6/15/11
Habitat Program Total			\$33,567,596	\$52,931,096	\$86,498,692	
Eastern Habitat Joint Venture Wetlands Conservation	ON,NB,NF, NS,PE,QC	Р,Н,О	\$4,126,607	\$10,399,707	\$14,526,314	6/9/10
Eastern Habitat Joint Venture Wetlands Conservation	ON,NB,NF, NS,PE,QC	Р,Н,О	\$3,662,424	\$5,287,762	\$8,950,186	6/15/11
Total			\$7,789,031	\$15,687,469	\$23,476,500	
Eastern Habitat Joint Venture Wetlands Conservation	PE,NB,NF, NS,ON,QC	Р,Н,О	\$4,126,607	\$10,399,707	\$14,526,314	6/9/10
Eastern Habitat Joint Venture Wetlands Conservation	PE,NB,NF, NS,ON,QC	Р,Н,О	\$3,662,424	\$5,287,762	\$8,950,186	6/15/11
Quebec & Atlantic: Protecting Wetland & Upland Habitat	PE,NB,NF, NS,QC	Р,Н,О	\$843,812	\$1,599,188	\$2,443,000	6/15/11
Total	ls		\$8,632,843	\$17,286,657	\$25,919,500	
Eastern Habitat Joint Venture Wetlands Conservation	QC,NB,NF, NS,ON,PE	Р,Н,О	\$4,126,607	\$10,399,707	\$14,526,314	6/9/10
Eastern Habitat Joint Venture Wetlands Conservation	QC,NB,NF, NS,ON,PE	Р,Н,О	\$3,662,424	\$5,287,762	\$8,950,186	6/15/11
Quebec & Atlantic: Protecting Wetland & Upland Habitat	QC	Р,Н,О	\$500,000	\$1,225,000	\$1,725,000	6/9/10
Quebec & Atlantic: Protecting Wetland & Upland Habitat	QC,NB,NF, NS,PE	Р,Н,О	\$843,812	\$1,599,188	\$2,443,000	6/15/11
Total	ls		\$9,132,843	\$18,511,657	\$27,644,500	
Canadian Prairie/Parkland & Western Boreal Habitat Program	SK,AB,BC, MB,NT,YT	Р,Н,О	\$17,840,887	\$31,485,387	\$49,326,274	6/9/10
Canadian Prairie/Parkland & Western Boreal Habitat Program	SK,AB,BC, MB,NT,YT	Р,Н,О	\$15,726,709	\$21,445,709	\$37,172,418	6/15/11
Total			\$33,567,596	\$52,931,096	\$86,498,692	
Canadian Prairie/Parkland & Western Boreal Habitat Program	YT,AB,BC, MB,NT,SK	Р,Н,О	\$17,840,887	\$31,485,387	\$49,326,274	6/9/10
Canadian Prairie/Parkland & Western Boreal Habitat Program	YT,AB,BC, MB,NT,SK	Р,Н,О	\$15,726,709	\$21,445,709	\$37,172,418	6/15/11
Total			\$33,567,596	\$52,931,096	\$86,498,692	

Mexican North American Wetlands Conservation Act Projects Arrayed by State Federal and Partner Dollars Invested in Fiscal Years 2010-2011 [Section 10(2)]

Project Title	State	Project Type	Grant Amount	Partner Amount	Total Amount	Date Approved
Waterfowl & Wetland Training Course for Technical Advisors	l National*	O	\$79,102	\$89,090	\$168,192	3/10/10
	otals		\$79,102	\$89,090	\$168,192	
	Day Dag gov		4200 720		\$ 100 C10	2/10/10
Action Plan for the Conservation of the Black Brant In Northwest Mexico			\$200,728	\$222,921	\$423,649	3/10/10
Joint Initiative for the Restoration of the Colorado River Delta III	BCN,SON	Р,Н,О	\$414,506	\$877,130	\$1,291,636	3/10/10
To	otals		\$615,234	\$1,100,051	\$1,715,285	
Action Plan for the Conservation of the Black Brant In Northwest Mexico	BCS,BCN,SON	0	\$200,728	\$222,921	\$423,649	3/10/10
Conservation of the Pacific Brant Wintering Habitat in the Vizcaino Wetlands	BCS	P,O	\$250,000	\$1,675,144	\$1,925,144	3/9/11
Habitat Protection for Migratory Birds in Bahia	BCS	P	\$450,829	\$1,292,636	\$1,743,465	3/9/11
Magdalena-Almejas Wetland Complex II To	otals		\$901,557	\$3,190,701	\$4,092,258	
Implementation of the National Strategy for	CAM^1	O	\$129,403	\$437,589	\$566,992	3/10/10
Conservation of Shorebirds I	otals		\$129,403	\$437,589	\$566,992	
Protection & Management of Laguna Babicora II Inventory & Classification of Critical Wetlands In	CHIH CHIH²	P,H,O O	\$285,064 \$352,032	\$393,005 \$391,120	\$678,069 \$743,152	3/9/11 3/9/11
Mexico VI: N. Highland	otals	ŭ	\$637,096	\$784,125	\$1,421,221	5/5/11
						- / /
Implementation of the National Strategy for Conservation of Shorebirds I	CHIS ¹	О	\$129,403	\$437,589	\$566,992	3/10/10
Management & Sustainable Use of the El Fortin Conservation Easement	CHIS	O	\$97,846	\$120,040	\$217,886	3/10/10
To	otals		\$227,249	\$557,629	\$784,878	
Inventory & Classification of Critical Wetlands In Mexico VI: N. Highland	COAH ²	О	\$352,032	\$391,120	\$743,152	3/9/11
	otals		\$352,032	\$391,120	\$743,152	
Inventory & Classification of Critical Wetlands In	$\mathrm{DGO^2}$	O	\$352,032	\$391,120	\$743,152	3/9/11
Mexico VI: N. Highland Protection, Enhancement & Management at Laguna	DGO	P,H	\$248,000	\$336,500	\$584,500	3/10/10
Santiaguillo To	otals		\$600,032	\$727,620	\$1,327,652	
Multi-Institutional Initiative for the Conservation/	MICH	Н,О	\$474,528	\$3,607,786	\$4,082,314	3/10/10
Management of Lake Cuitzeo	otals		\$474,528	\$3,607,786	\$4,082,314	
Legal Conservation Mechanisms, Planning &	NAY	Н,О	\$463,974	\$1,201,083	\$1,665,057	3/10/10
Habitat Restoration at Marismas Nacionales		11,0				3/10/10
16	otals		\$463,974	\$1,201,083	\$1,665,057	

Multistate projects are listed in every state where they occur. All funding is shown with each listing.

^{*}National project is not listed within individual states.

^{&#}x27;CAM,CHIS,Q.ROO,TAB,TAMPS,VER,YUC

² CHIH,COAH,DGO,NL,SIN,SLP,SON,TAMPS,ZAC

Mexican North American Wetlands Conservation Act Projects Arrayed by State Federal and Partner Dollars Invested in Fiscal Years 2010-2011 [Section 10(2)]

Project Title	State	Project Type	Grant Amount	Partner Amount	Total Amount	Date Approved
Inventory & Classification of Critical Wetlands In Mexico VI: N. Highland	NL^2	O	\$352,032	\$391,120	\$743,152	3/9/11
_	otals		\$352,032	\$391,120	\$743,152	
Conservation of Priority Wetlands in the Yucatan Peninsula II	Q.ROO,YUC	P	\$700,000	\$892,580	\$1,592,580	3/9/11
Implementation of the National Strategy for Conservation of Shorebirds I	$Q.ROO^1$	O	\$129,403	\$437,589	\$566,992	3/10/10
	otals		\$829,403	\$1,330,169	\$2,159,572	
Inventory & Classification of Critical Wetlands In	SIN ²	O	\$352,032	\$391,120	\$743,152	3/9/11
Mexico VI: N. Highland Protection, Restoration & Management of Critical Anatid Habitat at Ensenada De Pabellones	SIN	P,H	\$329,877	\$701,688	\$1,031,565	3/10/10
	otals		\$681,909	\$1,092,808	\$1,774,717	
Inventory & Classification of Critical Wetlands In	SLP^2	O	\$352,032	\$391,120	\$743,152	3/9/11
Mexico VI: N. Highland To	otals		\$352,032	\$391,120	\$743,152	
Action Plan for the Conservation of the Black Brant	SON,BCN,BCS	S O	\$200,728	\$222,921	\$423,649	3/10/10
In Northwest Mexico Joint Initiative for the Restoration of the Colorado	SON,BCN	Р,Н,О	\$414,506	\$877,130	\$1,291,636	3/10/10
River Delta III Inventory & Classification of Critical Wetlands In	SON^2	O	\$352,032	\$391,120	\$743,152	3/9/11
Mexico VI: N. Highland To	otals		\$967,266	\$1,491,171	\$2,458,437	
Implementation of the National Strategy for	TAB^1	O	\$129,403	\$437,589	\$566,992	3/10/10
Conservation of Shorebirds I	otals		\$129,403	\$437,589	\$566,992	
Hydrology Enhancement for Restoration of Habitat,	TAMPS	Н,О	\$135,786	\$178,616	\$314,402	3/10/10
North Branch Laguna Anda La Piedra Implementation of the National Strategy for	TAMPS ¹	O	\$129,403	\$437,589	\$566,992	3/10/10
Conservation of Shorebirds I Inventory & Classification of Critical Wetlands In	TAMPS ²	O	\$352,032	\$391,120	\$743,152	3/9/11
Mexico VI: N. Highland Land Protection & Restoration in the Rio Bravo	TAMPS	P,H	\$315,300	\$368,900	\$684,200	3/10/10
Delta - Laguna Madre II Protection & Restoration on the Rio Bravo Delta -	TAMPS	P,H	\$493,165	\$14,141,600	\$14,634,765	3/9/11
Laguna Madre II Restoration & Creation of Fresh Water Wetlands	TAMPS	Н	\$179,156	\$195,382	\$374,538	3/9/11
Adjacent to Laguna Madre Telescope T	otals		\$1,604,842	\$15,713,207	\$17,318,049	
Implementation of the National Strategy for	VER^1	O	\$129,403	\$437,589	\$566,992	3/10/10
Conservation of Shorebirds I Restoration & Alternatives for the Sustainability of	VER	Р,Н,О	\$259,978	\$417,343	\$677,321	3/9/11
the Alvarado Lagoon System Te	otals		\$389,381	\$854,932	\$1,244,313	

Multistate projects are listed in every state where they occur. All funding is shown with each listing.

^{&#}x27;CAM,CHIS,Q.ROO,TAB,TAMPS,VER,YUC

² CHIH,COAH,DGO,NL,SIN,SLP,SON,TAMPS,ZAC

Mexican North American Wetlands Conservation Act Projects Arrayed by State Federal and Partner Dollars Invested in Fiscal Years 2010-2011 [Section 10(2)]

Project Title	State	Project Type	Grant Amount	Partner Amount	Total Amount	Date Approved
Implementation of the National Strategy for Conservation of Shorebirds I	YUC ¹	О	\$129,403	\$437,589	\$566,992	3/10/10
Strengthening the Management & Sustainable Use of a Newly Protected Wetland I	YUC	О	\$51,916	\$51,916	\$103,832	3/9/11
Tota	als		\$181,319	\$489,505	\$670,824	
Inventory & Classification of Critical Wetlands In Mexico VI: N. Highland	ZAC ²	O	\$352,032	\$391,120	\$743,152	3/9/11
Tota	als		\$352,032	\$391,120	\$743,152	



Multistate projects are listed in every state where they occur. All funding is shown with each listing.

¹CAM,CHIS,Q.ROO,TAB,TAMPS,VER,YUC

² CHIH,COAH,DGO,NL,SIN,SLP,SON,TAMPS,ZAC photo: Cinnamon Teal/Gary Kramer, USFWS

Financial Statements [Section 10(2)]

Fiscal Year 2010	
Receipts	
FY 2010 Interest	\$18,231,1651
FY 2009 Interest Carryover	\$3,770,725
FY 2010 Appropriation	\$46,398,459
FY 2009 Appropriation Carryover	\$2,813,101
FY 2010 Fines, Penalties, Forfeitures	\$5,833,590
FY 2009 Fines, Penalties, Forfeitures Carryover	\$292,162
FY 2010 Coastal Funds	\$18,121,476
FY 2009 Coastal Funds Carryover	\$3,770,725
Total	\$99,231,404
Debits	
Administration	\$3,543,388
Project Obligations:	
United States	\$64,003,691
Canada	\$25,395,465
Mexico	\$2,902,322
Total	\$92,301,478
Fiscal Year 2011	
Receipts	
FY 2011 Interest	\$15,569,2842
FY 2009 Interest Carryover	\$16,183,730
FY 2011 Appropriation	\$36,238,244
FY 2009 Appropriation Carryover	\$2,905,044
FY 2011 Fines, Penalties, Forfeitures	\$689,420
FY 2009 Fines, Penalties, Forfeitures Carryover	\$5,488,716
FY 2011 Coastal Funds	\$17,654,881
FY 2009 Coastal Funds Carryover	\$1,296,302
Total	\$96,025,621
Debits	
Administration	\$2,806,073
Project Obligations:	. , , ,
United States	\$50,808,475
Canada	\$23,559,250
Mexico	\$2,849,049
Total	\$77,216,774

¹Includes funds unobligated in Fiscal Year 2009 and accrued interest during Fiscal Year 2009, which became available at the start of Fiscal Year 2010.

² Includes funds unobligated in Fiscal Year 2010 and accrued interest during Fiscal Year 2010, which became available at the start of Fiscal Year 2011.

The North American Wetlands Conservation Council

The North American Wetlands Conservation Act established the North American Wetlands Conservation Council, comprising nine voting members who review and recommend grant funding for wetland protection and restoration projects in the United States, Canada and Mexico. The Council provides recommendations to the Migratory Bird Conservation Commission, which provides final funding approval for these projects.

The Council has been widely viewed as a leader in international habitat conservation activities through its implementation of the Act.

The Director of the Fish and Wildlife Service, the Executive Director of the National Fish and Wildlife Foundation, and exofficio members representing the governments of Canada and Mexico are permanent members of the NAWCC, and are not included in this list.

North American Wetlands Conservation Council Membership History, 1989-2011, Non-Permanent U.S. Members

Names in italics are current NAWCC members.

Dan Beard Peter Bontadelli Matthew Connolly John Cooper

Mike Dennis (TNC)

Mark Ellsbree (TCF)

Jon Gassett (KY)

Boyd Gibbons (CA)

KiKu Hoagland Hanes (TCF) Michael Hayden (ASA) Scott Henderson (AR) Jean Hocker (LTA)

William Howard (NWF)
Mary Pope Hutson (LTA)
Jim Karpowitz (UT)

K.L. Kool (ND) Susan Lamson (NRA)

Wayne LaPierre (NRA)

Jack Lorenz (IWLA)

Wayne MacCallum (MA) Andrew Manus (DE)

Gary Meyers (TN)

Steve Miller (WI)

William Molini (NV)

William Montoya (NM)

David Nomsen (PF)

Glenn Olson (NAS)

Keith Ouchley (TNC)

John Sawhill (TNC)

Maitland Sharpe (IWLA)

Duane Shroufe (AZ)

Terry Steinwand (ND)

J. Timmerman (SC)

Alan Wentz (DU)

Steve Wilson (AR)

Scott Yaich (DU)

The Migratory Bird Conservation Commission

The Migratory Bird Conservation Commission was established in 1929 with the passage of the Migratory Bird Conservation Act to consider and approve any areas of land and/or water recommended for acquisition or lease by the U.S. Fish and Wildlife Service. In addition to approving purchase and lease prices, the Commission considers the establishment of new waterfowl refuges. In 1989, the Commission acquired the additional responsibility of approving grant project funding under the North American Wetlands Conservation Act.

Migratory Bird Conservation Commission Membership, 1989-present

Names in italics are current MBCC members.

Bruce Babbitt
Sen. John B. Breaux
Carol M. Browner
Sen. Thad Cochran
Rep. John D. Dingell
Mike Espy
Rep. Wayne T. Gilchrest
Daniel R. Glickman
Lisa P. Jackson
Mike Johanns
Stephen L. Johnson
Dirk Kempthorne
Michael O. Leavitt
Sen. Blanche L. Lincoln
Manuel Lujan, Jr.

Edward R. Madigan
Gale Norton
Sen. David H. Pryor
Sen. Mark Pryor
William K. Reilly
Ken Salazar
Edward Schafer
Rep. Richard T. Schultze
Samuel K. Skinner
Ann M. Veneman
Tom Vilsack
Rep. Curt Weldon
Christine Todd Whittman
Rep. Robert Wittman
Clayton Yeutter



photo: Snow Geese, Ducks, and American Coots/Gary Kramer, USFWS

North American Wetlands Conservation Act

Conserving North American wetlands and associated upland habitats for the long-term benefit of waterfowl and other wetland-associated migratory birds, fish, and wildlife.



COUNCIL
4401 N. FAIRFAX DRIVE, MAILSTOP 4075
ARLINGTON, VIRGINIA 22203
PH: 703-358-1784
FAX: 703-358-2282





