

Cover:
Fall on the refuge
USFWS



This blue goose, designed by J.N. "Ding" Darling, has become the symbol of the National Wildlife Refuge System.

The *U.S. Fish and Wildlife Service* is the principal Federal agency responsible for conserving, protecting, and enhancing fish, wildlife, plants, and their habitats for the continuing benefit of the American people. The Service manages the 150-million-acre National Wildlife Refuge System comprised of more than 560 national wildlife refuges and thousands of waterfowl production areas. It also operates 70 national fish hatcheries and 81 ecological services field stations. The agency enforces Federal wildlife laws, manages migratory bird populations, restores nationally significant fisheries, conserves and restores wildlife habitat such as wetlands, administers the Endangered Species Act, and helps foreign governments with their conservation efforts. It also oversees the Federal Assistance Program which distributes hundreds of millions of dollars in excise taxes on fishing and hunting equipment to state wildlife agencies.

Comprehensive Conservation Plans provide long-term guidance for management decisions and set forth goals, objectives, and strategies needed to accomplish refuge purposes and identify the Service's best estimate of future needs. These plans detail program planning levels that are sometimes substantially above current budget allocations and, as such, are primarily for Service strategic planning and program prioritization purposes. The plans do not constitute a commitment for staffing increases, operational and maintenance increases, or funding for future land acquisition.





### **U.S. Fish & Wildlife Service**

# **Great Swamp National Wildlife Refuge**

# Comprehensive Conservation November 2014

# Refuge Vision Statement

Great Swamp National Wildlife Refuge is a rich natural oasis immersed within the bustling New Jersey-New York metropolitan area. At Great Swamp migrating birds feed and rest amongst whispering trees while butterflies flitter through wildflower-laced meadows. Turtles bask in the warm summer's sun, as the drum of a red-headed woodpecker echoes across an expansive marsh. Barred owls break the evening silence with unmistakable calls from deep within the forest while frogs chorus in excited trills and croaks in the wet meadows. These sights and sounds are the very same ones that were heard by the Lenape Tribes centuries before.

Great Swamp is an ecological treasure that invites people to engage with the natural world in ways that are educational, memorable, and rewarding. Visitors are refreshed by the beauty, peace and solitude of this wild and natural setting, where wildlife comes first. Vital partners continue working together to protect the Great Swamp and its watershed to ensure its myriad of benefits for future generations.





### U.S. Fish & Wildlife Service

# **Great Swamp National Wildlife Refuge**

# Comprehensive Conservation Plan

November 2014

**Summary** 

**Type of Action:** Administrative—Development of a Comprehensive Conservation Plan

Lead Agency: U.S. Department of the Interior, Fish and Wildlife Service

**Location:** Great Swamp National Wildlife Refuge

Basking Ridge, NJ

**Administrative** Great Swamp National Wildlife Refuge

**Headquarters:** Basking Ridge, NJ

**Responsible Official:** Wendi Weber, Regional Director, Northeast Region

**For Further Information:** Bill Perry, Natural Resource Planner

U.S. Fish and Wildlife Service 300 Westgate Center Drive Hadley, MA 01035-9587 Phone: (413) 253-8468

Email: northeastplanning@fws.gov

This comprehensive conservation plan for the Great Swamp National Wildlife Refuge (refuge) is the culmination of a planning effort involving the U.S. Fish and Wildlife Service, New Jersey State agencies, local partners, refuge neighbors, private landowners, and the local community. This CCP establishes 15-year management goals and objectives for the refuge's wildlife and habitats, public use programs, and administration and facilities.

This plan sets forward the management direction that we think best achieves the refuge's purposes, vision, and goals; addresses issues and concerns identified throughout the planning process; responds to public comments and inquiries; and are feasible to implement in accordance with applicable laws, regulations, policies, and guidance.

Under this plan, we will emphasize the management of specific refuge habitats to support species of conservation concern in the Great Swamp region. In particular, we will emphasize forest biodiversity and ecosystem function. This includes the consolidation of managed grasslands and shrublands and restoration of forested areas. We will emphasize the refuge position to reach new urban audiences. In addition, we will strive to promote wildlife-dependent public uses, while allowing for non-wildlife-dependent uses. We will promote higher quality hunting programs; expand wildlife observation, viewing, and photography opportunities; and initiate new interpretive program and environmental education opportunities.



Wendi Weber
Acting Regional Director, Region 5

## U.S. Fish & Wildlife Service

### Great Swamp National Wildlife Refuge

Comprehensive Conservation Plan September 2014

	Submitted by:  Steven Henry	Date IO/1/IU
	Refuge Manager Great Swamp National Wildlife Refuge	
	Great Swamp National Whome Refuge	
1	Concurrence by:	
	Graham Taylor Refuge Supervisor National Wildlife Refuge System	Date Date
	Scott B. Kahan Assistant Regional Director National Wildlife Refuge System	Date Date
	Approved by:	
		10/1/161

# **Chapter 1**



Deborah Lewinson


## Purpose of, and Need for, Action

- Introduction
- The Purpose of, and Need for, the Proposed Action
- Refuge Overview
- The Service, its Policies and Legal Mandates
- Conservation Plans and Initiatives Guiding the Proposed Action
- Refuge Establishment, History, and Purpose
- Refuge Administration
- Refuge Operational Plans ("Step-Down" Plans)
- Refuge Vision Statement
- Refuge Goals

### 1.0 Introduction

This finalcomprehensive conservation plan (CCP) was prepared for the Great Swamp National Wildlife Refuge (NWR) pursuant to the National Wildlife Refuge System Administration Act of 1966 (Administration Act), as amended by the National Wildlife Refuge System Improvement Act of 1997 (16 U.S.C. 668dd, Improvement Act). The decision to adopt this plan and its "Finding of No Significant Impact" (FONSI) are included as appendix E.

This CCP presents the combination of management goals, objectives, and strategies that will guide management decisions and actions on the refuge over the next 15 years. It will also help us communicate our priorities to the natural resources agencies of the State of New Jersey, our conservation partners, local communities, and the public. As part of this process, we have met our requirements to coordinate, interact, and cooperate with adjoining landowners and State fish and wildlife agencies under the Administration Act, as amended, 16 U.S.C. 668dd(e)(3).



USFWS

This CCP includes five chapters and seven appendixes.

Chapter 1, "The Purpose of and Need for Action," explains the purposes of and need for preparing a CCP, and sets the stage for four subsequent chapters and seven appendixes.

Chapter 2, "The Planning Process," describes our planning process, including public and partner involvement, its compliance with NEPA regulations, and identifies public issues or concerns that surfaced during plan development.

Chapter 3, "The Existing Environment," describes the biological and socioeconomic landscape context, as well as the physical, biological, and human environments of the refuge.

Chapter 4, "Management Direction and Implementation," presents the actions, goals, objectives, and strategies that will guide our decision-making and land management for the refuge over the next 15 years. It also outlines the staffing and funding needed to accomplish that management.

Chapter 5, "Consultation and Coordination with Others," summarizes how we involved the public and our partners in the planning process and lists the members of the core planning team and other U.S. Fish and Wildlife Service (FWS) personnel who provided assistance in the development of this CCP. Our partners' involvement is vital for future management of this refuge and all national wildlife refuges.

This CCP also includes a Glossary of Terms with Acronyms, Bibliography of Literature Cited, and seven appendixes that provide additional documentation and references to support the narratives and analyses within this plan.

### 1.1 The Purpose of, and Need for, the Proposed Action

The purpose of the CCP is to provide reasonable, scientifically grounded guidance for management of refuge habitats and wildlife, and administration of public uses on refuge lands. This final CCP was developed for the refuge and best achieves the purposes, vision, and goals of the refuge; contributes to the mission of the Refuge System; adheres to FWS policies and other mandates; addresses identified issues of significance; and incorporates sound principles of fish and wildlife science.

NEPA requires that a thorough analysis be made of a range of management alternatives, including a "no action" alternative that represents current refuge management. The draft CCP/Environmental Assessment (EA) evaluated four alternatives (A, B, C, and D). We analyzed the socioeconomic, biological, physical, and cultural consequences of implementing each alternative and selected among these alternatives based on their greater or lesser ability to meet the purposes and needs described in this chapter. For the final CCP, we chose alternative B, which emphasizes management of specific refuge habitats to support viable populations of focal species whose habitat needs benefit other species, especially those of conservation concern, while maintaining some early successional habitats that provide popular and high quality wildlife viewing opportunities. It is presented in chapter 4 as the management direction that the refuge will implement over the next 15 years.

There are several reasons why there is a *need* for a CCP for Great Swamp NWR. First, the Improvement Act requires all national wildlife refuges to complete a CCP to help fulfill the mission of the Refuge System. Second, new FWS policies providing specific guidance on implementing the Administration Act, as amended have been developed since the refuge was established. A CCP incorporates those policies and develops strategic management direction for the refuge for the next 15 years, by:

- Providing a comprehensible statement of desired future conditions for habitat, wildlife, visitor services, staffing, and facilities;
- Providing State agencies, refuge neighbors, visitors, partners, and other stakeholders with a clear understanding of the reasons for management actions;
- Ensuring refuge management is consistent with the purposes of Great Swamp NWR, the policies and goals of the Refuge System and legal mandates;
- Ensuring that present and future public uses are appropriate and compatible:
- Providing long-term continuity and consistency in management direction; and
- Justifying annual budget requests and providing direction for staffing, operations, and maintenance.

Third, the refuge's 1987 Master Plan Final Environmental Impact Statement is outdated. Since its publication, management priorities have changed. For example, the northern population of the bog turtle [Glyptemys (Glyptemys) muhlenbergii], which inhabits the refuge, was listed as threatened in accordance with the Endangered Species Act (ESA) in 1997, and is now managed as a priority species. In addition, Indiana bat [Myotis sodalis, federally endangered (listed in 1967)] maternity colonies were discovered at Great Swamp NWR in 2005. The Indiana bat has also become a management priority at the refuge. Other species that are managed as priority species include the wood turtle [Glyptemys (formerly Clemmys) insculpta, State-threatened (1979)] and blue-spotted salamander [Ambystoma laterale, State-endangered (1974)]. New conservation plans have been developed, which influence refuge management. The priority of habitat management and restoration to control invasive species has grown. Residential development in the surrounding area continues to increase, which has resulted in changes to water quality and quantity in Great Swamp NWR. Additionally, warming of the climate system is now evident from observations of increases in global average air and ocean temperatures, widespread melting of snow and ice, and rising



**USFWS** 

and other stakeholders, and the public.

global average sea level (USFWS 2010a). Climate change has increased the need for research, monitoring, and adaptive management techniques and strategies.

Lastly, as responsible stewards of Federal lands, conveying our vision and priorities for the refuge to our partners, local communities, and interested and affected individuals is imperative.

All of these reasons clearly emphasize the need for the strategic direction a CCP provides. To help resolve management issues and public concerns, the planning process incorporated input from natural resource agencies of New Jersey, affected communities, individuals and organizations, partners

### 1.2 Refuge Overview

Great Swamp NWR encompasses 7,768 acres and is located 26 miles from New York City within the Townships of Chatham, Harding, and Long Hill of Morris County in north-central New Jersey (Map 2-1). Great Swamp NWR is situated north of Interstate 78 and east of Interstate 287. The refuge has an approved acquisition boundary that would allow for refuge expansion to a maximum of 9,429 acres (Map 2-2).

The surrounding area is heavily suburbanized, and as a result, the refuge has become an island of wildlife habitat in a sea of development. The refuge provides vital brooding, nesting, feeding, and resting habitat for a variety of migratory bird species, including waterfowl. Although established primarily for migratory birds, the refuge's mosaic of forested wetlands, emergent wetlands, and various successional stages of upland vegetation provides habitats for a diversity of wildlife species. The refuge has five major impoundments, totaling approximately 570 acres. These impoundments are managed for marsh habitat that contains wetland plant diversity similar to natural marsh habitat in northern New Jersey.

### 1.3 The U.S. Fish and Wildlife Service, Its Policies, and Legal Mandates

This section highlights the U.S. Fish and Wildlife Service (FWS, we, our), the Refuge System, FWS policy, and the laws, regulations, and mandates that directly influenced the development of this CCP.

#### 1.3.1 The U.S. Fish and Wildlife Service and its Mission

The FWS, a bureau of the Department of the Interior (the Department), administers the Refuge System. The FWS's mission is "working with others, to conserve, protect and enhance fish, wildlife and plants and their habitats for the continuing benefit of the American people." Congress entrusts the FWS with the conservation and protection of natural resources, such as migratory birds and fish, federally listed endangered or threatened species, interjurisdictional fish, and certain marine mammals. The FWS also manages national wildlife refuges and national fish hatcheries, enforces Federal wildlife laws and international treaties on importing and exporting wildlife, assists with state fish and wildlife programs, and helps other countries develop wildlife conservation plans.

The FWS manual contains the directives to implement its authorities, responsibilities, and activities. The manual can be viewed on the Web at <a href="http://www.fws.gov/policy/manuals/">http://www.fws.gov/policy/manuals/</a>. Special FWS directives affecting the rights of citizens or the authorities of other agencies are published separately in the Code of Federal Regulations (CFR); the FWS manual does not duplicate these directives (see 50 CFR 1-99 at <a href="http://www.access.gpo.gov/nara/cfr/index.html">http://www.access.gpo.gov/nara/cfr/index.html</a>).

### 1.3.2 The National Wildlife Refuge System and its Mission and Policies

The Refuge System is the world's largest collection of lands and waters set aside specifically for the conservation of wildlife and the protection of ecosystems. Since its establishment in 1903, the Refuge System has grown to 562 national wildlife refuges encompassing more than 150 million acres of lands and waters in all 50 states and several island territories. The Refuge System also includes waterfowl production areas in ten states and four marine national monuments in the Pacific Ocean. Each year, more than 44 million visitors hunt, fish, observe and photograph wildlife, or participate in environmental education and interpretation on refuges (USFWS 2010b).

Of all the laws governing activities on refuges, the Administration Act exerts the greatest influence. In 1997, President Clinton signed into law the Improvement Act, which amended the Administration Act by including a unifying mission for the Refuge System, a new process for determining compatibility of public uses on refuges, and a requirement that each refuge be managed under a CCP developed in an open public process. The Improvement Act states that first and foremost, the Refuge System must focus on wildlife conservation. It also states that the mission of the Refuge System, coupled with the purpose(s) for which each refuge was established, will provide the principal management direction for that refuge.

The mission of the Refuge System is:

"To administer a national network of lands and waters for the conservation, management, and where appropriate, restoration of the fish, wildlife, and plant resources and their

habitats within the United States for the benefit of present and future generations of Americans" – National Wildlife Refuge System Improvement Act; Public Law 105-57.

The Refuge Manual contains policies governing the operation and management of the Refuge System that the FWS manual does not cover, including technical information on implementing refuge policies and guidelines on enforcing laws. The Refuge Manual can be reviewed at refuge headquarters, and the policies that played an instrumental role in developing this CCP can be viewed at <a href="http://www.fws.gov/policy/manuals/part.cfm?series=600&seriestitle=LAND%20USE%20AND%20MANAGEMENT%20SERIES">http://www.fws.gov/policy/manuals/part.cfm?series=600&seriestitle=LAND%20USE%20AND%20MANAGEMENT%20SERIES</a>.

The *Policy on the National Wildlife Refuge System Mission, Goals and Purposes* (601 FW 1) sets forth the Refuge System mission noted above, how it relates to the FWS mission, and explains the relationship of the Refuge System mission and goals, and the purpose(s) of each unit in the Refuge System (USFWS 2006a). In addition, this policy identifies the goals of the Refuge System, as follows:

- Conserve a diversity of fish, wildlife, and plants and their habitats, including species that are endangered or threatened with becoming endangered;
- Develop and maintain a network of habitats for migratory birds, anadromous and interjurisdictional fish, and marine mammal populations that is strategically distributed and carefully managed to meet important life history needs of these species across their ranges;
- Conserve those ecosystems, plant communities, wetlands of national or international significance, and landscapes and seascapes that are unique, rare, declining, or under-represented in existing protection efforts;
- Provide and enhance opportunities to participate in compatible wildlife-dependent recreation (hunting, fishing, wildlife observation and photography, and environmental education and interpretation); and
- Foster understanding and instill appreciation of the diversity and interconnectedness of fish, wildlife, and plants and their habitats.

This policy also establishes management priorities for the Refuge System:

- Conserve fish, wildlife, and plants and their habitats;
- Facilitate compatible wildlife-dependent recreational uses; and
- Consider other appropriate and compatible uses.

The **Policy on Refuge System Planning** (602 FW 1 through 4) establishes the requirements and guidance for Refuge System planning, including CCPs and other step-down management plans (USFWS 2000a). It states that all refuges will be managed in accordance with an approved CCP that, when implemented, will help:

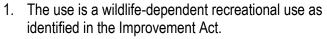
Achieve refuge purposes;

- Fulfill the Refuge System mission;
- Maintain and, where appropriate, restore the ecological integrity of each refuge and the Refuge System;
- Achieve the goals of the National Wilderness Preservation System (NWPS) and the National Wild and Scenic Rivers System; and
- Conform to other applicable laws, mandates, and policies.

The planning policy provides explicit directions and identifies the minimum requirements for developing CCPs. As part of this process, any existing special designation areas, such as Wilderness and Wild and Scenic Rivers, must be reviewed; the potential for any new special designations must be addressed; a wilderness review must be conducted; and a summary of that review must be incorporated into each CCP (602 FW 3) (USFWS 2000b). In addition, this policy also requires the FWS to prepare step-down management plans when required by policy or when necessary to provide strategies and schedules for meeting goals and objectives identified in the CCP (602 FW 4) (USFWS 2000c).

Federal law and FWS policy provide the direction and planning framework for protecting the Refuge System from inappropriate, incompatible, or harmful human activities and ensuring that visitors can enjoy its lands and waters. The **Policy on the** 

Appropriateness of Refuge Uses (603 FW 1) provides a national framework for determining appropriate refuge uses to prevent or eliminate those that should not occur in the Refuge System (USFWS 2006b). It describes the initial decision process the refuge manager follows when first considering whether to allow a proposed use on a refuge. An appropriate use must meet at least one of the following four conditions:





USFWS

- 2. The use contributes to fulfilling the refuge purpose(s), the Refuge System mission, or goals or objectives descried in a refuge management plan approved after October 7, 1997, the date the Improvement Act became law.
- 3. The use follows state regulations for the take of fish and wildlife.
- 4. The use has been found to be appropriate after concluding a specified process. The refuge manager will base the finding of appropriateness on the following 10 criteria:
  - a. Does the FWS have jurisdiction over the use? If not, the FWS has no authority to consider the use.

- b. Is the proposed use consistent with all applicable laws and regulations? Uses prohibited by law are not appropriate.
- c. Is the use consistent with applicable Executive Orders and Department and FWS policies? If the proposed use conflicts with an applicable Executive Order or Department or FWS policy, the use is not appropriate.
- d. Is the use consistent with public safety? If the proposed use creates an unreasonable level of risk to visitors or refuge staff, or if the use requires refuge staff to take unusual safety precautions to assure the safety of visitors or other refuge staff, the use is not appropriate.
- e. Is the use consistent with refuge goals and objectives in an approved management plan or other document? If the proposed use, either itself or in combination with other uses or activities, conflicts with a refuge goal, objective or management strategy, the use is generally not appropriate.
- f. Has the proposed use been previously determined not appropriate? Unless circumstances or conditions have changed significantly, no further analysis is required. If this is the first time the use has been proposed, the FWS may further consider the use.
- g. For uses other than wildlife-dependent recreational uses, is the proposed use manageable within available budget and staff? If the proposed use diverts management efforts or resources away from proper and reasonable management of a refuge activity or wildlife-dependent recreation use, the use is typically not appropriate. The refuge manager may consider volunteers or refuge support groups in evaluating resources available.
- h. Will the use be manageable in the future within existing resources? If the use can be managed to reduce or eliminate impacts to natural and cultural resources, or if limits are clearly established, the use may be further considered by the FWS.
- i. Does the use contribute to the public's understanding and appreciation of the refuge's natural or cultural resources, or does the use benefit the refuge's natural or cultural resources? If not, the use is generally not appropriate (USFWS 2006b).

This policy can be accessed on the Web at http://www.fws.gov/policy/603fw1.pdf.

The **Policy on Compatibility** (603 FW 2) complements the *Policy on the Appropriateness of Refuge Uses* (603 FW 1). Once a refuge manager finds a use appropriate, the use is further evaluated through a Compatibility Determination (CD). The policy provides guidelines for determining compatibility of uses and procedures for documentation and periodic review of existing uses (USFWS 2000d). Highlights of the guidance in that chapter follows:

- The Improvement Act and its regulations require an affirmative finding by the refuge manager on the compatibility of a public use before it is permitted on a national wildlife refuge.
- A compatible use is one "that will not materially interfere with or detract from the fulfillment of the mission of the Refuge System or the purposes of the refuge."

- The Improvement Act defines six wildlife-dependent uses that are to receive enhanced consideration on refuges: "hunting, fishing, wildlife observation and photography, and environmental education and interpretation."
- The refuge manager may authorize those priority uses on a refuge when they are compatible and consistent with public safety.
- When the refuge manager publishes a CD, it will stipulate the required maximum re-evaluation dates: 15 years for wildlife-dependent recreational uses; or, 10 years for other uses.
- However, the refuge manager may re-evaluate the compatibility of a use at any time. For example, sooner than its mandatory date, or even before the CCP process is complete, if new information reveals unacceptable impacts or incompatibility with refuge purposes (603 FW 2.11, 2.12).
- The refuge manager may deny any use, even one that is compatible, based on other considerations such as public safety, policy, or available funding.

The **Policy on Wildlife-Dependent Public Uses** (605 FW 1) of the FWS manual presents specific guidance on implementing a quality, wildlife-dependent recreation program (USFWS 2006c). "Quality" is defined as a program that:

- 1. Promotes safety of participants, other visitors, and facilities;
- 2. Promotes compliance with applicable laws and regulations and responsible behavior;
- 3. Minimizes or eliminates conflict with fish and wildlife population or habitat goals or objectives in an approved plan;
- 4. Minimizes or eliminates conflicts with other compatible wildlife-dependent recreation:
- 5. Minimizes conflicts with neighboring landowners;
- 6. Promotes accessibility and availability to a broad spectrum of the American people;
- 7. Promotes resource stewardship and conservation;
- 8. Promotes public understanding and increases public appreciation of America's natural resources and our role in managing and conserving these resources;
- 9. Provides reliable and reasonable opportunities to experience wildlife;
- 10. Uses facilities that are accessible to people and blend into the natural setting; and
- 11. Uses visitor satisfaction to help define and evaluate programs.

The *Policy on Maintaining Biological Integrity, Diversity and Environmental Health* (601 FW 3) provides guidance on maintaining or restoring the biological integrity, diversity, and environmental health (BIDEH) of the Refuge System, including the protection of a broad spectrum of fish, wildlife, and habitat resources in refuge ecosystems (USFWS 2001a). It provides refuge managers with a process for evaluating the best management direction to prevent the additional degradation of environmental conditions and restore lost or severely degraded components of the environment. It also provides guidelines for dealing with external threats to the BIDEH of a refuge and its ecosystem.

#### 1.3.3 Other Mandates

Although FWS and Refuge System policy and the purpose(s) of each refuge provide the foundation for its



Alexandra Ratay

management, other Federal laws, Executive Orders, treaties, interstate compacts, and regulation on conserving and protecting natural and cultural resources also affect how we manage refuges. The "Digest of Federal Resource Laws of Interest to the U.S. Fish & Wildlife Service" describes many of these laws at <a href="http://www.fws.gov/laws/Lawsdigest.html">http://www.fws.gov/laws/Lawsdigest.html</a>. Below are some noteworthy Federal resource laws that influence the management of Great Swamp NWR.

In response to public demand, the *Refuge Recreation Act* of 1962 (16 U.S.C. 460K–460K–4; Public Law 87-714) was established to assure present or future recreational uses by the public on areas within the national wildlife refuges, game ranges, national fish hatcheries, and other conservation areas administered by the Secretary of Interior for fish and wildlife purposes, given that the recreational uses are compatible with the primary purposes of the conservation area. The Act also provided for public fees, permits, and penalties for violations of regulations, and also authorized the acceptance of donations of funds and property to assist in carrying out its purpose(s). The Act also authorized the

acquisition of land and interests suitable for (1) fish and wildlife-oriented recreation; (2) protection of natural resources; (3) conservation of endangered or threatened species; or (4) carrying out two or more of the above. These lands must be adjacent to or within an existing conservation area (Refuge Recreation Act of 1962).

**Executive Order 12996** was signed by President Clinton in 1996 "to set new direction and ensure new opportunity for wildlife-dependent recreational uses" (USFWS 2008b). This Executive Order defined the conservation mission of the Refuge System, provided guiding principles for management and public use of the refuge system, and identified six compatible wildlife-dependent recreational uses, including hunting, fishing, photography, wildlife observation, environmental education, and interpretation (USFWS 2008a).

The **National Wildlife Refuge System Centennial Act** was passed as part of Public Law 106-408 on November 21, 2000. The purpose of this Act was to establish a commission to promote awareness by the public; develop a long-term plan to meet the priority needs; require an annual report addressing the needs

of the Refuge System; and improve public use programs and facilities (National Wildlife Refuge System Centennial Act).

Of particular note are the Federal laws that require the FWS to identify and preserve its important historic structures, archaeological sites, and artifacts. NEPA mandates our considerations of cultural resources in planning Federal actions. The Improvement Act requires the CCP for each refuge to identify its archaeological and cultural values. Following is a highlight of some cultural and historic resource protection laws that relate to the development of CCPs.

- The Archaeological Resources Protection Act (16 U.S.C. 470aa-470ll; Public Law 96-95, ARPA), approved October 31, 1979 (93 Statute 721) largely supplanted the resource protection provisions of the Antiquities Act of 1906 for archaeological items. ARPA establishes detailed requirements for issuance of permits for any excavation or removal of archaeological resources from Federal or Native American lands. It also establishes civil and criminal penalties for the unauthorized excavation, removal, or damage of those resources; for any trafficking in those removed from Federal or Native American land in violation of any provision of Federal law; and for interstate and foreign commerce if such resources were acquired, transported, or received in violation of any state or local law (Historic Preservation Acts).
- The Archaeological and Historic Preservation Act (16 U.S.C. 469-469c; Public Law 86-523), approved June 27, 1960 (74 Statute 220), as amended by Public Law 93-291, approved May 24, 1974 (88 Statute 174), carries out the policy established by the Historic Sites Act (see below). This Act directs Federal agencies to notify the Secretary of the Interior whenever they find that a Federal or federally assisted licensed or permitted project may cause the loss or destruction of significant scientific, prehistoric, or archaeological data. The act authorizes the use of appropriated, donated or transferred funds for the recovery, protection, and preservation of that data (Historic Preservation Acts).
- The Historic Sites, Buildings, and Antiquities Act (16 U.S.C. 461-462, 464-467; 49 Statute 666) of August 21, 1935, popularly known as the Historic Sites Act, as amended by Public Law 89-249, approved October 9, 1965 (79 Statute 971), declares it a national policy to preserve historic sites and objects of national significance, including those located on refuges. The Act provides procedures for designating, acquiring, administering, and protecting these sites and objects of national significance. Among other things, National Historic and Natural Landmarks are designated under the authority of this act (Historic Preservation Acts). In 1966, the National Park Service (NPS) designated Great Swamp NWR a registered National Natural Landmark under the provisions of the Historic Sites Act of 1935. The refuge was chosen for the registry as an "exceptional example of the natural history of the United States" (USFWS 1987).
- The National Historic Preservation Act of 1966 (16 U.S.C. 470-470b, 470c-470n), Public Law 89-665, approved October 15, 1966 (80 Statute 915), and repeatedly amended, provides for the preservation of significant historical features (buildings, objects, and sites) through a grant-in-aid program to the states. It establishes a National Register of Historic Places and a program of matching grants under the existing National Trust for Historic Preservation (16 U.S.C. 468-468d). This Act establishes an Advisory Council on Historic Preservation, which became a permanent, independent agency in Public Law 94-422, approved September 28, 1976 (90 Statute 1319). The Act created the Historic Preservation Fund, which directs Federal agencies to take into account the effects of their

actions on items or sites listed or eligible for listing on the National Register (Historic Preservation Acts).

■ FWS also has a mandate to care for museum properties it owns in the public trust. The most common are archaeological, zoological, and botanical collections, historical photographs, historic objects, and art. Each refuge maintains an inventory of its museum property. Our Regional museum property coordinator guides refuges in caring for that property and helps us comply with the *Native American Grave Protection and Repatriation Act* and Federal regulations governing Federal archaeological collections. Our program ensures that those collections will remain available to the public for learning and research.

Other Federal resource laws are also important to highlight as they are integral to developing a CCP. The *Wilderness Act of 1964* (16 U.S.C. 1131-1136; Public Law 88-577) establishes a NWPS that is composed of federally owned areas designated by Congress as "Wilderness Areas." The Act directs each agency administering designated wilderness to preserve the "wilderness character" of areas within the National Wilderness Preservation System (NWPS), and to administer the NWPS for the "use and enjoyment of the American people in a way that will leave those areas unimpaired to future use and enjoyment as wilderness". The Act also directs the Secretary of the Interior, within 10 years, to review every roadless area of 5,000 acres or more and every roadless island (regardless of size) within national wildlife refuges and units of the NPS for inclusion in the NWPS (Wilderness Act of 1964). FWS planning policy requires that we evaluate the potential for wilderness on refuge lands, as appropriate, during the CCP planning process. The *Great Swamp Wilderness Act of 1968* designated the eastern portion of the refuge, comprised of 3,660 acres, as Wilderness Area. The Great Swamp NWR wilderness was the first Wilderness Area designated within the Department.

The *Wild and Scenic Rivers Act of 1968*, as amended, selects certain rivers of the nation possessing remarkable scenic, recreational, geologic, fish and wildlife, historic, cultural, or other similar values, preserves them in a free-flowing condition, and protects their local environments (Wild and Scenic River Act of 1968). FWS planning policy requires that we evaluate the potential for wild and scenic rivers designation on refuge lands, as appropriate, during the CCP planning process.

Although the *Endangered Species Act of 1973* (ESA) does not have specific application to the Refuge System, it does affect resource management activities within the Refuge System



USFWS

and intra-agency consultation in accordance with Section 7 of the ESA is conducted as a part of the CCP. The Act encourages the development of state programs and directs Federal agencies to take actions to ensure that actions they carry out, authorize, or fund do not jeopardize any endangered species or their critical habitat (Endangered Species Act of 1973). The Act also provides the authority to acquire land for the conservation of listed threatened or endangered species, using Land and Water Conservation Fund (LWCF) monies.

The *Emergency Wetlands Resources Act of 1986* (Public Law 99-645; 100 Stat. 3582), approved on November 10, 1986, authorized the purchase of wetlands from LWCF monies, removing a prior prohibition on such acquisitions. The Act required the Secretary of the Interior to establish a *National Wetlands Priority Conservation Plan*, required the states to include wetlands in their *Comprehensive Outdoor Recreation Plans*, and transferred to the Migratory Bird Conservation Fund amounts equal to the import duties on arms and ammunition (Emergency Wetlands Resources Act of 1986).

In 1990, the FWS Northeast Region completed a *Regional Wetlands Concept Plan* to provide more specific information about wetlands resources in the Northeast. The plan identifies 850 privately owned wetland sites in 13 northeastern and Mid-Atlantic states that warrant consideration for acquisition using the LWCF. The plan is intended to provide guidance to focus acquisition efforts on vulnerable, scarce, and important wetlands in the Northeast Region (USFWS 1990). Appendix A of the *Regional Wetlands Concept Plan* consists of a list of these wetlands, organized by state, which were identified by the FWS and met the Wetlands Assessment Threshold Criteria. Although wetlands associated with Great Swamp NWR were not identified in appendix A, the list does not represent the only "important" wetland sites in the Northeast. Additionally, the absence of a wetland site in the list does not make it ineligible for acquisition using LWCF monies (USFWS 1990).

### 1.4 Conservation Plans and Initiatives Guiding the Proposed Action

### 1.4.1 U.S. Fish and Wildlife Service Migratory Bird Program Strategic Plan

The Migratory Bird Program completed a 10-year strategic plan in January 2004 (USFWS 2004a). The strategic plan seeks to conserve and manage migratory bird populations and their habitats, and refuges can provide high quality habitat for many migratory birds. Two strategies to achieve these goals are bird population monitoring and habitat management. Refuges contribute to these strategies by conducting biological surveys and managing habitat on a local scale. Great Swamp NWR will use, to the maximum extent practicable, standardized monitoring protocols and habitat assessments, thus contributing to regionwide assessments of population trends and habitat management effects on migratory birds.

#### 1.4.2 U.S. Fish and Wildlife Service Birds of Conservation Concern (2008)

In 1988, an amendment to the Fish and Wildlife Conservation Act of 1980 (100 Public Law 100-653, Title VIII) mandated the FWS "to identify nongame migratory birds that, without additional conservation action, are likely to become candidates for listing under the Endangered Species Act of 1973" (USFWS 2008b). The overall goal of the Birds of Conservation Concern (BCC) report is to accurately identify migratory and non-migratory bird species, which are not currently designated as federally threatened or endangered, that are of highest conservation concern.

The BCC is derived from these major nongame bird conservation plans: Partners in Flight (PIF, species scoring >21), U.S. Shorebird Conservation Plan (species ranking 4 or 5), and North American Waterbird Conservation Plan (species ranking 4 or 5). The BCC encompasses three geographic scales: North American Bird Conservation Initiative (NABCI) Bird Conservation Regions (BCR), FWS Regions, and Nationwide. Bird species included in the report include nongame birds, gamebirds without hunting seasons, subsistence-hunted nongame birds in Alaska, and ESA candidate, proposed endangered or

threatened, and recently delisted species. Population trends, threat distribution, abundance, and relative density were all factors considered (USFWS 2008b). Great Swamp NWR is situated within USFWS Region 5 and BCR 29, and in close proximity to BCR 28 (see section 1.4.3 below).

This report is intended to stimulate coordinated and collaborative proactive conservation actions among Federal, state, tribal, and private partners. It is hoped that by focusing attention on these highest-priority species, this report will promote greater study and protection of the habitats and ecological communities upon which these species depend, thereby contributing to healthy avian populations and communities. The plan can be viewed at:

http://www.fws.gov/migratorybirds/NewReportsPublications/SpecialTopics/BCC2008/BCC2008.pdf

This is one of the plans we used in identifying species of concern in appendix A, and in the development of management objectives and strategies in Goals 1, 2 and 3.

#### 1.4.3 North American Bird Conservation Initiative

NABCI brings together the landbird, shorebird, waterbird, and waterfowl plans into a coordinated effort to protect and restore all native bird populations and their habitats in North America. Conservation partnerships reduce redundancy in the structure, planning, and implementation of conservation projects. The Initiative utilizes BCRs to guide landscape scale, science-based approaches to conserving birds and their habitats (NABCI 2010a). Great Swamp NWR is situated within BCR 29, known as the Piedmont region. BCR 29 extends from northern New Jersey southwest to northeastern Alabama. The Piedmont is a transitional area located between the mountainous Appalachians and the flat coastal plain. This region contains a patchwork of pasture, woodlots, and suburban sprawl, which results in significant bird conservation challenges. Specific bird conservation plans for BCR 29 that apply to Great Swamp NWR include the *Partners in Flight Bird Conservation Plan for the Mid-Atlantic Piedmont* and the *North American Waterfowl Management Plan – Atlantic Coast Joint Venture Waterfowl Implementation Plan* (see below).

BCR 28, known as the Appalachian Mountains region, is situated approximately 7,300 feet northwest of Great Swamp NWR; therefore, priority bird species and habitats identified in this region should also be considered. BCR 28 extends from southern New York southwest to northeastern Alabama and includes the Blue Ridge, the Ridge and Valley region, the Cumberland Plateau, the Ohio Hills, and the Allegheny Plateau. The rugged terrain of this region is dominated by oak-hickory and other deciduous forest types at lower elevations and by various combinations of pine, spruce, hemlock, and fir in higher elevations. Although flatter areas are utilized for agriculture, a majority of this region is covered by forest. The Appalachian Mountain region contains several major rivers which are utilized by various waterfowl species during migration. Specific bird conservation plans for BCR 28 that apply to Great Swamp NWR include the North American Waterfowl Management Plan – Atlantic Coast Joint Venture Waterfowl Implementation Plan (see below).

# 1.4.4 Partners in Flight Landbird Conservation Plan: Physiographic Area 9, Southern New England, and Area 10, Mid-Atlantic Piedmont

PIF was established in 1990 due to increasing concerns for population declines in various species of land birds and to encourage the conservation of bird species not incorporated in existing conservation initiatives. Initially, PIF's focus was on neotropical migratory birds, specifically those species that breed in the Nearctic and winter in the Neotropics; however, its focus was later broadened to include most land birds and other species requiring terrestrial habitat. PIF is a joint effort involving partnerships among Federal, state, and local government agencies, conservation groups, professional organizations, industry, the academic community and private individuals. The three primary concepts underlying PIF's mission are (1) helping species at risk before they become imperiled, (2) keeping both resident and migratory natives birds common in their natural ranges, and (3) encouraging voluntary partnerships for birds, habitats, and humans. PIF's goal is to focus resources on improving monitoring and inventory, research, management,



William Bell

and educational programs for birds and habitats in North America and the Neotropics (Ruth 2006).

PIF utilizes Physiographic Areas to identify priority bird species and habitats in the United States, as well as to provide conservation recommendations and needs for each of these areas. Great Swamp NWR is situated within PIF Physiographic Area 9 (Southern New England) and PIF Physiographic Area 10 (Mid-Atlantic Piedmont). PIF Physiographic Area 9 encompasses portions of Maine, Massachusetts, New Hampshire, Connecticut, Rhode Island, New York, and New Jersey. This physiographic area identifies four priority habitat types, including grassland and agricultural fields, mature deciduous forest, early successional fields and pitch pine barrens, and maritime marsh, and 14 priority bird species, including American black duck and American woodcock (Dettmers and Rosenburg 2000). PIF Physiographic Area 10 encompasses portions of New Jersey,

Pennsylvania, Maryland, Virginia, and West Virginia. This physiographic area identifies three priority habitat types, including deciduous and mixed forests, scrub-shrub and barrens, and agricultural grasslands, and 11 priority bird species, including the American woodcock (Kearney 2003).

We used both plans to identify species of concern in appendix A, and in the development of management objectives and strategies in Goals 1, 2, and 3.

# 1.4.5 North American Waterfowl Management Plan: Atlantic Coast and Appalachian Mountains Joint Venture Waterfowl Implementation Plans

The North American Waterfowl Management Plan (NAWMP), which was originally signed in 1986 by the United States and Canada and later by Mexico in 1994, was the first continental conservation plan developed in response to the significant decline in waterfowl populations observed during the mid-1980s (NAWMP 2004). The plan recognized the need for a collaborative effort to conserve wetlands and waterfowl habitats in North America to sustain and eventually restore waterfowl populations. The original plan describes a 15-year strategy to restore and sustain waterfowl populations by protecting, restoring, and enhancing habitat. The plan committee, including representatives from each nation, has modified the 1986

plan twice to account for biological, sociological, and economic changes that influenced the status of waterfowl and the conduct of cooperative habitat conservation. The most recent modification (2004) updates the needs, priorities, and strategies for the next 14 years, increases stakeholder confidence in the direction of its actions, and guides partners in strengthening the biological foundation of North American waterfowl conservation (NAWMP 2004). The plan was revised in 2012 in response to a number of important changes that have transpired since the 2004 update. The revised plan acknowledges the partnership's successes, outlines major current and future challenges facing waterfowl conservation, and presents new strategic directions for the immediate future. The 2012 revision also pursues formal integration of objectives for waterfowl populations, habitat conservation, and societal needs and desires (NAWMP 2012).

The NAWMP developed self-directed, regionally based partnerships known as joint ventures. These joint ventures were originally created for specific "Waterfowl Habitat Areas of Major Concern in the United States and Canada." Great Swamp NWR is located within the Atlantic Coast Joint Venture (ACJV). The ACJV encompasses 17 states in the Atlantic Flyway of the United States, extending from Maine south to the Commonwealth of Puerto Rico. The ACJV Waterfowl Implementation Plan further defines important geographic areas for waterfowl conservation in the ACJV, including focus areas and planning areas. Great Swamp NWR is partially located within a focus area designated as the Passaic River Basin. Although the primary focus of the ACJV is habitat conservation for waterfowl, the mission of the ACJV continues to evolve to include a more comprehensive method that emphasizes the conservation of all birds (ACJV 2009).

The Appalachian Mountains Joint Venture (AMJV) is located approximately 7,300 feet northwest of Great Swamp NWR; therefore, priority bird species identified for this region are considered in the Great Swamp Habitat Management Plan (HMP). The AMJV is dedicated to the conservation of all native bird populations and their habitats, consistent with major national and international bird conservation plans and the NABCI. The AMJV was originally established in 2003 as a BCR partnership. In 2006, the partnership launched actions to gain recognition, and ultimately to be declared a joint venture. The AMJV was formally recognized as a habitat joint venture by the Service in 2008. The AMJV Implementation Plan was submitted to FWS Division of Bird Habitat Conservation for review on May 30, 2008, and was approved in October 2008 (AMJV 2008).

# 1.4.6 U.S. Fish and Wildlife Service Strategic Plan for Responding to Accelerating Climate Change

According to the Intergovernmental Panel on Climate Change's (IPCC) Fourth Assessment Report (2007), "(w)arming of the climate system is unequivocal, as is now evident from observations of increases in global average air and ocean temperatures, widespread melting of snow and ice, and rising global average sea level... (m)ost of the observed increase in global average temperatures since the mid-20th century is very likely due to the observed increase in anthropogenic greenhouse gas concentrations" (IPCC 2007). The global atmospheric concentration of carbon dioxide (CO<sub>2</sub>), a major greenhouse gas, has increased approximately 35 percent since 1750, primarily due to human activity (IPCC 2007). In New Jersey, long-term data document an increase in average temperature and a rise in sea level that is consistent with observed and predicted global trends (NJDEP 2010). During the 20th century, average global temperatures have risen approximately 1 degree Fahrenheit and sea levels rose approximately 4 to 8 inches. Carbon dioxide emissions due to human activity are projected to further increase global temperatures by 2.5 degrees Fahrenheit to 10.4 degrees Fahrenheit over the period of 1990 to 2100.

Global mean sea level is likely to rise an additional 4 to 35 inches over the same time period (NJDEP 2010). Rising ambient temperatures are expected to have direct and indirect impacts to human health, natural ecosystems, agriculture, and water supply in New Jersey (NJDEP 2010).

In response to accelerating climate change, FWS prepared a plan entitled "Rising to the Urgent Challenges of a Changing Climate: A Strategic Plan for Responding to Accelerating Climate Change in the 21st Century," which was finalized in September 2010 (USFWS 2010a). The goals and objectives of the Strategic Plan fall under three major strategies:

- Adaptation the use of management techniques and strategies, including reactive and anticipatory, to reduce impacts to fish, wildlife and habitats as a result of climate change.
- Mitigation involves reducing the FWS "carbon footprint" by using less energy, consuming fewer
  materials, and altering land management practices with the ultimate intent to become carbon neutral by
  the year 2020.
- Engagement reaching out to FWS employees; our local, national, and international partners in the public and private sectors; our key constituencies and stakeholders; and citizens to join forces with them in seeking solutions to the challenges and threats to fish and wildlife conservation posed by climate change (USFWS 2010a).

The primary purposes of the plan are to present a vision for accomplishing the FWS mission in the face of accelerating climate change and to provide direction for our organization and its employees, defining our role within the context of the Department and the larger conservation community (USFWS 2010a).

# 1.4.7 National Invasive Species Management Plan and the New Jersey Strategic Management Plan for Invasive Species

Executive Order 13112 requires the National Invasive Species Council (Council) to produce a National Invasive Species Management Plan (Invasives Plan) every 2 years. In January 2001, the Council released the first Invasives Plan, which serves as a blueprint for all Federal action on invasive species. Collaboration between the Council and the Fulfilling the Promise team, also known as the National Invasive Species Management Strategy Team, furthered the Invasives Plan to focus on invasive species control and management efforts in the Refuge System. This National Strategy, developed in 2003, provides precise guidance to Regional and field offices, and identifies four primary goals, including (1) increase awareness; (2) reduce impacts to refuge habitats; (3) reduce impacts to neighboring lands; and (4) utilize and develop new integrated pest management approaches (USFWS 2003a). The Invasives Plan focuses on those nonnative species that cause or may cause significant negative impacts and that do not provide an equivalent benefit to society. The plan was updated in 2008, as mandated by Executive Order 13112, to direct Federal efforts to prevent, control and minimize invasive species and their impacts within the five fiscal years (2008 through 2012). The 2008 plan focused upon five strategic goals: Prevention; Early Detection and Rapid Response; Control and Management; Restoration; and Organizational Collaboration. To accomplish these goals, critical support for research, data and information management, education and outreach, and international cooperation is necessary and addressed in the plan (National Invasive Species Council 2008).

The New Jersey Strategic Management Plan for Invasive Species sets forth recommendations pursuant to New Jersey Executive Order #97, which created the New Jersey Invasive Species Council (NJISC) with the responsibility of completing a comprehensive invasive species management plan for the State of New Jersey. NJISC's vision statement is "to reduce the impacts of invasive species on New Jersey's biodiversity, natural resources, agricultural resources and human health through preservation, control and restoration, and to prevent new invasives species from becoming established." The mission of NJISC is to provide coordination and guidance for invasive species activities throughout the State and to act as a liaison for regional and national cooperative efforts. The plan provides a "blueprint" for a cooperative effort among stakeholders to put into practice the actions needed to reduce and manage the invasive species problem in the State.

### 1.4.8 The Nature Conservancy Eco-Regional Plan

The Nature Conservancy has delineated the continental United States into 63 ecoregions, which are large geographic areas that share similar geologic, topographic, ecological, and climatic characteristics. These ecoregions are a modification of the U.S. Forest Service's "Bailey System." Great Swamp NWR is located within the Lower New England/Northern Piedmont (LNE/NP) Ecoregion. This ecoregion extends from southern Maine to northern Virginia, and includes 12 states and the District of Columbia. This ecoregion is characterized by extensive low-relief plains, with low mountains in the north and rolling hills in the south. The till covered north includes glacial features such as former lake basins, eskers and drumlin fields, as well as numerous streams, small lakes, and wetlands (Barbour 2003).

The goal of the LNE/NP Ecoregional Planning Team is to "maintain the long-term viability of all native plant and animal species and examples of all natural communities across their natural ranges of occurrence and variation within the ecoregion while maintaining the natural processes critical to ensuring long-term ecological integrity" (Barbour 2003). Particularly, the conservation objectives adopted by the planning team are:

- To ensure the continued existence of the matrix communities found in the ecoregion and restore the natural processes, including succession, to promote the development of mature (old growth) stands;
- To protect multiple viable examples of all the region's natural communities through the development of a portfolio of conservation areas. The examples should represent the range of variability found within each of the communities in the ecoregion;
- To incorporate into the portfolio viable examples of all declining, disjunct, or otherwise vulnerable species, with the goal of protecting multiple viable populations of each species in the variety of habitats and ecological contexts in which it naturally occurs; and
- To protect the full array of aquatic species found within the ecoregion.

The LNE/NP Ecoregion is further classified into subregions and subsections. Eighteen subsections have been characterized within the ecoregion, each of which was utilized in the planning process to set geographic distribution goals for species targets (Barbour 2003). The Great Swamp NWR is located within the Northern Piedmont Subregion and the Gettysburg Piedmont Lowland Subsection (221Da).

### 1.4.9 Significant Habitats and Habitat Complexes of the New York Bight Watershed

The FWS Southern New England-New York Bight Coastal Ecosystems Program prepared this report for the purpose of assessing the status of regionally significant native fish, wildlife, and plant populations and their essential habitats in the New York Bight region, especially those requiring immediate or long-term protection, conservation, enhancement and/or restoration (USFWS 1997a). The study also determined, delineated and described specific habitats or habitat complexes of regional importance or significance. Significance of a site or resource refers to its "relative regional importance to one or more life history stages or seasonal use periods of Federal or State trust species and other species of special emphasis or concern" (USFWS 1997a). The FWS worked closely with resource agencies of New York and New Jersey, including fish and wildlife agencies and endangered, non-game, and natural heritage programs, to develop target species lists for each state and to compile comprehensive list of species of special emphasis specific to the watershed as a whole (USFWS 1997a). The list of species of special emphasis developed for the New York Bight study area includes 114 species of invertebrates; 232 species of birds; 31 species of amphibians and reptiles; 38 species of mammals; 99 species of fish; nearly 500 species of plants; and 82 natural communities (USFWS 1997a). These species include a number of focus groups of Federal and State trust species in the Bight.

Great Swamp NWR is located in the southwest portion of the Passaic Meadows Habitat Complex (Complex #24), which is situated within the Piedmont Lowlands Physiographic Region (Northern Triassic Lowlands) of the New York Bight watershed. The wetlands within this complex support regionally significant populations of fish and wildlife, and are particularly significant for seasonal concentrations of waterfowl and

waterbirds (USFWS 1997b). The New Jersey Natural Heritage Program recognizes four Priority Sites of Biodiversity within the habitat complex, including Great Swamp, all of which have a biodiversity rank of B4 (moderate biodiversity significance) (USFWS 1997b). This report also identifies threats and special problems, as well as conservation recommendations, for this habitat complex.

# 1.4.10 National Fish Habitat Action Plan

The National Fish Habitat Action Plan (NFHAP) was originally prepared in 2001



Kathy Reutlinger

through the Association of Fish and Wildlife Agencies (AFWA) and in collaboration with FWS, the National Oceanic and Atmospheric Administration (NOAA) National Marine Fisheries Service and other key partners. The second edition of the NFHAP was released in 2012, which includes new objectives to further direct protection, restoration, and enhancement efforts for fish habitats nationwide (NFHAP 2012). The mission of the NFHAP, which has not changed since 2001, is to protect, restore and enhance the nation's fish and aquatic communities through the establishment of Fish Habitat Partnerships (NFHAP 2006). The NFHAP set a goal of developing at least 12 strong partnerships, similar to scale as the NAWMP. Fish Habitat Partnerships are established around important aquatic habitats and distinct geographic areas, keystone fish species, and/or system types. In 2012, 18 Fish Habitat Partnerships are established and

working, while four candidate partnerships are awaiting formal recognition (NFHAP 2012). Great Swamp NWR is situated within the Eastern Brook Trout Joint Venture (EBTJV), which was formally established in 2005 and encompasses 17 states from Maine to northern Georgia. The management priorities of EBTJV's Mid-Atlantic Region, which includes northern New Jersey, Pennsylvania, Maryland, West Virginia, and Ohio, are as follows (Eastern Brook Trout Joint Venture, 2010):

- Protect the 23 intact watersheds remaining;
- Improve water quality;
- Promote and restore riparian forest; and
- Remove and prevent exotic fish.

Development in the Mid-Atlantic Region has resulted in warmer water temperatures due to the loss of forest shading along streams, heated runoff from paved surfaces, over-widening of streams, and loss of physical habitat and cover in streams (Eastern Brook Trout Joint Venture, 2010). EBTJV's "Conserving the Eastern Brook Trout: Action Strategies" report (2008) provides rangewide, regional, and state-level goals, objectives, and strategies designed to achieve the overall principle goals of the EBTJV.

#### 1.4.11 New Jersey Wildlife Action Plan

In November 2001, Congress signed the Department of the Interior and Related Agencies Appropriations Act of 2002, which established the State Wildlife Grants (SWG) program. The SWG program provides funds to state wildlife agencies for the conservation of fish and wildlife and their habitats. The program required that each state develop a Comprehensive Wildlife Conservation Strategy by October 1, 2005 in order to qualify for and ensure future Federal grant funding (NJDEP 2008a). The 2002 Act was later replaced by the 2007 Administrative Guidelines for SWG due to emerging issues that would require additional review and because the original guidelines became obsolete (USFWS 2006d).

The New Jersey Division of Fish and Wildlife (NJDFW), in collaboration with the general public, New Jersey conservation groups, and other stakeholders including the FWS, developed the New Jersey Wildlife Action Plan (NJWAP) for the conservation of the State's species of greatest conservation need. This plan, formerly known as the Comprehensive Wildlife Conservation Strategy, was originally submitted on October 1, 2005; however, due to a limited public comment period, the plan received conditional approval and was later resubmitted to the FWS on August 4, 2006. Since then, several revisions have occurred for clarification and enhancement to ensure necessary conservation objectives are not overlooked. The most recent version is dated January 23, 2008 (NJDEP 2008a).

The NJWAP identifies Great Swamp NWR as a "significant natural area" in New Jersey (NJDEP 2008a). To better assess conservation needs, goals, and priorities, the NJWAP uses the five ecoregions and 26 conservation zones already identified in the New Jersey Department of Environmental Protection (NJDEP) Landscape Project (NJDEP 2008b). Great Swamp NWR lies within the Piedmont Plains ecoregion and the Northern Piedmont Plains conservation zone. Of the nearly 200 species identified as Wildlife of Greatest Conservation Need in the NJWAP, 90 species are known to occur within Great Swamp NWR and two have been extirpated but are potential candidates for reintroduction (sedge wren and ruffed grouse). In addition to sensitive species, the NJWAP identifies habitat needs and priorities for each ecoregion and conservation

zone. Forests are identified as a high priority for the Northern Piedmont Plains conservation zone. Great Swamp NWR has the largest forested patch in this conservation zone. In addition, Great Swamp NWR also has significant areas of forested, scrub-shrub and emergent wetlands that serve as habitat for a variety of birds, reptiles, and amphibians, including the federally listed threatened bog turtle.

# 1.4.12 Partners in Amphibian and Reptile Conservation, National State Agency Herpetological Conservation Report (Draft 2004)

Partners in Amphibian and Reptile Conservation (PARC) was created in response to the increasing, well-documented national declines in amphibian and reptile populations. Many consider it the most comprehensive effort in herpetofaunal conservation. PARC members come from state and Federal agencies, conservation organizations, museums, the pet trade industry, nature centers, zoos, the power industry, universities, herpetological organizations, research laboratories, forest industries, and environmental consultants. Its five geographic regions – Northeast, Southeast, Midwest, Southwest, and Northwest – can focus on national and regional challenges in herpetofaunal conservation. Regional working groups allow for region specific communication. The Northeast working group has developed "Model State Herpetofauna Regulatory Guidelines," which provides specific habitat management prescriptions for the benefit of different taxonomic groups of herpetofauna (NEPARC Undated). In addition, the working group also developed a "Northeast Amphibian and Reptile Species of Regional Responsibility and Conservation Concern" report (NEPARC 2010). These guidance documents were consulted during the development of strategies for this CCP.

The National State Agency Herpetological Conservation Report (NHCR) is a draft summary report (PARC 2004) sponsored by PARC that provides a general overview of each state wildlife agency's support for reptile and amphibian conservation and research through September 2004. The report identifies amphibian and reptile species of concern for each state. Each state report was compiled in cooperation with its agency's lead biologist on herpetofaunal conservation. The purpose of the report is to facilitate communication among state agencies and partner organizations throughout the PARC network to identify and address regional and national herpetological priorities. The report can be accessed at <a href="http://www.parcplace.org/documents/PARCNationalStates2004.pdf">http://www.parcplace.org/documents/PARCNationalStates2004.pdf</a>.

PARC intends to expand the scope of the NHCR to include other states, provinces, and territories. It will include other state agencies that are supporting herpetological conservation and research, such as transportation departments, park departments, and forest agencies. The next NHCR report will integrate a list of the Species of Conservation Concern into each state's comprehensive conservation wildlife strategy.

### 1.4.13 Bog Turtle Northern Population Recovery Plan

Public Law 100-478 (102 Stat 2306), enacted in October 1988 under the ESA, requires the Secretary of Interior to develop and review recovery plans for listed species, unless such a plan would not promote the conservation of a particular species (USFWS 2008c). The northern population of the bog turtle was listed as a federally threatened species in November 1997. As a result, the Bog Turtle Northern Population Recovery Plan was developed and later approved on May 15, 2001. The overall objective for the recovery plan is to protect and maintain existing populations of this species and its habitat, enabling its eventual removal from the Federal list of endangered and threatened wildlife and plants.

To facilitate recovery, the northern population is divided into five recovery units and their subunits. The Great Swamp NWR bog turtle population lies within the Hudson River/Housatonic Unit, Hudson River Watershed Subunit. Four recovery criteria were established to set the threshold for determining when the recovery objective has been met. Those criteria pertain to population and habitat goals, monitoring programs, illicit trade, and habitat management. One criterion for the Hudson River Watershed Subunit is to protect at least 10 viable bog turtle populations and sufficient habitat to ensure they can be sustained. In addition to listing goals and criteria and describing bog turtle ecology and life history, the Recovery Plan identifies nine specific recovery tasks. The tasks are specific actions that, when fully implemented, should lead to meeting the recovery objective. Refuge staff will contribute to the following recovery tasks on the Great Swamp NWR, within their authority and in cooperation with the recovery team:

- 1) Protect known and extant populations and habitat using existing regulations.
- 2) Secure long-term protection of bog turtle populations.
- 3) Conduct surveys of known, historical, and potential bog turtle habitat.
- 4) Investigate the genetic variability of the bog turtle throughout its range.
- 5) Reintroduce bog turtles into areas from which they have been extirpated or removed.
- 6) Manage and maintain bog turtle habitat to ensure its continuing suitability for bog turtles.
- 7) Manage bog turtle populations at extant sites, where necessary.
- 8) Conduct an effective law enforcement program to halt illicit take and commercialization of bog turtles.
- 9) Develop and implement an effective outreach and education program about bog turtles (USFWS 2001b).

#### 1.4.14 Indiana Bat Recovery Plan

In 1967, the FWS listed the Indiana bat as federally endangered due to significant population declines documented at their seven major hibernacula in the Midwest. At the time of their listing, the Indiana bat population was approximately 883,300 (USFWS 2007a). Surveys conducted in 2007 estimated the rangewide population at approximately 468,184. Winter surveys conducted in 2007 at known Priority 1 and 2 hibernacula sites in New Jersey estimated the population at 659 (USFWS 2008d). As of October 2006, FWS had records of existing winter populations at approximately 281 hibernacula in 19 states and 269 maternity colonies in 16 states (USFWS 2007a). In 1992, Indiana bats were found hibernating in three areas near Hibernia, New Jersey. Great Swamp NWR confirmed the occurrence of maternity colonies in 2005.

Similar to the original recovery plan, the 2007 Revised Draft Indiana Bat Recovery Plan continues emphasize protection of hibernacula, but also increases the focus on summer habitat and proposes use of four Recovery Units: Ozark-Central, Midwest, Appalachian Mountains, and Northeast. Great Swamp NWR is located within the Northeast Recovery Unit and within the Eastern Broadleaf Forest Ecoregion Division (USFWS 2007a).

The primary goal of the recovery plan is to reclassify the Indiana bat to federally threatened, with an ultimate goal of removing the species from the Federal list of threatened and endangered wildlife. The reclassification of the Indiana bat will be attained through the achievement of the following objectives: (1) permanent protection of 80 percent of Priority 1 hibernacula; (2) a minimum overall population number equal to the 2005 estimate (457,000); and (3) documentation of a positive population growth rate over five sequential survey periods. Similarly, delisting of the Indiana bat will be attained by addressing the following: (1) permanent protection of 50 percent of Priority 2 hibernacula; (2) a minimum overall population number equal to the 2005 estimate; and (3) continued documentation of a positive population growth rate over an additional five sequential survey periods (USFWS 2007a).

During the winter of 2006-2007, the first documented case of White-Nose Syndrome (WNS) was reported in New York. WNS is characterized by the colonization of a psychrophilic, or "cold-loving," fungus on the muzzle, ears, and flight membranes of hibernating bats (Blehert, et al., 2008); however, the presence of the fungus is typically only observable on approximately half of bats affected. The fungus has been identified as Pseudogymnoascus destructans, previously referred to as Geomyces destructans. Affected bats may exhibit low body weights and abnormal behaviors, including early emergence from hibernation and movement to colder areas of caves. WNS quickly spread to hibernacula of several other New England states the following winter. During the time from 2008 to 2009, the syndrome spread as far south as Virginia and included the states of New Jersey and Pennsylvania. Since it was first documented, WNS has been confirmed in 25 states and 5 Canadian provinces (USFWS 2012d; USFWS et al. 2014). WNS has been confirmed in states as far west as Arkansas and Missouri (USFWS et al. 2014). More than 5.5 million hibernating bats have died since WNS was documented in 2006 (USFWS 2012d). In some hibernacula (caves or mines where bats hibernate in winter), approximately 90 to 100 percent of bats are dying (USFWS 2010c). The majority of bats dying in the Northeast have been little brown bats (*Myotis lucifugus*); however, WNS has also affected tri-colored (Perimyotis subflavus), Northern long-eared (Myotis septentrionalis), big brown (Eptesicus fuscus), Eastern small footed (Myotis leibii), and Indiana bats (USFWS 2010c).

In 2009, WNS was confirmed in five hibernacula in New Jersey, including Hibernia mine, both Mount Hope mines, and Upper and Lower Copper mines (NJDEP 2009a). Data suggests that at least some of the refuge's Indiana bats winter in Hibernia and Mount Hope mines (Kitchell 2011). A majority of the bats hibernating in Hibernia mine are little brown bats, with lesser amounts of Indiana bats and Northern longeared bats (Valent 2011). Visual signs of the fungus and behavioral changes were observed in Hibernia mine in January 2009 and mortality was evident from March to April 2009 (Valent 2011). In February 2010, NJDFW estimated 93 percent mortality in Hibernia mine (Valent 2011). The presence of WNS in New Jersey has resulted in at least a 50 percent decline in *Myotis* species (Valent 2011). Potential declines were documented at the refuge post-WNS; however, detecting WNS-related impacts on the maternity colony is extremely difficult in absence of substantial baseline data and significant mist netting survey efforts. Data collected at the refuge between 2006 and 2010 indicates that peak emergence counts showed a potential decline in Indiana bat colony size. Although few bats showed evidence of wing scarring, significant changes in both the bat population and in the proportion of reproductive females were evident following the onset of WNS. Survey results also indicated substantial declines in little brown bat populations; declines in Indiana bat and Northern long-eared bat populations; and significant increases in big brown bat populations after the onset of WNS (Kitchell and Wight undated).

In 2011, the <u>National Plan for Assisting States</u>, <u>Federal Agencies</u>, <u>and Tribes in Managing White-Nose Syndrome in Bats</u> was published by a team of federal, state, tribal and non-governmental partners to

address the spread and impact of white-nose syndrome. The plan provides a framework for coordinating and managing the national investigation and response to WNS (USFWS 2014).

#### 1.4.15 American Woodcock Conservation Plan

Since surveys were first implemented in the mid-1960s, significant declines in both the central and eastern populations of American woodcock have been observed. Population declines are thought to be a result of early successional forest habitat loss and degradation. Long-term trends indicate that woodcock population declines for the Eastern region are 1.9 percent per year (Woodcock Task Force et al., 2008). In the parts of the Piedmont region (BCR 29) that are covered by the Singing-Ground Survey (Virginia, Maryland, Pennsylvania, and New Jersey), there have been long-term declines (1968-2004) of 3.25 percent per year for breeding woodcocks (Palmer 2008). The largest decline in singing males was recorded in New Jersey at 83 percent (population estimates: 1970-75 = 5,243; current = 909) (Palmer 2008).

The 2008 American Woodcock Conservation Plan documents woodcock population trends from the early 1970s through 2005 and provides landscape-level habitat management recommendations. The goal of this plan is to prevent further decline of woodcock populations and to eventually achieve positive population growth (Woodcock Task Force et al., 2008). According to the plan, 203,698 acres of manageable early successional habitat must be created and/or maintained in New Jersey to provide suitable woodcock habitat, to eliminate the population deficit (4,334 singing males), and to return densities to those observed during the early 1970s (Palmer 2008).

#### 1.4.16 Other Information Sources

The following plans and resources were also consulted as we refined our management objectives and strategies, especially those with a local context.

#### Continental or National Plans

- U.S. Geological Survey National Wetlands Research Center Strategic Plan: 2010-2015 (USGS 2010); available at http://www.nwrc.usgs.gov/about/5-year-plan.htm.
- National Audubon Society Watchlist (Audubon Society 2007); available at http://birds.audubon.org/2007-audubon-watchlist.

### Regional Plans

- U.S. Fish and Wildlife Service Region 5 Strategic Plan, Fiscal Year 2007 to 2011, Partners for Fish and Wildlife Program, Coastal Program (USFWS 2007b); available at <a href="http://www.fws.gov/partners/Strategic\_Plans/Regions/Final\_rR5\_Partners\_and\_Coastal\_Strategic\_Plans/20.pdf">http://www.fws.gov/partners/Strategic\_Plans/Regions/Final\_rR5\_Partners\_and\_Coastal\_Strategic\_Plans/20.pdf</a>.
- Ducks Unlimited International Conservation Plan–Mid-Atlantic Coast (Ducks Unlimited 2005); available at http://www.ducks.org/conservation/conservation-plan/international-conservation-plan.

#### State Plans

- New Jersey Landscape Project, New Jersey Endangered and Nongame Species Program (Niles et al., 2012); available at http://www.state.nj.us/dep/fgw/ensp/landscape/.
- 2008-2012 New Jersey Statewide Comprehensive Outdoor Recreation Plan (NJDEP 2007a; available at http://www.nj.gov/dep/greenacres/pdf/scorp.pdf.
- New Jersey State Development and Redevelopment Plan

  —Final Draft (New Jersey State Planning Commission 2010); available at <a href="http://www.nj.gov/dca/divisions/osg/">http://www.nj.gov/dca/divisions/osg/</a>.

#### Local Plans

 Great Swamp Watershed Management Plan (Browne 1997); available at http://www.greatswamp.org/Education/WatershedPlan.htm.

### 1.5 Refuge Establishment, History and Purpose

In 1959, the Port Authority of New York and New Jersey announced plans to consider Great Swamp as a potential site for a commercial jet airport. As a result of major opposition, local citizens formed the Great Swamp Committee of the North American Wildlife Foundation, and through a national campaign, raised 1 million dollars to acquire nearly 3,000 acres. The Foundation began acquiring these lands in 1960 with the intention to donate this area to the United States. Great Swamp NWR was established by an act of Congress on November 3, 1960 and formally dedicated in 1964, primarily under the authorities of the

Migratory Bird Treaty Act of 1918 (16 USC 703-711) and the Migratory Bird Conservation Act of 1929 (USC 715-715s, 45 Stat. 1222) as amended, for the following purpose:

"...for use as an inviolate sanctuary, or for any other management purpose, for migratory birds."

Based upon land acquisition documents and authorities, additional refuge purposes were identified as follows:



Jerry Quinlan

- "...suitable for (1) incidental fish and wildlife-oriented recreational development, (2) the protection of natural resources, (3) the conservation of endangered species or threatened species ..." (16 U.S.C. 460k-1, Refuge Recreation Act);
- "... the conservation of the wetlands of the Nation in order to maintain the public benefits they provide and to help fulfill international obligations contained in various migratory bird treaties and conventions ..." (16 U.S.C. 3901(b), Emergency Wetlands Resources Act of 1986); and

"... to conserve (A) fish or wildlife which are listed as endangered species or threatened species .... or (B) plants ..." (16 U.S.C. 1534, Endangered Species Act of 1973).

As stated in a letter, dated 1962, from FWS Director Daniel H. Janzen to U.S. Congressman, Peter H.B. Frelinghuysen, Jr. of the New Jersey Fifth Congressional District, which covered most of Morris County:

"The major objective of this refuge, other than to provide protection and preservation of the migratory waterfowl resource, is to provide an outdoor laboratory which will permit the people of the heavily populated surrounding area to engage in the above pursuits" (USFWS 1987).

Personal communication with refuge staff and review of available records support that all tracts of land were acquired under the primary purposes of Great Swamp NWR. Any potential conflicts are researched and resolved by a FWS Solicitor prior to acquisition. No existing land acquisition uses conflicting with the refuge's purposes were identified.

### 1.6 Refuge Administration

The refuge staff currently consists of the following permanent positions: a Wildlife Refuge Manager; Deputy Wildlife Refuge Manager; Contaminants Biologist; Wildlife Biologist; Visitor Services Manager; Visitor Services Specialist; Engineering Equipment Operator; Land Management Law Enforcement Officer; and Maintenance Worker. The refuge also includes one temporary staff: an administrative assistant. The refuge also partially funds a temporary Fish and Wildlife Biologist stationed at Wallkill River NWR who also works at Great Swamp and Cherry Valley NWRs. An Administrative Officer located at Wallkill River NWR provides part-time support to Great Swamp NWR for budget, bill paying, purchases, and payroll.

### 1.7 Refuge Operational Plans ("Step-Down" Plans)

The FWS Manual's "Refuge Planning Policy" (Part 602, chapter 4) lists more than 25 step-down management plans that are generally required on refuges. Those plans contain specific strategies and implementation schedules for achieving refuge goals and objectives. Some plans require annual revisions, while others require revision every 5 to 10 years. Some require additional NEPA analysis, public involvement, and compatibility determinations before they can be implemented.

The following step-down plans are complete and up-to-date:

- Annual Wetlands & Water Management Program for Managed Wetlands (completed 2003).
- Upland Habitat Management Plan (completed 1988; will be superseded by the upcoming HMP).
- Wildlife Inventory Plan (completed 1987; to be updated after HMP and CCP completion).
- Wildland Fire Management Plan (updated in 2008).
- Deer Hunting Plan [updated in 2009 (draft)]

- Annual Deer Hunting Program (completed 2014).
- Chronic Wasting Disease Surveillance and Contingency Plan (completed 2008).
- Migratory Bird Disease Contingency Plan (completed 2003).
- Animal Control Management Plan (completed 1990).
- Disease Contingency Plan (2003).

The following plans are to be completed for the Great Swamp NWR:

- An HMP, immediately following CCP approval.
- A Wilderness Stewardship Plan, within 2 years of CCP approval.
- Visitor Services Plan (VSP), within 2 years of CCP approval.
- Fire Management Plan (FMP), within 5 years of CCP approval.
- Operation and Maintenance Plan, within 5 years of CCP approval.
- Hunting Plan, within 1 year of CCP approval.
- Population Management Plan, within 10 years of CCP approval.
- Law Enforcement Plan, within 5 years of CCP approval.

See section 3.2.1 for additional details regarding developing refuge step-down plans.

### 1.8 Refuge Vision Statement

Our planning team has developed this vision statement to provide a guiding philosophy and sense of purpose in the CCP.

Great Swamp National Wildlife Refuge is a rich natural oasis immersed within the bustling New Jersey-New York metropolitan area. At Great Swamp migrating birds feed and rest amongst whispering trees while butterflies flitter through wildflower-laced meadows. Turtles bask in the warm summer's sun, as the drum of a red-headed woodpecker echoes across an expansive marsh. Barred owls break the evening silence with unmistakable calls from deep within the forest while frogs chorus in excited trills and croaks in the wet meadows. These sights and sounds are the very same ones that were heard by the Lenape Tribes centuries before.

Great Swamp is an ecological treasure that invites people to engage with the natural world in ways that are educational, memorable, and rewarding. Visitors are refreshed by the beauty, peace and solitude of this

wild and natural setting, where wildlife comes first. Vital partners continue working together to protect the Great Swamp and its watershed to ensure its myriad of benefits for future generations.

# 1.9 Refuge Goals

Our planning team has developed the following goals for the refuge after a review of legal and policy guidelines, the FWS mission, regional plans, refuge purposes, our vision for the refuge, and public comments. All of these goals fully conform to and support national and regional mandates and policies.

**Goal 1**: Provide high quality diverse freshwater emergent wetlands with naturally varying hydric regimes, including wet meadows, freshwater emergent marsh, and open water wetland habitats dominated by native plants for migratory birds, endangered and threatened species, and priority conservation species.

**Goal 2**: Create and maintain an interspersion of scrub-shrub, grassland and successional wet meadows comprised of native vegetation at various successional stages to enhance breeding and foraging habitat for priority species on conservation concern.

**Goal 3**: Maintain a mosaic of wetland and upland forest, consisting of native understory species of varying densities and structure, to maximize the potential utilization by priority resources of concern.

**Goal 4**: Provide opportunities for visitors of all ages and abilities to enjoy wildlife-dependent recreation, appreciate the cultural and natural resources of Great Swamp National Wildlife Refuge, and increase their understanding and support of the refuge's mission.

**Goal 5**: Collaborate with the local community and partners to complement biological and visitor services programs on the refuge and throughout the watershed.

# **Chapter 2**



Deborah Lewinson

# **The Planning Process**

- The Comprehensive Conservation Planning Process
- Issues, Concerns, and Opportunities

# 2.1 The Comprehensive Conservation Planning Process

FWS Policy (602 FW 3) establishes an eight-step planning process that also facilitates compliance with NEPA (see figure 2-1 below). The full text of the policy and a detailed description of the planning steps can be viewed on the Web at <a href="http://policy.fws.gov/602fw3.html">http://policy.fws.gov/602fw3.html</a>. We followed the process depicted in the figure below in developing this CCP.

Our refuge planning began informally in 2008 to become familiar with the planning process and to start collecting information on refuge resources and public use. Subsequently, we initiated State and Tribe involvement in September 2008. An initial strategy meeting between the refuge staff and Regional Office staff was held at the refuge in July 2009. We assembled our core planning team, which consists of refuge staff, Regional Office staff, and a representative from the NJDFW. One major outcome of this meeting was a timetable for accomplishing the major steps in the planning process.

In July 2010, our public scoping period began. We mailed approximately 500 copies of the initial CCP planning announcement newsletter to local conservation and interest groups; research organizations; local, State and Federal government agencies; federally recognized Tribes; and interested individuals. We also posted the July newsletter on the refuge's website to reach a broader audience. Announcement of the CCP/EA was published in the *Federal Register* on July 19, 2010 (Volume 75, Number 137). We also held two public scoping meetings at the Chatham Township Municipal Building on July 28, 2010 at 1:00 and 6:00 PM. These meetings were advertised in news releases, our first newsletter, and local bulletin boards. A total of 31 attendees, including six organizations, participated in the public scoping meetings. A total of 21 written comments from both individuals and organizations were received, including seven comments via email and 14 comments via standard letter or comment card. Public comments included concerns and suggestions on maintenance, public use and access; natural resource management; endangered and threatened species; hunting and animal welfare; and regional or global environmental issues, including water quality, air quality and global warming. These comments influenced the development of issues and alternatives in the draft CCP/EA.

In September 2010, our core planning team was expanded to include Amy S. Greene Environmental Consultants, Inc. (Flemington, New Jersey).

In October 2010, the U.S. Geological Survey (USGS) began conducting a visitor survey at the refuge, which included two sampling periods, one of which was completed in the fall of 2010 and the other in the spring of 2011. The survey is designed to help us gain further insight into visitors' desires and concerns regarding public use opportunities and facilities at Great Swamp NWR. A total of 336 visitors agreed to participate in the survey during the two sampling periods. In all, 219 visitors completed the survey for a 67 percent response rate and  $\pm 5$  percent margin of error at the 95 percent confidence level.

In January 2011, we released a second planning update newsletter to everyone on our mailing list. This update summarized the public comments we had received from meetings and by mail, and provided an update on the progress of the CCP planning process.

In March 2011, we hosted a 2-day alternatives workshop to discuss ideas, issues, and opportunities for the refuge as part of the planning process, with one day focusing on ecosystems and natural resources and the other focusing on public use and visitor services. Participants of the ecosystems and natural resources

workshop included the core planning team, other refuge staff, and representatives from the Natural Resources Conservation Service, Friends of Great Swamp NWR, The Nature Conservancy, and The Land Conservancy of New Jersey. Participants of public use and visitor services workshop included the core planning team, other refuge staff, and representatives from the Somerset County Park Commission Environmental Education Center, The Raptor Trust, Friends of Great Swamp NWR, NPS Morristown National Historical Park, Alliance of New Jersey Environmental Education, and American Museum of Natural History. Comments from the workshops were carefully considered in the development of the CCP.

In February 2012, we distributed our third planning update newsletter. This newsletter provided a status update on the CCP planning process, a summary of draft alternatives, an updated vision statement, and a planning timeline.

In June 2012, we submitted the draft CCP/EA to the FWS Regional Office for review.

In May 2014, we released our fourth planning update newsletter to everyone on our mailing list. This newsletter announced the release of the draft CCP/EA. It also provided a summary of draft alternatives, an updated vision statement, draft refuge goals, and public scoping meeting locations, dates, and times. On May 14, 2014, we published a Notice of Availability (NOA) in the *Federal Register* announcing the release of the draft CCP/EA to the public for a 45-day comment period from May 14 to June 30, 2014.

Two public scoping meetings were held to provide a presentation on the draft CCP/EA and to give attendees the opportunity to ask questions and submit comments. Meetings were hosted at the Chatham Township Municipal Building on June 11, 2014 at 10:00 AM and at the Long Hill Township Municipal Building on June 12, 2014 at 6:30 PM. In addition, hardcopies of the draft CCP/EA were made available for the public to review at Headquarters, the Visitor Center, and four local libraries, including Bernards Township, Long Hill, Library of the Chathams, and Harding. We received 80 letters, calls, or emails representing individuals, organizations, and State agencies, and had approximately 40 people attend the two public meetings. We reviewed and summarized all comments received, wrote responses, and revised the CCP during July, August and September 2014. Our responses to public comments are in appendix G.

We submitted the final CCP to our Regional Director for approval in September 2014. The Regional Director determined that a FONSI was warranted (see appendix E), and that our analysis was sufficient to simultaneously issue a decision adopting this CCP for the refuge. We announced the final decision by publishing a NOA in the Federal Register of the final CCP.

We will evaluate our accomplishments under the CCP each year. If future monitoring or new information results in the prediction of a significant impact, it will require further analysis.

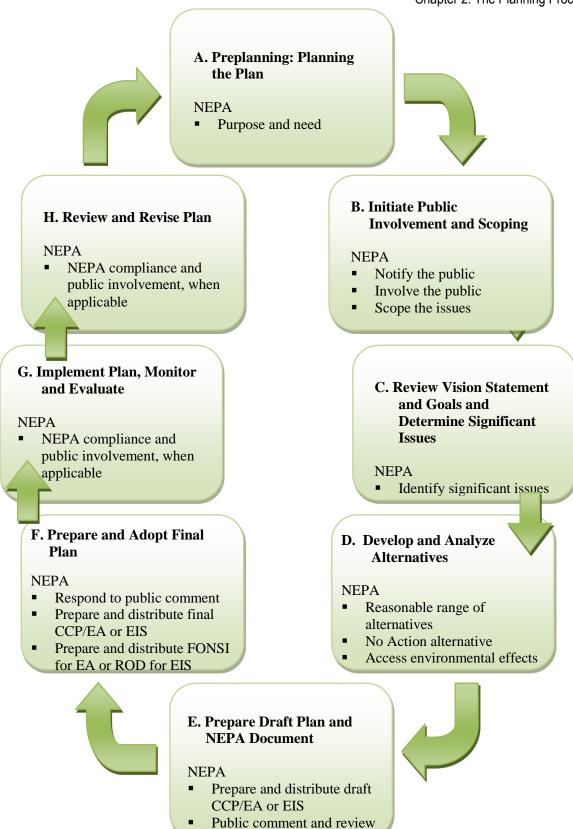


Figure 2-1: The Comprehensive Conservation Planning Process and its Relationship to the NEPA.

# 2.2 Issues, Concerns, and Opportunities

We define an issue as "any unsettled matter requiring management decision." Issues can include an "initiative, opportunity, resource management problem, threat to a resource, conflict in use, or a public concern." Issues arise from many sources, including refuge staff, other FWS programs, state agencies, other Federal agencies, our partners, neighbors, user groups, or Congress. One of the distinctions among the proposed management alternatives is how each addresses those issues.

We developed a list of issues, concerns, opportunities, and other items requiring a management direction from public meeting and planning team discussions. The following summary provides a context for the issues that arose during the planning process.

#### Habitat and Species Management

- How to manage and maintain habitat for priority species, such as waterfowl.
- How to balance management of and maximize the benefits from various habitat types, including opportunities to improve grassland bird habitat.
- How to best manage habitat for endangered and threatened species.
- How to prioritize invasive species management.

#### Public Use

- How to expand outdoor education opportunities, including opportunities to connect with regional urban populations.
- Whether or not to expand the trail system.
- How to achieve additional public outreach and connect with local populations that are not currently engaged with the refuge.
- Where there may be opportunities to improve wildlife viewing opportunities, especially waterfowl.
- Whether or not to expand existing hunting programs, including opportunities for additional hunted species or methods.

#### Regional Issues

- How can refuge management continue to improve water quality in the region.
- What role does the refuge play in regional hydrology
- Identify/address climate change concerns impacting the refuge.

# **Chapter 3**



Michael Stadelmeier

# **Refuge Resources**

- Introduction
- Physical Landscape Setting
- Regional Demographic and Socioeconomic Setting
- Refuge Administration
- Soils, Vegetation, and Habitat Types
- Wildlife Resources
- Refuge Visitor Services Program
- Cultural, Archaeological, and Historical Resources

# 3.0 Introduction

This chapter describes in detail the current and historic physical, biological, and social environment of the Great Swamp NWR. It provides descriptions of the physical landscape, the regional setting and its history, and additionally, the refuge setting, including its history, current administration, programs, and specific refuge cultural and ecological resources. This chapter provides context for refuge goals, objectives, and strategies; issues; and management direction, which are discussed in subsequent chapters.

# 3.0.1 Refuge Location and General Description

The 7,768-acre Great Swamp NWR is located 26 miles from New York City within the Townships of Chatham, Harding, and Long Hill of Morris County in north-central New Jersey (map 2-1). Great Swamp NWR is situated north of Interstate 78 and east of Interstate 287. The refuge has an approved acquisition boundary that would allow for the refuge to expand to 9,429 acres (map 2-2).

The refuge headquarters is located along Pleasant Plains Road in Harding Township. The refuge Visitor Center, also located along Pleasant Plains Road in Harding Township, is situated within the northwest portion of the refuge. The refuge is surrounded primarily by residential development, as well as natural areas. Natural areas adjacent to the refuge include Somerset County Environmental Education Center and Lord Stirling Park on the western refuge boundary, Morris County Great Swamp Outdoor Education Center on the eastern boundary, four Farmland Preservation properties, and one New Jersey Natural Lands Trust managed property. Figure 2-3 shows regional protected lands. An estimated 172,000 visitors came to the refuge in Fiscal Year 2014.

Although established primarily for migratory birds, the refuge's mosaic of vegetation communities, including forested wetlands, emergent wetlands, and various successional stages of uplands, provides habitats for a diversity of wildlife species (see attached wildlife list in appendix A). The refuge contains five major impoundments, encompassing approximately 500 acres. These impoundments are managed for marsh habitat that contains wetland plant communities similar to those that occur naturally in northern New Jersey.

# 3.1 Physical Landscape Setting

#### 3.1.1 Physiographic and Landform Features

Physiography is the relationship between a particular location and the underlying geology. New Jersey includes four major physiographic provinces, known as Piedmont, Valley and Ridge, Highlands, and Atlantic Coastal Plain. Great Swamp NWR is located entirely within New Jersey's Piedmont Province.

The Piedmont Province is a 1,600 square mile area occupying approximately one-fifth of New Jersey. It is situated in northern and central New Jersey between the Highlands Province and inner portion of the Coastal Plain Province. The Piedmont Province is generally characterized by gently rolling plains with elevations typically ranging between 200 to 400 feet above Mean Sea Level (MSL). These elevated plains are separated by a series of erodible ridges. It is predominantly comprised of mildly folded and faulted sedimentary rocks of Late Triassic and Early Jurassic age (230 to 190 million years old) (NJDEP 2005a). Long Hill, also known as the third Watchung Mountain, is underlain by basalt layers, which formed by the

cooling of magma that was released onto the surface as lava, while the valleys and lowlands are underlain by sandstone and shale (NJDEP 2005a).

Varying soil types have developed in the Piedmont Province as a result of glacial influences occurring at various periods over parts of the province. Vegetation communities within the region are more influenced by the specific hydrological regime than soil variation (Collins and Anderson 1994). Great Swamp NWR is underlain by two bedrock geology formations: Boonton Formation and Hook Mountain Basalt. Descriptions of these formations are as follows:

## **Boonton Formation (Lower Jurassic)**

The Boonton formation consists of reddish-brown to brownish-purple, fine-grained, commonly micaceous sandstone, siltstone, and mudstone, in fining-upward sequences mostly 5 to 13 feet thick. Red, gray, and brownish-purple siltstone and black, blocky, partly dolomitic siltstone and shale are common in the lower

part of Boonton unit. Irregular mud cracks, ripple marks, burrows, and evaporate minerals are abundant in Boonton's red siltstone and mudstone. The formation's gray, fine-grained sandstone may have carbonized plant remains and reptile footprints in middle and upper parts of the unit. Maximum thickness regionally is about 1,640 feet (Olsen 1980).

# Hook Mountain Basalt (Lower Jurassic)

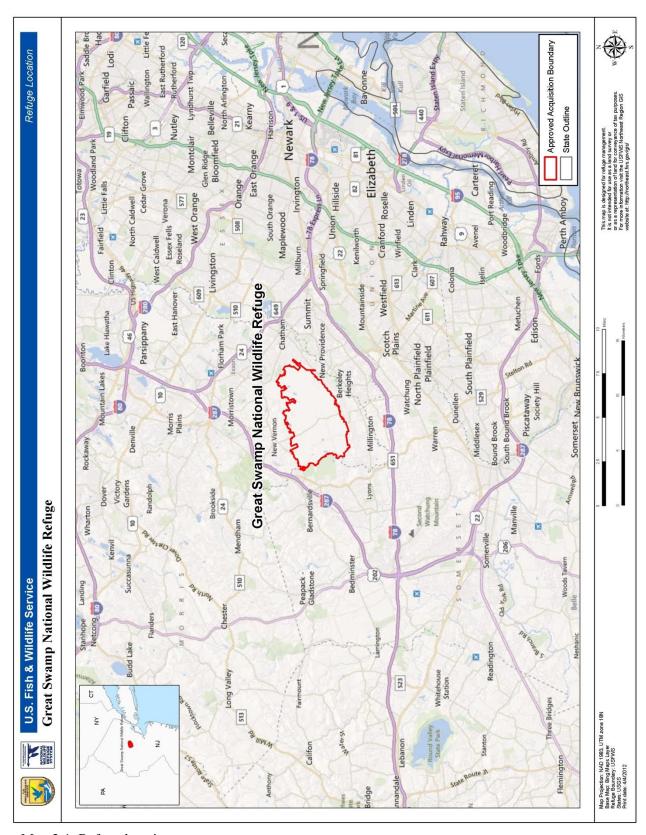
Hook Mountain Basalt consists of darkgreenish-gray to black, generally finegrained and very locally medium- to coarse-grained, amygdaloidal basalt. It is comprised of plagioclase, clinopyroxene, and iron-titanium oxides. This formation



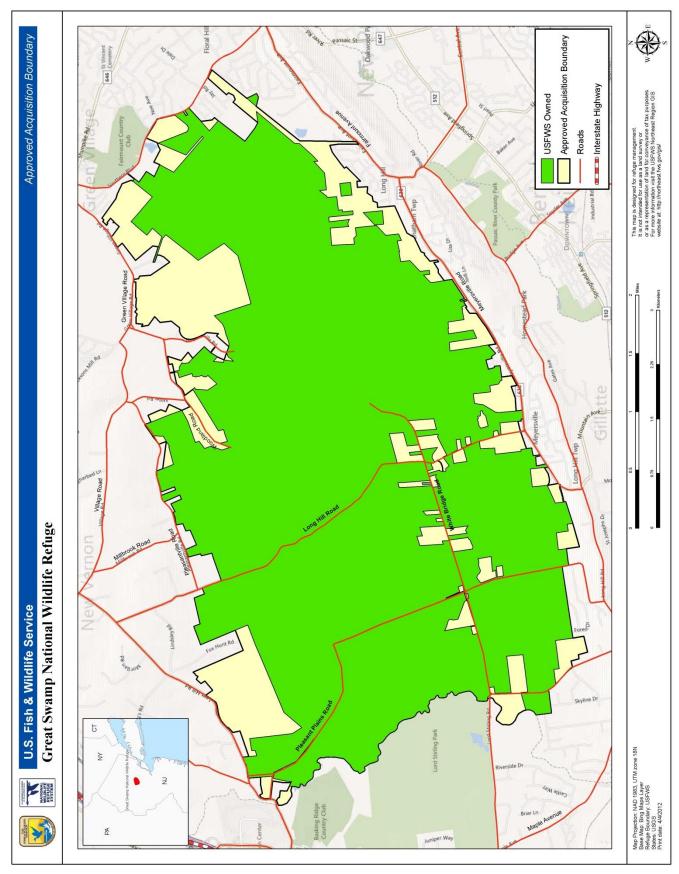
USFWS

contains small to large vesicles lined with prehnite. This unit consists of at least two, and possibly as many as three major flows. The base of the lowest flow within this basalt is highly vesiculated. Hook Mountain Basalt's maximum thickness is about 360 feet (Olsen 1980).

In addition to the two bedrock geologic formations, 14 surficial geology units are mapped as overlying the bedrock within the approved refuge acquisition boundary. Table 2-1 below identifies and describes the mapped surface geology units. These surface units are important in our understanding of the glacial and post glacial natural history of the refuge (Momsen, 2007).

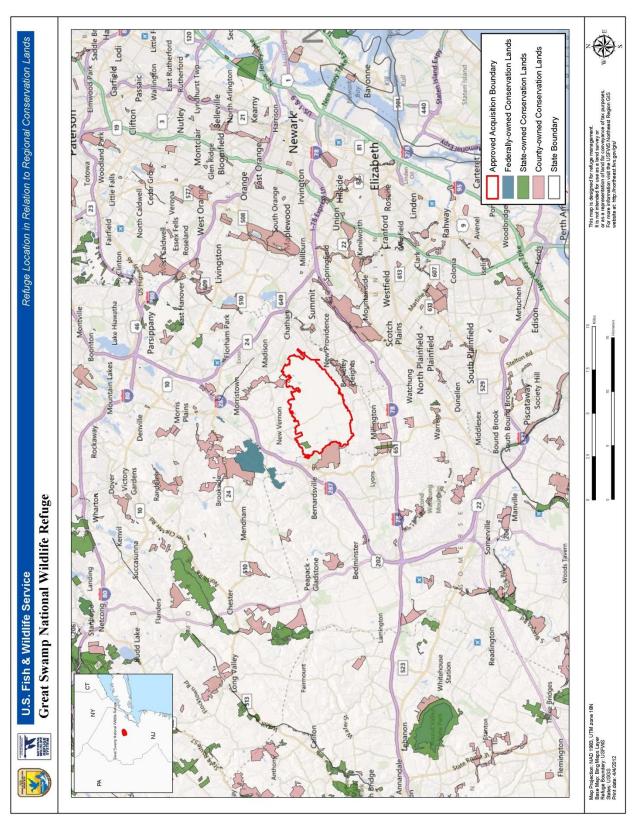


Map 3-1. Refuge location



Map 3-2. Refuge Acquisition Boundary

+-ر



Map 3-3. Regional Conservation Lands

	TABLE 3-1: SURFICIAL GEOLOGY OF GREAT SWAMP NWR <sup>1</sup>			
Symbol	Geologic Name	Description <sup>2</sup>		
Qaf	Alluvial Fan Deposits	Sand, pebble-to-cobble gravel, silt; brown, yellowish-brown, gray; moderately sorted, stratified. As much as 15 feet thick (estimated).		
Qal	Alluvium	Sand, silt, clay, pebble gravel, locally pebble-cobble gravel; dark brown, brown, reddish-brown, gray; moderately to well sorted, stratified to massive. Contains variable amounts of organic matter. Locally, in and downstream from urban areas, contains demolition debris and trash. As much as 15 feet thick.		
Qcal	Alluvium and Colluvium, Undivided	Interbedded colluviums as in units Qcg, Qcb, Qcbl, and Qcsl, and alluvium consisting of dark brown to yellowish-brown or reddish-brown silty sand, sandy silt, to clayey silt, with beds and lag veneers of subangular basalt pebbles and cobbles (adjacent to unit Qwb), shale chips and flagstones (adjacent to unit Qws), or subangular to subrounded cobbles and boulders of gneiss (adjacent to unit Qwg). As much as 15 feet thick. Lag deposits dominate in steeper reaches of valleys. Fine sediment, with variable organic matter, dominates in gently sloping reaches.		
Qcbl	Basalt Colluvium, Silty Phase	Reddish-yellow, reddish-brown, light gray, very pale brown clayey silt to silty clay, minor fine sandy silt, with few subangular basalt pebbles. As much as 10 feet thick, but generally more than 3 feet thick. At foot of long, gentle slopes or at distal edge of aprons of block colluviums. Deposited in part by groundwater seepage. Occurs discontinuously along lower parts of most slopes on basalt bedrock.		
Qe	Eolian Deposits	Very-fine to fine sand, silty fine sand; yellowish-brown to very pale brown; unstratified to weakly stratified. As much as 5 feet thick. Thin, patchy windblown silt and fine sand occur elsewhere in the quadrangle, particularly in the Great Swamp lowland and the Dead River valley. Laid down shortly after postglacial lakes drained, when wind entrained newly exposed silt and fine sand from the lake bed and terrace surfaces and deposited it on adjacent uplands.		
Qe/Qwb	Eolian Deposits Weathered Basalt	Thin deposits of Eolian sediments (Qe) overlie the weathered basalt unit (see Qe description above). Qwb – Reddish-yellow, reddish-brown, light gray, to yellowish-brown clayey silt, silty clay to clayey coarse sand with some to many angular pebbles and cobbles of basalt and , in places on Second Watchung Mountain, gabbro. Most clasts have weathering rinds. Includes mixed clast-and-matrix sediment, fractured rock rubble, and saprolite that preserves original rock structure. Generally less than 10 feet thick over fractured, slightly weathered bedrock, which may be as much as 60 feet thick.		
Qpl	Lake Bottom Deposits	Silt, clay, minor very-fine to fine sand; gray, light gray, light reddish-brown; laminated. As much as 70 feet thick. Deposited chiefly during the Moggy Hollow stage. Uppermost parts may have been laid down in the Great Notch, Stanley, and Millington stages, lowermost parts in the Chatham stage.		
Qpmd	Deltaic Deposits	Fine-to-coarse sand and pebble-to-cobble gravel, minor silt and very fine sand. As much as 70 feet thick. Includes deltas at Summit and along the front of the terminal moraine in Chatham and Madison. Deposited in the Moggy Hollow stage of Lake Passaic.		

	TABLE 3-1: SURFICIAL GEOLOGY OF GREAT SWAMP NWR <sup>1</sup>			
Symbol	Geologic Name	Description <sup>2</sup>		
Qpml	Lake Bottom Deposits	Silt, clay, minor very-fine to fine sand. As much as 120 feet thick. Deposited chiefly during the Moggy Hollow stage. Uppermost parts may have been laid down in the Great Notch, Stanley, and Millington stages.		
Qps	Deltaic and Lacustrine-Fan Deposits	Fine-to-coarse sand, pebble-to-cobble gravel, very-fine to fine sand and silt; reddish-yellow, very pale brown, yellow. Generally massive due to deep weathering, weakly bedded in places. The gravel consists chiefly of gneiss and some quartzite, basalt, sandstone, and siltstone. Most gneiss, sandstone, and siltstone clasts are deeply weathered or decomposed; most feldspathic sand grains are partially or fully weathered to white clay. As much as 80 feet thick.		
Qs	Swamp and Marsh Deposits	Peat and organic silt, clay, and minor fine sand; black, dark brown, and gray. As much as 20 feet thick, but generally less than 10 feet thick. Pine, spruce, and birch pollen in the basal 1.5 feet of a 5-foot core taken in these deposits near Meyersville, about 1 miles east of White Bridge, indicate that peat began to accumulate here before 9,000 years before present, based on radiocarbon dates elsewhere of the youngest occurrence of these trees in this region.		
Qst	Stream Terrace Deposits	Silt, very fine-to-fine sand, minor fine-to-coarse sand and pebbly sand, rare pebble-to-cobble gravel; brown, very pale brown, yellowish-brown, light reddish-brown, light gray; moderately to well sorted, well stratified to unstratified, horizontally laminated in places. As much as 15 feet thick and forms terraces with surfaces 5-15 feet above modern floodplains and wetlands in the Passaic and Dead River valleys and the Great Swamp lowland. In the Great Swamp, the postglacial lake drained and the terrace deposits were incised between about 14,000 and 10,000 years before present, based on the age at which peat deposition began in the incised channels.		
Qwb	Weathered Basalt	Reddish-yellow, reddish-brown, light gray, to yellowish-brown clayey silt, silty clay, to clayey coarse sand with some to many subangular pebbles and cobbles of basalt and, in places, gabbro. Most clasts have clayey-silty reddish-yellow weathering rinds. Includes mixed clast-and-matrix sediment, granular decomposed rock, fractured-rock rubble, and saprolite that preserves original rock structures. As much as 50 feet, but generally less than 20 feet thick.		
Qws	Weathered Shale	Reddish-brown, brown, yellowish-brown clayey silt to silty clay with many shale chips or subangular pebbles and cobbles of siltstone. As much as 20 feet, but generally less than 5 feet thick.		

<sup>&</sup>lt;sup>1</sup> Surficial geology based upon the New Jersey Geological Survey, Scott D. Stanford, research supported by the U.S. Geological Survey, National Cooperative Geologic Mapping Program, 2007- 2008. Surficial geologic units identified include those within the approved refuge acquisition boundary.

<sup>2</sup> Geologic descriptions (excerpts) obtained from New Jersey Department of Environmental Protection, Land Use Management, New Jersey Geologic Survey: Surficial Geology of the Bernardsville Quadrangle, Morris & Somerset Counties, New Jersey (Open-File Map OFM 74) and Surficial Geology of the Chatham Quadrangle, Morris, Union & Somerset Counties, New Jersey (Open-File Map OFM 69) (http://www.state.nj.us/dep/njgs/pricelst/geolmapquad.htm).

# 3.1.2 Major Natural Influences Shaping Landscape

## Glacial Influence on Hydrology and Soils

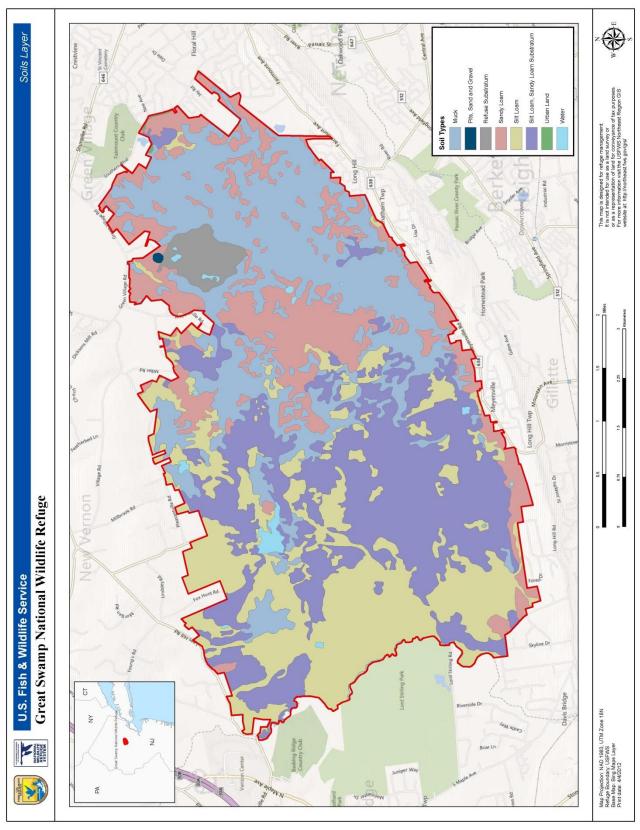
The Earth has experienced several glacial periods. Glaciers advanced and retreated over time as temperatures fluctuated. About one million years ago, the last ice age began, resulting in massive glaciers that transformed the shape of the earth. The fourth and last of these was known as the Wisconsin Glaciation. It is estimated that as this glacier approached the New York/New Jersey border, it was over one-half mile thick. As the Wisconsin Glacier advanced, it scraped and molded the valleys, slopes, and mountain tops of the region, leaving behind a landscape bare of vegetation. The ice sheet plowed through the earth carrying millions of tons of rock and soil, which was gradually deposited along its leading edge. This mass of glacial deposits stretched from Morristown to Madison to Chatham. Approximately 18,000 years ago, the leading edge of the glacier finally reached the Great Swamp watershed (GSW) area and stopped. The glacier remained relatively stationary for about 2,500 years until the global climate began to warm (Parrish and Walmsley 1997).

Approximately 15,000 years ago, the global climate warmed considerably, causing the Wisconsin Glacier to retreat northward at a rate of about 100 feet per year. As the glacier retreated it left behind piles or layers of sediments, rocks, and other debris, known as glacial drift. The meltwaters of the glacier formed Glacial Lake Passaic, a 30-mile long, 10-mile wide, 200 to 300 foot deep freshwater lake that encompassed a majority of the present day Passaic River watershed. Eventually, the retreating glacier uncovered an outlet near Little Falls Gap causing the glacial waters to drain and ultimately creating Millington Gorge and the Passaic River. Although most of the water in the lake drained, extensive marshes and swamps still remain in this ancient lake bed, including the Great Swamp. Approximately 10,000 to 11,000 years ago, the Great Swamp lowland would have been seasonally wet and possibly in permafrost during certain cold intervals (Harris and Ziesing 2010). Radiocarbon dates derived from sediment core samples and pollen profile studies suggest that an open shallow lake environment encompassed the Great Swamp until approximately 6,678 years ago (Harris and Ziesing 2010).

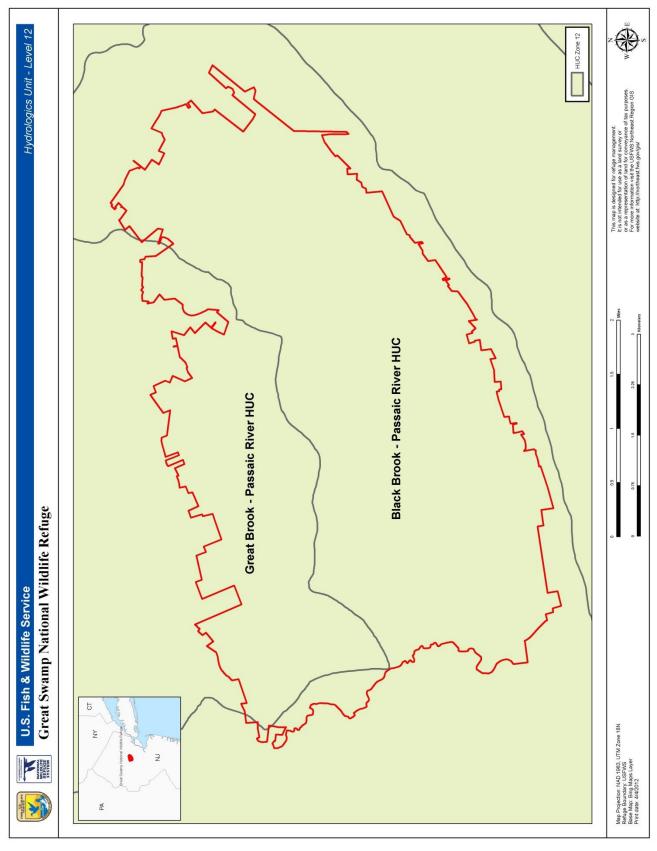
During the recession of the glacier, meltwaters carried large quantities of clay, silt, sand, and gravel into the glacial lake. More than 9,000 years ago, peat deposition began to accumulate as vegetation encroached upon the receding glacial lakeshore (Harris and Ziesing 2010). The western portion of the Great Swamp contains surficial clay deposits, which is covered by extensive thin deposits of peat. Thick deposits of clay, with interbedded glacial till and peat, underlie nearly the entire swamp (Waksman *et al.* 1943). Most of the peat deposits, generally ranging from 1 to 12 feet in depth, occur within the eastern portion of the refuge. Marked differences in landforms have been documented between the northeast and southwest halves of the refuge. The refuge contains a mosaic pattern of peat and swamp deposits and sand/gravel stream terraces (map 3-4), which were most likely a result of a complex interaction between wind, water, and post-glacier recession (Harris and Ziesing 2010).

#### Historic Natural Influences Shaping Vegetation and Wildlife Patterns

Great Swamp NWR and the surrounding region have undergone various vegetation community changes over the past 20,000 years. These changes, both natural and anthropogenic in nature, have been driven by soils development, hydrology, keystone species impacts, and agriculture. Although fires did occur within Great Swamp NWR, they were not thought to be a major factor driving the regional ecology (Momsen 2007).



Map 3-4. Soils



Map 3-5. Hydrologic Units

The retreat of the Wisconsin Glacier was characterized by a long period of tundra that was present until about 12,000 years ago. Continual weathering and erosion of rock over time released nutrients and created new soils for plants to grow. Pollen evidence supports the post-glacial existence of treeless, or tundra-like, vegetation along much of the southern margin of the receding glacier (Spurr and Barnes 1980), including Great Swamp. Tundra-like conditions were followed by a shorter interval of transitional, open, spruce-hardwood woodland, which was succeeded by open spruce woodland. Subsequently, a mixed deciduous-coniferous forest replaced the spruce woodland approximately 9,500 years ago. This mixed forest occurred before a boreal forest could establish (Spurr and Barnes 1980). Additional pollen profile studies conclude that pine, spruce, and birch species inhabited the Great Swamp approximately 9,000 years ago (Harris and Ziesing 2010). During the post-glacial warming trend, hardwood forests from the south advanced to the north and a migration of new animals and plant species arrived in the northeast, while herds of large mammals (such as mastodons and wooly mammoth) traveled north, eventually dying out. The new surroundings attracted much smaller animals, such as rabbit, turkey, waterfowl, and white-tailed deer.

The post-glacial hydrologic changes of Great Swamp initially drove vegetation succession and the development of diverse wetland habitats (Momsen 2007). Evidence of the post glacial influence on community characteristics, including peat and soil development and vegetation patterns, is currently evident primarily in the Wilderness Area. The western managed portions of the refuge had undergone intense post-colonial agricultural disturbances that impacted vegetation patterns to the present day (Momsen 2007).

## 3.1.3 Great Swamp Watershed and Subwatersheds

The refuge lies within the GSW, which is situated within the southern portion of the Upper Passaic River watershed [Hydrologic Unit Code (HUC) 11] (map 3-5). The GSW refers to a collection of adjoining subwatersheds (HUC 14) that feed the hydrology of Great Swamp. The GSW spans approximately 55 square miles (35,200 acres) and is bound by a ridge of the Appalachian Mountains to the northwest, the third Watchung Mountain to the south, and the Loantaka Moraine to the northeast (Parrish and Walmsley 1997). The GSW includes the subwatersheds listed in table 3-2.

TABLE 3-2: SUBWATERSHEDS OF THE GREAT SWAMP WATERSHED (GSW)				
Subwatershed	HUC-14 Subwatershed #	% of GSW	Square Miles (Acres)	
Black Brook	02030103010060	27	14.85 (9,504)	
Great Brook	02030103010030;	25	13.75 (8,800)	
(above and below Green Village Rd)	02030103010050	25	13.73 (0,000)	
Loantaka Brook	02030103010040	10	5.5 (3,520)	
Primrose Brook	02030103010020	10	5.5 (3,520)	
Upper Passaic River (above Osborn Mills; Dead River to Osborn Mills)	02030103010010; 02030103010070	28	15.4 (9,856)	

Black Brook, Great Brook, Loantaka Brook, and Primrose Brook flow through the refuge, generally in an east to west direction, before draining to the Passaic River, located along the western refuge boundary. The Passaic River forms the western refuge boundary.

## **Subwatershed Descriptions**

The *Passaic River* meanders through seven counties and 45 municipalities before draining to Newark Bay. The Passaic River originates in Mendham Borough, Mendham Township, and Bernardsville. A relatively undeveloped portion of the river's watershed is adjacent to Great Swamp NWR. As the river continues to flow south, it traverses more refuge communities than any of the other local streams (GSWA 2009). The Passaic is joined by the Black Brook, Great Brook, Loantaka Brook, and Primrose Brook within the refuge and then flows through the Millington Gorge downstream of the refuge.

The *Great Brook* originates in multiple areas, with four tributaries forming its headwaters. The headwaters of Great Brook are bordered by ecologically rich wetlands, mature forests, meadows and floodplains, as well as heavily developed regions of Morris Township. The Great Brook enters the refuge just beyond Village Road in Harding Township (GSWA 2009).

The **Primrose Brook** originates in the Jockey Hollow section of Morristown National Historical Park and flows through the least developed subwatershed of Great Swamp NWR. Eventually, the brook enters the refuge near Lee's Hill Road in Harding Township (GSWA 2009).



Michael Stadelmeier

The *Black Brook* originates east of the refuge boundary and receives waters from five tributaries, which are bordered by heavily developed shopping plazas, recreational ball fields, golf courses, an apartment complex, the Rolling Knolls Landfill, forested wetlands, and the Tanglewood Lane Wastewater Treatment Plant. The brook flows through Great Swamp NWR and eventually into the Passaic River north of the intersection of White Bridge Road and Carlton Road.

The **Loantaka Brook** headwaters originate in the Township of Morris, where it is bordered by various land uses, including residential and commercial

developments, recreational fields and the Woodland Wastewater Treatment Plant. The brook enters Great Swamp NWR just downstream of the 574-acre Loantaka Brook Reservation.

#### 3.1.4 Water Quality and Quantity

#### *Impoundments*

Through the mid-1900s, the hydrology of Great Swamp NWR was historically disturbed by repeated attempts of draining and ditching for farming activities and stream alterations for flood and mosquito control purposes. In the 1960s, refuge staff began plugging the previously constructed drainage ditches and creating short dikes with small water control structures in attempt to restore more than 1,000 acres of previously drained wetlands. Five major impoundments, encompassing a total of approximately 500 acres, were constructed in the 1970s and early 1980s in order to provide wildlife habitat and influence plant composition and abundance (see table 3-3 below). This resulted in an increase in use by many wetland-dependent wildlife species (USFWS 1987a).

TABLE 3-3: IMPOUNDMENTS AT GREAT SWAMP NWR			
Impoundment Name	Acreage		
Pool 1	114		
Pool 2	295		
Pools 3A & 3B	55 & 88, respectively		
Middle Brook Pool	17		

Between 1994 and 2001, moist soil units were maintained through periodic drawdown, which increased the presence of certain invasive species (see Modern Hydrological Influences in section 3.1.4). The current hydrologic processes on the refuge are a combination of natural fluvial, groundwater influence, and impoundment management. The refuge currently manages for marsh habitat that contains a diversity of wetland vegetation similar to natural marsh habitat in northern New Jersey. Draw-downs are conducted periodically to mimic a more natural drought cycle, which results in significant germination of annual plants and high seed production (USFWS 2003b).

Bimonthly water levels were recorded until 2005 at most water control structures to verify prescribed water levels in managed impoundments and at certain brooks and tributaries to document water level fluctuations in major waterways. Significant water level fluctuations between bimonthly readings were sometimes encountered due to storm events or drought conditions.

# Surrounding Streams Influencing Great Swamp NWR

Upstream development within the GSW continues to increase, resulting in hydrologic changes and water quality degradation through elevated silt loads, higher floods, greater non-point pollution loads, faster peak flows, and reduced areas and periods of low-flow (minimal flow depth) characteristics. According to a *Water Quality Monitoring Report for Great Swamp Watershed*, prepared by Princeton Hydro and dated March 2007, the most "impacted" streams in the watershed are the Loantaka Brook, Great Brook, and Black Brook. These streams, located in the most developed areas of the watershed, generally failed to meet the State's water quality standards under both baseflow and storm flow conditions (N.J.A.C. 7:9B). Conversely, the Upper Passaic River and Primrose Brook were consistently the most "healthy" streams. These streams typically met or exceeded the State's water quality standards under both baseflow and storm flow conditions. The following is a summary of each of the five major rivers and streams impacting Great Swamp NWR:

#### Passaic River

Water quality monitoring indicates the upper portion of the Passaic River meets or exceeds every NJDEP Surface Water Standard (GSWA 2009). Although the nutrient concentrations during baseflow conditions are slightly higher than Primrose Brook, the Passaic River has much lower nutrient concentrations during stormflow events than any other stream in the watershed. However, based upon macroinvertebrate sampling conducted downstream of Route 287 between 1999 and 2001, the Passaic River is considered impaired even though the water chemistry data indicates the river is a reference stream. The poor results of the macroinvertebrate study may be a result of survey site location (i.e., downstream of Osborne Pond Impoundment), where water temperatures are elevated above normal and pH can fluctuate over the course of the day (i.e., photosynthetically driven pH; Lieb and Browne 2002).

#### Primrose Brook

Although some stream monitoring results indicate elevated concentrations of phosphorus, total Kjeldahl nitrogen and total suspended solids during some storm events, Primrose Brook is relatively pristine in nature and based upon macroinvertebrate surveys, the brook is highly ranked in overall stream health (Lieb and Browne 2002).

#### Great Brook

The overall water quality of Great Brook is "slightly impaired" based on the NJDEP Surface Water Quality Standards, U.S. Environmental Protection Agency (EPA) reference criteria, and in comparison to the watershed's reference streams (Lieb and Browne 2002). Biotic and water sampling results indicate that Great Brook is third in overall stream health when compared to the other streams of the watershed. Because Great Brook originates in areas that are suburbanized, where it is intensively subject to non-point

pollutants and continuous development pressures, the preservation, protection and restoration of the upper reaches of this brook are critical for the ecological integrity of the refuge. Ongoing stream monitoring of Great Brook indicates that the water quality is variable from year to year (GSWA 2009).

#### Black Brook

The overall baseflow water quality in Black Brook is "somewhat impaired" based on NJDEP Surface Water Quality Standards, EPA reference criteria, and in comparison to the watershed's reference streams. Of the five major streams in the watershed, Black Brook is fourth in terms of overall water quality due to elevated levels of phosphorus



David Barbara

and total Kjeldahl nitrogen (Lieb and Browne 2002). The headwaters of the brook are impacted by the use of chemical fertilizers on adjacent lawns and from the nearby Fairmont Country Club (GSWA 2009).

#### Loantaka Brook

The headwaters of the Loantaka Brook originate in the Township of Morris, where it is bordered by various residential and commercial developments, recreational fields, and a municipal park. The Loantaka Brook is the most impaired stream in the GSW, primarily due to non-point pollutants, including nitrogen and phosphorus, and excess water volume in the stream channel. The overall water quality in Loantaka Brook during both baseflow and stormflow is "impaired" based on NJDEP Surface Water Quality Standards, EPA reference criteria, and nutrient concentrations as compared to the other watershed streams (Lieb and Browne 2002). In addition, macroinvertebrate studies indicated the brook is ranked "very poor" and along with Black Brook, Loantaka Brook is one of the most biologically impaired streams in the watershed (Lieb and Browne 2002). Stormwater runoff from nearby roadways and effluent from the Woodland Wastewater Treatment Plant is resulting in increased sedimentation, turbidity, scour and channel widening (GSWA 2009). In a 2005-2007 study, the Great Swamp Watershed Association (GSWA) identified elevated concentrations of sodium and chloride in Loantaka Brook during base-flow conditions. Although high concentrations of sodium and chloride were detected at all sample locations, chloride exceeded the NJDEP chronic toxicity standard in the upper reach of the brook (i.e., above the discharge point of the wastewater

treatment plant). The study concluded the elevated salt concentrations are most likely a result of the application of deicing agents to nearby roads and parking lots (Edwards and Curran 2008).

#### **Great Swamp Watershed Protection**

Extensive research, advocacy, and protection efforts have been actively pursued throughout the GSW since the establishment of the refuge. Watershed research has been conducted by several agencies and conservation groups, including the EPA, the U.S. Department of Agriculture (USDA), GSWA, Ten Towns Great Swamp Watershed Management Committee (Ten Towns Committee), and others.

Research conducted in the 1960s by Vechioli, Gill and Lang (1962) and Miller (1965) evaluated the relationship of the GSW to stream flows and flooding (USDA 1996). Early water quality studies conducted by the refuge primarily evaluated water chemistry and included biweekly water quality sampling between 1976 and 1980. The Great Swamp Research Institute evaluated various parameters of water quality in the early 1980s (USDA 1996).

Throughout the 1980s, studies within GSW became more comprehensive and widespread as various scientific organizations and community partnerships developed and general concern for the watershed's health increased. In 1981, the GSWA was formed and dedicated to the preservation and enhancement of the natural resources within the watershed.

In August 1984, the FWS, in partnership with the Morris County Soil Conservation District, completed a hydrology study of the GSW. The study evaluated potential land use changes within the watershed and associated water quality and quantity impacts on the refuge. The study concluded that the current rates of development in surrounding municipalities would have major implications on the refuge (USFWS 1984). In 1984-1985, an additional comprehensive water quality study was performed as a joint effort between the EPA and NJDEP. This study revealed that upstream land use changes and development since the 1960s were the primary causes of water quality degradation and flow changes, including increased silt load, higher floods, greater pollution loads, faster peak flows and smaller low flow characteristics (USFWS 1987). The study's findings played an important role in the development of the Final Environmental Impact Statement/Master Plan for the refuge in 1987.

During the late 1980s and early 1990s, it became evident that region-wide cooperation would be required to effectively protect the watershed. In September 1989, the Great Swamp Watershed Advisory Committee (GSWAC) was established by Administrative Order #51 of the NJDEP to generate public attention and resources for the refuge, as well as to create a specific program to protect the refuge (GSWAC 1993).

A 5 year study (1991 to 1995), known as the USDA Great Swamp Hydrologic Unit Area (HUA) Project, was conducted by the USDA Natural Resources Conservation Service, Rutgers Cooperative Extension, and Consolidated Farm Services Agency to "provide local public officials and community leaders (i.e., Ten Towns Committee) with the tools to evaluate, recommend, and implement strategies to reduce impacts of existing and proposed development on water quality and quantity as it impacts the Great Swamp NWR" (USDA 1996). A 25-member HUA Technical Advisory Committee was created to provide technical support to the project, review results, and determine logistics for the dissemination of results. The team also coordinated efforts between the USDA, GSWA, GSWAC, and other regional and local efforts.

Several reports in the 1990s, including the 1993 Final Report of the GSWAC and the 1996 Final Report of the USDA Great Swamp HUA Project, provided a foundation of data and a series of recommendations required for watershed protection. The 1993 study provided a series of Federal, State, local regulatory and policy recommendations to be considered. Recommendations were made for wetlands, streams and floodplains, surface water quality and discharge, nonpoint source pollution and stormwater management, soil erosion and sediment control, septic systems, vegetation protection, and environmental analysis. The HUA Project provided data on water quantity, sediment and water quality and included a series of technical, institutional and social recommendations (USDA 1996).

One of the most significant partnerships formed in the 1990s was the creation of the Ten Towns Committee in 1995. The Ten Towns Committee was a 501(c) non-profit organization formed by agreement between the municipalities within the GSW. Participating municipalities included Bernards Township, Bernardsville, Chatham Township, Harding Township, Long Hill Township, Madison Borough, Mendham Township, Mendham Borough, Morris Township, and Morristown. Its primary purpose was to create a Watershed Management Plan for the GSW that would provide guidance and direction for watershed protection. Utilizing the USDA study recommendations and in partnership with the FWS, the Ten Towns Committee developed the Great Swamp Watershed Management Plan developed by F.X. Browne Inc. (Ten Towns 2003). The plan consisted of the following components: Development of Watershed Management Organization, Watershed Based and Open Space Planning, Public Education, Riparian Buffers, Watershed Investigations and Water Quality Monitoring, Stormwater Management, Model Ordinances, and Best Management Practices (BMPs).

The Ten Towns Committee represented a highly successful municipal partnership. Although the Ten Towns Committee disbanded in June 2010, the legislation and protections that resulted from the organization remain in place and continue to be used by the GSWA. Community efforts through the GSWA led to the development of an extensive volunteer water monitoring network within the GSW and the establishment of specific water quality standards based on those findings in June of 2002 (GSWA 2011). The water quality standards are especially useful in identifying problem locations and targeting areas for restoration. Technical practices and land acquisitions are coupled with extensive outreach, education and advocacy with the watershed by the GSWA, the refuge and their multiple watershed partners.

# AMNET Monitoring (Aquatic Invertebrate Populations)

In order to determine the health of the streams that comprise the watersheds, the NJDEP performs monitoring of benthic macroinvertebrate populations using the EPA's Rapid Bio assessment Protocols – Level II procedure. Using this method, aquatic communities are examined for pollution tolerant and intolerant life forms and the results are used to compute a New Jersey Impairment Score and Biological Condition. The program is termed the Ambient Biological Monitoring Network (AMNET). Biological condition of a stream sample is based on 100 organism samples taken at a specific site. The benthic macroinvertebrate samples examined include representatives of various taxonomic families of insects and insect larvae; mollusks, such as mussels, clams and snails; and crustaceans, such as crayfish. Ratings of the stream condition are based on the level of pollution tolerance of the families collected, the ratio of pollution tolerant to pollution intolerant families, and the biodiversity of the system (percentage of single species dominance). In New Jersey, over 800 locations are sampled on a 5-year rotating schedule. Biological impairment of streams may be caused by several major factors, including nonpoint source pollution, point source pollution, and/or a lack of stream corridor (riparian) buffers (NJDEP 2008e).

Non-impaired streams are represented by maximum taxa richness, balanced groups and a good representation of pollution intolerant species. Moderately impaired communities are characterized by reduced richness of what is known as EPT taxa [*Ephemeroptera* (mayflies), *Plecoptera* (stoneflies), and *Trichoptera* (caddisflies)]; reduced community balance of various species; and reduced number of pollution intolerant taxa. Severely impaired communities are benthic communities that are drastically different from those in less impaired situations, including a few dominant pollution tolerant macroinvertebrate taxa (NJDEP 2004 Ambient Stream Metadata). Pollution tolerant groups include worms (*Oligochaeta*), midges (*Simulidae*), leeches (*Hirudinia*), and various snails (*Gastropoda*). The scoring system for impairment is listed in table 3-8 and is based on three basic categories: Non-Impaired (24 to 30), Moderately Impaired (9 to 21) and Severely Impaired (0 to 6).

The second round of sampling of New Jersey streams included a habitat score system developed from recently revised EPA criteria (Barbour 1997). Parameters considered in the evaluation include in-stream substrate, channel morphology, bank structural features, and riparian vegetation. The area evaluated includes the sample site and the adjacent area within a 100- to 200-foot radius. Qualitative habitat assessment scores include four condition categories, rating each parameter as: Optimal (160 to 200), Sub-Optimal (110 to 159), Marginal (60 to 109) and Poor (less than 60). Scores within the State range between 53 and 197.

The habitat conditions in the waterbodies within and immediately surrounding Great Swamp NWR are rated as sub-optimal to optimal (see table 3-4). AMNET results indicate that the streams within and immediately surrounding Great Swamp NWR are moderately to severely impaired, indicating a combination of low macroinvertebrate diversity and high numbers of a few pollution tolerant species.

TABLE 3-4: NJDEP AMNET BIOLOGICAL CONDITION OF STREAMS INFLUENCING GREAT SWAMP NWR						
AMNET#	Stream Name	Municipality	Road	1998-1999 Impairment Score/Rating <sup>a</sup>	2003 Impairment Score/Rating <sup>b</sup>	Habitat Score <sup>b</sup>
AN0230	Passaic River	Chatham	Summit Ave	12/Moderately Impaired	21/Moderately Impaired	154
AN0229	Passaic River	Chatham	Stanley Ave	15/Moderately Impaired	15/Moderately Impaired	141
AN0223	Black Brook	Meyersville	New Vernon Rd	12/Moderately Impaired	6/Severely Impaired	151
AN0222	Black Brook	Chatham	Southern Blvd	3/Severely Impaired	12/Moderately Impaired	139
AN0221	Loantaka Brook	Green Village	Green Village Rd	9/Moderately Impaired	15/Moderately Impaired	131
AN0219	Great Brook	Harding	Woodland Rd	9/Moderately Impaired	12/Moderately Impaired	164

#### Notes:

<sup>&</sup>lt;sup>a</sup> – Derived from NJDEP Ambient Biomonitoring Network, Watershed Management Areas 3, 4, 5, and 6, Passaic Region, 1998 Benthic Macroinvertebrate Data, Water Monitoring Report, prepared by NJDEP Bureau of Freshwater and Biological Monitoring, updated June 2000 (NJDEP 2000).

b – Derived from NJDEP Ambient Biomonitoring Network, Northeast Water Region, Passaic River Drainages, Watershed Management Areas 3, 4, 5, and 6, Round 3 Benthic Macroinvertebrate Data, Volume 1 of 2, Water Monitoring Report, prepared by NJDEP Bureau of Freshwater and Biological Monitoring, updated February 2008 (NJDEP 2008e).

## Federal Clean Water Act Section 303(d)

Under the Federal Clean Water Act Section 303(d), each state in the United States is required to list impaired waterbodies. New Jersey is required to list impaired waterbodies as part of the water quality planning process in the State pursuant to the Water Quality Planning Act (N.J.S.A. 58:11A-7). New Jersey uses chemical and biological stream monitoring to determine these impaired waters. Waterbodies cannot be removed from the 303(d) list until the water quality standards are met.

The 303(d) list is divided into **sublists** or **categories** depending on the condition of the waterbody. When a designated use assessment is complete and results for the assessment indicate non-attainment, it is added to Sublist 5 for non-attainment.

The Clean Water Act requires that each Sublist 5 (non-attaining for pollutants) waterbody is given a *priority ranking* of high (H), medium (M), or low (L) with the goal of lowering Total Maximum Daily Load (TMDL). The prioritization process takes into account various environmental, social and political factors. Evaluated criteria include source and parameters of impairment; additional data needs; TMDL complexity and nature; waterbody use and cultural or historic importance; efficiency concerns; watershed management activities; sensitive species concerns; and public interest. Table 3-5 below provides the most recent available (2010) data for waterbody conditions for Sublist 5. Streams or portions of streams surrounding Great Swamp NWR are most impacted by issues related to dissolved solids and sediment levels, low dissolved oxygen, and pathogens.

TABLE 3-5: 2010 303(d) LIST (SUBLIST 5) IMPAIRED WATERS WITHIN AND ADJACENT TO GREAT SWAMP NWR <sup>a</sup>					
Assessment Unit #	Location	Parameter	Rank		
NJ02030103010020-01	Primrose Brook	Escherichia coli	M		
NJ02030103010020-01	Primrose Brook	Dissolved Oxygen	M		
NJ02030103010020-01	Primrose Brook	рН	M		
NJ02030103010020-01	Primrose Brook	Water Temperature	M		
NJ02030103010020-01	Primrose Brook	Total Suspended Solids	M		
NJ02030103010030-01	Great Brook (above Green Village Road)	Cause Unknown	M		
NJ02030103010040-01	Loantaka Brook	Cause Unknown	M		
NJ02030103010040-01	Loantaka Brook	Escherichia coli	M		
NJ02030103010040-01	Loantaka Brook	Total Dissolved Solids	M		
NJ02030103010050-01	Great Brook (below Green Village Rd)	Dissolved Oxygen	M		
NJ02030103010060-01	Black Brook (Great Swamp NWR)	Dissolved Oxygen	M		
NJ02030103010060-01	Black Brook (Great Swamp NWR)	Total Dissolved Solids	M		
NJ02030103010070-01	Passaic River - Upper (Dead Rd to Osborn Mills)	Arsenic	L		
NJ02030103010070-01	Passaic River - Upper (Dead Rd to Osborn Mills)	Cyanide	L		
NJ02030103010070-01	Passaic River - Upper (Dead Rd to Osborn Mills)	Dissolved Oxygen	M		

#### Notes:

<sup>&</sup>lt;sup>a</sup> – Derived from 2010 New Jersey Integrated Water Quality Monitoring and Assessment Report (appendix B), prepared by NJDEP Division of Water Monitoring and Standards, Bureau of Water Quality Standards and Assessment, (NJDEP 2010b).

#### **Chemical Contaminants**

Both non-point and point sources of contamination have been and continue to be problematic at Great Swamp NWR.

Non-point sources of contamination originate from suburban and urban stormwater runoff, which can carry nutrients from fertilizers, hydrocarbons, heavy metals, and deicing agents, such as road salts. Ten Towns Committee and GSWA have focused much effort on non-point source contaminant monitoring.

The primary point source of contamination on the refuge is the Rolling Knolls Landfill (formerly known as Miele's Dump), a 200-acre, unlined and uncapped landfill located within the Green Village section of Chatham Township. Approximately 40 acres of the landfill are located within the Wilderness Area of the refuge. Surface water from the landfill drains to Loantaka Brook, located to the west, and eventually to Black Brook and Great Brook, both of which ultimately drain to the Passaic River. Rolling Knolls Landfill

operated from the early 1930s through December 1968, during which time it primarily received municipal solid waste and construction debris, as well as septage and industrial wastes. In 1959, herbicide and pesticide applications were conducted in order to comply with new health code regulations. Additionally, application of oil was performed to minimize dust on facility roadways. Initial remedial investigations conducted in 1999 indicated elevated levels of heavy metals, phthalates, and polychlorinated biphenyls (PCBs) in surface soil, subsurface soil, and wetland sediment. This landfill was included on the National Priorities List (NPL) on September 29, 2003 (EPA ID No. NJD980505192). Remedial



USFWS

investigation of the landfill is ongoing (USEPA 2011a).

Other point sources of contamination at Great Swamp NWR are several asbestos dumps. These asbestos dumps are collectively part of the Millington Superfund Site, which includes the Millington site and three separate satellite dumps. These satellite dumps were addressed under three operable units, two of which are located in the refuge. Operable Unit 2 (OU2), which includes the New Vernon Road Property and White Bridge Road Site, are adjacent to the refuge on private property and Operable Unit 3 (OU3) is located entirely on the refuge. OU3 was an approximate 7-acre asbestos dump that also contained numerous buried drums of unknown substances. The Department completed remedial action by removing small areas of asbestos contaminated materials, buried drums and heavy metal-impacted soils that may have been a potential exposure threat to refuge visitors. In 1999, the EPA approved the Final Remedial Action Report documenting that all remediation is complete for OU3 (USEPA 2008). OU3 was delisted from Superfund status in 2010 (USEPA 2011b).

The New Vernon Road Property is part of OU2 and was an approximate 30 acre asbestos dump. The EPA conducted remedial action activities on this property in 1998 and 1999. In September 2000, the EPA

approved the Final Remedial Action Report. In September 2002, the remediated 25-acre portion of the New Vernon Road property was formally acquired by Great Swamp NWR and was also delisted from Superfund status in 2010 (USEPA 2011b). Concurrently, the remaining 5 acres, which is comprised of a remediated asbestos fill area, was transferred to the State of New Jersey (USEPA 2008).

The White Bridge Road Site is the remaining piece of OU2. These dump sites are located adjacent to the Wilderness Area of Great Swamp NWR. Various remedial investigation and remedial actions were performed between 1991 and 2000. On February 8, 2002, the EPA removed the White Bridge Road property from the NPL list (USEPA 2008).

The Harding Township Landfill, encompassing approximately 1 acre, is located west of Long Hill Road in the management area of the refuge. This landfill primarily received municipal waste, as well as minimal industrial waste, until 1968. Remedial investigation activities revealed sediments contaminated with heavy metals. Remedial action activities were complete in September 2000 (Horne 2009).

Numerous other asbestos fill areas are located throughout the refuge, many of which have been remediated. The remaining non-remediated fill areas are usually buried and rarely encountered (Horne 2009).

## 3.1.5 The Cultural Landscape Setting and Land Use History

#### Early Native American and European Influences

Wildlife populations ebb and flow as habitat conditions vary in space and time. Natural and human disturbances intervene, shifting species abundance and diversity. Change is inevitable and natural, although human activities in the last 400 years have significantly altered the landscape compared to the previous 12,000 years when humans first appeared in the Northeast (Foss 1992).

As the Wisconsin Glacier advanced south, ocean levels dropped as increasingly more water was locked into ice formation. As a result, previously submerged land formations surfaced, including *Berengia*, a 1,500 mile-wide land bridge between Siberia and Alaska (NOAA 1999). This land bridge allowed early Paleo-Indians to migrate from Asia to North America possibly as early as approximately 30,000 years ago (Bonatto et al., 1997) with expanded habitation likely occurring across the Americas between 13,500 and 16,000 years ago.

Archaeological evidence gathered from the area confirms that Paleo-Indians occupied the Great Swamp basin as early as 12,000 years ago. The Paleo-Indian men may have hunted species such as mastodon, caribou, and giant beaver in the lower elevations of Great Swamp, while the women collected berries, roots and birds eggs (Parrish and Walmsley 1997). Circa 8,000 B.C., the climate began to warm, causing certain ecological shifts including the predominance of deciduous forests. These changes resulted in an alteration of Native American way of life, including expanding food-gathering techniques to include fishing and gathering of nuts and wild plants. By the Late Woodland Period (900 A.D.-1650), Native Americans began practicing farming (Parrish and Walmsley 1997). During this time period, Native Americans were known as the Lenape or Delaware Indians.

The Lenape Indians occupied various sections of New Jersey, concentrating in areas accessible by water such as the valleys of the Delaware, Passaic, Hackensack, and Raritan Rivers. Prior to European

settlement, Native Americans disturbed the natural landscape in order to clear sites for villages and for cultivation of crops, such as maize. Native Americans cut forests to acquire wood and bark to make utensils, weapons, canoes, shelters, and for fuel. The Lenape intentionally burned woods during the spring and fall to improve travel and hunting for game (Collins and Anderson 1994).

Prior to European settlement, the composition and density of forests within the region may have been modified through Indian-set fires; however, fire was likely only a minor factor on the ecology of Great Swamp NWR. Several land surveys were conducted in the early 1700s, which documented tree species such as swamp white oak, maple, poplar, beech, elm, and ash (Harris and Ziesing 2010).

The most significant anthropogenic impact to New Jersey's landscape, including the refuge, was undoubtedly caused by European settlers and their descendents. The first European settlers were living in Great Swamp by 1720 (Cavanaugh 1978). European colonists introduced new land use concepts, such as permanent settlements and political boundaries. Small villages and hamlets were created along the perimeter of the swamp, including New Vernon, Green Village, New Providence, Meyersville, Stirling, Millington, Basking Ridge, and Bernardsville (Cavanaugh 1978).

Prior to the Revolutionary War, early settlers logged the land that presently encompasses the refuge, particularly in the eastern portion (present day Wilderness Area), and farmed much of the open and shrub communities of the western portion of the refuge (Momsen 2007). By the 18th century, farming and logging became so intensive that New Jersey became known as "The Garden of North America." Grassland species, such as Eastern meadowlarks, bobolinks, upland sandpipers, woodchucks, and voles, increased as hayfields and pastures expanded during the early 19th century (Foss 1992; Foster and Motzkin 2003).

Local logging was productive enough to support the wagon wheel manufacturing industry and contributed to the success of the ironworks industry in Morris County. A constant supply of charcoal was required for the furnaces, and as a result, over-logging occurred in the area leading to the closure of some local forges. By 1778, no extensive areas of land well suited for farming remained wooded in the central part of the State (Collins and Anderson 1994). According to a visitor's observation in 1790, Chatham Township was "utterly treeless."

Records suggest that by the mid-1800s, a majority of the lowest elevations in the Great Swamp basin may have been logged. By 1844, farmers were draining the marshlands and began planting crops, such as foul meadow hay; however, logging activities resulted in flooding, which led to crop failure. In a report prepared by the New Jersey State Geologist, dated 1899, "cutting was most severe about 1850, and from 1850 to 1860 was the period of maximum deforestation" (Collins and Anderson 1994). During the late-1800s, Great Swamp's woodlands were further logged in response to the demand for lumber to construct boats for the Morris Canal; pitch, turpentine, and rosin for shipyards; railroad ties, shingles, and fruit baskets; and fuel for mills and iron forges (Cavanaugh 1978).

The 1800s witnessed the demise of many forest wildlife species from loss of habitat (forest clearing), bounty and market hunting, millinery trade, and natural history specimen collecting (Foster et al., 2002). Mountain lion, gray wolf, and elk were extirpated by the mid-1800s or early 1900s and have not recolonized the region. The passenger pigeon became extinct at the hand of humans during the same period (DeGraaf and Yamasaki 2001; Foster et al., 2002). In contrast, coyotes expanded eastward and were first sighted in New Jersey in the 1950's.

Plant and animal species that prefer open land reached their peak abundance in the mid-1800s; however, the historical record is unclear on the abundance and distribution of these species prior to the surge in farming. Foster and Motzkin (2003) suggest that species that prefer open land were opportunistic, expanding into newly cleared lands from small, scattered populations in the pre-settlement era. Other species expanded their range into New England from the Midwest. DeGraaf and Yamasaki (2001) consider grassland and shrubland birds as specialists that occupied native grasslands and shrublands in the region prior to the massive land clearing.

The soil disturbances resulting from agriculture result in soil homogeny (mixing) and depletion of key elements, such as carbon and nitrogen, that can last for decades or longer (Momsen 2007). In addition, late season harvests left agricultural soils exposed to elements and subject to erosion. These soil impacts may have influenced the current vegetation structure and composition. The dichotomy of vegetation patterns in the eastern (Wilderness Area) and western portions (management area) of the refuge reflect the differences in historic land use and land cover. The eastern portion of the present day refuge, while disturbed through logging, was not subject to the intensive soil and hydrologic alteration that result from agricultural practices. The western portion of the refuge had undergone soil disturbance from the clearing, ditching, and plowing associated with farming. As a result, the present day Wilderness Area vegetation patterns are consistent with the influence of post-glacial deposits that characterize the geologic history of the region. The pin-oak swamps and other vegetation communities of the western portion of the refuge reflect the post-colonization agricultural use (Momsen 2007).

#### Post-Industrial Influences

Habitat loss, due to post-industrial influences, is the major threat to wildlife in the United States. Habitat loss can be defined by three major components:

- Habitat fragmentation habitats being divided into smaller land components by roads and other development practices;
- Habitat destruction the complete loss of a habitat by clearing or other drastic change in land cover and use: or
- Habitat degradation the compromising of the ecological quality of habitat by exposure to stressors.
   Examples of stressors include pollutants, invasive species, or climate changes (NWF 2011).

On a global scale, land use and climate changes result in destruction, fragmentation and degradation of habitats (see section 3.1.7). Remaining degraded and fragmented habitats are more conducive to a lower diversity of generalist predators and species (species that can thrive in a wider range of ecological conditions) and less conducive to a higher diversity of habitat specialists (species that thrive in a very narrow range of ecological conditions) (Litvaitis 2003; Devictor et al., 2007). Shifts from many specialist species to fewer generalist species has been specifically studied and identified across taxa of plants and animals within variety of ecosystems ranging from forests to coral reefs (DeVictor et al., 2007; Clavel et al., 2011).

The explosion of population growth during the 20th century drastically altered the landscape of northern New Jersey and resulted in wide-scale habitat loss. A recent dramatic shift in development pressure from urban to rural areas has and continues to result in the development of valuable farmland, forestland, open space and wetlands (Collins and Anderson 1994). The amount of timberland (i.e., forest cover) in New Jersey has increased since 1987; however, an inventory conducted by the U.S. Forest Service, in

cooperation with the NJDEP, indicated that forest regeneration is actually declining. Forest succession toward climax stage, white-tailed deer herbivory and invasive species may limit the establishment and growth of many tree species throughout New Jersey (NJDEP 2008c).

Locally, the regional land use shift has caused the refuge to become an "island of habitat" within a highly developed landscape. As with many natural areas within New Jersey, the fragmentation of Great Swamp NWR from similar adjacent landscapes results in various issues associated with habitat degradation from encroaching urban development.

## Modern Hydrological Influences

Repeated attempts of draining, ditching and stream alteration of Great Swamp NWR occurred through the mid-1900s. In the 1920s, the U.S. Army Corp of Engineers proposed several flood control plans. In the 1930s, the Works Projects Administration constructed drainage ditches and straightened and deepened the channel of Black Brook; however, the overall wetland character of the swamp remained. Failure to effectively drain and manage flooding of the swamp eventually caused farming to be unprofitable and too difficult to maintain; therefore, many farmers moved away. By the 1940s and 1950s, many of the remaining farmhouses became occupied by non-farming families, commuters, and local business owners, and abandoned farm fields began to succeed to forest.

After being established as a national wildlife refuge in the 1960s, Great Swamp NWR staff began plugging

the previously constructed drainage ditches and creating short dikes with small water control structures in attempt to restore more than 1,000 acres of wetlands. Five major impoundments, encompassing a total of approximately 500 acres, were constructed in the 1970s and early 1980s in order to provide wildlife habitat and influence plant composition and abundance. Beginning in 1994, water levels were drawn down annually in an attempt to manage the five impoundments as moist soil units; however, this management technique was not successful as it resulted in a significant invasion of non-native purple loosestrife (*Lythrum salicaria*) and mild water pepper (*Polygonum hydropiperoides*) and was therefore terminated in 2001. The



USFWS

refuge currently manages for marsh habitat to maintain native wetland plant communities (USFWS 2003b).

## Invasive Species, Pests, and Disease

An "invasive species" is defined as a species that is (1) non-native (or alien) to the ecosystem under consideration and (2) whose introduction causes or is likely to cause economic or environmental harm or harm to human health (Executive Order 13112, February 1999). Invasive species have tremendous impacts on ecosystems, and the recreational, agricultural and commercial portions of the economies dependent on these ecosystems (USFWS 2010d).

Invasive species tend to be species that occur in high numbers and are therefore more likely to have multiple introductions of many individuals; are adaptable to a wide set of conditions (generalist); and may have greater genetic diversity and therefore more success in ecosystem establishment (Clavel et al., 2011).

Humans have deliberately and inadvertently introduced many species, some of which have had significant effects on native ecosystems (i.e., woolly adelgid, zebra mussel, European starling, and common carp). Some intentional introductions, such as ring-necked pheasant, may have negligible effects on native ecosystems. Other introductions, such as Norway rat, house sparrow, mute swan, and European starling, have adapted well to human habitation after their arrival in the United States.

Approximately 40 percent of the plants and animals federally listed as endangered species have been negatively impacted by invasive species (Pimentel et al., 2005; NJISC 2009). In addition to the ecological costs created by invasive species introductions and establishment, there are tremendous costs to various sectors of the economy including agriculture, recreation and tourism. It is estimated that invasive species cost approximately \$120 billion every year in the United States (Pimentel et al., 2005). New Jersey is impacted by a wide variety of invasive plants, animals, insects, fungi, and pathogens. For example, it is estimated that about 1,000 species or 30 percent of the State's vascular flora are non-native and generally believed to cover hundreds of thousands of acres within New Jersey (NJISC 2009). The annual economic impact to New Jersey alone has been estimated at \$290 million or 33 percent of the State agricultural cash receipts (NJISC 2009). New Jersey's high number of invasive species is attributable to its long history of colonization and its position as an international commercial and transportation hub (Snyder and Kaufman 2004).

The introduction of exotic disease has significantly altered the character of vegetation communities in New Jersey. One prominent example, the chestnut blight (*Cryphonectria parasitica*), is a parasitic fungus that was accidentally introduced to the United States in 1904 from eastern Asia. This fungus causes disease in the bark of chestnut trees, eventually killing the tree. Within 50 years, the fungus spread over the chestnut's entire range and decimated all mature trees in the northeastern United States. As a result, no fully grown chestnut tree remains in the forests of New Jersey. Although sprouts may develop from diseased tree trunks, they rarely grow more than 15 to 20 feet in height before being killed by the fungus. The massive die-off of the chestnut tree resulted in vast holes in New Jersey's forests, which are now filled by other tree species, such as hickory and oak (including pignut hickory and red oak) as well as other species such as red and sugar maple (McCormick and Platt 1980; Collins and Anderson 1994).

Other destructive fungi include Dutch elm disease, which is spread from tree to tree by the elm bark beetle, and dogwood anthracnose, which is resulting in major declines in native flowering dogwood species. Environmental stresses, such as acid rain and other atmospheric pollution, severe winter weather and drought, may have initially weakened the dogwood, causing it to become more susceptible to a fungus that eventually causes death to the tree (Collins and Anderson 1994).

Bacterial Leaf Scorch (BLS), caused by *Xylella fastidiosa*, is another disease that colonizes and obstructs the xylem of tree species. The disease was initially observed primarily in urban landscape trees; however, in 2001, the disease was sighted in a New Jersey woodland area and then documented in Parvin State Forest in 2003. BLS is now considered widespread in New Jersey and infects various tree species, including oaks, sycamores, maples, dogwoods, American elm, and some agricultural plants. Many other plants, such as numerous shrub species and grasses, become infected with BLS, but do not show symptoms and do not die (US Forest Service 2011).

Invasive wildlife diseases may also have potential impacts at Great Swamp NWR. A potentially disastrous type of chytrid fungus, *Batrachochytrium dendrobatidis* or *Bd*, has been severely impacting amphibian populations worldwide as animals become infected with a disease known as chytridomycosis (USFWS)

2010c; Borrell 2009; AARK 2011). The disease attacks the skin of the amphibian and makes trans-dermal respiration difficult and also attacks neurological systems and impacts behavior. As Great Swamp NWR is home to diverse group of New Jersey amphibians, this fungal infection has the potential to have serious implications to the ecology of the refuge. *Bd* has been identified in New Jersey (NJDEP 2011b) and the New Jersey Endangered and Non-Game Species Program (ENSP) is currently testing amphibians throughout New Jersey, including Great Swamp NWR, for disease presence. ENSP is working to determine if it is impacting or has impacted frog and salamander populations within the State.

A variety of exotic animal species, particularly insects, have impacted forests of the northeastern United States. The gypsy moth is one example of a leaf-eating insect that has impacted the forests of Great Swamp NWR. Gypsy moths were imported into Massachusetts from Europe in 1869 by a French scientist attempting to cross gypsy moths with silkworm moths to develop a strong race of silk producing insects; however, a windstorm accidentally blew the gypsy moth eggs out of the laboratory into the surrounding area. The caterpillars that hatched from these eggs had no natural predators and eventually spread into other eastern states. Although gypsy months were first discovered in New Jersey as early as 1919, defoliation in woodlands was not notably reported until after 1966. Since then, an average of 187,000 acres is defoliated annually; however, the highest amount of defoliation occurred in 1981, which resulted in more than 800,000 acres. The gypsy moths typically defoliate oak and pine species, as well as other tree



**USFWS** 

species include beech, birch, willow, poplar, and red maple. Defoliation often weakens trees and impairs natural growth; however, repeated defoliation over subsequent years often kills the tree. Certain oak species, such as red, black, and scarlet, are slightly resistant to gypsy moth defoliation, while pine species are more susceptible and often die after a single severe defoliation (Collins and Anderson 1994).

The Asian longhorned beetle (ALB) was imported from China into Brooklyn, New York in 1996. The beetle infestation spread to Long Island, Queens, and Manhattan. In 1998, a separate introduction of the beetle was discovered on trees in the suburbs of Chicago, Illinois. Beetles were also

detected in Jersey City (2002), and Middlesex and Union Counties (2004) in New Jersey. ALBs were also discovered on Staten Island and Prall's Island, New York in 2007 and most recently, in Worcester, Massachusetts in August 2008. In April 2008, both the Jersey City and Chicago infestations were declared eradicated. The USDA Animal and Plant Health Inspection Service's (APHIS) Plant Protection and Quarantine is implementing quarantine and control strategies to eradicate this species in New York, New Jersey, and Massachusetts. The ALB is a wood boring beetle that typically prefers several species of maples, box elder, horsechestnut, ash, poplar, buckeye, elm, London plane, birch, and willow as host trees. After mating, the female ALB chews depressions into the bark of various hardwood trees in which they lay their eggs. Once the eggs hatch, the larvae bore through the bark of the tree to feed on the sensitive vascular layer beneath, forming tunnels in the trunk and branches. This weakens the integrity of the tree and will eventually kill the tree if the infestation is severe enough. Over the course of a year, a larva matures and then pupates under the surface of the bark. An adult beetle emerges by chewing its way out of the tree, leaving a characteristic round hole. Beetles typically emerge from June through October (USDA

2010). Current management practices in New Jersey consist of removing infested trees, chipping in place, and burning the chips. The stumps of infested trees are ground to below the ground surface and all potential host trees within one-eighth to one-quarter mile radius of infested trees are removed to stop the spread of ALB (NJDEP 2011a).

The Emerald ash borer (EAB; *Agrilus planipennis*) is an exotic beetle that likely arrived in the United States on solid wood packing material carried in cargo ships or airplanes originating from Asia. EAB was discovered in southeastern Michigan near Detroit in 2002 and has since established in Quebec and Ontario; Ohio (2003); Indiana (2004); Illinois and Maryland (2006); Pennsylvania and West Virginia (2007); Wisconsin, Missouri, and Virginia (2008); Minnesota, New York, Kentucky (2009); Iowa and Tennessee (2010); and Connecticut, Kansas, and Massachusetts (2012). EAB was confirmed in Bucks County, Pennsylvania in March 2012. EAB was confirmed in Somerset County, New Jersey in May 2014 (Rutgers Cooperative Extension 2014). It has been confirmed in 23 states and two Canadian provinces (Rutgers Cooperative Extension 2014). Since its discovery, the EAB has killed tens of millions of ash trees in southeastern Michigan alone with tens of millions more lost in the other affected states. In attempt to slow the spread of EAB, regulatory agencies and the USDA have enforced quarantines and fines in many states to prevent potentially infested ash trees, logs, or hardwood firewood from being moved out of affected areas (USDA 2012b). The EAB is a serious threat to the State's forests and potentially to Great Swamp NWR due to the common presence of ash species within many refuge forests.

The EAB is a metallic green, wood-boring beetle that only feeds on native ash trees (*Fraxinus* spp.), including white (*F. americana*), green (*F. pennsylvanica*), blue (*F. quadrangulata*), and black (*F. nigra*). Adult EAB beetles leave a "D"-shaped exit hole in the bark when they emerge in the spring. The larva spends its life inside the tree, feeding on the spongy layer of the tree just beneath the bark. The feeding destroys the tissue and prevents the tree from moving water and nutrients back and forth from the roots to the rest of the tree, which eventually causes death in the tree (Wisconsin DATCP 2012). EAB can kill an ash tree in just a few years or a little longer, depending on the size of the tree.

Great Swamp NWR actively manages for a number of invasive plant species impacting the habitats of the refuge. Common shrub invasives of successional areas include multiflora rose, Russian olive, and autumn olive. Within the historically disturbed and successional forested areas, species such as garlic mustard, wineberry, Japanese honeysuckle, multiflora rose, tree-of-heaven, Japanese stiltgrass and long-bristled smartweed may be observed. Common reed, reed canary grass, and purple loosestrife have all developed as monotypic cultures within Great Swamp NWR, primarily along heavily manipulated wetland areas and along utility rights-of-way.

Additional information regarding common invasive plant species of Great Swamp NWR and current management strategies are included in the section 3.5.4.

#### 3.1.6 Current Climatic Conditions

#### **General Description**

The dominant feature of the atmospheric circulation over North America, including New Jersey, is a broad, undulating flow from west to east across the middle latitudes of the continent. These "prevailing westerlies" shift from north to south and vary in intensity during the course of the year, exerting a major influence on the weather throughout New Jersey. Geology, distance from the Atlantic Ocean, and prevailing

atmospheric flow patterns create distinct variations in the daily weather of New Jersey (OSCNJ 2009). These variations may influence local ecology and anthropogenic activity. Annual precipitation can range from approximately 43 to 47 inches, but may reach up to 51 inches in the north-central portion of the State. Measureable precipitation typically falls on approximately 120 days per year, although fall months are typically the driest with an average of 8 days of measurable precipitation per month (Rutgers University). July and August typically receive the most precipitation and February receives the least.

New Jersey is located between the 39th and 41st parallels, or about halfway between the equator and the North Pole. Its geographic location results in highly variable daily weather, which is influenced by wet, dry, hot and cold air masses. This type of climate, known as continental climate, is characterized by a significant variation between summer and winter temperatures and by relatively large fluctuations in daily temperature. During the winter, the prevailing winds originate from the northwest, which carry cold air masses from the sub-polar areas of Canada. From May through September, New Jersey is blanketed with moist tropical air originating from the Gulf of Mexico. Average temperatures in northern New Jersey range from 27.9 degrees Fahrenheit in January to 73.2 degrees Fahrenheit in July (Collins and Anderson 1994).

New Jersey is divided into five climate zones, designated as the Northern, Central, Pine Barrens, Southwest and Coastal Zones. Great Swamp NWR is situated between the Northern and Central Climate Zones. Due to Great Swamp NWR's position between the Northern and Central Climate Zones and based upon observations by refuge staff, the growing season at the refuge is estimated to be approximately 195 days (i.e., average between Northern and Central Climate Zones). The growing season is a period in which the daily temperature averages 43 degrees Fahrenheit or more.

The Northern Climate Zone consists primarily of elevated highlands and valleys. This zone generally exhibits colder temperatures than the other zones of the State and has minimal influence from the Atlantic Ocean. Clouds and precipitation are often enhanced by orthographic, or mountain, effects. Thunderstorms are typically responsible for producing most of the precipitation during summer months. The Northern Climate Zone generally has the shortest growing season of about 155 days (OSCNJ 2009).

The Central Climate Zone extends from New York Harbor and the Lower Hudson River to the Delaware River in the vicinity of Trenton. This zone consists of many urban settings with elevated pollutants produced from automobile traffic and industrial processes. Evening temperatures within the urban areas are typically higher than those of surrounding suburban and rural areas since paved and concrete surfaces retain heat, known as "heat islands." The northern perimeter of this zone often defines the boundary between the freezing and non-freezing precipitation during winter months. Approximately 15 to 20 days above 90 degrees Fahrenheit are often observed in central New Jersey. Included in table 3-6 below is a summary of mean precipitation and temperature collected at the Boonton, New Jersey Weather Station (located approximately 12 miles north of Great Swamp NWR) between 1971 and 2000.

	TABLE 3-6: MONTHLY AVERAGES FOR TEMPERATURE AND PRECIPITATION AT BOONTON WEATHER STATION (1971-2000)												
Parameter	Jan	Feb	Mar	Apr	May	Jun	July	Aug	Sept	Oct	Nov	Dec	Annual Average
Mean Temperature (°F)	27.4	29.8	38.9	49.6	60.0	68.7	73.6	71.8	64.0	52.1	42.9	32.8	51.0
Mean Precipitation (inches)	4.17	3.05	4.24	4.37	4.83	4.55	4.67	4.05	5.08	3.96	4.19	3.78	50.94

### 3.1.7 Global Climate Change

### Introduction

Increases in ambient temperatures of the earth's surface is expected to cause land-ice to melt and sea levels to rise. The increase of greenhouse gas concentrations emitted due to human activity is believed by science to amplify the earth's natural greenhouse effect and cause global climate change (NCDC 2011). Examples of greenhouse gases include carbon dioxide, methane, nitrous oxide, halocarbon, ozone, and water vapor (Global Climate Change Impacts in the United States 2009). Concentrations of carbon dioxide, a major greenhouse gas, have risen from 280 parts per million (ppm) prior to the industrial revolution to concentrations of approximately 370 ppm today (NCDC 2011). This change represents an atmospheric carbon dioxide increase of over 30 percent during this period. In New Jersey, long-term data documents an increase in average temperature and a rise in sea level that is consistent with observed and predicted global trends (NJDEP 2008d). An anthropogenic radiative forcing (increase of energy) of the atmosphere is estimated at an increase of 1.6 watts per meter (Wm-2) at 2005 levels relative to 1750 preindustrial values (Bates et al 2008). This forcing correlates to a global warming trend of positive 0.74 degrees Celsius between 1906 and 2005. A more rapid acceleration of warming has occurred in the latter fifty years (Bates et al, 2008). These rates of warming have been identified in the lower and mid-troposphere layers of the atmosphere as well as at the earth's surface (Bates et al 2008).

Data indicates that the Northeast has become warmer and wetter over the last century and particularly since 1970, at a rate of 0.45 degrees Fahrenheit per decade. Although is difficult to document the changes in the number of frost-free days in the Northeast, the growing season has increased since 1980 by approximately one week nationally with greater increases in the western U.S. than in the eastern U.S. Average annual precipitation has increased by 0.4 inches over the last century with increases in very heavy daily precipitation and decreases in the percent of precipitation falling as snow (Perschel et al. 2007).

Carbon dioxide emissions due to human activity are projected to further increase global temperatures by 2.5 degrees Fahrenheit to 10.4 degrees Fahrenheit over the period of 1990 to 2100. Global MSL is likely to rise an additional 4 to 35 inches over the same period (NJDEP 2008d). Rising ambient temperatures are expected to have direct and indirect impacts to human health, natural ecosystems, agriculture, and water supply in New Jersey.

The IPCC is a scientific organization developed by the World Meteorological Organization and the United Nations Environmental Program and comprised of hundreds of scientists worldwide. The IPCC evaluates

and reports on most current climate change science. IPCC reports in their "Summary for Policymakers of the Synthesis Report of the IPCC Fourth Assessment Report" that "warming of the climate system is unequivocal, as is now evident from observations of increases in global average air and ocean temperatures, widespread melting of snow and ice, and rising global average sea level" (IPCC 2007). The FWS has endorsed IPCC and released a summary of findings from the IPCC fourth assessment report (USFWS 2010a).

In response to accelerating climate change, the FWS prepared a plan entitled "Rising to the Urgent Challenges of a Changing Climate: A Strategic Plan for Responding to Accelerating Climate Change in the 21st Century", which was finalized in September 2010 (USFWS 2010a). The goals and objectives of the Strategic Plan fall under three major strategies:

- Adaptation the use of management techniques and strategies, including reactive and anticipatory, to reduce impacts to fish, wildlife and habitats as a result of climate change.
- Mitigation involves reducing the FWS "carbon footprint" by using less energy, consuming fewer
  materials, and altering land management practices with the ultimate intent to become carbon neutral by
  the year 2020.
- Engagement reaching out to FWS employees; our local, national, and international partners in the public and private sectors; our key constituencies and stakeholders; and citizens to join forces with them in seeking solutions to the challenges and threats to fish and wildlife conservation posed by climate change (USFWS 2010a).

The primary purposes of the plan are to present a vision for accomplishing the FWS mission in the face of accelerating climate change and to provide direction for our organization and its employees, defining our role within the context of the Department and the larger conservation community (USFWS 2010a).

In 2009, Congress urged the Council on Environmental Quality (CEQ) and the Department to develop a national, government-wide climate adaptation strategy to assist fish, wildlife, plants, and related ecological processes in becoming more resilient, adapting to, and surviving the impacts of climate change (USFWS et al. 2012). In response, an intergovernmental working group of federal, state, and tribal agency professionals developed the draft "National Fish, Wildlife, and Plants Climate Adaptation Strategy," which was released for public review and comment in January 2012. The purpose and overarching goal of the strategy is to provide a nationwide, unified approach, reflecting shared principles and science-based practices, to protect the nation's biodiversity, ecosystem functions, and sustainable human uses of fish, wildlife, and plants in a changing climate (USFWS et al 2012). The plan provides a basis for sensible actions that can be taken now, in spite of uncertainty that exists about the specific impacts of climate change, and presents guidance about what actions are most likely to promote natural resource adaptation (National Fish, Wildlife and Plants Climate Adaptation Partnership 2012). The plan was finalized in 2013.

### Potential Local and Regional Impacts of Global Climate Change

The information below represents a selection of some significant and scientifically supported climate-based ecological impacts that may occur within the Northeastern United States, including Great Swamp NWR. While it is certain that the climate in the future will be altered throughout the world, precise predictions are difficult due to variation in emission volumes, climate and ecosystem response, and other compensation

mechanisms or compounding factors (NABCI 2010b). This great potential for variation is reflected in the discussions within this section.

The difficulty of predicting climate induced impact is certainly true at the refuge specific level. Addressing and curtailing potential climate associated problems at the refuge will require extensive monitoring of potentially climate sensitive species, early detection of ecological and species impacts, and innovative and adaptive management strategies. These strategies are further discussed in the later chapters of the CCP.

### Water Resources

The earth's hydrological cycles are directly connected to climatic radiation and temperature levels (Bates et al. 2008). As a result it could be expected that changes in global temperature may influence rainfall patterns and subsequent flow and cycling of water within ecological systems. Weather instability (including an increase in short-term droughts and floods) resulting from global climate change may impact water recharge or input timing, reduce storage capacity, and increase drought or flooding (NABCI 2010b).

Some studies that compare trends in global climate change to rates of precipitation, runoff and river flow have shown a statistically significant correlation (Bates et al. 2008). Other studies have not identified trends or were not able to separate out the impacts from localized variables such as anthropogenic catchment (Bates et al, 2008). This inconsistency illustrates the influence of localized environmental characteristics on the specific effects of global climate change within a community or ecosystem. On a global scale however, there is fairly consistent pattern of significant runoff increases in the United States and higher elevations, and decreases in other global regions including West Africa and Southern Europe (Bates et al. 2008). Within the Northeast, winter flooding, precipitation and high flow periods are expected to increase by as much as 20 to 30 percent with increased rainfall impacts under varying levels of emissions (Frumhoff et al., 2007).

Some studies have projected two to five fold increases of extremely hot summer days and increases in short-term (one to three month) warm season droughts in the Northeast. Subsequent low flow (least amount of water volume within a stream) periods during summer seasons may be prolonged for northeastern streams. Water demands within ecosystems may also seasonally increase within the region due to increases in plant productivity and subsequent evapotranspiration (Frumhoff et al. 2007).

# Forest Community Impacts

Climate is a major factor on the range, rate of growth and reproduction of trees. In addition, climate impacts the forest ecological processes involving water and nutrient cycling. A 350 to 500 mile northward shift of forest complexes is expected by the end of the century as a result of global climate change (Iverson et al. 2008). Although these forest shifts are expected, the effect of global climate change on any community is complicated by many variables, including invasive species changes, stress and disease, habitat loss, species competition, deer



Barbara Frankenfield

grazing, seed dispersal and other wildlife influences (Frumhoff et al. 2007).

As with all types of flora and fauna, certain tree species are more likely to adapt to climate shifts while other species will not be as successful. Tree species extinctions not occurring in the last 120,000 years of gradual climate change may rapidly occur as some species may not be able to adapt to this abrupt change. Cool climate coniferous forests of the Northeast are considered particularly vulnerable. Other deciduous hardwood species, such as sugar maple (*Acer saccharum*), American beech (*Fagus grandiflora*), birches (*Betula* spp.), quaking aspen (*Populus tremuloides*), white ash (*Fraxinus americana*), and black cherry (*Prunus serotina*), may be lost in portions of their range (Stout et al., 2008; Frumhoff et al. 2007). Oakhickory and oak-pine forests may expand northward in the United States (NABCI 2010b). Particular species, such as white oak (*Quercus alba*), black oak (*Quercus nigra*), and black gum (*Nyssa sylvatica*), may expand their range northward under various warming scenarios within the Northeast (Stout et al. 2008).

Impacts to red maple (*Acer rubrum*), one of the most dominant forest tree species of Great Swamp NWR, may vary greatly under different warming scenarios. Although this species is projected to be impacted under certain high emissions conditions, red maple is highly adaptable and has expanded its range in the past 100 years (Frumhoff et al. 2007; Fei and Steiner 2007). Studies have shown significant growth increases (130 percent) among juvenile red maples corresponding with increases in soil temperature of up to 9 degrees Fahrenheit (Frumhoff et al. 2007). Due to the significant proportions of red maple-dominant communities at Great Swamp NWR, these varying scenarios could have significant implications for the refuge with regard to rates of succession and management responses.

Increased CO<sub>2</sub> driven photosynthesis within some forests may result in increased growth and productivity rates. This increased growth may result in increased water efficiency, demand for soil nutrients, and accelerated decomposition rates and could potentially offset some CO<sub>2</sub> production by providing increases in carbon storage. However, such benefits could be neutralized by forest loss due to land use changes (Frumhoff et al. 2007).

### **Birds**

It has been determined that approximately 36 percent of the 165 wetland breeding birds in the United States show medium or high vulnerability to climate change (NABCI 2010b). Wetland birds that occur at Great Swamp NWR projected to decline due to climate driven drought and flood cycles include common loon (*Gavia immer*), sora (*Porzana carolina*), and American bittern (*Botaurus lentiginosus*) (Frumhoff et al. 2007). Waterfowl and wading bird habitat may be affected as climate change results in changes in rainfall and temperature. Potential impacts to the prairie pothole wetlands could have an impact on breeding waterfowl throughout the continent due to their importance as breeding habitat for 50 to 80 percent of North American ducks (NABCI 2010b).

Due to their ability to adapt to varying conditions, common generalist resident bird species such as blue jay (*Cyanocitta cristata*), American robin (*Turdus migratorius*), Northern cardinal (*Cardinalis cardinalis*), tufted titmouse (*Baeolophus bicolor*) and red-tailed hawks (*Buteo jamaicensis*) may be less affected or increase under various emissions scenarios. Other common Great Swamp NWR passerines, such as white-throated sparrows (*Zonotrichia albicollis*) and the American goldfinch (*Carduelis tristis*), may be impacted by global climate change as their current ranges continually shift northward (Matthews et al. 2008).

Habitat specific and migratory species, especially northern forest birds, have been determined to be particularly vulnerable to global climate change (NABCI 2010b). Approximately one third of the 312 forest

breeding birds in the United States have been found to have medium or high susceptibility to global warming (NABCI 2010b). A number of less common Great Swamp NWR forest passerines and neotropical migrants, such as wood warblers (*Dendroica* spp.), yellow-bellied flycatcher (*Empidonax flaviventris*), veery (*Catharus fuscenscens*) and hermit thrush (*Catharus gluttatus*) have all been predicted to decline as a result of rising global temperatures (NABCI 2010b; Frumhoff et. al 2007). Changes in migratory timing, including the seasonal availability of food resources, would be a major contributing factor to these declines (NABCI 2010b). The FWS suggests monitoring populations of insect eating birds, such as nightjars (Family *Caprimulgidae*) and swifts (Family *Apodidae*), as an early indicator of potential impacts to forest habitats (NABCI 2010b). High elevation species, such as the Bicknell's thrush (*Catharus bicknelli*), that rely on a spruce fur habitat, are expected to be more heavily impacted under various emissions scenarios.

Northern grassland areas are expected to become drier with increased evapotranspiration caused by global climate change impacts. It is also suspected that increased atmospheric carbon dioxide may contribute to faster succession of woody species in grassland habitats (NABCI 2010b). Approximately 50 percent of grassland bird species of the United States, including the State-listed bobolink (*Dolichonyx oryzivorus*), are expected to be impacted by global climate change (NABCI 2010b). Christmas bird count data indicates that grassland birds were the only general group of birds unable to shift north in response to global climate change over the last 40 years. This inflexible response has been attributed to the poor quality of northern grassland habitats (NABCI 2010b).

# Insects, Pathogens and Invasive Species

As trees become stressed from climate change, introduced Northeastern pests may become more successful at infiltrating populations of trees. Since insects are poikilothermic (cold-blooded) animals and sensitive to temperature fluctuation, climate change may also result in redistributions of pest insects and subsequent forest impacts (Logan et al., 2003). As growing and reproductive seasons are prolonged, some insects, including pest insects, will likely produce more generations per season (Ibanez et al. 2011). Insects that may benefit from warming scenarios may include the wooly adelgid, emerald ash borer, and gypsy moth. Certain parasitic fungi and other diseases, including Dutch elm disease, white pine blister rust and beech bark disease, are also expected to benefit from climate change (Frumhoff et al. 2007).

In addition to pathogens, fungi and insects, certain invasive plants including kudzu, Canada thistle and weedy vines, such as Japanese honeysuckle, appear to respond positively to rising CO<sub>2</sub> and would be expected to expand their range in Northeastern forests (Frumhoff et al. 2007).

Some wildlife diseases' ability to spread and infect hosts may also be connected to climate change. The amphibian-infecting chytrid fungus, *Bd* (see section 3.1.5), has been potentially linked to climactic changes including variations in temperature and rainfall (Pounds et al. 2006; Rohr et al. 2011); however, the full nature and extent of this connection has not yet been fully determined (Borrell 2009). Efforts have been made to model the effect of climate and anthropogenic activity on *Bd* and predict future infections on a global scale (Rohr et al. 2011).

In addition to changes in parasitic relationships, there is a high potential for global climate change to impact other crucial ecological interactions, such as trophic (feeding) and mutualistic relationships. Climate induced interruptions between angiosperm plant flowering and pollinator flight activity periods (phenology) have the potential to severely impact ecosystems worldwide (Memmott et al. 2007). There is evidence that the first flowering date of some plants has been advanced by an average of four days per degree

centigrade over the past 100 years in temperate zones (Memmott et al. 2007). According to some climate change models, phenological shifts resulted in a reduction of floral resources available to 17 to 50 percent of all pollinator species due to a reduced overlap between the pollinators activity period and plant food availability (Memmott et al. 2007). Specialized species with a limited range of food hosts may be especially vulnerable to these climate induced disruptions. As with other ecological predictions related to global climate change, we could expect great variation in responses among different species or the same species in various locations and conditions (Ibanez et al. 2010).

A large body of scientific evidence indicates that global climate change will result in worldwide ecological consequences in the future. While numerous ecological and anthropogenic variables make the most precise and site specific determinations difficult, certain shifts or impacts have a higher potential of occurring. Some of those changes that could impact the refuge include the following:

- More instability in hydric regimes with increased periods of drought and flood.
- Reductions in water quality or more seasonal changes in water quantities.
- Changes in seasonal temperatures, including increases in extremely hot summer days.
- Potential increases in forest productivity and related ecological processes such as succession.
- Northward shifts of forest communities, including expansions or losses of certain community types.
- Potential increase in opportunities for pests and disease within some forest communities.
- Disruptions to key ecological interactions, such as pollination and timing of migrations.
- Increases of various insect populations.
- Losses of some northern forest breeding, wetland and grassland bird species.
- General stability or increases among generalist species and losses of specialist species.

### 3.1.8 Air Quality

### Regional Air Quality - Criteria Pollutants

The 2012 Air Quality Index Report, published by the NJDEP Bureau of Air Monitoring, provides the most recent report data available. In New Jersey, there are monitoring stations that continually monitor six specific criteria air pollutants, which are used as indicators of air quality and for which National Ambient Air Quality Standards (NAAQS) have been established by the EPA. These pollutants are listed as carbon monoxide (CO), nitrogen oxide (NO<sub>2</sub>), ozone (O<sub>3</sub>), sulfur dioxide (SO<sub>2</sub>), particulate matter (PM) and lead (Pb). Because ambient levels have dropped far below the standard throughout the State, lead is only monitored through the Bureau of Air Quality Monitoring Network at the New Brunswick Station. Ambient air quality data is used as the baseline for evaluating the effect of the construction of new emission sources or of modifications to existing sources. New stationary sources of air contamination require permits from the NJDEP Bureau of Air Quality.

TABLE 3-7: CRITERIA POLLUTANTS MONITORED WITHIN THE SUBURBAN REPORTING REGION (INCLUDING GREAT SWAMP NWR)							
Station County CO SO <sub>2</sub> PM O <sub>3</sub> NO <sub>2</sub>							
Chester	Morris		Х		Χ	Χ	
Morristown	Morris	Χ		Χ			
New Brunswick	Middlesex			Х			
Perth Amboy	Middlesex	Χ	Х	Χ			
Rutgers University	Middlesex				Х	Х	
Notes:X =	Notes:X = Tested at Station = Not Tested at Station						

The air monitoring data is also used to characterize the general air quality within nine distinct Air Quality Index Reporting Regions covering New Jersey. Great Swamp NWR is contained entirely within Reporting Region 3 – Suburban Region. Reporting Region 3 includes five stations for measuring criteria pollutants in Morris, Somerset and Middlesex Counties, including stations in Chester (Route 513) and Morristown in Morris County.

Descriptor ratings, ranging from "Good" to "Very Unhealthy," have been established to provide a general system of rating the regional air quality. The NAAQS is given a numerical Air Quality Index (AQI) rating. The primary health-based standard AQI rating for each pollutant is generally a value of 100; any pollutant values above 100 are considered unhealthy. The values for each pollutant are as follows: 0 to 50 is considered "good"; 51 to 100 is considered "moderate"; 101 to 150 "is unhealthy for sensitive groups"; 151 to 200 is "unhealthy"; and 200 to 300 is "very unhealthy" air quality.

According to the 2012 AQI Report, the Suburban Region had 305 days of "good" air quality, 48 days of "moderate" air quality and 12 days of air quality considered "unhealthy for sensitive groups." Based on the NJDEP 2012 Air Quality Monitoring Report, there were no days marked as "unhealthy" or "very unhealthy" overall within the region. Regions with closer proximity to the urban centers of Philadelphia and New York City tended to have less "good" air quality days and more "moderate" air quality days than the Suburban region. These urban areas also tended to have a number of particulate matter exceedances during the course of the year (NJDEP 2012).

Data for the Suburban Region indicates that excessive ozone is the most common cause of air quality exceedances in the region and most often occur in the summer. Daily AQI Exceedances (above 100) for Region 3 in which ozone levels rise above NAAQS may occur several times annually during warmer months in the vicinity of Great Swamp NWR.

# Regional Air Quality - Air Toxics

Air toxics are a large group of pollutants that are likely to be emitted into the atmosphere in large enough quantities to result in adverse health effects, including lung and respiratory conditions, birth defects and cancer. Although there is no Federal air quality standard for these toxicants, Congress in 1990 directed the EPA to begin addressing 200 of these substances by developing technology control standards (NJDEP Department of Air Monitoring).

Some of these toxicants are tested for in Air Quality Monitoring Stations through a manual monitoring network. The data obtained through samples collected are then analyzed in a laboratory. The data collected through manual sampling cannot be monitored in real time as the criteria pollutants are. Seventy volatile organic compounds (VOCs) are air toxics monitored under the manual monitoring network. VOCs are typically emitted from industrial sources, including chemical plants, factories and motor vehicles. In addition to being linked to adverse health effects, VOCs contribute to the development of ground level ozone. Ozone is a gas that forms when nitrogen oxides and VOCs react in the presence of sunlight and heat. Ozone is the most common criteria pollutant exceeding standards in the State. Ozone season is during the summer and ozone formation occurs mainly during daytime. Repeated exposure to ozone results in damage to the lungs and aggravates many respiratory ailments. Children and asthmatics are especially prone to adverse health effects due to exposure to ozone.

VOCs are measured at four monitoring stations in New Jersey. For the purposes of the Great Swamp NWR CCP, data collected at the geographically closest station to the refuge (the Chester Station-Approximately 12.5 miles northwest of Great Swamp) from the most recently available NJDEP Bureau of Air Monitoring Report (2007) are shown in table 3-8. Ten VOCs were found at the Chester Station in mean concentrations above the accepted long-term health benchmark established by NJDEP. These compounds include the following in micrograms per cubic meter (ug/m3). Table 3-8 also includes a risk ratio (RR), which evaluates the potential harm of a chemical by evaluating its concentration in the sample against the established benchmark. If the risk ratio is greater than one, its level of concentration may be of concern (NJDEP 2007b).

TABLE 3-8: AIR TOXICANTS EXCEEDING LONG-TERM HEALTH BENCHMARKS CHESTER LABORATORY MONITORING STATIONS (2012)							
Pollutant	NJDEP Long-Term Health Benchmark	Chester A	nnual Mean				
Fonutant	(ug/m³)	ug/m³	Risk Ratio (RR)				
Acetaldehyde	0.45	1.50	3				
Acrolein	0.02	0.85	42				
Acrylonitrile	0.015	0.029	2				
Benzene	0.13	0.64	5				
1,3 –Butadieine	0.033	0.042	1.3				
Carbon Tetrachloride	0.17	0.67	4				
Chloroform	0.043	0.084	2				
Chloromethane	0.56	1.14	2				
1,2-Dibromoethane	0.0017	0.005	3				
1,2-Dichloroethane	0.038	0.072	2				
Formaldehyde	0.077	2.45	32				

The results indicate that Acrolein and formaldehyde have, by many magnitudes, the highest risk ratio of the chemicals exceeding benchmarks at the Chester Station. These two chemicals have been summarized below.

Acrolein is an industrial VOC typically associated with the production of acrylic acid and is commonly produced in the atmosphere. It vaporizes easily and is released into the atmosphere through the combustion of many different substances including fossil fuels, tobacco smoke, cooking oils and grease, and during residential commercial or industrial fires. It may also be used as an agent to control aquatic

weeds, bacteria, algae and mollusks (ASTDR 2011). Exposures to acrolein typically come from breathing in tobacco smoke, automobile exhaust, vapors from cooking grease, or exposure to facilities where acrolein is manufactured or used (ASTDR 2011). Acrolein is found throughout the environment, including soils, water, and air. The chemical dissipates rapidly from soil and water, and breaks down rapidly in the air (50 percent within one day of release) due to interaction with chemicals and sunlight (ASTDR 2011). Little is known about the health effects of acrolein; however, breathing large quantities could cause lung damage or death. Exposure to lesser amounts can cause eye and throat irritation (ASTDR 2011). The EPA has not determined this chemical to be carcinogenic based on the lack of data.

Formaldehyde is a colorless gas with a pungent smell commonly used for a variety of applications. It is used in the production of textiles, resins and other chemicals. It is also used as embalming fluid, disinfectant, fungicide, fertilizer and food preservative. It is also found some cosmetics and medicines. Formaldehyde naturally occurs in low levels in plants and animals, including humans (ASTDR 2011). Releases of formaldehyde into the air may be the result of its industrial production, or release from wood products such as particle board, paints and varnishes, automobile exhaust, cigarette smoke, carpets and some fabrics. Indoor air levels of formaldehyde are generally greater than outdoor air levels. In general formaldehyde breaks down quickly in the air (typically within hours) and dissipates quickly in water. It evaporates rapidly from soils and does not accumulate in plant or animal tissue (ASTDR 2011). The most common exposure to formaldehyde is direct inhalation. Formaldehyde is classified as a carcinogen and a mutagen based on inhalation studies (ASTDR 2011). It is corrosive in nature and can cause eye, ear nose mouth, throat or skin irritation and neurological damage (NJDHSS 2010; ASTDR 2011)

# 3.2 Regional Demographic and Socioeconomic Setting

# 3.2.1 Population

As with many undeveloped areas in New Jersey, the refuge is surrounded by suburban and urban landscape. The refuge lies approximately 11 miles south of Morristown, the Morris County seat (see map 3-1). Downtown New York City is less than 30 miles away, and the top five cities or townships in New Jersey with the highest population estimates (i.e., Newark, Jersey City, Paterson City, Elizabeth City, and Edison Township) are less than 25 miles away (U.S. Census Bureau 2010). Many local residents commute to these nearby metropolitan areas for work.

New Jersey is the most densely populated state in the country with an estimated 1,185 people per square mile (table 3-9). Of the 21 counties in New Jersey, Morris County and Somerset County are the 11th and 12th most densely populated, respectively (U.S. Census Bureau 2011a). As with the nation as a whole, the population of New Jersey and both counties has increased over the last 10 to 18 years (table 3-9). However, Somerset County's population has grown more quickly than the Nation's, the State's, or Morris County's growth rates. Between 1990 and 2000, Somerset County's population grew (about 24 percent) more than twice as much as New Jersey's (9 percent) or Morris County's (11.6 percent). Between 2000 and 2010, estimated population in the United States was at 9.7 percent. New Jersey's population growth during this period was 4.5 percent.

Overall, median age in the United States has increased approximately 3 percent between 2000 and 2007 (U.S. Census Bureau 2010). During this same time span, median age was higher in the State of New Jersey (37.4), Morris County (42.4), and Somerset County (39.0) compared to the United States (38.5).

TABLE 3-9: NATIONAL, REGIONAL, AND LOCAL COMMUNITY FOR AREAS NEAR GREAT SWAMP NWR **Population** Population in 2010 Change Community **Land Area** 2010 Persons per 2000 1990 to 2000 to (square **Population** square mile **Population** 2000 2010 miles) 87.3 United States\* 308,745,538 3,537,438.44 281,424,602 13.15% 9.71% 8,791,894 7,417.34 1185.3 8,414,360 8.85% 4.49% New Jersey 468.99 11.60% Morris County 492,276 1,049.7 470,212 4.69% 9.36 Chatham Township 10,452 1,164.2 10,086 7.74% 3.63% Harding Township 3,838 20.44 192.7 3,180 20.69% 12.64% Long Hill Township 8,702 12.14 734.3 8,777 12.15% -0.85% Morristown 18,411 3.03 6,284.9 18,544 14.55% -0.71% Chatham Borough 8,962 2.41 3,776.1 5.66% 5.93% 8,460 Somerset County 323,444 304.69 1,061.6 297,490 23.81% 8.72% Bernards Township 26,652 23.93 1,113.6 24,600 8.34 7,707 12.91 597.2 7,345 11.34% 5.51% Bernardsville Borough

#### Notes:

Source: U.S. Census Bureau Population Estimates Program and American Fact Finder. Retrieved September 2011. (http://factfinder.census.gov/home/saff/main.html?\_lang=en)

<sup>--</sup> indicates data were not available

<sup>\*</sup> Census 2010 data used for U.S. population

According to the U.S. Census Bureau 2000 Census Data (U.S. Census Bureau 2010), New Jersey's population consisted of 68.6 percent white persons not of Hispanic or Latino origin, slightly lower than the percentage reported for the nation's population as a whole (72.4 percent). Morris County (82 percent) reported higher percentages, while Somerset County (70.1 percent) compared to New Jersey and the United States. The percentages of residents identifying themselves as Black or African American were lower in Morris (3.1 percent) and Somerset (8.9 percent) Counties when compared to New Jersey (13.7 percent) and the U.S. (12 percent) (U.S. Census Bureau 2010). This trend is consistent for residents of other ethnicities, with



**USFWS** 

one exception. Both Morris (9 percent) and Somerset Counties (14.1 percent) had higher percentages of residents identifying themselves as Asian compared to New Jersey (8.3 percent) and the U.S (4.8 percent). (U.S. Census Bureau 2010).

### 3.2.2 Employment and Income

Data analyses by Headwaters Economics (2009a) show that, based on data from 2006, employment (total jobs) in the State of New Jersey has been dominated almost equally by retail trade (10.8 percent), healthcare and social assistance (10.7 percent), and State and local government positions (11.2 percent). Manufacturing accounted for 6.6 percent of all jobs in the State in 2006, a decrease of about 2 percent compared to 2001. Employment patterns in Morris and Somerset Counties differed slightly from the State's in that professional and technical services (e.g., lawyers, accountants, scientific researchers) comprised the largest number of jobs (about 12 percent of total jobs in both Counties), followed by retail trade and health care and social assistance (Headwaters Economics 2009b, 2009c). Farm employment accounts for less than 0.5 percent of the total employment for Morris County, Somerset County, and New Jersey.

These patterns are similar to national employment by industry figures in 2006. For the United States as a whole, retail trade, state and local government, and health care and social assistance accounted for between 10 and 11 percent of the total jobs each (Headwaters Economics 2009d). The biggest difference between the county and the national employment information was within the professional and technical services category. Nationally, this category only accounted for about 7 percent of the total jobs, compared to about 12 percent for each county, and 8 percent for the State.

Currently, the United States is recovering from its largest recession since the 1930's (e.g., Bull and Felsenthal, 2009). The average national unemployment rate for 2009 was estimated at 9.3 percent, and equaled or exceeded 10 percent in October, November, and December of 2009 (BLS 2010a). National unemployment rates consistently remained near 10 percent throughout 2010 (BLS 2011) and have slowly dropped to the current (July 2014) level at 6.2 percent (BLS 2014). Historically, New Jersey has fared marginally better than the nation as a whole in regards to unemployment, usually experiencing lower unemployment rates (table 3-10). New Jersey was, however, above the national unemployment average for 2011, 2012, and 2013. Over the last ten years or so, Morris and Somerset Counties have had unemployment rates about 1.5 percent lower than the national figures (BLS 2010a, BLS 2010b, BLS 2011,

BLS 2012a and BLS 2012b). New Jersey had similar unemployment numbers to the United States as a whole, while unemployment estimates for Morris and Somerset Counties were between 1 and 2 percent lower (BLS 2010b; BLS2011; BLS 2012a; BLS 2012b). Between 2009 and 2010 the average unemployment rate in New Jersey rose slightly by 0.4 percent and dropped by 0.7 percent in 2011(BLS 2011, BLS 2012a and BLS 2012b).

TABLE 3-10: ANNUAL AVERAGES OF UNEMPLOYMENT RATES FOR THE UNITED STATES, NEW JERSEY, MORRIS COUNTY AND SOMERSET COUNTY BETWEEN 2000 AND 2013					
		Average Annu	ıal Unemploymer	nt Rate <sup>1</sup>	
Year	U.S.	New Jersey	Morris Co.	Somerset Co.	
2001	4.7	4.3	3.3	3.3	
2002	5.8	5.8	4.6	4.8	
2003	6.0	5.9	4.6	4.6	
2004	5.5	4.9	3.7	3.7	
2005	5.1	4.5	3.3	3.4	
2006	4.6	4.6	3.3	3.4	
2007	4.6	4.3	3.0	3.1	
2008	5.8	5.5	4.0	4.1	
2009	9.3	9.2	7.2	7.4	
2010	9.6	9.5	7.3	7.4	
2011	8.9	9.3	7.0	7.1	
2012	8.1	9.3	7.1	7.3	
2013	7.4	8.2	6.3	6.3	
Ten Year Average 2001-2013	6.6	6.6	5.0	5.1	

<sup>&</sup>lt;sup>1</sup> U.S. data from Bureau of Labor Statistics (BLS). Labor Force Statistics from the Current Population Survey. Retrieved 3 May 2010 and 20 August 2014. (http://www.bls.gov/cps/). All other data from Bureau of Labor Statistics (BLS). 2010b. Local Area Unemployment Statistics. [Online] Retrieved 3 May 2010 and 20 August 2014 (http://www.bls.gov/lau/data.htm).

In general, New Jersey, Morris County, and Somerset County are affluent compared to the rest of the country (see table 3-11; U.S. Census Bureau 2011a). Median family income per year in New Jersey exceeds the national figure by over \$21,000 while this value for Morris and Somerset Counties exceeds the national figure by over \$50,000. However, median family income and per capita family income, when adjusted for inflation, have decreased in the United States, New Jersey, Morris County, and Somerset County between 1999 and 2005-2009 (U.S. Census Bureau 2011a).

TABLE 3-11: CALCULATED ANNUAL MEDIAN FAMILY INCOME AND PER CAPITA INCOME FOR THE UNITED STATES, NEW JERSEY, MORRIS COUNTY AND SOMERSET COUNTY							
Location	Annual Estimate	Census 2000 (1999 dollars)	2000 Adjusted (2009 dollars)	2005-2009 (2009 dollars)	Percentage Change		
United States	Median Family Income	50,046	64,466	62,363	-3.26		
	Per Capita Income	21,587	27,798	27,041	-2.72		
New Jersey	Median Family Income	65,370	84,179	83,957	-0.26		
·	Per Capita Income	27,006	34,777	34,566	-0.61		
Morris County	Median Family Income	89,773	115,604	114,019	-1.37		
·	Per Capita Income	36,964	47,599	46,764	-1.75		
Somerset County	Median Family Income	90,605	116,675	113,873	-2.40		
	Per Capita Income	37,970	48,895	46,835	-4.21		

<sup>&</sup>lt;sup>1</sup> Data adjusted for inflation using the Bureau of Labor Statistics inflation calculator (http://www.bls.gov/data/inflation\_calculator.htm). Source: U.S. Census Bureau. 2011. American Fact Finder Page. [Online] Retrieved September 2011. (http://factfinder.census.gov/home/saff/main.html?\_lang=en).

### 3.2.3 Recreation and Tourism

Tourism is an important part of New Jersey's economy. A recent study completed by IHS Global Insight (2009) found that tourism spending in 2008 contributed \$27.9 billion to New Jersey's gross State product, accounting for 5.8 percent of the State's total gross state product. The same study found that tourism expenditures were responsible for over 443,000 jobs, about 10.9 percent of the State's total employment. Tourism also generated an estimated \$7.7 billion in Federal, State, and local government taxes for 2008 (IHS Global Insight 2009). Activities generating the most tourism dollars included dining, entertainment, gambling, shopping, sightseeing, and similar (D.K. Shifflet & Associates 2009). While tourism is important to the State's economy, it plays a smaller role in the region around Great Swamp NWR. A 2008 regional analysis of tourism in New Jersey shows the northwestern New Jersey Skylands region, including Great Swamp NWR, comprised the smallest share of total statewide tourism spending at 8.5 percent (IHS Global Insight 2009). Morris County itself; however, was listed as ninth out of the 21 New Jersey counties for overall tourism expenditure in 2008 at a total of \$1,323,000,000.

Great Swamp NWR has the potential to increase visitation, and associated economic benefits to the area, because of its proximity to highly populated areas. Great Swamp NWR currently attracts an estimated

150,000 to 160,000 visitors per a year to the region from throughout the United States and various countries.

Based on a recent report completed by the FWS, over 34 million people visited refuges for recreation in the lower 48 States (Carver and Caudill 2007). These visits generated almost \$1.7 billion in sales in regional economies, supporting 27,000 jobs and nearly \$543 million in employment income. Refuge recreation spending generated an additional \$185.3 million in tax revenue at the local, county, State, and Federal levels.

# 3.2.4 Contribution of the Refuge to the Local Economy

Refuges provide many benefits to local economies in addition to tourism dollars. Property values and associated property taxes often increase near open spaces, benefitting local communities (Gies 2009). In addition, land in public ownership requires little in the way of services from municipalities yet it provides valuable recreation opportunities and quality of life benefits for local residents.

National wildlife refuges also contribute to local economies through shared revenue payments. Under the provisions of the *Refuge Revenue Sharing Act* (the Act of June 15, 1935; 16 U.S.C. 715s), the FWS pays an annual refuge revenue sharing payment to counties that contain lands the FWS administers. The exact amount of the annual payment depends on Congressional appropriations, which in recent years have tended to be less than the amount to fully fund the authorized level of payments (USFWS 2002a). Recent FWS revenue sharing payments for Great Swamp NWR are presented in table 3-12.

TABLE 3-12: RECENT GREAT SWAMP NWR REVENUE SHARING PAYMENTS (1986 THROUGH 2012)						
Voor	Municipality					
Year	Chatham	Harding	Long Hill			
1986	\$22,749	\$60,364	\$37,015			
1987	\$22,473	\$59,821	\$37,841			
1988	\$ 27,096	\$ 72,127	\$ 46,670			
1989	\$ 29,676	\$ 78,996	\$ 51,640			
1990	\$ 35,656	\$ 94,915	\$ 64,019			
1991	\$ 24,182	\$ 66,500	\$ 49,005			
1992	\$ 22,160	\$ 69,538	\$ 45,029			
1993	\$ 21,135	\$ 69,385	\$ 45,777			
1994	\$ 21,011	\$ 68,708	\$ 48,066			
1995	\$ 17,905	\$ 58,552	\$ 43,263			
1996	\$ 21,195	\$107,062	\$ 56,520			
1997	\$ 19,349	\$ 97,740	\$ 52,398			
1998	\$ 18,210	\$ 91,983	\$ 49,311			
1999	\$ 16,954	\$ 85,638	\$ 49,258			
2000	\$ 14,872	\$ 75,124	\$ 46,212			
2001	\$ 19,238	\$306,479	\$107,428			
2002	\$ 17,972	\$286,306	\$102,015			
2003	\$ 17,273	\$281,394	\$101,726			

TABLE 3-12: RECENT GREAT SWAMP NWR REVENUE SHARING PAYMENTS (1986 THROUGH 2012)							
Voor		Municipality					
Year	Chatham	Harding	Long Hill				
2004	\$ 15,278	\$248,959	\$ 90,904				
2005	\$ 17,255	\$281,164	\$102,663				
2006	\$ 15,970	\$263,458	\$ 95,018				
2007	\$ 16,993	\$254,754	\$ 92,894				
2008	\$16,993	\$197,652	\$72,072				
2009	\$16,993	\$188,461	\$67,850				
2010	\$28,136	\$60,436	\$118,333				
2011	\$30,150	\$126,803	\$64,762				
2012	\$28,331	\$119,154	\$60,856				

# 3.3 Refuge Administration

# 3.3.1 Refuge Establishment and Land Acquisition

In 1959, the Port Authority of New York & New Jersey announced plans to consider Great Swamp as a potential site for a commercial jet airport. As a result of major opposition, local citizens formed the Great Swamp Committee of the North American Wildlife Foundation, and through a national campaign, raised one million dollars to acquire nearly 3,000 acres. The Foundation began acquiring these lands in 1960 with the intention to donate this area to the United States. Great Swamp NWR was established in 1960 in accordance with provisions of the Migratory Bird Conservation Act of 1929, and formally dedicated by the Secretary of the Interior in 1964.

Great Swamp NWR, presently 7,773 acres, comprises the largest land ownership (53 percent) of the GSW area. Remaining lands are predominantly held in private ownership with the exception of the Somerset County Lord Stirling Park and Environmental Education Center (1,027 acres) and the Morris County Outdoor Education Center (40 acres). Additional information regarding establishment and acquisition history is included in section 1.5 of chapter 1.

#### Helen C. Fenske

Helen C. Fenske was a Green Village resident, who in the early 1960s, led a grassroots effort to prevent the Great Swamp from becoming a commercial jetport, as planned by the Port Authority of New York and New Jersey. Through her skillful community organizing, fundraising and political advocacy, Ms. Fenske worked to raise more than \$1 million to purchase and donate nearly 3,000 acres of land to the Department for the establishment of Great Swamp NWR.

After the establishment of Great Swamp NWR, Ms. Fenske's efforts to improve and protect the refuge continued. Ms. Fenske was instrumental in developing Great Swamp NWR's Wilderness Area in 1964, the first NWR wilderness area in the United States.

Ms. Fenske continued conservation efforts throughout her life, including fostering the development environmental commissions, protecting open space and wetlands, and promoting the creation of Wallkill and Cape May NWRs. Ms. Fenske also served as the Assistant Commissioner of NJDEP. The Department

of Interior's Conservation Service Award was among the many awards she received during her lifetime. Helen C. Fenske died on January 19, 2007 at the age of 84.

### 3.3.2 Great Swamp NWR Staffing and Budgets

Great Swamp NWR currently consists of nine permanent staff: a Refuge Manager; Deputy Refuge Manager; Refuge Wildlife Biologist; Refuge Contaminants Biologist; Visitor Services Manager; Visitor Services Specialist; Engineering Equipment Operator; Maintenance Worker; and Refuge Law Enforcement Officer. The refuge also includes two temporary staff: a Biological Technician and Administrative Assistant.

Table 3-13 below summarizes general budget, visitation and volunteer hour data.

TABLE 3-13: GREAT SWAMP NWR STAFFING, BUDGET, VOLUNTEER HOURS AND VISITATION DATA							
Category	2010	2011	2012	2013	2014		
Refuge Acreage	7,768	7,768	7,768	7,768	7,768		
Budget	\$1,388,948.00	\$1,473,347.00	\$1,405,327.97	\$1,229,362.28	1,220,914.00		
Salaries/ops <sup>A</sup> (FTE's)	\$1,340,423.00	\$1,175,423.00	\$1,210,784.53	\$1,220,797.28	\$1,206,914.00		
Salaties/ops/ (FTES)	(9.5)	(8.0)	(9.0)	(9.0)	(8.0)		
Volunteer Hours	15,143	12,800	11,538	12,370	11,683		
Visitation	156,500	165,000	168,000	170,000	172,000		

Notes:

# 3.3.3 Refuge Facilities and Maintenance Summary

The following is a summary of current refuge facilities, including wildlife management facilities, maintenance facilities, roads, parking lots and other visitor facilities, and other structures not occupied or in use. Facilities include the following:

- Refuge Headquarters is an administrative building that contains offices of staff members, a meeting room, bathrooms, a refuge receptionist desk, and informational displays and materials.
- The Wildlife Observation Center (WOC) is an area located off of Long Hill Road ideal for observing wildlife in forested, emergent and scrub-shrub wetland and open water habitats. The WOC consists of 1.5 miles of trails, including interpretive handicapped accessible boardwalk trails, three observation blinds for viewing wildlife, an informational kiosk, a large parking area, a visitor contact station, and all-season restrooms.

A Includes annual maintenance, utilities, contracts, and other similar salaries.

- The Helen C. Fenske Visitor Center was opened in 2009 and is housed in a century-old farmhouse located on Pleasant Plains Road. The facility provides visitor services and contains exhibits, meeting space, and offices. The Friends of Great Swamp NWR offer public programs and have their nature gift
  - shop, library, and Discovery Den in the Visitor Center. The Visitor Center has an adjacent pavilion that is used for outdoor educational programs, a 0.5 mile loop trail, children's nature trail, outdoor restrooms, and ample parking.
- Five Impoundment Areas are located within the management area of the refuge. Each impoundment includes water control structures.
- An overlook observation area located along Pleasant Plains Road, which includes two fixed viewing scopes, a kiosk, benches, and parking for about 10 cars.



USFWS

- Four major parking lots.
- 8.5 miles of primitive, blazed foot trails within the Wilderness Area. An information kiosk is located at each Wilderness Area trailhead.
- Numerous interpretive, informational, directional, and administrative signs.
- Maintenance storage facilities house equipment and tools. Maintenance storage facilities include the pole barn, shop, oil shed, and Cement Plant.
- 11 houses, five of which are occupied by staff. Three are scheduled for demolition.
- Three bridges, located at Middle Brook, Great Brook, and Amil Gates.
- Gravel and paved *roads*, including 2.3 miles of Pleasant Plains Road. 1.3 miles consists of gravel and 1.0 mile is paved.
- Additional Structures: the Bluebird lot (formerly referred to as Q99) includes an outdoor restroom. A
  kiosk, benches and parking for about 20 cars are planned for the future.

### 3.3.4 Step-Down Plans, Findings of Appropriateness, and Compatibility Determinations

### Step Down Plans

As previously discussed in chapter 1, there are more than 25 step-down management plans that are generally required on refuges. Please refer to section 1.7 for a summary on the requirements for step-down plans, a list of plans that are complete and up-to-date, and a list of plans required upon completion of this CCP.

# Findings of Appropriateness and Compatibility Determinations

The *Policy on the Appropriateness of Refuge Uses* (603 FW 1) provides a national framework for determining appropriate refuge uses to prevent or eliminate those that should not occur in the Refuge System (USFWS 2006b). It describes the initial decision process the refuge manager follows when first considering whether to allow a proposed use on a refuge. *Policy on Compatibility* (603 FW 2) complements the *Policy on Appropriateness of Refuge Uses* (603 FW 1). If a refuge manager finds a use appropriate, the use is further evaluated through a CD. The policy provides guidelines for determining the compatibility of uses and procedures for documentation and periodic review of existing uses (USFWS 2000d). Chapter 1 describes parameters used in making Compatibility Determinations and Findings of Appropriateness.

The list below outlines the current CDs and uses that have been approved for the refuge. The list includes original, updated and new determinations completed and reviewed as part of the CCP process. The detailed findings are included in appendix B of this report.

### Compatibility Determinations:

- Wildlife Observation, Photography, Environmental Education, and Interpretation
- Public Hunting
- Alternative Forms of Transportation to Access Refuge Lands
- Leashed Dog Walking During Daylight Hours on Pleasant Plains Road
- Research
- Commercial Filming, Motion Picture Production, and Advertisements
- Police and Fire Training
- Maintenance of National Weather Service Automatic Rain Gauge
- World Series of Birding
- Maintenance of Utility Rights of Way

### 3.3.5 Partnerships

### NJDEP Division of Fish and Wildlife

The NJDFW works closely with Great Swamp NWR by assisting in the management of its hunting program and by providing assistance and direction in the management of sensitive wildlife species through ENSP, which has assisted the refuge in management of its endangered species, such as the bog turtle and Indiana bat. The NJWAP, which sets direction for the protection of wildlife within New Jersey, has been utilized by Great Swamp NWR as a planning tool to assist in the prioritization of species for management. ENSP has also assisted with onsite species surveys and inventories of the refuge, including the 2009 Bioblitz.

### The Great Swamp Watershed Association

The GSWA was established in 1981 by a small group of concerned citizens. GSWA conducts water quality monitoring on streams within the watershed, promotes intelligent land use, provides environmental education, and protects habitat and open space (GSWA 2009).

### Ten Towns Committee

The Ten Towns Committee was established in 1995 through an *Intermunicipal Agreement* among the ten GSW townships in Morris and Somerset Counties to manage and improve local water quality (Ten Towns Committee 2012). The Ten Towns Committee also established a macroinvertebrate water quality monitoring program in 2000, which was to be conducted on an annual basis. Since 1998, GSWA, in conjunction with the Ten Towns Committee, had been monitoring the water quality and quantity of the five main streams in the GSW. The Ten Towns Committee was dissolved on June 30, 2010 as many of the organization's initial policy goals had been completed and are still in place.

For more information on the GSWA and Ten towns Committee, see Watershed Advocacy and Protection in section 3.1.4 of this chapter.

# Friends of Great Swamp NWR

Friends of Great Swamp NWR is an independent, non-profit organization that was established in 1999 by local citizens in partnership with the FWS. The *Friends* mission is to promote stewardship of the natural resources of the refuge; inspire appreciation of nature through education and outreach; and engage in partnership activities that support and enhance Great Swamp NWR and the Refuge System. The *Friends* program has provided important input on issues related to refuge public use and management during the course of the CCP. Additional information on the *Friends* program is included in section 3.4.6 below.

# Somerset County Environmental Center

The Somerset County Environmental Center is located within Lord Sterling Park in Basking Ridge. The park is comprised of 425 acres of the western portion of the GSW Basin and adjacent to Great Swamp NWR. The park provides access from its environmental center to wetland, open water, forest and meadow habitats. The Environmental Center offers a variety of exhibits and educational programming, including a traveling program. The center also offers canoeing and kayaking through portions of the park's open waters (Somerset County Park Commission 2011).

# Morris County Park Commission Great Swamp Outdoor Education Center

The Morris County Outdoor Education Center is located along the eastern side of Great Swamp NWR in Chatham Township. The park offers a variety of recreational and educational opportunities for visitors. Facilities include an exhibit based visitor center, including wildlife observation along a boardwalk system, guided hikes, public education, teacher certification, and scout programs (Morris County Park Commission 2011).

### The Raptor Trust

The Raptor Trust is a highly respected and nationally-recognized wild bird rehabilitation center located within the southwestern portion of Great Swamp NWR on White Bridge Road. The Raptor Trust includes a hospital with state-of-the-art medical facilities, adequate housing for hundreds birds, and an education building. The Raptor Trust provides the public with access to view many rehabilitated birds, and offers a variety of raptor-subject programs to the public, schools and scouts (Raptor Trust 2006).

#### The National Park Service

Morristown National Historical Park is comprised of four geographically separate units located north of Great Swamp NWR. The historical park is associated with the 1777 and 1779 to 1780 winter encampments of the Continental Army and General George Washington's headquarters in Morristown. The park contains 27 miles of hiking trails that wind through mature forests. The park offers curriculum-based programs for 4th and 5th grades on the significance of the parks resources and region during the American Revolution (National Park Service 2011).

# **New Jersey Audubon Society**

The New Jersey Audubon Society was founded in 1897 and is one of the oldest independent Audubon societies. The New Jersey Audubon Society is a privately supported, not-for-profit, statewide membership organization unaffiliated with the National Audubon Society. The New Jersey Audubon Society promotes



USFWS

the conservation of natural lands and protects New Jersey's wildlife and endangered species. The New Jersey Audubon Society manages natural lands within the State, including the 276 acre Scherman-Hoffman Wildlife Sanctuary, which is located approximately 2.5 miles northwest of Great Swamp NWR in Bernardsville, New Jersey (New Jersey Audubon Society 2011).

### Ducks Unlimited, Inc.

Ducks Unlimited conserves, restores, and manages wetlands and associated habitats for North America's waterfowl. The New Jersey Chapter includes more than 5,700 members. Chapters work through partnerships with individuals, landowners, agencies, scientific communities and others to accomplish its conservation work (Ducks Unlimited Inc. 2011).

### The Trust for Public Land

The Trust for Public Land is a national nonprofit organization that conserves land for use as parks, gardens, historic sites, rural lands, and other natural places. The trust acquires properties to improve natural areas and quality of life for inner cities. The trust helps to plan solutions, raise funds and complete conservation transactions. Within New Jersey, the Trust has protected nearly 25,000 acres and helped to pass several million dollars in new State spending on conservation. Local Trust lands include the McVickers Brook Preserve in Mendham Borough, which connects into the Patriots Path, and Morristown National Historical Park (Trust for Public Land 2011).

# The Land Conservancy of New Jersey

The Land Conservancy of New Jersey is an important organization in State land preservation .The Conservancy has preserved over 17,000 acres and assisted in securing over \$206 million in county, State, and Federal grants for their land conservation projects. Land preserved near the refuge includes the 26-acre Passaic River County Park Addition in Long Hill Township, 35-acre Great Swamp NWR Addition in

Long Hill Township, and the 10-acre Loantaka Brook Greenway in Chatham Township (Land Conservancy of New Jersey 2011).

# 3.4.6 Volunteer Program

In Fiscal Year (FY) 2012, volunteers contributed 13,809 hours to Great Swamp NWR (see table 3-14 below). Volunteers assist with biological projects; maintain of refuge facilities and trails; develop and conduct environmental education programs; assist with special events; create educational exhibits; and staff exhibits during on- and off-site special events. Volunteer orientations are held biannually and a recognition dinner is held annually.

# Friends of Great Swamp NWR

The *Friends* provide major coordination of the volunteer program at Great Swamp NWR. The *Friends* currently have a group of volunteers who conduct environmental education and interpretation activities on the refuge. Since the fall of 2008, approximately 5,200 students in Kindergarten through Grade 12 have attended these programs. During bird migration season each year, the *Friends* spend over 500 hours greeting visitors at the Wildlife Observation Center.

Friends of Great Swamp NWR are involved in the following:

### Visitor Services

The *Friends* greet visitors and provide general refuge information at the Helen C. Fenske Visitor Center and Wildlife Observation Center.

# Work Projects and Refuge Cleanup Activities

The *Friends* assist with maintenance projects, including homestead cleanups and biannual roadside cleanups.

### Education & Outreach

The *Friends* conduct or assist with scheduled school, club, scout, or group tours, answer questions, show video programs, and provide orientation to the refuge.

# Surveys and Refuge-Specific Projects

The *Friends* work closely with refuge staff on an as–needed basis on various biological and management projects. These projects include wildlife and bird surveys and banding, deer hunt assistance, vernal pool and stream bank restoration projects, or invasive species control.

TABLE 3-14: \	TABLE 3-14: VOLUNTEER HOURS BY FRIENDS OF GREAT SWAMP NWR							
Category	FY 2008	FY 2009	FY 2010	FY 2011	FY 2012	FY 2013	FY 2014	
Wildlife and Habitat	4,200	3,557	4,958	4,245	6,279	5,100	5,032	
Refuge Maintenance	500	549	669	498	963	870	789	
Wildlife-Dependent Recreation	3,900	6,025	8,152	6,113	6,010	6,200	5,382	
"Other" Activities	1,000	1,278	1,084			200	480	
TOTAL	9,700	12,051	14,816	11,349	13,809	12,370	11,683	

#### 3.4.7 Outreach

Public outreach is two-way communication between the FWS and the public to establish mutual understanding, promote involvement, and influence attitudes and actions with the goal of improving joint stewardship of our natural resources (USFWS 2001c). Recognition of the refuge, the Refuge System, and the FWS among neighbors, local leaders, conservation organizations, and elected officials are among the refuge's major purposes for public outreach efforts. These efforts generate support for conservation in the region. Forms of outreach include off-site exhibits and displays; news media relations; internet, intranet, and listservers; partnerships; environmental education; memberships in professional and community organizations; and Congressional relations.

Refuge staff often host or participate in local events which facilitates direct communication with the public and raises the visibility of the refuge. Volunteers also frequently represent the refuge at local events. For example, each fall the refuge participates in a cooperative outreach program with the Morris County Park Commission. Various other municipal, county, state and Federal land management agencies also participate in the event, all of which share a common theme or conservation message. The refuge staff or volunteers distribute information about the refuge, children's nature games, and display material. The mission of the Refuge System and the refuge's purpose are conveyed to the public to raise awareness and recognition. This public event is typically attended by about 500 people.

#### 3.4.8 Research

From its inception, environmental and wildlife education have been an integral component of Great Swamp NWR (see chapter 1). Great Swamp NWR and its academic and organizational partners conduct numerous multi-year wildlife inventories for terrestrial vertebrate groups. This section provides a general list of the types of studies conducted on the refuge. Details on specific studies are included in section 3.6.1.

### Wildlife and Plant Inventories

While most species inventories focus on birds, other species groups, including other vertebrate and some invertebrate groups, have been inventoried on the refuge. Various plant and fungal inventories have also been conducted on the refuge. Examples of Great Swamp NWR species inventories include the following:

Fungal inventories

- Herbaceous plant inventories
- Breeding grassland and early successional bird surveys
- Inventories of breeding waterfowl populations
- Marsh bird inventories
- Christmas Bird Counts
- World Series of Birding inventories.
- Frog call surveys
- Bog turtle and wood turtle mark-recapture study
- American kestrel nest box breeding data
- Productivity monitoring of great blue heron rookeries
- Woodcock singing ground surveys (refuge and State run)
- Wood duck box breeding data
- Deer population surveys
- Small mammal trapping surveys
- Moth surveys
- Butterfly surveys
- Stream aguatic invertebrate inventory
- Bioblitz (2009 and 2011) General species diversity inventory)
- Vernal pool surveys
- Mal-formed frog survey

### Threatened and Endangered Species Studies

Studies focusing on specific State or federally listed threatened or endangered species are regularly conducted at Great Swamp NWR. The habitat utilization and demography of Indiana bat, bog turtle, wood turtle, and blue-spotted salamander have all been studied on the refuge. Information from these studies is incorporated into management strategies on the refuge. Specific threatened and endangered species studies include the following:

- Roost selection by reproductively active female Indiana bats
- Roost tree selection by male Indiana bats
- Radio telemetry and habitat use by bog turtles and wood turtles
- Wood turtle artificial nesting mound productivity
- Blue-spotted salamander egg mass counts and breeding pool study

### Other Ecological Studies

Ecological studies on the effect of wildlife populations, such as white-tailed deer on plant communities, have been conducted at the refuge. Data on deer population structure and trends are maintained by the refuge, which assists with future management decisions and techniques. Hydrologic studies, including water quality monitoring studies, have also been conducted at the refuge.

# Plant Communities and Wildlife Habitats

- General plant community evaluation
- Early successional shrub data
- Hedgerow study (avian use)
- Shorebird use of impounded wetlands (part of a larger USFWS Region 5 study)
- Invasive species management data
- Vernal pool studies

### Wildlife Control and Health

- Frog abnormality study
- White-tailed deer harvest data
- White-tailed deer and forest understory health monitoring
- Mute swan control data
- Avian Influenza monitoring

### **Abiotic Conditions**

- Soil surveys
- Pool and stream elevation data
- Water quality studies



USFWS

Please refer to the Great Swamp NWR HMP for a spreadsheet of all major studies that are occurring or have occurred at Great Swamp NWR. Specific details on key studies are further discussed within the text of chapter 4 of this CCP.

# 3.4.9 Special Use Permits, Including Research

Special Use Permits (SUPs) are issued to individuals, organizations, institutions, companies, and agencies that request the use of refuge facilities or resources beyond what is available to the public. Permits may or may not be research or education oriented in nature. SUPs commonly issued at Great Swamp NWR include access in restricted areas, entrance after hours, collection or sampling of resources for research or monitoring, and special events or other activities. SUPs are needed to engage in the following activities on a national wildlife refuge (USFWS 2011a):

- Agriculture, such as haying, grazing, crop planting, logging, beekeeping, and other agricultural activities.
- Commercial Activities, including commercial fishing, trapping, and other activities.
- Research and Monitoring by students, universities, or other non-FWS organizations.

- Commercial Filming, including audio, video, and photographic products with a monetary value.
- Commercial Visitor Services, such as outfitters or guides for hunting, fishing, canoeing, kayaking, and other visitor services.
- Special Events, including guided birding trips, amateur photography workshops, and special events (for example, BioBlitz).
- Other any activity not mentioned above.

For Great Swamp NWR, these activities typically include public access at night or into the Management (restricted) Area for an approved event or project, access for right-of-way maintenance, and police and fire training in government structures

Approved Evaluations of Appropriateness and Compatibility Determinations (see section 3.4.4) are required before SUPs can be issued under current FWS policy. Special conditions and restrictions are identified for each permit awarded to ensure safety, prevent conflicts with other uses, and minimize disturbance to wildlife and habitats. Specified SUP periods typically range from one day to one year, depending on the nature of the request.

More than 130 permits have been issued at Great Swamp NWR since 2001 and the number of SUPs has generally increased each year. Approximately 11 permits were issued in 2006; 23 in 2007; 24 in 2008; 26 in 2009; and 30 in 2010.

# 3.5 Soils, Vegetation, and Habitat Types

### 3.5.1 Soils

Great Swamp NWR lies at the bottom of former glacial Lake Passaic. Terraces of sand and silt were deposited by Great Brook, Loantaka Brook and the Passaic River. The wetland complexes of Great Swamp NWR typically include several feet of peat, alluvial sand and silt, which are underlain by tens to hundreds of feet of accumulated glacial clay and silt. In some places, the clay and silt is underlain by sand and gravel, which was deposited during both the Illinoisan and late Wisconsin glaciations (Stanford 2007). According to the Soil Survey Geographic (SSURGO) Database for Morris County, Great Swamp NWR is comprised of 28 soil units of 16 soil series (refer to table 3-15, Soil Types of Great Swamp NWR and figure 3-3).

	TABLE 3-15: SOIL TYPES OF GREAT SWAMP NWR <sup>1</sup>							
Soil Symbol	Soil Name	Description	Acreage <sup>2</sup>					
AdrAt	Adrian muck (0-3% slopes, frequently flooded)	Nearly level, very poorly drained organic soils underlain by sandy deposits at a depth of 16-50 inches, which has a permanent high water table and is ponded or flooded in winter and spring.	220.79					

	TABLE 3-15: SOIL TYPES OF GREAT SWAMP NWR <sup>1</sup>							
Soil Symbol	Soil Name	Description	Acreage <sup>2</sup>					
BhdAt	Biddeford silt loam (0-2% slopes, frequently flooded)	Nearly level, deep, very poorly drained soils in depressions, along streams, and in old meander scars on the flat, nearly level bottom of the former glacial Lake Passaic basin. Soils formed in stratified, glacial lacustrine deposits and have a thin mantle of silty and mucky sediment washed from surrounding soil. Very frequently ponded, susceptible to flooding, and slow permeability.	998.55					
BohC	Boonton moderately well drained gravelly loam (8-15% slopes)	Gently to strongly sloping, well drained and moderately well drained soils on hills and within the margins of the former glacial Lake Passaic basin. Heavy fine sandy loam and gravelly loam with coarse fragments of stone, cobble and gravel. Soils formed in stony glacial till that overlies fractured basalt or red shale and sandstone bedrock.	6.71					
CarAt	Carlisle muck (0-2% slopes, frequently flooded)	Deep, nearly level, very poorly drained organic soils in depressions that were formerly or are now partly occupied by lakes or ponds. Upper 18 inches contains black, highly decomposed muck underlain by about 60 inches of very dark grayish-brown, decomposed muck that contains many fibers and pieces of wood.	2,071.82					
EkhhB	Ellington loamy substratum variant fine sandy loam (3-8% slopes)	Gently sloping to steep, moderately well drained and somewhat poorly drained soils formed in somewhat gravelly material that was derived from shale,	125.43					
EkhhC	Ellington loamy substratum variant fine sandy loam (8-15% slopes)	siltstone, and sandstone, and smaller amount of other material such as granitic gneiss. Fine sandy loam soils underlain by finer textured residual	61.44					
EkhhD	Ellington loamy substratum variant fine sandy loam (15-25% slopes)	material weathered from trap and or shale bedrock. Soils on sides of Watchung ridges within basins formerly occupied by glacial Lake Passaic.	12.01					
MknA	Minoa silt loam (0-3% slopes)	Deep, nearly level to gently sloping, somewhat poorly drained silt and fine sandy soils on slightly elevated areas within and at the margins of former	24.19					
MknB	Minoa silt loam (3-8% slopes)	glacial Lake Passaic. Areas are recessional beaches or terraces formed by wave action or currents working on older lake sediment, formed in lacustrine sediment.	108.27					
NekB	Neshaminy gravelly silt loam (3-8% slopes)	Deep, gently sloping to steep, well-drained gravelly and stony soils on hills south of the terminal moraine of the Wisconsin glaciation. Soils formed in material	68.14					
NekC	Neshaminy gravelly silt loam (8-15% slopes)	of the Wisconsin glaciation. Soils formed in material weathered from the underlying basalt bedrock.	12.66					

	TABLE 3-15: SOIL TYPES OF GREAT SWAMP NWR <sup>1</sup>						
Soil Symbol	Soil Name	Description	Acreage <sup>2</sup>				
		Coarse fragments generally increase with depth, and in places, generally contain few cobbles, stones and boulders.					
PHG	Pits, sand and gravel	Open excavations and adjoining areas of fill material removed during mining of sand, gravel, and burrow material, generally 6-20 feet deep with steep to vertical sides. Common in glacial outwash and glacial till areas.	5.08				
PafAt	Palms muck (0-2% slopes, frequently flooded)	Very deep, very poorly drained soils formed in herbaceous organic material underlain by loamy deposits on closed depressions on moraines, lake plains, till plains, outwash plains and hillside seep areas, and on backswamps of flood plains.	207.29				
PbpAt	Parsippany silt loam (0-3% slopes, frequently flooded)	Deep, nearly level, poorly drained soils that have a moderately fine textured subsoil. The water table is at or near the surface during much of winter, early in spring and after heavy rains. These soils typically occur on the nearly level bottom of the formerly glacial	707.59				
PbphAt	Parsippany silt loam, sandy loam substratum (0-3% slopes, frequently flooded)	Lake Passaic basin and formed in stratified sediment of lacustrine origin, derived mostly from red and brown shale, basalt, and granitic rock. Coarse fragments are very rare or absent. In PbphAt, a thin substratum of fine sandy loam is present within 40 inches of the surface and is dominantly fine sandy loam or silt loam below a depth of 40 inches.	2,283.94				
PbtAt*	Parsippany very poorly drained variant silt loam (0- 2% slopes, frequently flooded)	Deep, very poorly drained silt loam and silty clay loam soils on low-lying flats and in depressions in the former glacial Lake Passaic that formed in glacial lake sediment derived mainly from red shale, granite gneiss, and basalt. These areas are subject to frequent flooding and often contain scattered areas of black organic matter on the surface and small areas where water is ponded most of the year.	1.54				
PeoB	Penn channery silt loam (3-8% slopes)	Moderately deep, gently sloping to steep, well-drained shaly silt loam soils on hillsides within the Passaic	35.02				
PeoC	Penn channery silt loam (8-15% slopes)	basin. Soils are subject to erosion and have poor stability and compaction characteristics due to high content of silt.	21.89				
PohB	Pompton sandy loam (3-8% slopes)	Deep, nearly level to gently sloping, somewhat poorly drained sandy loam soils in wide, nearly level swales on terraces and on broad, low outwash plains that formed in sandy and gravelly glacial outwash derived mainly from granitic material and in places from red	636.55				

TABLE 3-15: SOIL TYPES OF GREAT SWAMP NWR <sup>1</sup>				
Soil Symbol	Soil Name	Description	Acreage <sup>2</sup>	
		and brown shale and traprock, and a small amount of other kinds of material, such as quartzite, sandstone, and conglomerate. These soils are underlain by stratified, water-sorted sand and gravel.		
PrkAt	Preakness sandy loam (0-3% slopes, frequently flooded)	Deep, nearly level, poorly drained sandy loam soils on broad outwash plains in the former glacial Lake Passaic basin, subject to annual floods in spring and low-frequency floods in summer. Soils are generally granitic material, with smaller amounts of quartzite, sandstone and shale. The water table is at or near the surface late fall, winter and spring, with many ponded areas in winter.	457.44	
PrsdAt	Preakness dark surface variant sandy loam (0-3% slopes, frequently flooded)	Deep, nearly level, very poorly drained, moderately coarse textured soils generally located in small isolated kettles or other undrained depressions on terraces and pitted outwash plains. They occur in sandy and swampy areas in the Great Swamp region, with the water table at or near the surface most of the year, and are formed in stratified and sorted glacial outwash. These soils are underlain by stratified sandy and gravelly material.	158.66	
RerB	Reaville deep variant channery silt loam (0-6% slopes)	Deep, nearly level to gently sloping, moderately well drained and somewhat poorly drained shaly soils in waterways, on gently sloping hillsides, and in seep spots at the base of steeper slopes. These soils formed in material weathered from the underlying shale bedrock or in local alluvium of similar material that washed from the surrounding slopes. Shale fragments occur throughout the profile and increase in size and number with increasing depth.	118.75	
RksB	Riverhead gravelly sandy loam (3-8% slopes)	Well drained, nearly level to strongly sloping gravelly sandy loam soils on undulating outwash terraces and plains, as well as small isolated moraines. These soils	106.50	
RksC	Riverhead gravelly sandy loam (8-15% slopes)	formed in sandy and gravelly outwash derived mainly from granitic material that contains small amount of shale, sandstone, quartzite, and conglomerate.	35.68	
UdrB	Udorthents, refuse substratum (0-8% slopes)	Deep, somewhat poorly drained, moderately well drained, and well drained loamy soils on flood plains that formed in sediment derived mainly from glacial till, granite gneiss, and limestone, which washed from nearby uplands.	2.19	
UR	Urban land	This unit is characterized by areas that have been cut or filled as a result of development and covered	4.92	

TABLE 3-15: SOIL TYPES OF GREAT SWAMP NWR <sup>1</sup>				
Soil Symbol	Soil Name	Description	Acreage <sup>2</sup>	
		with an impervious surface, such as buildings or pavement. The original soil profile is not distinguishable.		
USRHVB	Urban land-Riverhead complex (3-8% slopes)	This complex consists of well-drained, nearly level to strongly sloping sandy and gravelly soils on undulating outwash terraces and plains in valleys that are underlain by loose, unweathered, stratified and sorted sand and gravel outwash, mostly of granitic material that contains some shale, sandstone, quartzite, and conglomerate. Approximately 55 percent of this complex has been disturbed by man to the extent that the original profiles no longer remains and 35 percent Riverhead soils.	188.25	
WATER	Water	Areas mapped as water.	23.27	
WhpA	Whippany silt loam (0-3% slopes)	Deep, nearly level to gently sloping, somewhat poorly	156.00	
WhpB	Whippany silt loam (3-8% slopes)	drained silt loam soils on broad flats and slight rises in former glacial Lake Passaic that formed in glacial lake sediment derived mainly from red shale, granitic gneiss, and basalt. In WhphA and WhphB, a thin stratum of sandy loam is present within 40 inches of the surface and is dominantly sandy loam or silt loam Below a depth of 40 inches.	69.05	
WhphA	Whippany silt loam, sandy loam substratum (0-3% slopes)		221.56	
WhphB	Whippany silt loam, sandy loam substratum (3-8% slopes)		144.78	
WkkAt	Willette muck (0-2% slopes, frequently flooded)	Nearly level to gently sloping, very deep, very poorly drained soils organic soils formed in organic material 16 to 51 inches deep overlying clayey deposits on lake plains, ground moraines, and end moraines.	133.22	
		TOTAL	9,429.18	

#### Notes:

### 3.5.2 Vegetation and Habitat Types

The Refuge System adopted the National Vegetation Classification System (NVCS) developed by The Nature Conservancy and the Natural Heritage Network as its standard system for classifying vegetation communities.

In September of 2008, NatureServ produced the *Vegetation Classification and Mapping of Great Swamp National Wildlife Refuge.* Vegetation mapping of the refuge was undertaken in conjunction with a vegetation mapping project at the Morristown National Historical Park. NatureServ utilized vegetation mapping protocols and standards originally established by the USGS – National Park Service Vegetation

<sup>&</sup>lt;sup>1</sup> –SSURGO Database for Morris County, USDA, Natural Resource Conservation Service, Fort Worth, Texas, December 2004.

<sup>&</sup>lt;sup>2</sup> - Acreages include all lands within the approved acquisition refuge boundary.

Mapping Program. NatureServ worked with refuge staff to develop an initial vegetation classification for the refuge based on the NVCS and the New Jersey Natural Heritage Program's state types (Breden 1989). In the summers of 2002 and 2003, 55 vegetation plots were sampled to cover the observed range of variation in the vegetation (Sneddon 2008). Based on the 2008 study, 25 Associations were identified at Great Swamp NWR; these Associations are listed along with key species in table 3-16. These combined habitat types are used in the development of habitat goals, objectives and strategies in chapter 4.

To facilitate management strategies developed under the CCP, the diverse vegetation categories developed in the 2008 study were incorporated into the 11 broader habitat management/land use-land cover categories listed below. These categories take into account both vegetation types and land use management practices, and were used to develop the habitat mapping. Table 3-16 represents a crosswalk illustrating how the vegetation types were grouped for the purpose of developing the CCP. In some cases, vegetation communities may fall under more than one of the management category. For example, areas defined as "cattail marsh" fall under the categories "non-forested wetland" and "impoundments" in the CCP mapping.

The General land cover types at Great Swamp NWR include the following types.

### **Habitat Types**

#### **Bottomland Forest**

Great Swamp NWR contains approximately 5,028 acres of forested bottomlands that includes floodplains and riparian habitats, including approximately 35 acres of woodland vernal pool habitat (see table 3-16 below). This vegetation cover type is the most dominant on the refuge. Dominant tree types of most of these forests include green ash, red maple, pin oak, and some swamp white oak. This forest type also contains inclusions of mesic forest dominated by white oak, red oak and American beech.

These habitats contain a variety of high priority bird species in BCR 28 and 29, presence of federally listed species (i.e., Indiana bat), and several State-listed species (i.e., barred owl, blue-spotted salamander, and red-shouldered hawk). Bottomland forests are of particular importance to fall migrating songbirds and raptors. Impacts include invasive species, especially Japanese stiltgrass (*Microstegium vimineum*); increased flow and sedimentation from upstream development; altered hydrology due to historic trenching, ditching, and channelization; impaired water quality (i.e., non-point pollution); forest succession and browsing pressure or overgrazing by white-tailed deer (impediment to regeneration); and parasites, disease, and infestation (i.e., gypsy moth, chestnut blight, Dutch elm disease).

### **Upland Forest**

Great Swamp NWR contains approximately 288 acres of upland forest (see table 3-16 below). Upland forest areas are primarily mapped as small inclusions within the bottomland forests of the Wilderness Area in the easternmost portion of the refuge. The NaturServ study primarily identifies these forests as Coastal Plain beech-chestnut oak forest. A number of high priority bird species in BCR 28 and 29, such as wood thrush, several migrating wood warbler species and various neotropical migrants utilize the refuge's upland forests. Refuge upland forests are important for fall migrating raptors, as well as the barred owl. The refuge upland forests require less management and/or limited management capability due to legal constraints within the Wilderness Area. Invasive species are among the greatest threat; particularly

Japanese barberry (*Berberis thunbergii*), garlic mustard (*Alliaria petiolata*), tree-of-heaven (*Ailanthus altissima*), multiflora rose (*Rosa multiflora*), Russian olive, Japanese wisteria, and Japanese honeysuckle (*Lonicera japonica*). These species thrive along forest edges and are spread from surrounding residential encroachment. Forest succession and browsing pressure or overgrazing by white-tailed deer (impediment to regeneration) are also threats to this habitat type. Other threats include parasites, disease, and infestations (i.e., gypsy moth, chestnut blight, Dutch elm disease).

### Non-Forested Wetlands

Great Swamp NWR contains approximately 692 acres of non-forested emergent wetland habitat (see table 3-16 below). Much of this habitat is identified under the NVCS classification as eastern cattail marsh. Other marsh areas are dominated by forbs, such as pickerelweed and broadleaf arrowhead, while other areas are dominated by tussock sedge and other *Carex* sedges. Portions of the communities within this general habitat type contain federally listed species (i.e., bog turtle) and support several State-listed species (i.e., wood turtle, American bittern, and Northern harrier). Some of these habits are managed or planned to be managed as habitat restoration for bog turtle. Open marshes and adjacent waters are of high importance to fall migrating waterfowl (average peak fall population = 10,000 waterfowl individuals), including highest priority species in BCR 28 and 29. Threats to these communities include invasive species, particularly purple loosestrife and common reed; increased flow and sedimentation from upstream development; impaired water quality (i.e., non-point pollution); altered hydrology due to historic ditching and channeling; and forest succession. This category contains Floodplain Pool (see table 3-16), identified by NatureServ as a Globally Rare (G2) community (Sneddon 2008). The CCP mapping identifies approximately 0.17 acres of *open water* within a non-forested wetland of the wilderness area (see map 4-1 in chapter 4).

### **Impoundments**

Great Swamp NWR contains five artificial impoundments that comprise approximately 479 acres of open water, emergent forb and cattail marsh, and scrub-shrub wetland components (see table 3-16 below). Through the mid-1900s, the hydrology of Great Swamp NWR was historically disturbed by repeated attempts of draining and ditching for farming activities and stream alterations for flood and mosquito control purposes. In the 1960s, refuge staff began plugging the previously constructed drainage ditches and creating short dikes with small water control structures in attempt to restore more than 1,000 acres of previously drained wetlands. Five major impoundments were constructed in the 1970s and early 1980s in order to provide wildlife habitat and influence plant composition and abundance. This resulted in an increase in use by many wetland-dependent wildlife species (USFWS 1987a).

Pool 1 consists of approximately 116 acres and receives water from Great Brook, Middle Brook, and direct precipitation. This pool contains primarily herbaceous species with some open water and buttonbush stands. The dominant vegetation in Pool 1 is cattail (*Typha* spp.), burreed (*Sparganium* spp.), mild water pepper (*Polygonum hydropiperoides*), wool grass (*Scirpus cyperinus*), buttonbush (*Cephalanthus occidentalis*), bulrush (*Scirpus* spp.), and willow (*Salix* spp.). The purpose of Pool 1 is to provide waterfowl roosting, brooding, feeding, resting, and loafing habitat during migration (USFWS 1987; USFWS 2003b).

Pool 2 consists of approximately 295 acres and receives water from Primrose Brook, Great Brook, and precipitation (USFWS 2003b). This pool contains persistent herbaceous vegetation, as well as a high diversity of red maple swamp and flooded timber (USFWS 1987). The dominant plants are cattail, swamp rose mallow (*Hibiscus palustris*), burreed, wool grass, smartweeds (*Polygonum* spp.), pickerelweed, common reed grass, willows, and some live and standing dead timber in the northwest section of the

impoundment (USFWS 2003b). The purpose of Pool 2 is to provide habitat for wildlife, particularly passerines and waterbirds, as well as roosting and feeding habitat for waterfowl during migration (USFWS 1987; USFWS 2003b).

Pools 3A and 3B encompasses approximately 55 and 88 acres, respectively, and are naturally occurring marshes with a mixture of herbaceous vegetation. Pool 3A is dominated by burreed, cattail, wool grass, buttonbush, and various other shrubs. Pool 3A receives water from Pool 2 via a feeder ditch Water Control Structure (WCS) #23, Pool 3B via WCS #34, and precipitation (USFWS 2003b). The pool was managed as a green timber impoundment favoring mast production of oaks (USFWS 1987). Pool 3B receives water from Pool 3A through WCS #34, Middle Brook via WCS #35, and precipitation. The pool is characterized by stands of cattail, buttonbush, and various other shrubs, ash, willow, red maple, pin oak (*Quercus palustris*), bulrush, swamp rose mallow, burreed, tussock sedge (*Carex* spp.), arrow arum, purple loosestrife, and common reed grass. The purpose of Pools 3A and 3B is to provide feeding and roosting habitat for waterfowl during migration (USFWS 2003b). The pools are frequently used by migratory waterfowl, herons, bitterns, rails and marsh wrens (USFWS 1987).



**USFWS** 

Middle Brook Pool is approximately 17 acres in size and receives water from Pool 1 through WCS #5, and a 100-foot emergency spillway between Pool 1 and Middle Brook, and some small ponds, during times of flooding (USFWS 2003b). The upper reaches of the pool are dominated by tussock sedge. During a draw down, the lower portions of the pool are dominated by smartweeds, millets, sedges, burreed, wool grass, cattail, and swamp rose mallow (USFWS 2003b). Middle Brook Pool is used by nesting waterfowl and as a loafing area for Canada geese (USFWS 1987). The purpose of this pool is to provide feeding and roosting habitat for migratory waterfowl (USFWS 2003b).

In addition to the five major impoundments, a small 4-acre impoundment was constructed near the refuge headquarters to serve as an observation pond for visitors. This pond is particularly popular with visitors in the season following a mechanical set back of plant succession and is often considered a "must stop" for birders (Byland 2001). Early in the season the water is held at a depth of 4 to 6 inches to attract early waterfowl migrants. Every few years, the impoundment is drawn down completely after the shorebirds have left and the soils are disked to set back perennial plants. Water is pumped back into the impoundment a few weeks later to create a moist soil condition. The most common plants observed in the impoundment include sedges, pondweeds (*Potamogeton* spp.), blunt spikerush (*Eleocharis obtusa*), common water plantain (*Altisma plantago-aquatica*), and seedbox (*Ludwigia alternifolia*) (USFWS 2003b). Although much smaller than the impoundments, this pool attracts a variety of shorebirds in numbers that compare to or occasionally exceed the larger impoundments (Byland 2001).

# Grassland/Grassland Management

Great Swamp NWR contains approximately 793 acres of maintained open habitats dominated by herbaceous species (see table 3-16 below). Most of these grassland habitats are identified as "successional wet meadow" in the 2008 NaturServ Report. These areas are periodically mowed to suppress woody vegetation growth. Some of the grassland areas are fragmented by narrow hedgerows of trees and woody vegetation. Larger patches of grasslands are utilized by low densities of regionally prioritized bird species, such as bobolink, Northern harrier, and Eastern meadowlark. Larger grassland habitats are also used for interpretive programs, including bluebird box programs run by the Friends of Great Swamp.

In addition, approximately 20 acres of grasslands are designated as administrative grassland have management constraints due to the presence of historic landfills or dump sites and must be maintained as open fields. All of these historic landfills or dump sites have been remediated, are considered "stable" due to depth of contamination, or are in some stage of remedial action or investigation. These sites will continue to be maintained and monitored in the future in accordance with O&M Plans.

### **Brushland Management**

Great Swamp NWR contains approximately 314.5 acres of successional field habitat containing a mix of woody and herbaceous species (see table 3-16 below). The 2008 NaturServ study identified these areas primarily as "Successional Wet Meadow" (see table 3-16). These brushland management areas may contain nesting woodcock, State-listed species such as wood turtle, and support regionally prioritized shrub –nesting species such as blue-winged warbler. Threats to the refuge's successional habitats include invasive species, particularly multiflora rose (*Rosa multiflora*); forest succession; altered hydrology due to historic trenching, ditching and channelization.

### Scrub-Shrub Wetlands

These areas include 58.0 acres of naturally occurring shrub swamps dominated by species such as buttonbush, shadbush, swamp rose and dogwoods (see table 3-16). These habitats are scattered throughout the Wilderness Area and to a lesser extent, portions of the Management Area east of Pleasant Plains Road. These habitats may contain standing water. These habitats support priority bird species in BCR 28 and 29, such as American woodcock, blue-winged warbler and willow flycatcher.

### Other Land cover types

### Administrative

This land cover type includes the two primary administrative facilities comprising approximately 7.8 acres at the refuge: the Headquarters Building and the Visitor Center. The mapping cover includes the buildings, associated lots and surrounding manicured areas that may include components of cool season grasses, hedgerows and shrubs.

### Transportation/Utilities

This land cover designation refers to approximately 73 acres of management roads which are currently restricted from public access and utility rights-of-way for power and gas lines. Utility rights of way are

generally kept open for maintenance purposes but may contain a variety of sensitive habitats including scrub-shrub and non-forested wetland habitats that support regionally prioritized or threatened and endangered species.

#### Residences

There are multiple residences on the refuge that are utilized by single families and refuge staff. These areas comprise approximately 27.5 acres of land cover on the refuge. This land cover type includes the structure itself and associated lawns and manicured areas.

Refuge management is most often focused on restoring, managing, or maintaining habitats or certain habitat conditions to benefit a suite of focal species or a suite of plants and animals associated with a particular habitat. The high and moderate priority habitats of Great Swamp NWR were identified based on information compiled (e.g., site capability, historic condition, current vegetation, conservation needs of wildlife associates). As part of this process, any limiting factors that affect the refuge's ability to maintain these habitats were also identified. Since all management activities cannot feasibly be undertaken at the same time, habitats were prioritized based on the following ranking factors:

- Where management actions would provide the greatest conservation benefit to identified priority species;
- Current habitat conditions and the urgency of needs for active management, and
- Landscape level rankings for particular habitats.

Although a habitat may be ranked as a "moderate" priority, this should not be interpreted as meaning that the habitat type does not provide valuable habitat to a variety of species or contribute to the overall biological diversity, integrity, and environmental health of the refuge. In some cases, habitats may not require active management by the refuge, or may represent an area where little management capability is available.

TABLE 3-16: CCP HABITAT TYPES AND NVCS VEGETATION COMMUNITIES					
Habitat	NVCS Community identified in NaturServ Report (Sneddon 2008)	Dominant Vegetation			
	Floodplain Pool	Peltandra virginica, Dulichium arundinaceum, and Polygonum spp.			
	River Bulrush Marsh*	Schoenoplectus fluviatilis, Peltandra virginica, Hibiscus spp.			
	Eastern Cattail Marsh	Typha angustifolia, Typha latifolia, Boehmeria cylindrica, Mikania scandens, Peltandra virginica			
Non-Forested Wetlands	Leafy Forb Marsh	Pontederia cordata, Sagittaria latifolia, Peltandra virginica, Polygonum robustius			
	Eastern Reed Canary Marsh	Phalaris arundinacea			
	Eastern Tussock Sedge Meadow	Carex stricta, Boehmeria cylindrica			
	Waterlily Aquatic Wetland	Nuphar lutea			
Grassland, Grassland Management, Administrative Grasslands	Successional Wet Meadow	Carex stricta, Euthamia graminifolia, Phalaris arundinacea, Rubus allegheniensis, Spiraea tomentosa, Vernonia noveboracensis			
Brushland Management	Successional Wet Meadow	Carex stricta, Euthamia graminifolia, Phalaris arundinacea, Rubus allegheniensis, Spiraea tomentosa, Vernonia noveboracensis			
	Buttonbush Shrub Swamp	Cephalanthus occidentalis, Bidens discoidea, Carex comosa, Carex stricta,			
Scrub-Shrub Wetlands	Blueberry Wetland Thicket*	Vaccinium corymbosum Clethra alnifolia, Rhododendron viscosum, Carex stricta, Impatiens capensis, Osmunda cinnamomea			
	Successional Shrub Swamp	Rosa palustris, Cornus amomum, Carex stricta, Typha latifolia, Cornus sericea			

TABLE 3-16: CCP HABITAT TYPES AND NVCS VEGETATION COMMUNITIES					
Habitat	NVCS Community identified in NaturServ Report (Sneddon 2008)	Dominant Vegetation			
Upland Forest	Coastal Plain Beech–Chestnut Oak Forest	Prunus serotina, Liriodendron tulipifera, Acer rubrum, Fraxinus americana, Fagus grandifolia, Kalmia latifolia, Quercus prinus			
Impoundments	Isolated Basins NVCS Components of Non-Forested Wetlands and Scrub-Shrub Wetlands	Spiraea tomentosa, Vaccinium corymbosum, Carex stricta, Phalaris arundinacea, Nuphar lutea ssp., Spiraea tomentosa, Vaccinium corymbosum, Carex stricta, Phalaris arundinacea, Nuphar lutea ssp. Advena Spiraea tomentosa, Vaccinium corymbosum, Carex stricta, Phalaris arundinacea, Nuphar lutea ssp.			
	Beech-Red Maple Subhydric Forest	Acer rubrum, Fagus grandifolia, Liquidambar styraciflua, Vaccinium corymbosum			
	Red maple –Lizard's Tail Forest	Acer rubrum, Fraxinus pennsylvanica, Saururus cernuus			
	Red Maple-Black Gum Swamp	Acer rubrum, Clethra alnifolia, Nyssa sylvatica, Viburnum dentatum			
Bottomland Forest	Beech-Red Maple Subhydric Forest	Acer rubrum, Fagus grandifolia, Liquidambar styraciflua, Vaccinium corymbosum			
	Northeastern Modified Successional Forest	Prunus serotina, Liriodendron tulipifera, Acer rubrum, Fraxinus americana			
	Pin Oak-Swamp White Oak Forest	Quercus palustris, Quercus bicolor, Liquidambar styraciflua, Viburnum dentatum			
	Pin Oak Small River Floodplain	Fraxinus pennsylvanica, Quercus palustris, Polygonum virginianum, Lindera benzoin			

TABLE 3-16: CCP HABITAT TYPES AND NVCS VEGETATION COMMUNITIES						
Habitat	NVCS Community identified in NaturServ Report (Sneddon 2008)	Dominant Vegetation				
	Red Maple Swamp Wooded Marsh, Red Maple Tussock Sedge Wooded Marsh	Acer rubrum, Carex stricta, Clethra alnifolia, Saururus cernuus, Vaccinium corymbosum Fraxinus pennsylvanica,				
Bottomland Forest	Ash-Red Maple Impoundment	Fraxinus americana, Acer rubrum, Vaccinium corymbosum				
	Woodland Vernal Pool	Acer rubrum, Quercus alba (overhanging),Clethra alnifolia, Vaccinium corymbosum				
	Northeastern Modified Successional Forest	Fagus grandifolia, Betula lenta, Carpinus caroliniana				

### **Altered Habitats**

Prior to FWS ownership and management, the long history of ditching, draining and clearing of the western portion of the refuge has resulted in a variety of altered habitats with plant communities and land formations reflecting past disturbances. Subsequently, the FWS implemented various restoration efforts throughout the refuge, such as plugging ditches and creating approximately 500 acres of impoundments. The linear nature of many vegetation and topographical boundaries in the western portion of the refuge is indicative of historic land manipulation (Sneddon 2008). Aerial photographs of the eastern portion of the refuge (Wilderness Area) show less disturbed vegetation, hydrological and topographic conditions, and the gradients between these habitats and vegetation communities tend to be more subtle and non-linear.

Other altered habitats include areas that are kept in varying stages of vegetation succession by periodic mowing to increase the refuge's overall habitat and wildlife diversity. Fields that were managed for haying when in private ownership are now managed as early-successional wet meadows with shrub cover ranging from 6 to 60 percent, depending on mowing frequency (Sneddon 2008). Areas such as modified successional forest, successional wet meadow and successional shrub swamp are additional altered communities that have historically experienced vegetation clearing.

# 3.5.3 Rare Plants and Exemplary Natural Communities

A review of the NJDEP's Natural Heritage Program (NHP) database did not indicate the presence of any State or globally rare plant communities on the refuge; however, the 2008 NatureServ study revealed the presence of one rare vegetation association, known as Floodplain Pool (Sneddon 2008). The Floodplain Pool Association is described as an herbaceous community that may form a continuous bed along the side of slowly flowing water in larger streams, or be characteristic of smaller channels within the floodplain of the larger streams. This association is identified as globally imperiled. According to the NatureServ report, the rank of the Floodplain Pool also indicates there are likely to be fewer than 20 viable examples globally. The

global rank of this community is still not fully confirmed as additional data is needed to rank the association with greater confidence. Sneddon (2008) identified this habitat in 13 polygons comprising approximately 31 acres on the refuge. The Floodplain Pool Association is mapped along portions of the Passaic River, Black Brook and Great Brook.

Many other refuge associations have not yet been globally ranked due to an overall lack of data on the particular association. Other habitats, including vernal pools and spring fed emergent wetlands, are not known to support rare plants or plant communities at the refuge, but are still important due to their ability to support State or federally listed threatened and endangered wildlife species.

The NHP database revealed three historic records of rare wetland plants on or immediately adjacent to the refuge. These species include the featherfoil (*Hottonia inflate;* G4/S1; recorded 1947 & 2009), water-plantain spearwort (*Ranunculus ambigens;* G4/S2; recorded 1936) and black-girdle woolgrass (*Scirpus atrocinctus;* G5/S1; recorded 1951). No other rare plants were recorded on or adjacent to the refuge in the database.

Two field vegetation surveys were conducted by Bowman's Hill Wildflower Preserve in 2008, which revealed the presence of water horehound (*Lycopus americanus* var. *longii*), a State-ranked imperiled or vulnerable plant (S2/S3). The first survey area was located adjacent to the Great Swamp NWR Visitor's Center on Pleasant Plains Road and situated along the Passaic River. This survey area included riparian woodlands and a vernal pool. Eighty-six plants, 87 percent of which are native to New Jersey, were identified during the survey (Bowman's Hill Wildflower Preserve 2008a). The second survey area was located adjacent to Great Swamp NWR Visitor's Center and situated between Pleasant Plains Road and the Passaic River. This survey area consisted of "damp sedgy field... that has been used for grazing sheep and, more recently horses" (Bowman's Hill Wildflower Preserve 2008b). Collectively, 131 plants, 58 percent of which are native to New Jersey, were identified during the survey (Bowman's Hill Wildflower Preserve 2008b).

### 3.5.4 Invasive Plant Species

Executive Order 13112 (see section 3.1.5, Invasive Species, Pests and Diseases) requires the National Invasive Species Council (Council) to produce a National Invasive Species Management Plan (Plan) every two years. In January 2001, the Council released the first Plan, which serves as a blueprint for all Federal action on invasive species. Collaboration between the Council and the Fulfilling the Promise team, also known as the National Invasive Species Management Strategy Team, furthered the Plan to focus on invasive species control and management efforts in the Refuge System. This National Strategy, developed in 2003, provides precise guidance to regional and field offices, and identifies four primary goals, including 1) increase awareness; 2) reduce impacts to refuge habitats; 3) reduce impacts to neighboring lands; and 4) utilize and develop new integrated pest management approaches (USFWS 2003a). The Plan focuses on those non-native species that cause or may cause significant negative impacts and that do not provide an equivalent benefit to society. A major component of vegetation management within all Great Swamp NWR habitats involves the control of invasive plant species. The plan was updated in 2008, as mandated by Executive Order 13112, to direct Federal efforts to prevent, control and minimize invasive species and their impacts within the five fiscal years (2008 through 2012). The 2008 plan focused upon five strategic goals: Prevention; Early Detection and Rapid Response; Control and Management; Restoration; and Organizational Collaboration (National Invasive Species Council 2008).

TABLE 3-17: COMMON INVASIVE PLANT SPECIES AT GREAT SWAMP NWR AND PAST CONTROL EFFORTS						
Common Name	Scientific Name	Control Efforts By the Refuge				
Autumn Olive	Elaeagnus umbellata	Cut stem application of herbicide application in select areas.				
Russian Olive	Elaeagnus angustifolia	Cut stem application of herbicide application in select areas.				
Japanese Barberry	Berberis thunbergii	Started treating herbicide in 2001, killed more than 70,000 plants.				
Japanese Knotweed	Polygonum cuspidatum	Foliar treatment as well as "snip and drip" application of herbicide				
Garlic Mustard	Alliaria petiolata	Will be receiving biological control from Cornell.				
Multiflora Rose	Rosa multiflora	Cutting and herbicide spot treatment in select areas.				
Common Reedgrass	Phragmites australis	Treatment with herbicide on more than 40 monoculture tracts over three years.				
Purple Loosestrife	Lythrum salicaria	Treatment with herbicide from 1985-1995.  Beginning in 1995, ½-million Galerucella beetles released, resulting in significant reduction in <i>L. salicaria</i> by 2005.				
Reed Canary Grass	Phalaris arundinacea	Herbicide spot treatment in select areas.				
Japanese stiltgrass	Microstegium vimineum	Hand pulling by volunteers and some herbicide treatment in select areas.				
Callery pear	Pyrus calleryana	Removal of 3,000 trees. Deer killed off 50% of the root systems.				
Asiatic Bittersweet	Celastrus orbiculata	Cutting and base application of herbicide in select areas.				
Wineberry	Rubus phoenicolasius	No management to date.				
Tree-of-Heaven	Ailanthus altissima	Basal bark herbicide application.				
Japanese wisteria	Wisteria floribunda	Cut stem				
Chinese Lespedeza	Lespedeza cuneata	All areas found have been treated with herbicide and monitored regularly.				
Long-bristled smartweed	Polygonum caespitosum	No management to date.				
Mile-a-minute vine	Polygonum perfoliatum	Hand-pulling by staff and volunteers and release of weevils for biological control.				
Japanese honeysuckle	Lonicera japonica	Cut stem application of herbicide in select areas.				
Glossy buckthorn	Frangula alnus	Hand-pulling of seedlings and herbicide application.				

The 2008 NatureServ report indicates differences in distribution, abundance and composition of invasive species between the western and eastern portions of the refuge. Pre-refuge land manipulation (i.e., ditching, draining, agriculture, and logging) and some refuge management activities within the western portion of the refuge have resulted in the establishment of several invasive species. The eastern portion of the refuge (Wilderness Area) has undergone less intensive land use manipulations and therefore contains fewer invasive species.

Some invasive species were historically planted as wildlife food plots on the refuge, including multiflora rose, crown vetch, Russian olive, and autumn olive. In addition, birdsfoot trefoil and crown vetch were planted in dikes and fields for soil erosion control and fertility (USFWS 1987).

Within the historically disturbed and successional forested areas, species such as garlic mustard, wineberry, Japanese honeysuckle, multiflora rose, tree-of-heaven, Japanese stiltgrass and long-bristled smartweed may be observed. Certain species, such as reed canary grass, purple loosestrife and common reed, are highly capable of creating monotypic cultures and are most common in heavily manipulated wetland areas and along utility rights-of-way.

The following list briefly describes the common invasive plants of Great Swamp NWR (table 3-17):

**Autumn Olive** (Europe and Asia) - Autumn olive is a dense shrub or small tree found in old fields, roadsides, pastures and open woodlands. The species may shade out native species and is a nitrogen fixer that may alter soil nitrogen cycling and consequently impact natural plant succession (Swearingen et al. 2002).

**Japanese Barberry** (Asia) - This thorny shrub is found in alluvial woods and open forest understory. Barberry can grow densely in the understory, reducing habitat quality for birds and other wildlife and displacing native forest understory species (Swearingen et al., 2002). It may also raise the pH of soils and reduce litter layers in forests (DCNR 2002).

**Japanese Knotweed** (eastern Asia) -This species is a large herbaceous perennial that reaches heights of over 12 feet. It is a highly adaptable species tolerant of extreme conditions, such as high heat or shade (Swearingen et al., 2002). It is found in disturbed areas, roadsides, floodplain forests, and often along streams and other waterbodies. The species forms monoculture stands that impact riparian habitat by reducing plant and wildlife diversity (Swearingen et al., 2002; Snyder and Kaufman 2004). It may also alter water flow along streams and contribute to flooding.

**Garlic Mustard** (Europe) - Garlic mustard occurs in moist woodlands, floodplains, along trails and forest edges. The species reduces native herbaceous diversity and lowers habitat quality. As with many other invasive plants, it can suppress growth of native seedlings through allopathic chemicals (Snyder and Kaufman, 2004). The species displaces many native spring wildflower species of woodland habitats. It is also avoided by white-tailed deer (Swearingen et al., 2002).

**Multiflora Rose** (Asia) - Multiflora rose is found in a variety of habitats, including forest edges and gaps, floodplains, utility rights-of-way, roadside edges and other disturbed areas, grasslands and open wetlands. This thorny shrub produces dense monocultures that are impenetrable to humans and wildlife. This species outcompetes native species and reduces overall native species diversity (Snyder and Kaufman, 2004).

**Common Reed or Phragmites** (Europe) – The range of Common reed is pan-global (USDA: however, European strains have replaced much of the native common reed in the United States (Swearingen et al., 2002). Phragmites inhabits a variety of brackish and freshwater marsh habitats, as well as riverbanks, ditches, and dredge spoil areas. Large marsh areas, such as areas around the Newark Basin (including the Meadowlands, Great Meadows, Troy Meadows, and Great Swamp) are subject to *Phragmites* monocultures that reduce native plant species diversity and wildlife use.

**Purple Loosestrife** (Eurasia) - Purple loosestrife is a perennial herb with woody stems that produces a large purplish showy spike. It occupies open habitats, including sedge meadows, cattail marshes, streamside areas, floodplains, bogs, ditches and other disturbed wetlands. It is an aggressive reproducer that grows in monotypic stands that can alter wetland hydrology, reduce native plant diversity, impact sensitive wildlife, and decline overall production of the wetland (Snyder and Kaufman 2004).

**Reed Canary Grass** is a large fast growing wetland grass that occurs throughout the temperate northern hemisphere. It is found in a variety of moist environments, including wet meadows, marshes, pastures and riparian habitats (DCNR 2002). Possibly native strains may have crossed with European and other exotic strains to produce a more robust genetically diverse and invasive strain. Reed canary grass creates a dense monoculture that outcompetes and smothers native species and drastically drops wetland diversity (DCNR 2002).

**Japanese Stiltgrass** (Asia) – Japanese stiltgrass grows in a wide variety of habitats, including wetland floodplains, forested uplands, forested and open wetlands, roadside ditches and other disturbed areas. This species grows rapidly and often in large dense patches. As with many other invasive plants, it forms a monoculture that reduces overall diversity and plant production (Snyder and Kaufman 2004).

**Bradford Pear** (Asia) – Bradford pear, a 30 to 50 foot tree, is planted as an ornamental and is popular for its showy white spring flowers. Bradford pear has become invasive as new strains have naturalized in the northeast (Swearingen et al., 2002). The species displaces native vegetation in open areas and interrupts succession processes (Swearingen et al., 2002).

**Asiatic Bittersweet** (eastern Asia) – Asiatic bittersweet is aggressive vine inhabits forest edges, open woodlands, fields, hedgerows and other disturbed lands. Asiatic bittersweet grows over native vegetation and kills trees by shading, girdling and uprooting them (Swearingen et al., 2002).

**Wineberry** (Asia) - Wineberry is a shrubby vine that grows along forest habitats that include wooded ravines and floodplains, shale bluffs and successional fields. The species can grow in impenetrable thickets that threaten certain rare plant communities (Snyder and Kaufman 2004).

**Tree-of-Heaven** (central China) - Tree-of-heaven may be found in a variety of disturbed sites with rocky or poor soils, including vacant lots, forest edges, roadsides, and other disturbed areas. It also sometimes establishes itself in old growth forest gaps created by fallen trees. It may also occur on trap rock or basalt cliff faces, such as those found along the Northern Watchungs or Palisades. The species breeds rapidly and can through chemical means, suppress the growth of native species and interfere with natural forest succession (Snyder and Kaufman 2004).

**Japanese Wisteria** (Japan) - Japanese wisteria is a woody vine introduced to North America in the early 19th century as an ornamental. It primarily spreads by vegetative growth and is capable of growing to a height of 35 feet. Japanese wisteria impacts native forest by girdling and killing trees as it grows. This can ultimately change the structure of a forest by altering sunlight penetration to the forest floor (CISEH 2010).

**Chinese Lespedeza or Chinese Bush-Clover** (eastern Asia) - Bush-clover is an erect perennial legume that grows in dense stands. Chinese bush-clover tolerates varying soil conditions, including very nutrient poor soils. Habitats vary widely, including forest edges, fields, open woodlands and wetland edges (Snyder and Kaufman 2004).

Long-bristled Smartweed (Oriental Lady's Thumb) (Asia) - This smartweed is a small herbaceous plant reaching 30 inches (CISEH 2010). It grows in disturbed habitats, such as pastures, yards, meadows, rights-of-way, and roadsides. It is also found in forests and shaded areas. Its ability to tolerate extreme shaded areas and a range of pH make it potential problem in moist shaded habitats, such as damp forests (Mehrhoff et al., 2003).

**Japanese Honeysuckle** (Eurasia) – Japanese honeysuckle is an aggressive vine that grows in a variety of disturbed habitats, including forest understories, old fields, roadsides, thickets, fence rows and rocky bluffs. The vines can grow dense mats that smother and collapse native plants and result in a loss of plant regeneration (Snyder and Kaufman 2004).

**Mile-a-Minute Weed** (Asia) - Mile-a-minute weed is spreading northward throughout New Jersey from the south. This vine invades open and disturbed areas including roadsides, forest edges, wetlands, and stream edges. It is a sprawling plant that grows rapidly overtop of native plants, shading from light exposure (Snyder and Kaufman 2004).

Glossy Buckthorn (Eurpoe) – Glossy buckthorn is a deciduous small tree or coarse shrub that grows up to 20 feet tall. It can be found upland habitats such as woodland edges, fencerows and old fields as well as in swamps, fens and the edges of bogs. The fruits are readily dispersed by birds and it can form dense stands that suppress the growth of other species. Glossy buckthorn is uncommon in New Jersey and highly threatening to natural plant communities (Invasive Plant Atlas of New England; New Jersey Invasive Species Strike Team Fact Sheet).

# 3.6 Wildlife Resources

### 3.6.1 Federally Listed Threatened and Endangered Species

There are currently two federally listed species that have established populations at Great Swamp NWR, the federally listed threatened bog turtle and the federally listed endangered Indiana bat. Both of these species utilize specific habitats at Great Swamp NWR. The bog turtle is a year-round resident that utilizes certain open wetlands at the refuge. Reproductively active female and juvenile Indiana bats were first identified on the refuge in 2005. The Indiana bat uses refuge swamp forests and riparian corridors for maternal roosts and as foraging habitat during warmer months. Both of these species have been studied extensively on the refuge and are given primary consideration in the CCP and in wildlife management decisions. Summaries of the FWS recovery plans for these species are included in chapter 1 of the CCP.

### Bog Turtle

The Northern population of the bog turtle is a federally listed threatened species and listed as Endangered in the State of New Jersey. The New Jersey NHP's ranking system identifies the bog turtle as G3 (globally, either very rare and local throughout its range or found locally in restricted range or because of other factors making it vulnerable to extinction throughout its range) and S1 (critically imperiled in New Jersey because of extreme rarity; Natural Heritage Program 2008).

The NJWAP lists the species as a high priority with a goal to increase and stabilize the population in the Piedmont Region of New Jersey. Protection of this species' habitat would benefit other key refuge resources of concern, such as spotted turtle (*Clemmys guttata*), American woodcock (*Scolopax minor*), and various passerines, including but not limited to, common yellowthroat (*Geothlypis trichas*), golden-winged warbler (*Vermivora chrysoptera*), song sparrow (*Melospiza melodia*), swamp sparrow (*Melospiza georgiana*), and blue-winged warbler (*Vermivora pinus*).

Among the contributing factors to the decline of bog turtles is habitat destruction due to development; illegal collection; wetland ditching, flooding and filling; water quality degradation; and forest succession or invasive species encroachment (Beans and Niles 2003). Bog turtles require open wetlands, generally with a scrubshrub component, with perennial groundwater seepage and typically several inches of mucky substrate (generally greater than 4"). Bog turtle populations inhabit areas on the refuge, which are locally uncommon and unique.

The bog turtle utilizes calcareous (limestone) fens, sphagnum bogs, and wet, grassy pastures and occasionally linear drainage ditches characterized by soft, muddy substrates and perennial groundwater seepage (Conant 1975; Behler and King 1979; Ernst et al., 1994). Habitats regularly utilized typically contain water depths no greater than 4 inches (10 cm) above the substrates with some deeper portions. The bog turtle favors open areas for basking and nesting. Vegetation can include cattails (*Typha latifolia*, *T. angustifolia*), tussock sedge (*Carex stricta*), other sedge species (*Carex* spp., *Cyperus* spp., *Dulichium* spp.), rushes (*Juncus* spp.), bulrushes (*Scirpus* spp.), spikerushes (*Eleocharis* spp.), spotted jewelweed (*Impatiens capensis*), red maple (*Acer rubrum*), alders (*Alnus* spp.), skunk cabbage (*Symplocarpus foetidus*), arrow-leaved tearthumb (*Polygonum sagittatum*), rice cut-grass (*Leersia oryzoides*), and other open canopy wetland species [Cromartie (e.) 1982]. In addition to soft mucky substrates for burrowing and hibernation sites may have an interspersion of wet and dry areas, often with the presence of muskrat and meadow vole runways for travel corridors and cryptic basking sites (USFWS 1997d).

The diet of the bog turtle generally consists of insect larvae, crayfish, mollusks, worms, snails, slugs, seeds, berries, and shoots, as well as amphibians and carrion. Eggs are deposited on raised hummocks in open areas from mid-June to early July; incubation occurs for 48 to 58 days. Eggs and young bog turtles are highly susceptible to predation by a number of animals, including raccoons, opossums, foxes, mink, skunks, muskrats, shrews, large birds (i.e., egrets, herons, crows, birds of prey), bull frogs, snapping turtles, and water snakes (USFWS 2012h). Summer home ranges average about 3.2 acres (1.3 ha). Hibernation occurs within subterranean burrows (2 to 22 inches deep), where springs ensure that water flows through winter (Beans and Niles 2003).

In the early 1960s, Rutgers University researchers were the first to raise awareness about bog turtles being located in the newly established refuge. The refuge is one of three NWRs in the Northeast in which populations of the bog turtle are known to occur. Several sites on the refuge have either had recent or historic bog turtle activity (USFWS 2012i). In May 2004, active monitoring of the refuge's bog turtle

populations began using methods such as radio-telemetry, mark recapture, and nest protection (Schmuck 2012). These studies provide important information on bog turtle habitat use, home-range size, and population density, as well as identifying new subpopulations on the refuge (USFWS 2012i).

Bog turtles were initially captured by visual surveys, which consisted of locating suitable habitat and looking for tracks, feeling along the base of mature tussock sedges, and probing muck sections with a walking stick or snake stick and listening for the distinctive tap that occurs when a turtle shell is struck. If a gravid female was located, she would be kept in a nest tub until she laid her eggs. A nest tub is an enclosed area, such as a buried Rubbermaid container, that mimics their habitat. Nests in a tub are protected from predators and the elements, such as excessive shade from thick vegetation growth or flooding. The hatchlings were then marked and released on site (Schmuck 2012).

When a turtle is captured, its location is recorded using a global positioning system (GPS) along with a



**USFWS** 

description of the microhabitat, its age, gender, and whether or not a female was gravid. Measurements of the carapace and plastron, weight, maximum width, and maximum height are also recorded. If a turtle is fitted with a transmitter, an additional weight is taken of the turtle with the transmitter affixed. On average, the weight on the transmitter and adhesive is approximately six grams. All turtles that are captured are marked with notches on their marginal scutes, creating a unique permanent identifying code. The code for each individual turtle is recorded and a drawing of the marked carapace is recorded on the data sheet. Any distinguishing physical characteristics and behavior when captured are also recorded (Schmuck 2012).

Since May 2004, a total of 31 bog turtles have been captured at three sites on the refuge. Of these, 17 were captured during visual surveys, three in live catch box traps, two captured while copulating with a radio-tracked turtle, four captured in nest tubs as hatchlings, and five captured as hatchlings in nest cages after the nest was located by thread spooling, a technique used to locate a bog turtle nest of known gravid females. Of the bog turtles captured, two male and eight females were classified as breeding age, which is over the age of eight (Schmuck 2012).

Beginning in 2009, the refuge began monitoring nest sites to measure clutch size and nesting success at the refuge. In 2009, the refuge monitored two nests containing three eggs each, which had 33 percent and 100 percent nest success rates. Of the eggs that did not hatch, one egg was determined to be infertile and the second contained a developing embryo, which appeared to have drowned due the egg being located at the bottom of the nest. No nests were monitored in 2010. In 2011, the refuge monitored one nest containing five eggs; however, the nest failed due to flooding associated with Hurricane Irene. In 2012, the refuge monitored two nests, which contained three and five eggs each. The nest success rate was determined to be 100 percent and 40 percent, respectively, resulting in a total of five new hatchlings. The unhatched eggs were found to be infertile. All hatchlings were marked, measured, and released on site for future monitoring (Schmuck 2012).

In addition to active monitoring, habitat management and restoration efforts also began in 2004. Informal habitat assessments indicated a considerable portion of historic bog turtle habitat has degraded in quality due to encroachment of invasive plants and natural succession of tussock sedge-dominated wetlands to red maple swamps. Limited habitat restoration activities were conducted in select areas to open the canopy by girdling trees, cutting pole-sized trees and applying glyphosate to the stump to prevent regrowth, or injecting imazapyr into trunks of larger diameter trees. Habitat management activities also included the control of invasive plant species, such as Japanese stilt grass and common reed grass (USFWS 2012i).

The refuge will continue to conduct habitat restoration activities while also documenting the effects of habitat restoration practices, including herbicide application, on the refuge's bog turtle population and its habitat (USFWS 2012i).

### Indiana Bat

The Indiana bat, a State and federally listed endangered species, utilizes riparian corridors at Great Swamp NWR for foraging and warm season roosting.

In 1967, the FWS listed the Indiana bat as federally endangered due to significant population declines documented at their seven major hibernacula in the Midwest (Beans and Niles 2003). At the time of their listing, the Indiana bat population was approximately 883,300 (USFWS 2007a). Surveys conducted in 2007 estimated the range wide population at approximately 468,184. Winter surveys conducted in 2007 at known Priority 1 and 2 hibernacula sites in New Jersey estimated the population at 659 (USFWS 2008d). As of October 2006, the FWS had records of existing winter populations at approximately 281 hibernacula in 19 states and 269 maternity colonies in 16 states (USFWS 2007a). In 1992, Indiana bats were found hibernating in three areas near Hibernia, New Jersey. Great Swamp NWR recently confirmed the occurrence of maternity colonies in 2005 and is the only known national wildlife refuge with Indiana bat maternity colonies.

Similar to the original recovery plan, the 2007 Revised Draft Indiana Bat Recovery Plan continues to emphasize protection of hibernacula, but also increases the focus on summer habitat and proposes use of four Recovery Units: Ozark-Central, Midwest, Appalachian Mountains, and Northeast. Great Swamp NWR is located within the Northeast Recovery Unit and within the Eastern Broadleaf Forest Ecoregion Division (USFWS 2007a).

The primary goal of the recovery plan is to reclassify the Indiana bat to federally listed threatened, with an ultimate goal of removing the species from the Federal List of Threatened and Endangered Wildlife. The reclassification of the Indiana bat will be attained through the achievement of the following objectives: (1) permanent protection of 80 percent of Priority 1 hibernacula; (2) a minimum overall population number equal to the 2005 estimate (457,000); and (3) documentation of a positive population growth rate over five sequential survey periods. Similarly, delisting of the Indiana bat will be attained by addressing the following: (1) permanent protection of 50 percent of Priority 2 hibernacula, (2) a minimum overall population number equal to the 2005 estimate; and (3) continued documentation of a positive population growth rate over an additional five sequential survey periods (USFWS 2007a).

A goal for increasing this population was also set for the Piedmont Region under the NJWAP. Great Swamp NWR is documented as having one or more maternal roost colonies for Indiana bat in New Jersey (Kitchell 2008). Maternal roosts are typically established in agricultural areas with fragmented forests. Roosting by Indiana bat occurs within the Management and Wilderness Areas of the refuge, where an interspersion of forests, shrubland, open water, and wet meadow exists (Kitchell 2008). Roost trees are found within a variety of forested habitats, including wetlands and riparian areas, and primarily include snags or nearly dead trees with peeling or exfoliating bark. Primary roost trees are of large diameter [greater than 22 inches diameter at breast height (dbh)] in open areas with high exposure to sunlight, while alternate roosts are generally smaller in diameter and located within the forest interior (Kitchell 2008). Foraging occurs primarily in and around forested habitats that include pole-stage mixed-oak forest, floodplain forest, upland forest, and forested wetlands (Butchkoski and Hassinger 2002; Gardner et al., 1991; Humphrey et al., 1977; Murray and Kurta 2004; Romme et al., 2002, Sparks et al., 2005). Pregnant or lactating bats forage primarily within wooded or riparian corridors, streams, associated floodplain forests and impounded bodies of water; however, they will sometimes use hedgerows, upland forest, early successional fields and along croplands (Kitchell 2008).

# White-Nose Syndrome

As discussed in chapter 1, the first documented case of WNS was reported near Albany, New York in the winter of 2006 to 2007. WNS is characterized by the colonization of a psychrophilic, or "cold-loving," fungus on the muzzle, ears, and flight membranes of hibernating bats (Blehert, et al., 2008); however, the presence of the fungus is typically only observable on approximately half of bats affected. The fungus has been identified as *Pseudogymnoascus destructans* (formerly *Geomyces destructans*). Affected bats may exhibit low body weights and abnormal behaviors, including early emergence from hibernation and movement to colder areas of caves. WNS quickly spread to hibernacula of several other New England states the following winter. In 2008-2009, the syndrome spread as far south as Virginia and included the states of New Jersey and Pennsylvania. Since it was first documented, WNS has been confirmed in 25 states and 5 Canadian providences (; USFWS et al. 2014). WNS has been confirmed in states as far west as Arkansas and Missouri (USFWS et al. 2014). More than 5.5 million hibernating bats have died since WNS was documented in 2006-2007 (USFWS 2014). In some hibernacula (caves or mines where bats hibernate in winter), approximately 90 to 100 percent of bats are dying (USFWS 2010c). The majority of bats dying in the Northeast have been little brown bats; however, WNS has also affected tri-colored, Northern long-eared, big brown, Eastern small footed, and Indiana bats (USFWS 2010c).

In 2009, WNS was confirmed in five hibernacula in New Jersey, including Hibernia mine, both Mount Hope mines, and Upper and Lower Copper mines (NJDEP 2009a). Data suggests that at least some of the refuge's Indiana bats winter in Hibernia and Mount Hope mines (Kitchell 2011). A majority of the bats hibernating in Hibernia mine are little brown bats, with lesser amounts of Indiana bats and Northern longeared bats (Valent 2011). Visual signs of the fungus and behavioral changes were observed in Hibernia mine in January 2009 and mortality was evident in March to April 2009 (Valent 2011). In February 2010, NJDFW estimated 93 percent mortality in Hibernia mine (Valent 2011). The presence of WNS in New Jersey has resulted in at least a 50 percent decline in *Myotis* species (Valent 2011). Data indicate substantial changes in the bat population and the proportion of maternal females (see chapter 1, section 1.4.14).

In 2011, the <u>National Plan for Assisting States</u>, <u>Federal Agencies</u>, <u>and Tribes in Managing White-Nose</u> <u>Syndrome in Bats</u> was published by a team of federal, state, tribal and non-governmental partners to

address the spread and impact of white-nose syndrome. The plan provides a framework for coordinating and managing the national investigation and response to WNS (USFWS 2014).

# Pre- and Post-WNS Research: Population Trends

The refuge has accumulated six summers of intensive bat population and roosting ecology data. Mistnetting and banding of captured bats occurred from May 15 through August 15 from 2006 to 2010 and from June to August 2012. While previous years' netting targeted flight corridors expected to yield Indiana bats, netting in 2012 aimed to comprise foraging habitat of all native, cave-dwelling bats on the refuge and assess the impacts of WNS on species populations. These combined datasets may represent the richest

pre- and post-WNS population monitoring database of any refuge in the Region (USFWS 2012f).

Prior to the discovery of WNS in New Jersey. research was conducted at the refuge during the summers of 2006 and 2007 to determine roost selection and landscape movements of Indiana bats (USFWS 2012f; M. Kitchell 2008). The primary goal of the study was to identify and characterize roosts selected by reproductively active female Indiana bats, although all bats captured during mist netting efforts were identified to species, examined to assess general health, and fitted with numbered aluminum bands. Research was continued for another three field seasons (from 2008 to 2010), collecting similar information, except that both sexes of Indiana bats were studied (USFWS 2012f; L. White, In Prep.). Thus, 3 years of data were collected on bats at the refuge prior to detection of WNS in the State.



USFWS

During the first two years of the study (2006 to 2007), a total of 520 bats representing six species were captured, including Indiana bat, little brown bat, big brown bat, Northern long-eared bat, red bat, and tricolored bat (USFWS 2012e). Twenty four female Indiana bats were radio-tracked to 74 roost sites, representing three colonies, and peak emergence counts of Indiana bats at four primary trees were 252, 164, 52, and 55 bats (M. Kitchell 2008). During the following three summers (2008 to 2010), a total of 680 bats representing seven species were captured, including the aforementioned species as well as hoary bat (*Lasiurus cinereus*) (USFWS 2012e; L. White, In Prep). However, the number of bats captured among the three years differed (P< 0.05). For example, in 2008, 276 bats (representing 40.6 percent of all captures from 2008 to 2010) were captured; in 2009, the number was 231 (34.0 percent of all captures); and in 2010, 173 bats (25.4 percent of all captures) were captured. Decreasing numbers of captures over the three-year period were attributed to the emergence of WNS in New Jersey (USFWS 2012e; L. White, In Prep.).

No research was conducted in 2011. However, the 2012 bat inventory and monitoring effort at the refuge comprised mist netting at a level of effort comparable to previous years (2006 to 2010), radio-telemetry,

and both mobile and stationary acoustic surveys. Nine mist net sites were sampled across the refuge, seven of which were netted historically. Demographic and morphometric data were gathered for all captured bats. A combination of swab sample collection and wing score indexing was used to detect evidence of WNS, and individuals were fitted with numbered aluminum bands. Select bats were radio-tagged and tracked to roosts daily for the lifespan of the transmitters.

During the summer 2012, a total of 215 bats representing five species were captured. Proportions of little brown, Indiana, and big brown bats continued the trend from 2008-2010, with little brown bat captures dropping by an additional 3.8 percent and Indiana bat captures by 5.9 percent from 2010 to 2012, while big brown bat captures increased from 68.2 percent in 2010 to 82.8 percent in 2012. Relative proportions of Northern long-eared bats and tri-colored bats also declined, with Northern long-eared bat captures decreasing by 4.5 percent and tri-colored bat captures by 5.2 percent. Additionally, the proportion of Eastern red bats captured in mist-nets increased by 5.5 percent (USFWS 2012f). The results of swab sample collection and Wing Score Indexing from 2012 have yet to be analyzed (USFWS 2012f).

The complete data from 2006 to 2012 demonstrate total declines of 39.9 percent in little brown bat captures, 16.6 percent in Indiana bat captures, 6.6 percent in Northern long-eared bat captures, 3.4 percent tri-colored bat captures, and total increases of 57.7 percent in big brown bat captures and 9.2 percent in Eastern red bat captures since 2006 (USFWS 2012f). These trends suggest that WNS has caused a marked reduction in the number of *Myotis* species on the refuge, particularly little brown bat. Recent increases in the proportion of big brown bat and Eastern red bat captures suggest that these species are resistant or resilient to the fungus and may be experiencing population increases or range expansions, potentially resulting from recent niche vacancies or reduced roosting and foraging competition by *Myotis*.

Table 3-18: Number of Each Bat Species Captured at Great Swamp NWR (2006-2010 and 2012)							
Species		Pre-WNS		Post-WNS			
Species	2006	2007	2008	2009	2010	2012	
Little brown bat	98	133	114	3	9	3	
Big brown bat	60	74	82	151	118	174	
Indiana bat	40	46	35	26	11	1	
Northern long-eared bat	20	28	24	33	11	4	
Tri-colored batF	8	5	8	8	9	0	
Eastern red bat	9	9	13	8	13	32	
(Lasiurus borealis)	9	9	10	O	10	52	
Hoary bat	0	0	0	2	2	0	
(Lasiurus cinereus)	J		J	2	2	J	

Source: Kitchell, M.E. and L.A. White. "Community Ecology of Bats on the Maternity Range: A Comparison Pre- and Post-White-Nose Syndrome." 2010.

Further research will be useful in documenting the extent that WNS is impacting both sexes of all cavedwelling bat species that use the refuge. Data will be compared to that collected pre-WNS to aid in understanding the severity of bat population declines.

#### Roost Selection

Evaluation of bat roosting ecology was performed from 2006 to 2010, which involved locating roosts (typically through radio-telemetry), and then measuring the characteristics of those roosts and surrounding areas. Roost tree and surrounding habitat characteristics (e.g., roost species, dbh, height, decay stage, canopy cover, habitat type, dominant vegetation, etc.) were analyzed and compared to other roost locations in order to depict habitat requirements or preferences within a given area. Roost fidelity and longevity were also assessed through the potential recapture of previously banded individuals or the use of previously marked roosts by newly radio-tagged individuals (USFWS 2012f; L. White, In Prep).

During 2006 and 2007, reproductively active female Indiana bats were fitted with radio-transmitters and tracked daily to identify roosts and foraging areas. Once roost trees were identified, standardized measurements were taken for each identified roost tree as well as randomly selected trees and their surrounding habitats (0.1 hectare). Emergence counts were conducted during 2007 at all trees containing radio-tagged bats. All known locations for radio-tagged bats (capture site, roosts, and estimated foraging points) were combined to produce home range estimates (USFWS 2012f; Kitchell 2008).

During 2006 and 2007, 24 female Indiana bats were tracked to 74 roosts, representing three colonies. Only two roosts were used by more than one transmitted bat. Four primary roost trees yielded peak emergence counts of 252, 164, 52 and 55 bats. Selected roosts were comparable to those documented in the literature in terms of recorded characteristics (species, decay stage, dbh, height, canopy closure); however, certain roost tree parameters varied significantly between 2006 and 2007 (dbh, height, and canopy closure). Reproductive female Indiana bats selected shagbark hickory (*Carya ovata*) and American elm (*Ulmus americana*) as roosts more often than would be expected based on comparisons with randomly selected trees. Moreover, roost plots were characterized by fewer, larger trees and a greater proportion of suitable roost trees than random plots.

The variation in roost characteristics observed between years emphasizes that Indiana bats may be flexible in their roost requirements, and the large home ranges identified suggest that bats may range widely across the habitats available to them, even if roosting and foraging habitat is not limiting. Furthermore, the number of colonies found, the number of roosts identified, and the average distance moved between roosts during 2006 and 2007 suggest that the refuge represented ideal maternity habitat for Indiana bats (USFWS 2012f; Kitchell 2008).

From 2008 to 2010, male and female Indiana bats were fitted with radio-transmitters in order to identify and compare roosts and foraging areas of both sexes. Prior to this investigation, male Indiana bats were assumed to have less restrictive habitat requirements than females; however, roost selection and foraging habitat had not been thoroughly documented for males (L. White, Prep). The results of this three-year assessment are still being analyzed (USFWS 2012f).

During 2012, 14 bats were fitted with radio-transmitters. Preference was given to reproductively active female *Myotis*; however, due to the rarity of such captures, additional individuals (a male Indiana bat, juvenile female little brown bat, five adult female big brown bat, one juvenile female big brown bat, and one adult female Eastern red bat) were also radio-tagged. Bats were tracked to roosts daily for the lifespan of their transmitters (approximately 12 days), roost characteristics were recorded, and emergence counts were performed at each identified roost. A total of 39 roosts were identified during 2012. This included 19 trees of six species (pin oak, red maple, Northern red oak, swamp white oak, American beech, and black cherry), 19 buildings (barns and houses), and one bat box. None of the roosts identified in 2012 matched

any previously documented Indiana bat roosts. Three primary roosts (two barns and one house) yielded peak emergence counts of 69, 67, and 35 (USFWS 2012f).

# **Acoustic Monitoring**

The 2012 study used mobile and stationary acoustic surveys in combination to further document the extent to which different areas of the refuge are being used by foraging bats. Bat activity (sightings and recorded calls) were documented at each of the six mobile acoustic survey sites across the Management Area, as well as each of the nine stationary survey locations across the refuge. Although these acoustic data have yet to be thoroughly evaluated, preliminary analyses suggest that numbers of recorded *Eptesicus* calls versus *Myotis* calls are comparable to relative mist-net captures for each genus, further emphasizing the shift in species abundances since pre-WNS (USFWS 2012f). Acoustic data are expected to yield a higher proportion of Eastern red bat calls than those obtained from mist-netting. Hoary bats are not known to be affected by WNS and thus should not have experienced recent population declines on the refuge; however, the species tends to forage at heights exceeding those of mist-nets, which limits their chances of being captured in mist-nets (USFWS 2012f).

# 3.6.2 State-listed and Other Priority Species

In addition to the two Federally listed wildlife populations, approximately 67 State-listed species (see appendix A) have been identified on the refuge, including 26 State-endangered or threatened species. Terrestrial vertebrate and some insect populations have been heavily studied and well documented on the refuge.

There are many national, regional, State, and local plans and reports that have identified species for conservation concern in and around Great Swamp NWR. For development of the Draft HMP, the myriad of species provided in each plan and potentially occurring at the refuge was compiled into a Comprehensive List of Resources of Concern. The list cross references each species that has been identified, or may be expected to occur, on the refuge with the relevant plans where it has been prioritized. Nearly 160 species are identified in the comprehensive list, including 19 waterbird species; 14 shorebird species; 87 landbirds, including 17 owls and raptors; 18 waterfowl species; six mammals, including five bat species; five reptile species; four amphibian species; four fish species; and one butterfly, Harris' checkerspot (*Chlosyne harrisii*).

Sources utilized in the development of the Great Swamp NWR Comprehensive Resources of Concern list include the following: USFWS Endangered Species List; New Jersey Threatened, Endangered and Special Concern List; Appalachian Mountains Joint Venture; ACJV; Appalachian Mountains BCR 28; Piedmont Region BCR 29; Priority Bird Species in PIF Bird Conservation Plan Physiographic Area 9; Priority Bird Species in PIF Bird Conservation Plan Physiographic Area 10; NJWAP; Federal Trust Fish Species List; Waterbird Conservation for the Americas; North American Waterbird Conservation Plan; North American Shorebird Plan Atlantic Flyway Priorities; Northeast Partners in Amphibian & Reptile Conservation (NEPARC); and Amphibians and Reptiles of the Northeast.

### 3.6.3 Birds

More than 240 species of birds have been recorded during various times of the year at Great Swamp NWR. The refuge provides significant migratory, wintering and nesting habitat for numerous waterfowl, waterbirds,

and landbird species, particularly within the regional context of the urbanized New York City Metropolitan Area. Approximately 109 bird species have been recorded nesting within or near the refuge.

### Waterfowl

Waterfowl breeding and foraging habitat has traditionally been a major focus of management at Great Swamp NWR and protection of waterfowl is defined in the original refuge purpose. Land uses that predate the refuge resulted in extensive wetland draining and ditching in the Great Swamp. Since the late 1960s, the FWS plugged many ditches to restore these drained wetlands. Over time, nature has also blocked many ditches with tree roots, dropped branches and accumulated leaf and other vegetative matter. In addition, between the early 1970s and early 1980s, five impoundments with low level dikes and water control structures were constructed. The five impoundments, encompassing 485 acres, have integrated spillways to prevent undesirable high water levels during periods of heavy precipitation and runoff. A small four-acre impoundment was also constructed near refuge headquarters as a moist soil management area

for wildlife observation. This shallow pond is particularly popular with visitors during the season following a mechanical set back of plant succession. Seasonally, the water is held at a depth of 4 to 6 inches to attract dabbling ducks. Subsequently, the water is drawn down in May and June and becomes highly attractive to shorebirds. The resultant emergent wetlands and open waters of Great Swamp NWR provide vital wintering and breeding habitat for a variety of waterfowl. For additional information on impoundments and impoundment management, refer to section 3.5.2 above.



USFWS/Bill Thompson

Waterfowl species that utilize the refuge for foraging or resting during migration include mallard (*Anas platyrhynchos*), American black duck (*Anas rupripes*), green-winged teal (*Anas carolinensis*), American wigeon (*Anas americana*), Northern pintail (*Anas acuta*), gadwall (*Anas strepera*), Northern shoveler (*Anas clypeata*), blue-winged teal (*Anas discors*), Canada goose (*Branta* Canadensis), Ring-necked ducks (scientific name), and bufflehead (*Bucephala albeola*). The most common waterfowl nesting on the refuge are wood duck (*Aix sponsa*), mallard, Canada goose (*Branta canadensis*), and an occasional hooded merganser (*Lophodytes cucullatus*), a State-listed Special Concern species.

Monitoring data was collected for waterfowl located in or around pools 1 and 2, pools 3a and 3b, and occasionally other locations between 1993 and 2006. The data is typically collected on a once a week basis between during the fall, winter and spring. Birds are identified as a fly over, within the waterbody or adjacent to the waterbody. The average number of waterfowl (number of observed waterfowl per single survey event) annually is presented for each species that occurs on the refuge in table 2-19 below.

The averages presented in table 3-19 indicate that the most common spring and fall migrant waterfowl are mallards (37 percent of counted waterfowl) and wood duck (31 percent of counted waterfowl). American black duck, Canada goose and Northern shoveler all represent about 10 percent of the annual waterfowl counted. Northern pintail and American wigeon represent approximately 2 percent of the waterfowl

counted. Other species noted in table 3-19 represent less than 2 percent of the waterfowl counted during annual surveys.

Average fall count of total waterfowl is approximately 1,061.1 per survey event as opposed to approximately 790.5 waterfowl per survey event in the spring. This difference is primarily driven by higher fall mallard and wood duck migratory counts which respectively average approximately 30 percent and 23 percent more birds in the fall than in the in the spring. Canada geese also have a similar percentage difference between fall and spring migratory counts.

# Great Swamp National Wildlife Refuge Final Comprehensive Conservation Plan

	TABLE 3-19: AVERAGE ANNUAL WATERFOWL COUNTS 1993-2006*														
Species	1993	1994	1995	1996	1997	1998	1999	2000	2001	2002	2003	2004	2005	2006	Total Avg.
Mallard	635.6	143.6	361.3	334.1	679.9	436.3	262.9	N/D	170.8	145.2	72.9	477.1	535.7	99.0	334.9
Wood Duck	402.0	269.4	396.1	397.8	627.8	329.8	444.1	N/D	138.6	54.6	52.5	192.8	429.7	63.0	292.2
Canada Goose	109.5	59.3	123.2	112.6	252.0	71.0	90.5	N/D	46.8	92.5	43.2	40.8	150.3	38.0	94.6
American Black Duck	106.4	19.5	109.4	111.5	209.1	162.6	102.8	N/D	41.4	36.0	12.4	76.2	104.0	27.0	86.0
Green-winged Teal	160.0	5.2	102.3	69.1	112.2	46.5	53.3	N/D	8.5	3.9	7.6	52.8	50.5	464.0	87.4
Northern Pintail	48.4	1.2	13.4	33.3	45.8	8.9	5.7	N/D	3.5	4.8	1.6	25.8	10.7	38.0	18.5
American Wigeon	76.9	4.1	12.1	10.2	24.5	1.7	6.5	N/D	0.0	3.2	0.0	8.3	11.0	71.0	17.7
Blue-winged Teal	18.1	36.0	1.3	3.1	0.0	0.1	0.7	N/D	0.0	0.0	0.3	0.0	0.0	0.0	4.6
Gadwall	8.2	0.3	0.0	0.0	8.0	0.4	0.0	N/D	0.1	0.2	0.3	8.0	0.0	0.0	0.9
Hooded merganser	2.1	0.0	0.0	0.6	0.0	0.2	0.2	N/D	0.2	0.2	0.1	0.3	1.7	0.0	0.4
Northern Shoveler	0.9	0.0	0.9	0.0	0.0	0.0	0.0	N/D	0.1	0.1	0.2	0.0	0.3	0.0	0.2
Ring Necked Duck	0.0	0.0	0.0	0.3	0.4	0.0	0.0	N/D	0.1	0.1	0.5	0.7	0.0	0.0	0.2
Greater/Lesser Scaup	0.0	0.0	0.0	0.0	0.0	0.0	0.0	N/D	0.0	0.0	0.0	0.0	1.3	0.0	0.1
Mute Swan	0.0	0.0	0.0	0.0	0.0	0.0	0.0	N/D	0.0	0.3	0.3	0.0	0.0	0.0	0.0
Bufflehead	0.0	0.0	0.0	0.0	0.0	0.0	0.0	N/D	0.1	0.1	0.0	0.0	0.0	0.0	0.0
Common Merganser	0.0	0.0	0.0	0.0	0.0	0.0	0.0	N/D	0.0	0.1	0.0	0.0	0.0	0.0	0.0
Snow Goose	0.0	0.0	0.0	0.0	0.0	0.0	0.0	N/D	0.0	0.1	0.0	0.0	0.0	0.0	0.0
Canvasback	0.0	0.0	0.0	0.0	0.0	0.0	0.0	N/D	0.0	0.0	0.0	0.0	0.0	0.0	0.0
Common Goldeneye	0.0	0.0	0.0	0.0	0.0	0.0	0.0	N/D	0.0	0.0	0.0	0.0	0.0	0.0	0.0
Tundra Swan	0.0	0.0	0.0	0.0	0.0	0.0	0.0	N/D	0.0	0.0	0.0	0.0	0.0	0.0	0.0
TOTAL	1567.8	538.5	1120.0	1072.3	1952.6	1057.5	966.5	N/D	410.1	341.4	192.0	875.5	1295.2	800.0	937.6

### Notes:

N/D – no data available

<sup>\* -</sup> Annual waterfowl counts are based on the number of observed waterfowl at a location during a single survey event (day)

#### Land Birds

Approximately 87 species of land birds with varying levels of regional priority have been identified on the refuge. Of these priority land birds, approximately 42 have been identified as nesting species in the various habitats of the refuge. These nesting birds include a large variety of passerines (perching birds), owls, raptors, woodpeckers, doves and cuckoos, swallows and swifts, and wild turkey. Neotropical migrant passerines are the most diverse group of priority birds nesting or migrating at the refuge. Neotropical migrant birds are those species which summer in North America and winter in Latin America or the Caribbean (USFWS 2011e).

The wood thrush (*Hylocichla mustelina*) is a high regional priority neotropical migrant passerine commonly nesting in the forests at Great Swamp NWR. Wood thrush is one of the refuge's and region's most important indicator species with respect to forest management. Although wood thrush is considered a common species, their overall range-wide population has been found to have declined by 43 percent since 1966 (Rosenberg et al 2003).

Wood thrushes prefer to nest in often moist deciduous or mixed forests with a dense tree canopy and a generally well-developed understory. The most common tree species in wood thrush habitat within the eastern region are oaks and maples and to a lesser extent American beech, pines and hickories (Rosenberg et al. 2003). Wood thrush will utilize a wide variety of fragmented habitats with relatively small patch sizes. The reproductive success of wood thrush; however, decreases rapidly in patch sizes less than 100 acres (Rosenberg et al. 2003). In general studies have shown that nest predation and cowbird brood parasitism of wood thrush occur at higher rates in fragmented habitat areas (Rosenberg 2003) and contribute to this correlation.

Other prioritized interior forest, forest edge and shrub nesting species at the refuge include veery (*Catharus fuscescens*), scarlet tanager (*Piranga olivacea*), rose-breasted grosbeak (*Pheucticus ludovicianus*), black-billed cuckoo (*Coccyzus erythropthalmus*), and yellow-billed cuckoo (*Coccyzus americanus*). Approximately 11 warbler species nest on or near Great Swamp NWR. Key nesting warblers include the prothonotary warbler (*Protonotaria citrea*), blue-winged warbler (*Vermivora pinus*), yellow-breasted chat (*Icteria virens*), and the Louisiana waterthrush (*Seiurus motacilla*). All three local mimic thrushes, including the prioritized brown thrasher (*Toxostoma rufum*), nest on the refuge. Eight species of flycatchers nest at Great Swamp NWR. High regional priority forest-nesting flycatchers include the Acadian flycatcher and the Eastern wood pewee. The willow flycatcher is a prioritized shrub-nesting species at the refuge. Six species of woodpecker, including the State-threatened red-headed woodpecker (*Melanerpes erythrocephalus*), also nest on the refuge.

Two sparrow species with regional priority, the field sparrow and the Eastern towhee, are very common and nest in the shrub and successional habitat on the refuge. Important grassland passerines that nest on the refuge include the State-threatened bobolink and the Eastern meadowlark (*Sturnella magna*).

Several State-listed forest-nesting raptors are documented to nest on or near the refuge. These include the State threatened [State endangered (breeding)] red-shouldered hawk (*Buteo lineatus*); State-listed Special Concern Cooper's hawk (*Accipiter cooperii*); the State endangered Northern goshawk (*Accipiter gentilis*); the State threatened barred owl (*Strix varia*); and the State listed Special Concern broad-winged hawk (*Buteo platypterus*). The American kestrel (*Falco sparverius, Statethreatened*), an open field cavity-nesting species, also nests on the refuge.

In addition to providing land bird nesting habitat, the forested, successional and wetland complexes of Great Swamp NWR provide vital migratory habitat for thousands of land birds in the spring and fall. Great Swamp is important as a migratory stopover, particularly in the context of its urban setting. Loss of migratory stopover habitats, such as those provided at Great Swamp NWR, has been identified as a potential contributing factor to population declines of neotropical migrant passerines (NJDEP 2010c).

The refuge's fields and shrub habitats host a large variety of spring neotropical migrant passerines during April and May (Boyle 1986). Common spring migrant passerines include 10 species of flycatcher, including the eight that nest at the refuge; three prioritized vireo species; all six eastern swallows; and approximately 30 species of warblers. Wooded swamps and other wetlands at the refuge provide important migratory habitat for the regional priority rusty blackbird (*Euphagus carolinus*) during the spring and fall.

The highest priority warbler species that occasionally utilize the refuge for migration include two species that have been given consideration for federal listing, the cerulean warbler (*Dendroica cerulea*) and the

golden-winged warbler (*Vermivora chrysoptera*). Other high priority warblers that utilize the refuge for migration include Canada warbler (*Cardellina canadensis*), Kentucky warbler (*Geothlypis formosa*), prairie warbler (*Cardellina canadensis*), and worm-eating warbler (*Helmitheros vermivorum*). Other prioritized warbler species commonly observed at the refuge during spring and fall migration include black-throated blue warbler (*Dendroica caerulescens*), black-throated green warbler (*Dendroica virens*), Northern parula (*Setophaga americana*), and blackburnian warbler (*Dendroica fusca*).



USFWS/Bill Thompson

Three rare New Jersey grassland sparrows [the savannah (*Passerculus sandwichensis*), vesper (*Pooecetes gramineus*) and grasshopper (*Ammodramus savannarum*)] are spring and fall migrants on the refuge.

In addition to the nesting owls and raptors that migrate through Great Swamp NWR, the refuge also provides wintering and migratory habitat for other State-listed owl species, including the long-eared (*Asio otus*) and short-eared (*Asio flammeus*) owls. State endangered (nesting) Northern harriers (*Circus cyaneus*) are commonly observed foraging in open fields during summer, winter and migratory periods.

### Waterbirds

A number of rare waterbirds utilize the refuge, including several key nesting species. Great blue heron (*Ardea herodias*) rookeries found within the refuge are regularly monitored for productivity. In recent years, as many as four separate rookeries existed at once, but at the current time only one remains active. Other nesting heron species include American bittern (*Botaurus lentiginosus*), least bittern (*Ixobrychus exilis*) and green heron (*Butorides virescens*). Other herons use the refuge for forage or during migration primarily in spring through the fall. Key foraging heron species include the black-crowned (*Nycticorax nycticorax*) and

yellow-crowned (*Nyctanassa violacea*) night heron, cattle egret (*Bubulcus ibis*), snowy egret (*Egretta thula*) and little blue heron (*Egretta caerulea*). Four rail species, including the king rail (*Rallus elegans*), Virginia rail (*Rallus limocola*), sora (*Porzana carolina*) and common moorhen (*Gallinula chloropus*), nest within the marsh habitats at Great Swamp NWR.

### **Shorebirds**

The term shorebird refers to diverse groups of bird species under the order *Charadriiformes* that are represented by members of the sandpiper, plover, tern and gull families at Great Swamp NWR. Breeding shorebird species at Great Swamp NWR include the killdeer (*Charadrius vociferus*), spotted sandpiper (*Actitis macularia*), and common snipe (*Gallinago delicate*). In addition, a number of migratory sandpiper species utilize the refuge primarily during the spring and through the fall. Solitary (*Tringa solitaria*) and least (*Calidris minutilla*) sandpipers are common in the spring. Semipalmated sandpiper (*Calidris pusilla*), greater (*Tringa melanoleuca*) and lesser yellowlegs (*Tringa flavipes*), dunlin (*Calidris alpine*), and short-billed dowitcher (*Limnodromus griseus*) are primarily observed in the spring or summer. The State endangered upland sandpiper (*Bartramia longicauda*) is a rare spring visitor to the refuge.

American woodcock (*Scolopax minor*), a member of the sandpiper family, is a well-established breeding bird at Great Swamp and is the most important shorebird at the refuge from the management and regional priority perspective. Long-term regional declines (New Jersey and surrounding Northeastern states) of American woodcock observed by the USFWS between 1968 and 2012. According to the American Woodcock Conservation Plan, New Jersey's population of singing males has declined by 83 percent since the early 1970's (Palmer 2008). There has been no significant Northeastern regional decline, however, between 2000 and 2012 (Cooper and Rau 2012).

The woodcock benefits significantly from the management of fields and successional habitats at the refuge. The species utilizes the refuge's patchwork of grassland, scrub-shrub, forest, and wetland habitats for courtship, roosting, nesting, and foraging. Male woodcock may be regularly observed performing courtship displays throughout the open fields of the refuge between March and May. Courtship habitats for woodcock are preferably at least 2.9 acres (1.2 hectares) in size and consist of open fields, meadows, pastures or brushland and forest clearings (USFWS 2001c). American woodcock nesting cover is ideally located within 300 feet of the male's courtship habitat (USFWS 2001c). Nesting and brood rearing occur in young, open, second-growth deciduous forests with well-drained soils.

Since 1968, the State of New Jersey has collected data on breeding woodcock populations (peenting [singing] males) shortly after sunset during late April and early May at Great Swamp NWR. The State data has been collected once annually with the exception of 1991 and 1992 when no State data was collected due to a Division of Fish and Wildlife reporting error. In addition to the State data, Great Swamp NWR staff has collected peenting male woodcock data on the refuge since 1983. Both surveys have continued concurrently and are conducted by stopping at set point locations along established routes within the western portion (Management Area) of the refuge.

Table 3-20 below lists every year that the woodcock survey was conducted by either the New Jersey Division of Fish and Wildlife or the FWS along with the average number of peenting woodcocks per stop that each agency reported hearing. The last column quantifies the difference between the State and FWS data as a percentage for each given year. Numbers highlighted in red represent years when FWS average numbers of peenting woodcock were below State findings. Both agencies did not conduct surveys on all

years listed. Discrepancies between State and refuge derived data may be explained in part by differences in the frequency of survey sessions (USFWS 2012j). The NJDFW only conducts their survey once annually. The refuge's survey may include multiple survey sessions within a single season.

The routes of the two surveys differ from each other but cover much of the same general area in the western portions of the refuge. The survey routes currently utilized today by both FWS and NJDFW span much of the managed (mowed and hydroaxed) fields along Pleasant Plains Road, north of White Bridge Road, where the greatest concentrations of peenting woodcock occur. The State survey also includes five stops along White Bridge Road, east of Pleasant Plains Road, to the western end of the Wilderness Area. The refuge routes utilized by FWS between 1983 and 2004 were altered in 2005 to eliminate route portions that do not contain areas regularly utilized by peenting woodcock (USFWS 2012j).

Table 3-20: COMPARISON OF PEENTING WOODCOCK SURVEYS CONDUCTED AT GREAT SWAMP NWR BY USFWS AND NJDEP DIVISION OF FISH AND WILDLIFE						
Year	# of Peenting Total # c		% Difference			
	NJDFW	USFWS	1			
1968	0.10*		-10.00			
1969	0.00*		0.00			
1970	0.40*		-40.00			
1971	0.80		-80.00			
1972	1.10		-110.00			
1973	1.50		-150.00			
1974	1.70		-170.00			
1975	1.10		-110.00			
1976	0.70		-70.00			
1977	0.30*		-30.00			
1978	0.30*		-30.00			
1979	0.40*		-40.00			
1980	0.30*		-30.00			
1981	0.40*		-40.00			
1982	0.20*		-20.00			
1983	0.10*	0.50*	40.00			
1984	0.10*	1.67	156.67			
1985	0.40*	1.25	85.00			
1986	0.00*	0.75	75.00			
1987	0.00*	1.42	141.67			
1988	0.20*	2.21	200.83			
1989	0.20*	1.79	159.17			
1990	0.60	1.56	95.56			
1991		1.67	166.67			

Table 3-20: COMPARISON OF PEENTING WOODCOCK SURVEYS CONDUCTED AT GREAT SWAMP NWR BY USFWS AND NJDEP DIVISION OF FISH AND WILDLIFE						
Year	# of Peenting Total # of	% Difference				
	NJDFW	USFWS				
1992		0.96	95.83			
1993	0.20*	0.79*	59.17			
1994	0.00*	1.11	111.11			
1995	0.30*	2.03	172.78			
1996	0.20*	1.00	80.00			
1997	0.40*	1.42	101.67			
1998	0.10*	0.83*	73.33			
1999	0.20*	0.73*	53.33			
2000	0.10*	0.82*	71.67			
2001	0.20*	0.19*	-0.56			
2002	0.20*	0.28*	7.78			
2003	0.30*	0.17*	-13.33			
2004	0.00*	0.67*	66.67			
2005	0.30*	0.27*	-3.00			
2006	0.60	0.67*	7.00			
2007	0.50	0.87*	37.00			
2008	0.40*	0.36*	-4.00			
2009	0.80	0.36*	-44.00			
2010	0.10*	0.33*	23.00			
2011	0.80	0.76*	-4.00			
2012	1.20	0.44*	-76.00			

### Notes:

The 43 years of annual State data at Great Swamp NWR contains an overall mean of 0.41 peenting woodcock per stop. The range of peenting woodcocks has ranged from 0 to 17 per year. During the period between 1971 and 1976, the State consistently recorded the highest frequency of peenting males per stop. A peak number of 17 (mean of 1.7 peenting woodcock per stop) was recorded in 1974. Until the 2012 season, a mean value greater than one peenting male per stop had not been recorded during State surveys at Great Swamp NWR since 1975 (USFWS 2012j).

U.S. Fish and Wildlife Service data contains a mean value of is 0.93 woodcocks heard per stop during the 30 years of surveying. Since 1983, the number peenting woodcocks has ranged from 0 to 35 during a single survey visit. During the period between 1984 and 1997, the FWS generally recorded the highest

<sup>\*</sup> Indicates below respective means (0.41 for New Jersey Division of Fish and Wildlife and 0.93 for the U.S. Fish and Wildlife Service)

<sup>---</sup> Indicates no survey conducted

frequency of peenting males per stop. With the exception of 1993, all years in this period were above the overall FWS mean of 0.93. The high of 35 peenting woodcocks (mean of 2.12 peenting woodcock per stop) was heard in 1988 (USFWS 2012j).

### 3.6.4 Mammals

Approximately 39 mammalian species have been identified at Great Swamp NWR. Common species include white-tailed deer (*Odocoileus virginianus*), raccoon (*Procyon lotor*), Virginia opossum (*Didelphis virginiana*), striped skunk (*Mephitis mephitis*), masked shrew (*Sorex cinereus*), smoky shrew (*Sorex fumeus*), and starnose mole (*Condylura christata*).

Common rodents and lagomorphs include the Eastern cottontail (*Sylvilagus floridanus*), Eastern chipmunk (*Tamias striatus*), woodchuck (*Marmota monax*), Eastern gray squirrel (*Sciurus carolinensis*), red squirrel (*Sciurus vulgaris*), Southern flying squirrel (*Glaucomys volans*), beaver (*Castor canadensis*), white-footed mouse (*Peromyscus leucopus*), meadow vole (*Microtus pennsylvanicus*), woodland vole (*Microtus pinetorum*), muskrat (*Ondatra zibethicus*), meadow jumping mouse (*Zapus hudsonius*), and woodland jumping mouse (*Napaeozapus insignis*).

Small and medium—sized predatory mustelids common at Great Swamp NWR include river otter (*Lutra canadensis*), mink (*Mustela vison*), and longtail weasel (*Mustela frenata*). Other *Carnivora* predators include coyote (*Canis latrans*), gray fox (*Urocyon cinereoargentueus*), and red fox (*Vulpes vulpes*). Transient black bears (*Ursus americanus*) have also been observed on the refuge.

White-tailed deer (*Odocoileus virginianus*) are common on the refuge and the numbers are managed with an annual hunting program. Harvest data for white-tailed deer has been recorded since the first refuge hunt in 1974. Raccoons (*Procyon lotor*) are also extremely common. Sightings of two locally rare predatory species, the fisher (*Martes pennanti*) and the State-endangered bobcat (*Lynx rufus*), have been reported on the refuge, but have not been confirmed.

Eight bat species, including the federally listed endangered Indiana bat, have been identified at the refuge. Other species of concern identified include Eastern red bat (*Lasiurus borealis*), Eastern small-footed bat, and hoary bat (*Lasiurus cinereus*). In addition to Indiana bat, certain bat species documented at the refuge including Northern long-eared bat, tri-colored bat and the little brown bat may be threatened by white-nose syndrome (see white-nose syndrome discussion in section 3.6.1).

### 3.6.5 Reptiles and Amphibians

The first herptile list for Great Swamp NWR was created in 1967 by J.D. Anderson. Since then, many reptile and amphibian populations have been well documented and studied on the refuge. This includes the inventory and/or study of seven State-listed Threatened, Endangered, or Special Concern species, including the federally listed turtle.

Frog call surveys are regularly conducted in the spring and summer on the refuge. Common species identified include Northern cricket frog (*Acris crepitans*), Northern gray treefrog (*Hyla versicolor*), Northern spring peeper (*Pseudacris crucifer*), green frog (*Lithobates clamitans melanotus*), bull frog (*Lithobates catesbeianus*), and an unnamed species of leopard frog (*Rana sp.*). Frog species less frequently encountered at the refuge include the State-listed Special Concern Fowler's toad (*Anaxyrus fowlerii*), the

American Toad (*Anaxyrus americanus*), New Jersey chorus frog (*Pseudacris triseriata kalmi*), and pickerel frog (*Lithobates palustris*).

As with other similar habitat complexes in northern New Jersey, the redback salamander (*Plethodon cinereus*) is the most common salamander on the refuge. Other less common salamanders include Northern slimy salamander (*Plethodon glutinosus*), the four-toed salamander (*Hemidactylium scutatum*), red-spotted newt (*Notopthalmus viridescens viridescens*), and the Northern dusky salamander (*Desmognathus fuscus*). Although known to occur in the area, the Northern two-lined salamander (*Eurycea bislineata*) was not confirmed on the refuge until its discovery by refuge biologists in June 2009. The refuge also provides important vernal breeding habitat for two obligate vernal breeders: the wood frog (*Lithobates sylvatica*) and the State-endangered blue-spotted salamander. Populations of the blue-spotted salamander, though fairly common on the refuge, are extremely rare in New Jersey.

Great Swamp NWR hosts populations of two threatened and endangered turtle species: the bog turtle and wood turtle. Management efforts to monitor, sustain and expand refuge populations are ongoing for both of these species. Two State-listed Special Concern species, including the box turtle (*Terrapene carolina*) and spotted turtle, remain common at the refuge. Additional species include the snapping turtle (*Chelydra serpentina*), Eastern painted turtle (*Chrysemys picta*), musk turtle (*Sternotherus odoratus*), and Eastern mud turtle (*Kinosternon subrubrum*). Introduced species, such as the red-eared slider (*Trachemys scripta*), red-belly turtle (*Pseudemys rubriventris*), and Eastern river cooter (*Chrysemys concinna*), have also been reported at the refuge.

Great Swamp NWR is host to a variety of common snake species, including Northern water snake (*Nerodia sipedon*), brown snake (*Storeria dekayi*), common garter snake (*Thamnophis sirtalis*), Northern black racer (*Coluber constrictor*), and the Eastern milk snake (*Lampropeltis triangulum*). Species less common at the refuge include Eastern worm snake (*Carphophis amoenus*), black rat snake (*Scotophis alleghaniensis*), smooth green snake (*Opheodrys vernalis*), ringneck snake (*Diadophis punctatus*), and Eastern smooth earth snake (*Virginia valeriae*). One additional State-listed Special Concern species, the Eastern hognose snake (*Heterodon platyrhinos*), was identified during earlier surveys (Anderson 1967-76), but has not been observed on the refuge in recent years.

A comprehensive study of reptiles and amphibians was conducted at the refuge in 1993 to 1994 with a focus on endangered and threatened species (Record 1995). Ongoing studies have been conducted for endangered and threatened turtle habitat and populations, specifically for bog turtles, beginning in 2004 (see section 3.6.1), and wood turtles, beginning in 2006.

The wood turtle study involves the mark and recapture, and radio tracking of individuals throughout the refuge to understand the movements and reproductive success of wood turtles on the refuge. Each year, mature adult, juvenile and hatchling wood turtles are identified



R Allen Simpson

along the open waters and a within a wide variety of vegetated habitats throughout Great Swamp NWR.

Specific habitats utilized at the refuge include stream banks and beds; vegetated riparian habitats; sphagnum bogs and other wetlands; floodplain forests; and successional fields dominated by reed canary grass, goldenrods and shrubs. They are also occasionally found in disturbed and non-habitat areas, such as along roads and around buildings.

The wood turtle population at the refuge is actively reproducing and multiple gravid females are tracked on the refuge each season. The refuge facilitates the development of eggs and has been successful in providing quality nesting mound habitat for the species, which produces multiple clutches of hatchlings annually.

### 3.6.6 Fish

Great Swamp NWR is located within the GSW, which is located within the southern portion of the Upper Passaic River watershed (refer to section 3.1.3). Although a comprehensive inventory of fish species inhabiting the refuge has not been conducted recently; studies of the Lower Passaic-Hackensack River watershed have been conducted. Approximately 39 species of freshwater fish have been reported in or immediately adjacent to Great Swamp NWR within the Passaic-Hackensack River watershed. No anadromous (Clupeids or striped bass) species have been reported within the refuge, as there are significant migratory impediments along major downstream waters (i.e., Great Falls). The refuge is primarily host to a warmwater fishery, with some cold water species existing near the refuge border (i.e., within Primrose Brook). Among the coldwater species identified are the non-native brown trout (*Salmo trutta*) and native brook trout (*Salvelinus fontinalis*).

Two common darter species, the tessellated darter (*Etherostoma olmstedi*) and the Johnny darter (*Etherostoma nigrum*), have been identified within the watershed. Fallfish (*Cyprinella spp. and Notropis spp.*) shiners and blacknose dace (*Rhinichthys atratulus*) are some of the stream fish identified at the refuge. Refuge waters also contain the American brook lamprey (*Lampetra appendix*), banded sunfish (*Enneacanthus obesus*) and bridle shiner (*Notropsis bifrenatus*), all of which will be considered for management in the NJWAP.

A number of larger warmwater predatory species exist within the refuge waters, including chain pickerel (*Esox niger*), largemouth bass (*Micropterus salmoides*), black crappie (*Pomoxis migromaculatus*), and yellow perch (*Perca flavescens*).

A total of seven fish surveys were conducted within the Passaic River (1990), Black Brook (1969), Loantaka Brook (2007) and Primrose Brook (1992/1999) by the New Jersey Division of Fish & Game, Bureau of Freshwater Fisheries. During these surveys, an overall total of 21 species of fish were identified, including longnose dace (*Rhinichthys cataractae*), rainbow trout (*Oncorhynchus mykiss*), and slimy sculpin (*Cottus cognatus*).

Fourteen species of fish were identified within Great Brook and Primrose Brook on the refuge during an electro-shock inventory as part of the *2009 BioBlitz*.

#### 3.6.7 Invertebrates

A complete inventory of invertebrates has not been conducted at the refuge. Certain groups of species, including *Odonata* (dragonflies) and *Lepidoptera* (butterflies and moths), have been recorded more consistently at Great Swamp NWR.

Butterflies have been recorded at the refuge during single-day July counts from 1994 to 2005. Over 45 species of butterflies from 11 families have been identified at the refuge. Families include swallowtails, sulphurs, whites, skippers, hairstreaks, blues, brushfoots, satyrs, and wood nymphs. Common species identified during the surveys include common wood nymph (*Cercyonis pegala*), little wood satyr (*Megisto cymela*), least skipper (*Ancyloxypha numitor*), silver-spotted skipper (*Epargyreus clarus*), little glassywing (*Pompeius verna*), great spangled fritillary (*Speyeria cybele*) and pearl crescent (*Phyciodes tharos*). Some introduced exotic butterflies, including cabbage white (*Pieris rapae*) and European skipper (*Thymelicus lineola*), are among the most common species identified. Rare moths of the genus *Papaipema* have also recently been identified on the refuge.

Aquatic invertebrate studies conducted in 2001 revealed the presence of 26 insect families, 2 amphipod families, mollusks including gastropods and bivalves, ostracods, isopods, acari and annelids. Gastropods (snails) represented the greatest biomass of invertebrates from more than 5,800 invertebrate individuals collected from two sites.

# 3.7 Refuge Visitor Services Program

The primary focus of the Refuge System is to protect wildlife and habitat; however, refuges also provide opportunities to "connect people with nature" by providing unique opportunities for people to learn about and enjoy the natural environment. This section highlights overall visitation data collected over recent years at the refuge.

The USGS study completed in 2011 illustrated that visitors were generally satisfied with their experiences and the facilities available at Great Swamp NWR. According to the study, visitors reported that they participated in a variety of refuge activities over the past 12 months, including wildlife observation (64 percent), bird watching (62 percent), hiking (57 percent), and photography (36 percent). In addition, a comparison of importance and satisfaction ratings for visitor services indicated that visitors were very satisfied with the activities they reported as very important, including wildlife observation, photography, bird watching, and hiking opportunities. In addition, visitors reported that they were very satisfied with informational kiosks, exhibits about the refuge, and wildlife observation structures (Sexton et al. 2012).

### 3.7.1 Visitation

Based on data collected from 2001 through 2010, refuge visitation ranges between approximately 140,000 and 162,000 visitors per year (T. McFadden, USFWS Great Swamp NWR, pers. com. 2009). The most recent visitation information from the refuge is for October 1, 2009 through September 30, 2010. During this time, the refuge reported an estimated 156,500 visitors. Onsite interpretation and nature observation account for the largest proportion of visitor days (65,684).

#### **Visitor Hours**

Great Swamp NWR is open every day from sunrise to sunset. The only current exception is during the 5-day deer hunt. During the deer hunt, the refuge is closed to any visitors who are not authorized to participate in the hunt. The refuge headquarters is open 8:00 a.m. to 4:30 p.m. Monday through Friday excluding Federal holidays. During seasonal bird migration in spring and fall, volunteers staff the WOC from Wednesday through Sunday. Staff and members of the Friends of Great Swamp NWR run the Visitor Center, which includes the "Friends Nature Shop." It is currently open Thursday and Friday from noon to 4:00 p.m. and Saturday and Sunday from 10:00 a.m. to 4:00 p.m. Regular "Second Sunday" programs and

occasional special events, such as the annual Fall Festival, are also scheduled.

# 3.7.2 Priority Public Uses

The Improvement Act identifies six wildlife dependent public uses for national wildlife refuges: hunting, fishing, wildlife observation, photography, environmental education, and interpretation. (Public Law 105-57 1997). The Act further directs that these public uses receive "enhanced consideration over other public uses in planning and management" within the Refuge System when they are determined to be compatible with the refuge purpose(s). In one way or another, five of the six priority public



USFWS/Steve Hillebrand

uses are authorized on Great Swamp NWR. The only priority public use not currently authorized on the refuge is fishing.

### Hunting

Currently, the only hunting authorized on Great Swamp NWR is the annual 5-day deer hunt, which occurs every fall. The annual white-tailed deer firearm hunt has been conducted on the refuge since 1974 to maintain the refuge deer population at or below a level that will not negatively impact wildlife habitat and the integrity of ecological communities, while providing a safe, high quality outdoor experience for hunters (USFWS 2012g). The annual hunt includes a 1-day youth hunt followed shortly thereafter by a 4-day general hunt. Hunting generally follows the New Jersey State guidelines, and detailed regulations and information are included in handouts sent to each of the hunters that purchase hunting permits on the refuge. Regulations are also published in the State's annual hunting digest.

The goals of the refuge's Deer Hunt Program are to: (1) Maintain a white-tailed deer population that allows a diverse and healthy forest understory and assures continuing production of tree seedlings to maintain forest cover in perpetuity; (2) Avoid a truncated buck age class structure and maintain a more natural buck age class distribution; and (3) Provide a safe and high quality outdoor experience for refuge deer hunters (USFWS 2012g). To achieve these goals, harvest strategies and regulations are implemented, evaluated annually, and adjusted when necessary to carry out the objectives of the Program. Program objectives are to: (1) maintain deer at a moderate density of 20 deer per square mile; (2) Maintain a male age class

structure where at least 30 percent of the bucks are greater than or equal to 3 years old; and (3) Implement necessary safety precautions to prevent accidents (USFWS 2012g).

In 2011, 194 hunters, including 13 youth hunters, purchased refuge deer hunting permits. The hunter density was one hunter to 35 acres (USFWS 2012g). According to the Draft Deer Hunting Plan (USFWS 2009a), deer hunting is allowed on approximately 82 percent of the total refuge area with the remaining area designated as Safety Zones. There are 31 parking lots available throughout the refuge to distribute hunters and facilitate access for this public use.

Table 3-21 below illustrates relative trends of seasonal bag limits, number of hunters, number of deer harvested, and total hunt days from 1974 to 2013.

TABLE 3-21: COMPARISON OF HUNT STATISTICS FROM 1974-2013							
Year	Bag Limit	No. Hunters	Deer	Total Hunt			
			Harvested	Days			
1974	1 Deer / Permit	371	127	6			
1975	1 Deer / Permit	329	106	6			
1976	1 Deer / Permit	354	128	6			
1977	1 Deer / Permit	351	106	6			
1978	1 Deer / Permit	350	100	6			
1979	2 Deer / Permit	502	178	10			
1980	2 Deer / Permit	523	148	10			
1981	2 Deer / Permit	543	152	8			
1982	2 Deer / Permit	491	126	7			
1983	2 Deer / Permit	407	116	7			
1984	1 Deer / Day / Permit; 2 Max. (a)	408	144	6			
1985	1 Deer / Day / Permit; 2 Max. (a)	486	150	6			
1986	1 Deer / Day / Permit; 2 Max. (a)	527	179	6			
1987	1 Deer / Day / Permit; 3 Max.	439	149	5			
1988	1 Deer / Day / Permit; 6 Max.	420	143	6			
1989	1 Deer / Day / Permit; 6 Max.	382	153	6			
1990	1 Deer / Day / Permit; 6 Max.	331	164	6			
1991	2 Deer / Day / Permit	420	212	5			
1992	2 Deer / Day / Permit	410	210	5			
1993	2 Deer / Day / Permit	392	214	5			
1994	2 Deer / Day / Permit	404	252	4			
1995	2 Deer / Day / Permit	383	257	4			
1996	2 Deer / Day / Permit	408	152	4			
1997	2 Deer / Day / Permit	322	184	4			
1998	2 Deer / Day / Permit	267	181	4			
1999	2 Antlerless / Day, 1 Buck / Season (b)	283	198	4			
2000	2 Antlerless / Day, 1 Buck / Season (c)	285	215	4			
2001	2 Antlerless / Day, 1 Buck / Season (c)	274	190	4			
2002	Unlimited Antlerless, 1 Buck (c)	264	271	4			
2003	Unlimited Antlerless, 1 Buck (b)	274	178	4			

TABLE 3-21: COMPARISON OF HUNT STATISTICS FROM 1974-2013							
Year	Bag Limit	No. Hunters	Deer Harvested	Total Hunt Days			
2004	Unlimited Antlerless, 1 Buck (b)	275	187	5 (e)			
2005	Unlimited Antlerless, 1 Buck (b)	275	150	5 (e)			
2006	Unlimited Antlerless, 1 Buck (b)	222	102	5 (e)			
2007	2 Antlerless or 1 Antlerless and 1 Buck (d)	186	85	5 (e)			
2008	2 Antlerless or 1 Antlerless and 1 Buck (d)	161	79	5 (e)			
2009	2 Antlerless or 1 Antlerless and 1 Buck (f)	183	113	5 (e)			
2010	2 Antlerless or 1 Antlerless and 1 Buck (f)	230	121	5 (e)			
2011	2 Antlerless or 1 Antlerless and 1 Buck (f)	194	42	5 (e)			
2012	1 Either sex	98	18	3(e)			
2013	1 Either sex	107	37	5(e)			

#### Notes:

- (a) Indicates one bonus deer available if deer is harvested in the Wilderness Area.
- (b) Adult doe must be checked in before buck permit is issued.
- (c) First antlerless deer harvested must be an adult doe to obtain a buck permit.
- (d) First deer must be antlerless.
- (e) Youth hunt on first day.
- (f) First deer antlerless for shotgun and either sex for muzzleloader.

Despite a comparable number of deer hunters to hunts in the recent years (2007 to 2010), the 2011 hunt resulted in the fewest number of harvested deer and the lowest hunter success rate (22 percent) ever recorded on the refuge since the deer hunt began in 1974. The reduced number of deer harvested was attributed to population declines due to the EHD outbreak earlier in the season. As a result, the 2012 hunt program was reevaluated and adjusted to reduce the bag limit to one deer of either sex (USFWS 2012g). The 2013 hunt resulted in the lowest hunter success rate ever recorded (2 percent), with only 3 deer harvested by 107 hunters over the course of the 5 hunt days.

### **Fishing**

Fishing is currently not an authorized activity on Great Swamp NWR and no infrastructure specifically supports fishing access. However, refuge staff have found evidence (i.e., fishing line, lures, and bait) that unauthorized fishing is occurring at certain locations within the refuge. The refuge has sponsored offsite fishing derbies in the past and the Somerset County Park Commission provides fishing opportunities on waters adjacent to the refuge on the Passaic River.

### Wildlife Observation and Photography

Wildlife observation and photography are popular public uses on the refuge and contributed to 174,132 visitor days in 2010. The refuge has established an informal 1.5 mile auto tour along Pleasant Plains Road. The auto tour includes the Bluebird parking area and the Overlook area. The Overlook focuses on an impoundment, and includes two mounted spotting scopes (one is wheelchair accessible), benches, a three-panel kiosk, and a small parking area with six designated parking spaces (including one designated handicap space). The Bluebird parking area has an outdoor restroom, kiosk, bench, and parking for 20 cars. In addition, the refuge Visitor Center provides opportunities to view wildlife associated with the butterfly garden, a nature trail and varied habitats adjacent to the center.

The refuge also has a WOC located off Long Hill Road. This facility includes all-season public restrooms, an eight-paneled kiosk, a seasonally-staffed visitor contact station, one-mile of ADA-compliant boardwalk that ends in two wildlife viewing blinds, and a 0.5 mile stone dust and wood chip trail that ends in a viewing platform. There is also a parking lot for 40 vehicles.

The western portion of the refuge, which includes 3,360 acres, has been designated by Congress as Wilderness. There are about 8.5 miles of primitive hiking trails in this area and off-trail use is allowed. Except for public roads, the remainder of the refuge is usually closed to the public. Friends of Great Swamp NWR offer occasional interpretive walks in the restricted Management Area and the refuge may authorize access through a SUP.

### **Environmental Education**

There are two well-established county environmental education centers (see section 3.3.5) located on either side of the refuge: the Morris County Great Swamp Outdoor Education Center to the east and the Somerset County Environmental Education Center to the west.

Refuge staff participates in 5 to 10 events each year; however, limitations in funding and time have prevented more extensive efforts. The Friends of Great Swamp NWR provide guided walks and are developing a loan library of refuge and wildlife-related materials for area schools such as the "Swamp in a Box" and education needs. Binoculars are also available for loan to educational institutions that visit the refuge. The *Friends* also set up educational displays at local libraries and schools, and represent the refuge at local environmental fairs.

## **Environmental Interpretation**

The refuge provides many opportunities for environmental interpretation. Visitor information is provided at the reception area in refuge headquarters, the Visitor Center, the WOC, and the Overlook and Bluebird Lot on Pleasant Plains Road. The WOC has an eight-paneled kiosk to help orient visitors to the refuge and describes relevant activities, wildlife, and habitats. The Overlook, Bluebird Lot, the WOC, and each of the four wilderness trailheads also have three-paneled kiosks. Refuge staff participate in several outreach events each year; however, limitations in funding and staff availability impeded participation in more events. Refuge staff and members of the *Friends* group are available at the Helen C. Fenske Visitor Center to answer questions and assist visitors. In addition, during certain times of year (e.g., spring and fall bird migration), refuge staff or members of the Friends of Great Swamp NWR are available at the WOC to assist visitors. Members of the *Friends* group also provide guided bird walks and work closely with staff to organize an annual Fall Festival event.

The refuge has two traveling displays for outreach events, one prefabricated refuge exhibit and one folding display that can be customized. The *Friends* group has also worked with refuge staff to develop a slide presentation and has a number of videos available.

### 3.7.3 Authorized Other Public Uses

Some specific non-wildlife public uses have been determined to be compatible with refuge purposes and are authorized with certain restrictions on the refuge. Examples include pedestrian travel (e.g., walking or

hiking, snow-shoeing, cross country skiing) to facilitate priority public uses; recreational berry, fruit, and nut picking; Landowner access to private inholdings; bicycling and Dog Walking and horseback riding on Pleasant Plains Road. For further discussion on these non-wildlife uses, see section 3.3.4, Step-Down Plans, Findings of Appropriateness, and Compatibility Determinations

# 3.8 Cultural, Archaeological, and Historic Resources

## 3.8.1 Introduction and Historic Registers

To assist in developing the CCP for Great Swamp NWR and to ensure compliance with the NHPA, FWS contracted with JMA to complete a detailed updated overview of the cultural resources of the refuge. Building off a previous overview completed in 1978 (Thomas 1978), JMA completed a document describing the current status of known cultural resources (JMA 2010). Unless otherwise cited, the information presented in the cultural resources section has been summarized from this report.

The JMA report (2010) identified 123 cultural resources within the refuge's approved acquisition boundary. According to the report, 100 are within or intersect parcels FWS has acquired interest in or currently owns. The remaining 23 are located within parcels that have not been acquired by FWS at this time. Thirty-two of the identified cultural resources are considered prehistoric sites (i.e., before 1750), 57 are from the historic era (1750 to mid-1900s), three have prehistoric and historic components, and 31 are standing structures. To date, no sites within the acquisition boundary are listed on the National Register of Historic Places (NRHP) or the New Jersey Register of Historic Places. Two sites within the acquisition boundary have been characterized as eligible for listing on the NRHP, one pre-historic site and one standing structure. The pre-historic site (GRS-097P; 28-MR-212) was recommended for eligibility based on a single Munsee-incised ceramic shard of the Late woodland period [1300 Before Current Era (BCE) – European Settlement] (Harris and Ziesing 2010). The structure, Baird Tenant House (GRS-077S), is a rare intact example of a once locally common house type, the East Jersey cottage and was therefore recommended for eligibility (Harris and Ziesing 2010).

### 3.8.2 Onsite History and Resources

## Prehistoric Resources

Analysis of artifacts recovered within and around Great Swamp NWR demonstrates that prehistoric use by people likely began in the Paleo-Indian Period and continued through the Woodland Period (the last prehistoric period). The Paleo-Indians at this time may have hunted such species as mastodon, caribou, and giant beaver in the lower elevations of the swamp, while the women collected berries, roots and bird's eggs (Parrish and Walmsley 1997). Of the 35 prehistoric sites identified, only 7 have had radiocarbon dating. Dates from these artifacts range from between 2576 BCE to 2151 BCE; however, professional analysis of another artifact indicates that people have used the Great Swamp since about 10,000 years ago (about 8,000 BCE). Most of the artifacts recovered are flakes (i.e., knives and points), although other artifacts include pottery and steatite bowls. Because of the agricultural history of the area, it is not surprising that all of the known prehistoric sites have experienced some level of disturbance, primarily from plowing.

Circa 8,000 BCE, the climate began to warm, causing certain species, such as the mastodon, to become extinct and deciduous forests to flourish. These changes resulted in an alteration of the Native American's way of life, including expanding food-gathering techniques to include fishing and gathering of nuts and wild plants. The main time span represented on the refuge is Late Archaic to the Transitional Archaic (4000 BCE to 1000 BCE). Prehistorically, much of the refuge was a combination of peat, swamp, and grasslands. Based on this information, known site locations, and artifacts recovered, researchers believe that Late Archaic and Woodland groups were likely using the area seasonally to exploit available resources (plants and animals) with only transient or semi-permanent camps. Late Archaic sites appear to be located on areas of high ground within the lowlands, while Late Woodland sites appear to be associated with navigable waterways.

Native peoples in the area belonged to the Lenape (or Delaware people), an association of tribal groups connected by shared culture and language. They were known as peace keepers and were often called upon by other tribes to help settle disputes (Delaware Tribe of Indians 2009). The Lenape were divided into three major groups, the Munsee (Wolf clan), Unami (Turtle clan), and Unalachtigo (Turkey clan) (Mauser 2009). Local Native Americans began practicing farming by the Late Woodland Period (900 to 1650) (Parrish and Walmsley 1997). They raised crops such as maize, beans and squash, gathered wild plants, and hunted both for food and to sell fur to European traders (Mauser 2009). Typically, women were in charge of crops and gathering while men were responsible for hunting, fishing, and preparing the fields for planting (Mauser 2009).

As with other Native Americans, the Lenape were forced to move west as European settlers arrived. Over the last 300 plus years, most of the Lenape moved through Pennsylvania, Ohio, and Indiana before dividing into two groups in Illinois (Delaware Tribe of Indians 2009). Both groups eventually settled in Oklahoma, the majority with the Cherokee in Bartlesville and the rest in Anadarko. A third group split off early and moved north through New York, settling in Ontario, Canada where there are currently several settlements. Federally recognized Lenape Tribes from the New Jersey area include the Stockbridge Munsee Community of Wisconsin and the Delaware Nation (from Anadarko, OK) (Small 2009). In May of 2009, the Delaware Tribe of Indians voted in a secretarial election to re-establish its status as an independent federally recognized Tribe (Delaware Tribe of Indians 2010).

# Early European Historic Resources

Circa 1600, the first European settlers arrived in the Great Swamp region. Upon arrival, they encountered the Lenape Indians. The Lenape coexisted with the settlers and often traded furs in exchange for knives, glass beads, scissors and cloth (Parrish and Walmsley 1997). Consequently, the Lenape were decimated by diseases, such as smallpox, cholera, and measles, to which they had no immunity. In addition, they were often forced to sell their land and move west as European establishment increased. The first recorded transaction between the Lenape and Europeans occurred near Great Swamp in 1708. According to the "Old Indian Deed," (dated August 13, 1708), 30,000 acres were purchased by British investors for:

"...ye Summe of thirty pounds of cash, ten stran'd-water blankets, half a barr'l of wine, one barrel of rum, two barrels of sider, three files, one gunboer, one auger, four pistolls, four cutlasses, ten gunnes, one hundred barros of lead, half a barrel of powder, ten white blankets, twenty shirts, and one hundred knives".

European settlement began in the area during the last decade of the 1600s with the Dutch, followed by the English. However, there is no documentation or evidence of European settlement in the Great Swamp area prior to 1708. In fact, Great Swamp remained largely a swamp until the middle of the 18th century. It was heavily wooded by this time, and the land was more valued for its timber than for farming. The desolate nature and rich resources of Great Swamp played an important strategic role during the American Revolution. The Crossroads of the American Revolution Study conducted by the National Park Service and the State of New Jersey recognized it as a truly significant site of the American Revolution (NPS 2002; Harris and Ziesing 2010). During the winters of 1777 and 1779 to 1782, George Washington used the high ground areas immediately around Great Swamp for his camp sites. The Morristown area was chosen by Washington because of its strategic location between New York and Philadelphia and the natural fortifications that surround Morristown including the Watchung Mountains, Long Hill and surrounding swamplands (Harris and Ziesing 2010). The rich natural timber and agricultural resources of the region, including those of Great Swamp, also factored into his decision to utilize the Morristown Area for winter encampments. Timber from the Great Swamp was likely used to make wagon wheel rims and log cabins for the army during the winter campaigns (NPS 2002a; Harris and Ziesing 2010).

As the 19th century approached, local populations expanded and economic demand for agricultural products increased (Momsen 2007). Settlement within the present-day Great Swamp NWR likely began at this time as did the conversion of refuge's western swamplands to agricultural fields. Records suggest that by the mid-1800s, a majority of the lowest elevations in the basin may have been logged. By 1844, farmers were draining the marshlands and began planting crops such as foul meadow hay; however, logging activities resulted in flooding, which lead to crop failure. In a report prepared by the New Jersey State Geologist, dated 1899, "cutting was most severe about 1850, and from 1850 to 1860 was the period of maximum deforestation" (Collins and Anderson 1994). During the late-1800s, Great Swamp's woodlands were further logged in response to the demand for lumber to construct boats for the Morris Canal, railroad ties, and fruit baskets; fuel for mills and iron forges; shingles; and pitch, turpentine, and rosin for shipyards (Cavanaugh 1978). In spite of these intense land pressures during this period, Pleasant Plains remained only known settlement within Great Swamp through the early 1900s.

During the early 1900s, local land use patterns again underwent change, as agricultural land was converted to country or vacation homes and estates for the affluent urban population. This appears to have protected the northern portion of the swamp from being suburbanized. In the 1950s land use was further altered by middle-class expansion and the advent of subdivisions and suburban commuters.

Dumping and asbestos disposal also became an issue in the 1900s. Two landfills were created, a large landfill on the north side near Green Village and a smaller landfill on the southern edge of the refuge. Of the 60 historic sites currently identified, five are thought to date from the 18th century or have 18th century components (all farms), 27 are thought to date from the 19th century (26 farms or farmsteads along roads), the remainder are thought to be from the 20th century.

# **Chapter 4**



USFWS

# **Management Direction and Implementation**

- Introduction
- Formulating the Management Direction
- General Refuge Management
- Refuge Goals, Objectives, and Strategies

# 4.1 Introduction

This chapter begins with a description of the process we used to formulate the management direction for Great Swamp National Wildlife Refuge. Next, we present the management direction for the refuge, including the goals, objectives, and strategies for managing the refuge. The array of management actions described here are those that, in our professional judgment, will best achieve the refuge's purposes, vision, and goals, and best respond to public issues. Unless otherwise noted, refuge staff will implement all actions.

# 4.2 Formulating the Management Direction

The management direction identified below is defined by refuge goals and objectives. As we described in chapter 2, developing refuge goals was one of the first steps in our planning process. We developed goals that are broad, descriptive statements of our desired future condition for refuge resources. By design, the goals are less quantitative, and more prescriptive, in defining management targets. Goals also articulate the principal elements of refuge's purposes, vision statement, and provide a foundation for developing specific management objectives and strategies.

Objectives are incremental steps toward achieving the relevant goal. Objectives form the basis for strategies, monitoring refuge accomplishments, and evaluating the success in meeting our goals. The FWS guidance in "Writing Refuge Management Goals and Objectives: A Handbook" (USFWS 2004b) recommends that objectives be "SMART" by possessing five key properties: (1) Specific; (2) Measurable; (3) Achievable; (4) Results-oriented; and (5) Time-fixed. A rationale accompanies each objective to explain its context and importance.

Strategies are specific actions, tools, techniques, or a combination thereof that we may use to achieve a specific objective. The list of strategies supporting each objective is the series of actions to be implemented and evaluated.



**USFWS** 

# 4.3 General Refuge Management

There are some actions we will take over the next 15 years that are required by law or policy, or; they may be administrative actions that do not necessarily require public review, but we want to highlight them in this public document. They may also be actions that we believe are critical to achieving the refuge's purpose, vision, and goals.

All of the following actions, which we discuss in more detail below, are current practices that will continue:

Use an adaptive management approach, including strategic habitat conservation, where appropriate.

## Great Swamp National Wildlife Refuge Comprehensive Conservation Plan

- Construct additional facilities to improve administrative infrastructure.
- Control pest plants and animals.
- Monitor and abate diseases affecting wildlife health.
- Facilitate or conduct biological research and investigations.
- Address climate change.
- Issue special use permits.
- Protect cultural resources.
- Complete findings of appropriate use and compatibility determinations, as necessary.
- Provide refuge staffing and administration.
- Complete refuge step-down plans.
- Improve inventory and monitoring programs by maintaining an organized data management system.

## 4.3.1 Developing Refuge Step-Down Plans

The FWS planning policy identifies 25 step-down plans that may be applicable on any given refuge. We have identified and prioritized the plans below as the most relevant to this planning process. These plans will be modified and updated as new information becomes available. Completion of these plans supports all five refuge goals.

Refuge Goals, Objectives and Strategies require the completion of these step-down management plans, as described below:

- an HMP, immediately following CCP approval
- a Wilderness Stewardship Plan, within 2 years of CCP approval
- a VSP, within 2 years of CCP approval
- an FMP, within 5 years of CCP approval
- Hazardous Waste Site Operation and Maintenance Plan, within 5 years of CCP approval
- Hunting Plan, within 2 years of CCP approval
- Population Management Plan, within 10 years of CCP approval
- Law Enforcement Plan, within 5 years of CCP approval

CCP objectives will be used to write refuge step-down plans. Each of the step-down plans will contain specific strategies and implementation schedules for achieving refuge goals and objectives identified in the CCP. Some plans require annual revisions, while others require revision every 5 to 10 years. In addition, some plans may require additional NEPA analysis, public involvement, and compatibility determinations before they can be implemented.

## Habitat Management Plan

An HMP will define management areas, treatment units, treatment types or methods, management actions, and success measurement over the next 15 years. An HMP is the first step in achieving the objectives of goals 1, 2, and 3. For example, the HMP will incorporate the CCP habitat objectives developed herein and will also identify more precise descriptions of the locations of the actions and strategies that will be implemented over the 15-year time frame of the CCP. The HMP will also address prescribed burning as a management tool. In this CCP, the goals, objectives, and list of strategies under each objective identify how we intend to manage habitats on the refuge. Both the CCP and HMP are based on current resource information, published research, and our own field experiences. Our methods, timing, and techniques will be updated as new, credible information becomes available based upon the principles of adaptive management. To facilitate our management, we will regularly maintain our GIS database, documenting any major vegetation changes on at least a 3-year basis.

## Wilderness Stewardship Plan (WSP)

A WSP guides the preservation, stewardship, and use of a particular wilderness area. A WSP is a step-down management plan (602 FW 1.6, 602 FW 4, and 610 FW 3) that provides detailed strategies and implementation schedules for meeting the broader wilderness goals and objectives identified in this CCP. The WSP will provide specific, measurable stewardship strategies, as well as indicators, standards, conditions, or thresholds that define adverse impacts on wilderness character and values. The WSP will describe stewardship actions that will be implemented to preserve wilderness character and reduce or prevent adverse impacts to the wilderness area. Lastly, the WSP will describe new and continued monitoring and research needs, appropriate and compatible uses and associated determinations, and Minimum Requirement Analyses (MRAs) for refuge management activities and commercial services. A WSP for the refuge will be necessary in achieving the objectives of goals 1, 3, 4, and 5. The WSP will be updated, as necessary.

## Visitor Services Plan

A VSP is a step-down management plan that documents approved recreational activities, identifies the structure of the visitor services program, and discusses operational limitations, biological constraints, and partnership opportunities. A VSP will guide visitor services and ensure recreational uses are compatible with the Refuge System mission and the purposes of the refuge. The plan will set goals, determine measurable objectives, identify strategies, and establish evaluation criteria for all visitor services. A VSP for the refuge will be needed in order to accomplish the objectives of goals 4 and 5.

## Fire Management Plan

An FMP enables the refuge to consider a full range of appropriate fire suppression strategies and to conduct prescribed fires. An FMP defines a program to manage wildland fires and assures that wildland fire management goals and components are coordinated. The Department and FWS require that every area with burnable vegetation have an approved FMP. The goal of wildland fire management is to plan and make decisions that help accomplish the mission of the Refuge System. Without a FMP, prescribed fires cannot be conducted and only wildfire suppression strategies may be implemented. Prescribed fire will be included in the HMP since it will be used as a habitat management tool. The FMP will identify and integrate all wildland fire management and related activities within the context of this approved CCP. The FMP will be reviewed and/or revised at a minimum of 5-year intervals, or when significant changes are proposed, such as if major land use changes occur adjacent to refuge lands (621 FW 2.3C-4).

## Hazardous Waste Site Operation and Maintenance (O&M) Plans

A Hazardous Waste Site O&M Plan documents the FWS approach for maintaining the integrity and

monitoring the effectiveness of the remedial actions that have been implemented at contaminated sites on the refuge. O&M plans have been developed and implemented for the two major remediated sites on the Refuge (OU 3 and Harding Landfill). OU3 remediation was performed by FWS pursuant to the Comprehensive Environmental Response, Compensation, and Liability Act (CERCLA) process and was completed in 1998. The 6-acre site was removed from EPA's NPL in 2010. The 1-acre Harding Landfill remediation was completed in 2001 pursuant to a presumptive remedy agreement with EPA and NJDEP. Both O&M plans have provisions for 5-year reviews at which time they can be modified to address changing



USFWS

conditions. The Refuge Contaminants Biologist is responsible for implementing both plans, evaluating their effectiveness and making changes as necessary. Currently, both plans involve quarterly inspections, annual collection and analysis of groundwater, surface water and sediment samples, and maintenance of native grass cover.

The third major contaminated site on the Refuge is the Rolling Knolls Landfill. This site is currently in the CERCLA remedial investigation phase. The work is being performed by private parties under EPA oversight. Approximately 40 acres of the more than 200-acre landfill is within the refuge boundary on the east side of the refuge within the Wilderness area. Therefore, once remediation is completed, an O&M plan will be developed by the responsible parties and approved by EPA. FWS will have opportunity to review and comment on the plan. It will not be the responsibility of the Refuge to perform any O&M activities. However, all O&M reports and data will be reviewed by the Contaminants Biologist in coordination with EPA.

An additional minor site requiring O&M is the former Bardy Field. The former agricultural site was remediated under a plan approved by FWS and NJDEP, prior to purchase by FWS. O&M consists of visual inspections by the Refuge Contaminants Biologist and periodic mowing of approximately 20 acres to maintain a grass cover and prevent establishment of woody vegetation.

## **Hunting Plan**

The purpose of the Hunting Plan is to establish guidelines for hunting that will provide the public with a quality wildlife-dependent recreational experience, an opportunity to use a renewable resource, and the ability to maintain wildlife populations at levels compatible with refuge habitat. Although a Deer Hunting Plan currently exists in draft form, a Hunting Plan will be developed that will also include wild turkey. The Hunting Plan will describe the species covered by the plan; the objectives of refuge hunts; compatibility and conformance with refuge purposes; measures taken to avoid conflicts with other management objectives (i.e., biological, public use, and administrative); conduct of the hunt; procedures for consultation and coordination with others; hunter requirements and regulations; data collection and monitoring; and funding and staffing requirements to conduct the hunts. The hunting program will be reviewed and updated annually by refuge staff. Refer to chapter 3, section 3.7.2, Priority Public Uses, Hunting for additional information.

#### Law Enforcement Plan

A Law Enforcement Plan describes the refuge's policies, rules and regulations, and standard operation procedures for the law enforcement program.

## 4.3.2 Refuge Staffing and Administration

In 2007, our Regional Directorate completed the "Strategic Workforce Plan for National Wildlife Refuge System in Region 5" (Phase 2; January 16, 2007) to support a new base budget approach. Its goal is a maximum of 75 percent of a refuge station budget to cover salaries and fixed costs, while the remaining 25 percent or more would be operating and maintenance funds. Our strategy is to improve the capability of each refuge manager to do the highest priority work, and not to have most of a refuge budget tied up in inflexible fixed costs. This strategy was successful for a few fiscal years; however, we have since experienced a level or declining budget environment, which has limited flexibility in managing financial resources and reduced the level of permanent staffing. A new round of workforce planning began in 2013 in response to the sequester and anticipated future budget reductions.

## 4.3.3 Appropriateness and Compatibility Determination

The requirements for appropriateness and compatibility determinations are described in chapter 1. Appendix C includes appropriateness findings and compatibility determinations to support the activities identified as our management direction. Only those activities that we have determined to be compatible and meet or facilitate refuge purpose, goals, and objectives will be allowed. (603 FW 2) (USFWS 2000d).

When the FWS acquires land within the current acquisition boundary in full, fee-simple ownership, we will consider public access and compatible public recreation, and other refuge uses, consistent with what is currently permitted or proposed, on existing refuge lands. All tracts of land considered for acquisition are reviewed for compatible priority public uses, which may get incorporated into the management of the

parcel. In addition, all parcels are acquired under the primary purposes of the refuge. Any potential conflicts are researched and resolved by a Department Solicitor prior to acquisition. When a conservation easement, or a partial interest, is purchased, the FWS objective is to obtain all rights determined necessary to ensure protection of the federal trust resources of that parcel. At a minimum, the purchase would include development rights; however, we may also seek to obtain the rights to manage habitats, and/or to manage public use and access, if the seller is willing and we have funding available.

## 4.3.4 Wildlife-Dependent Recreational Program

In 2006, wildlife observation, photography, and environmental interpretation were identified by the Regional Office as the refuge's lead areas of emphasis (USFWS 2009c). This determination was made based on careful consideration of our natural resources, existing staff, operational funds, existing and potential facilities, and which programs we would be most effective in providing "quality" opportunities for visitors.

The Policy Analysis and Science Assistance (PASA) Branch of the USGS, in cooperation with the FWS,



**USFWS** 

has been a conducting a study of refuge visitation that provides useful data at the national, regional, and field station levels. This survey effort allows for a better understanding of visitors' recreational, educational and informational experiences, and measures satisfaction with current services, access, and facilities. USGS conducted a visitor survey at the refuge in fall 2010 and spring 2011. While all priority public uses are important, wildlife observation and environmental interpretation will receive greater emphasis as the refuge prioritizes resources for visitor services in this draft CCP/EA. As always, we look to our partners, friends, and/or other volunteers to help develop and assist with the refuge's public use programs.

## 4.3.5 Refuge Operating Hours

Refuge lands that are open to the public are open for visitation 7 days a week, year round, from sunrise to sunset. The entire refuge is closed to the public from sunset to sunrise to ensure visitor safety and to protect refuge facilities and resources. The refuge headquarters, located at 241 Pleasant Plains Road, is open from 8:00 a.m. to 4:30 p.m., Monday through Friday. The WOC is open from sunrise to sunset and is staffed by volunteers on certain weekdays and most weekends during spring and fall.

The Helen C. Fenske Visitor Center (Visitor Center), located at 32 Pleasant Plains Road, is open from 12:00 p.m. to 4:00 p.m. on Thursdays and Fridays, and 10:00 a.m. through 4:00 p.m. on Saturdays and Sundays. The Visitor Center also contains the Friends of Great Swamp NWR Nature Shop. North Gate on Pleasant Plains Road opens 30 minutes before and closes 30 minutes after Visitor Center hours to allow travel between the Visitor Center and other refuge facilities. South Gate opens at sunrise and closes 15 minutes before sunset daily.

The refuge manager has the authority to issue a SUP to authorize access outside of these timeframes. For example, researchers may be permitted access at different times, if necessary, for successful completion of a research project.

## 4.3.6 Reserved Rights

While purchasing land to complete the refuge boundary, the FWS has acquired land with reserved rights, rights-of-way, leases, and other agreements. Most include rights-of-way to run power transmission lines and gas pipelines across the refuge to serve commercial and residential interests. Other types of agreements listed in realty files include flooding and drainage rights, riparian rights, and access rights. There are also 13 life estates currently listed in realty files for land owned by the refuge. A life-use reservation is established when a landowner chooses to sell land to the FWS in fee simple, while retaining the right to occupy an existing residence. As the name implies, life- estates apply to the seller's lifetime or to a specific number of years. After the appraisal is approved and before making an offer, the FWS discounts from the appraised value of the buildings and land the value of life use, based on the age of the owner and the term of the life estate. The occupant is responsible for the upkeep on the reserved premises (USFWS 2011b).

The refuge will follow policy guidance when any of these reserved rights are exercised. Specifically, the refuge will follow 50 C.F.R. 29.21-8 for electric power transmission line rights-of-way and 50 CFR 29.21-9 for rights-of-way for pipelines for the transportation of oil, natural gas, synthetic liquid, or gaseous fuels, or any refined product produced there from. The refuge will also ensure compliance under the refuge compatibility policy (603 FW 2) and BIDEH policy (601 FW 3). Depending on the location, nature and extent of disturbance required to exercise reserved rights on refuge lands, other laws may apply. In general, the refuge will coordinate with all private parties exercising their rights to ensure the protection of refuge resources. The refuge will issue SUPs, as necessary, to manage these uses and to ensure that impacts to refuge resources are minimized to the greatest extent practicable.

## 4.3.7 Additional Office Space

With the addition of the Helen C. Fenske Visitor Center, refuge staff are now housed in three different buildings, which incurs additional costs associated with utilities and maintenance. In addition, the FWS is currently assessing the viability of collocating multiple offices onto FWS managed lands. There is potential to provide office space at the refuge for employees of the Office of Law Enforcement or Ecological Services. The current Visitor Center plans include the addition of a multi-use wing. The refuge will pursue the potential for the design and funding of additional office space to house all of the refuge staff and additional FWS staff in one structure. The refuge will comply with all wetlands laws and regulations for such an addition. Under this scenario, the existing pole barn that is located behind the Visitor Center would be converted to additional maintenance, visitor services program, and/or storage space.

## 4.3.8 Community Relations

Knowing that public lands cannot survive without the constituency that supports them, the refuge will continue to uphold and build relationships that promote sound stewardship through partnerships developed in the communities we serve. The refuge will continue to work with community organizations, such as the GSWA, attend township meetings, and participate in other venues. Refuge staff will maintain an ongoing dialogue with our congressional delegation, the State of New Jersey, the Somerset and Morris County

Commissions, local elected officials, the business community, and refuge neighbors. We will foster a spirit of cooperation with all of our stakeholders and be transparent in our management of lands entrusted to us by the American people.

#### 4.3.9 Cultural Resources

As a Federal land management agency, we are entrusted with protecting historic structures and archaeological sites on refuge land, which are eligible for or listed on the National Register of Historic Places. The FWS archaeologists in the Regional Office keep an inventory of known sites and structures and ensure that we consider them in planning new ground disturbing or structure altering changes to the refuge. We consult with the New Jersey Historic Preservation Office (SHPO) concerning projects that might affect sites and structures, and conduct archaeological or architectural surveys, when needed. Projects can usually be redesigned to avoid affecting National Register eligible sites or structures. These activities will ensure we comply with Section 106 of the NHPA. That compliance may require any or all of the following: a State Historic Preservation Records survey, literature survey, or field survey.

## 4.3.10 Land Acquisition

The refuge currently comprises 7,768 acres of wildlife habitat. The refuge has an approved acquisition boundary that would allow for the refuge to expand to 9,429 acres. We will continue to pursue acquisition from willing sellers of the 1,661 acres that remain in private ownership within the refuge's approved acquisition boundary. The tracts identified for acquisition include a variety of habitat types, along with residential, commercial, and agricultural land (including nurseries and greenhouses). In the past, lands that the refuge acquired that were disturbed or developed have been restored to natural habitat conditions. Other lands within the approved acquisition boundary include land that is owned by a Natural Lands Trust and four Farmland Preservation properties (map 2-3). Other lands adjacent to the refuge include the Fairmont Country Club, a portion of which is located within the eastern portion of the approved acquisition boundary. The former Rolling Knolls Landfill is located adjacent to the northeast boundary of the refuge. Approximately 40 acres of the former landfill is owned by the refuge and situated within the Wilderness Area (refer to the Chemical Contaminants discussion chapter 3, section 3.1.4, for further information).

In general, the refuge acquires additional tracts of land through monetary purchases, land donations, and in rare circumstances, land exchanges. Our preference would be to acquire new lands in fee simple since that method ensures maximum management control and flexibility; however, the acquisition method would also take into consideration the needs and desires of the present landowner. As we continue to acquire new lands, we will manage them in accordance with CCP goals, objectives, and strategies.

As land is considered for acquisition by FWS, the habitat types, habitat connectivity, and associated wildlife populations and plant community values are factored into the FWS decisions about priorities. Once land is acquired, we would determine future management of the site based on the particular habitat type that it contains in relation to the habitat types on adjacent lands. For example, new land acquisitions that contain pasture may be considered for continued grassland management for grassland obligate bird species if there are at least 50 acres of habitat within the newly acquired property or the land is contiguous with existing refuge lands currently being managed for grassland. Lands that contain wetland habitat would be protected and we would consider increasing the adjacent transition area (or buffer) to improve riparian corridors, prevent soil erosion, and reduce habitat fragmentation. We would consider managing land that contains forest edge habitat for successional forest management to provide young, dense vegetation for

early successional priority bird species. Alternatively, forested habitat that is contiguous with stands of forest on existing refuge lands may be protected and managed to improve forest interior breeding bird habitat or to maintain movement corridors between the refuge and other protected lands in the watershed.

## 4.3.11 Land Conservation Partnerships

We will continue participation in land conservation partnerships and plan to increase partnerships with the goal of permanently protecting and sustaining federal trust resources and other unique natural resources of the refuge. An important component of this goal is to improve connectivity between conservation tracts to increase habitat patch size and reduce fragmentation. Existing and potential partners include other federal agencies, state agencies, private conservation organizations, local communities, educational institutions, private businesses, and private landowners.

## 4.3.12 Youth Conservation Corps

The Youth Conservation Corps (YCC) Act of 1970 (16 U.S.C. 1701-1706, 84 Stat. 794) establishes permanent programs within the Departments of the Interior and Agriculture for young men and women between the ages of 15 and 18 to perform specific tasks on lands and waters administered under the jurisdiction of these Secretaries (USFWS 2010e). Within the FWS, YCC participants perform various tasks on national wildlife refuges, national fish hatcheries, research stations, and other facilities (USFWS 2011c). The YCC programs are conducted for 8 to 10 weeks during the summer, most of which is spent outdoors. All participants are expected to gain an appreciation and understanding of the environment and America's conservation heritage equal to one full academic year of study (USFWS 2010e).

The refuge formerly participated in the YCC program, which generally consisted of a crew of 6 to 24 persons and one crew leader for every six enrollees. In the past, YCC crews accomplished many important tasks in support of our biological programs, visitor services programs, and maintenance needs. We plan to re-establish the YCC program as a tool for targeted outreach and recruitment of urban and minority youths.

#### 4.3.13 National Natural Landmark

The National Natural Landmarks (NNL) Program was established by the Secretary of the Interior in 1962 under the authority of the Historic Sites Act of 1935 (16 U.S.C. 461 *et seq.*) to identify and encourage the preservation of geological and biological features that were determined to represent nationally significant examples of the Nation's natural heritage (NPS 2009). NNL are selected for their outstanding condition, illustrative value, rarity, diversity, or value to science and education (NPS 2008). The NNL Program has involved private, municipal, state, and federal landowners. Participation in the program is voluntary.

A portion of Great Swamp NWR was designated as a Registered NNL in 1966. The Great Swamp NNL currently consists of 3,852 acres, all of which is located on the refuge and primarily in the Wilderness Area. The refuge was chosen for the registry as an "exceptional example of the natural history of the United States" (USFWS 1987). The designation recognizes Great Swamp's unique blend of unspoiled forest, swamp, and marshland that provides habitat for a variety of wildlife species (NPS 2009). Refuge management actions will uphold the founding purposes for the establishment of the NNL and the refuge will work with the NPS to further the purposes of the NNL in keeping with the purposes of the refuge and the mission of the FWS. For additional information on the National Natural Landmark Program, please visit <a href="http://www.nature.nps.gov/nnl">http://www.nature.nps.gov/nnl</a>.

## 4.3.14 Invasive Species

The Refuge System has identified management to control the establishment and spread of invasive plants as a national priority.

The objective is to ensure no new non-native plant species become established on the refuge and to control or eliminate the spread of those species that already exist. To the extent possible, invasive species will be eradicated. A variety of control methods, including chemical, biological and mechanical control methods, will be used to maximize treatment effectiveness while minimizing risks following the FWS Integrated Pest Management (IPM) approach to controlling invasive species (569 FW 1).

Within the historically disturbed and early successional forested areas, species such as garlic mustard, wineberry, Japanese honeysuckle, multiflora rose (*Rosa multiflora*), tree-of-heaven, Japanese stiltgrass and long-bristled smartweed may be observed. Certain species, such as reed canary grass, purple loosestrife and common reed, are highly capable of creating monotypic cultures and are most common in heavily manipulated wetland areas and along utility rights-of-way. Beginning in 1995, 500,000 *Galerucella* beetles were released, resulting in a significant reduction in purple loosestrife by 2005. Invasive plant species that have been documented nearby but not on the refuge include sycamore maple (*Acer pseudoplatanus*), poison hemlock (*Conium maculatum*), common water hyacinth (*Eichhornia crassipes*), and cutleaf blackberry (*Rubus laciniatus*), among others.

In conjunction with the HMP, we will develop a list of species of greatest concern on the refuge, identify priority areas, and establish monitoring and treatment strategies (see section 3.5.4 and table 3-17 for a list of species and existing treatment strategies). In addition, refuge staff will refer to the National Wildlife Refuge System Invasive Species Management Strategy, dated May 2003, for additional tools, processes, and strategies. The 2003 report is complemented by a technical report issued in May 2004 by USGS and others, entitled "The Invasive Species Survey: A Report on the Invasion of the National Wildlife Refuge System" (Simonson et al. 2004). These reports together give both a status review and a management strategy for combating invasive species. In addition, we will remain current with FWS policy revisions currently being reworked to facilitate implementation. Other strategies will include:

- Institute proper care of all refuge equipment to avoid introduction or transport of invasive plants.
- Require researchers on the refuge to take steps to prevent the transportation of terrestrial invasives, aquatic invasives, and pathogens.
- Work with state and federal agencies to prevent introduction of invasive species and prioritize efforts.
- Implement outreach and education programs, including signage, where appropriate, and actively support state initiatives on this topic.
- Work with partners, such as local greenhouses and landscaping companies, to educate the public about the ecological problems caused by invasive plants and to promote the sale of native plant alternatives.

Implementing this program supports refuge goals 1, 2, and 3 relating to the conservation of all wetland, upland and aquatic habitats, as well as goal 4 relating to outreach and environmental education.

## 4.3.15 Monitoring and Abatement of Wildlife and Plant Diseases

The FWS Manual chapter on Disease Prevention and Control (701 FW 7) is not yet published. In the meantime, we derive guidance on this topic from existing refuge plans and specific directives from the FWS Director. We will conform to these plans and any specific directives when monitoring and abating wildlife and plant diseases.

#### Avian Diseases

## Avian Influenza

Avian influenza A viruses occur naturally among birds worldwide, which includes many different strains of the virus (NJDEP 2007c). Avian influenza is very contagious among birds and some of these viruses are capable of making certain domesticated species, especially chickens, turkeys and ducks very sick and die (CDC 2010). The strains are classified as "low pathogenic" or "high pathogenic," which refer to the potential for the viruses to kill poultry, not infect humans. The "low pathogenic" strain may go undetected and usually causes only mild symptoms, such as a drop in egg production or ruffled feathers (CDC 2010). The rate of low pathogenic viruses in waterfowl typically peaks in late summer and early fall (NJDEP 2007c). The highly pathogenic form spreads very rapidly through flocks of poultry, affects multiple internal organs, and has a mortality rate that can reach 90-100 percent, often within 48 hours (CDC 2010).

The strain that has been receiving considerable attention worldwide is the highly pathogenic Eurasian form, known as H5N1. H5N1 is a very deadly strain of virus for chickens and other domestic birds. Although H5N1 has not yet been detected in North America, there is some concern that wild birds may spread the virus into North America during migration (NJDEP 2007c). The refuge monitored waterfowl for the highly pathogenic strain of avian influenza during the summer of 2009. Results were negative. Monitoring will continue as the threat dictates.

#### West Nile Virus (WNV)

WNV was first documented in the Western Hemisphere during a 1999 outbreak in the New York City metropolitan area. By 2003, WNV was documented in 46 states and caused illness to more than 9,800 people (USGS 2011c). Infectious mosquitoes carry WNV in their salivary glands and infect susceptible bird species during feeding. Infected birds containing high levels of WNV in their blood act as reservoir hosts, infecting other mosquitoes (USGS 2011c). WNV is only transmitted to humans and other animals through the bite of an infected mosquito. WNV has been detected in dead birds of at least 326 species (CDC 2009a). Although birds, particularly crows and jays, infected with WNV can die or become ill, most infected birds do survive (CDC 2009b). In 2011, 42 dead bird infections were documented in New Jersey, nine of which were in Morris County. Dead bird infections were documented from late July through mid-October (USGS 2011d). Seven human disease cases were documented in New Jersey in



Pamela Wells

2011, one case each occurring in the Counties of Atlantic, Hudson, Mercer, Middlesex, Morris, Ocean, and Union (USGS 2011e).

## Migratory Bird Disease Contingency Plan

The 2003 Migratory Bird Disease Contingency Plan was developed to provide techniques and strategies to minimize the effects of contagious disease in migratory birds. The primary goals of the plan are to (1) prevent the establishment of new or exotic bird diseases; (2) reduce bird mortality to disease; (3) diminish disease impacts; and (4) reduce spread of contagious disease (USFWS 2003c). Reducing spread and diminishing impacts may be accomplished through partial or entire emergency closure of refuge or water level manipulation, as needed, to either concentrate or disperse birds. The ESA must be considered when reducing disease impacts to minimize or eliminate negative impacts on endangered or threatened species or their habitats.

#### Other Diseases

#### White Nose Syndrome

As discussed in chapters 1 and 3, the first documented case of WNS was reported near Albany, New York in the winter of 2006-2007. WNS is characterized by the colonization of a psychrophilic, or "cold-loving," fungus on the muzzle, ears, and flight membranes of hibernating bats (Blehert, et al. 2008); however, the presence of the fungus is typically only observable on approximately half of bats affected. The fungus has been identified as *Pseudogymnoascus* (formerly *Geomyces*) *destructans*. Affected bats may exhibit low body weights and abnormal behaviors, including early emergence from hibernation and movement to colder areas of caves. WNS quickly spread to hibernacula of several other New England states the following winter. In 2008 to 2009, the syndrome spread as far south as Virginia and included the states of New Jersey and Pennsylvania (USFWS 2010c). Since it was first documented, WNS has been confirmed in 25 states and 5 Canadian provinces, and is expected to continue spreading. WNS has been detected in states as far west as Arkansas and Missouri (USFWS et al. 2014).

In 2009, WNS was confirmed in five hibernacula in New Jersey, including Hibernia mine, both Mount Hope mines, and Upper and Lower Copper mines (NJDEP 2009a). Data suggests that at least some of the refuge's Indiana bats winter in Hibernia and Mount Hope mines (Kitchell 2011). A majority of the bats hibernating in Hibernia mine are little brown bats, with lesser amounts of Indiana bats and Northern longeared bats (Valent 2011). Visual signs of the fungus and behavioral changes were observed in Hibernia mine in January 2009 and mortality was evident in March and April 2009 (Valent 2011). In February 2010, NJDFW estimated 93 percent mortality in Hibernia mine (Valent 2011). The presence of WNS in New Jersey has resulted in at least a 50 percent decline in *Myotis* species (Valent 2011).

WNS has caused the death of more than 5.5 million bats in eastern North America since it was identified in the winter of 2006 to 2007 (USFWS 2014). In some hibernacula (caves or mines where bats hibernate in winter), approximately 90 to 100 percent of bats are dying (USFWS 2010c). More than half of the 45 bat species living in the United States rely on hibernation for winter survival. Eleven cave-hibernating bats, including four endangered species and subspecies, are already affected by or are potentially at risk from WNS. The majority of bats dying in the Northeast have been little brown bats; however, WNS has also affected tri-colored, Northern long-eared, big brown, Eastern small footed, and Indiana bats (USFWS 2010c). For additional information on WNS, see chapters 1 and 3.

## **Amphibian Chytrid Fungus**

The amphibian chytrid fungus, *Batrachochytrium dendrobatidis* or *Bd*, is a rapidly emerging pathogen that is linked to global declines in amphibian populations (Kolby et al. 2009). *Bd* has been severely impacting amphibian populations worldwide as animals become infected with a disease known as chytridomycosis (USFWS 2010c; Borrell 2009; AARK 2011). The disease attacks the skin of the amphibian and makes trans-dermal respiration difficult. This disease also attacks neurological systems and impacts behavior. As Great Swamp NWR is home to a diverse group of New Jersey amphibians, this fungal infection has the potential to have serious implications for the ecology of the refuge. *Bd* has been identified in New Jersey (NJDEP 2011b) and the ENSP is currently testing amphibians throughout New Jersey, including Great Swamp NWR, for disease presence. ENSP has documented the disease in New Jersey.

## Chronic Wasting Disease (CWD) and CWD Surveillance and Contingency Plan

CWD is a transmissible spongiform encephalopathy occurring in North American cervids (members of the deer family), including white-tailed deer, mule deer, elk, and moose (USGS 2007). The disease is not known to infect livestock or humans at this time (USGS 2011a). CWD belongs to a group of rare, fatal and transmissible diseases of the central nervous system. Infected animals display progressive weight loss, as well as behavioral changes, including decreased social interaction, loss of awareness, and loss of fear of humans. Diseased animals may also exhibit increased drinking, urination, and excessive salivation (USGS 2007). Since it was first observed in 1967 in a captive deer facility in Colorado, the disease has been documented in free-ranging populations in 15 states and 2 Canadian providences (USGS 2011b).

Since 1998, the NJDEP Division of Fish and Wildlife, in conjunction with others, has conducted annual CWD surveys by collecting tissue samples from deer taken during the State's hunting season. To date, all samples collected have tested negative for the disease (NJDEP 2005b; NJDEP 2006; Stanko 2011 personal communication). The statistical analysis of these findings indicate that if CWD was present it would be in less than one-half to one percent of the State's adult herd (NJDEP 2005a).

The 2008 CWD Surveillance and Contingency Plan provides Great Swamp NWR with guidelines for management actions to proactively reduce the risk or impact of CWD on station resources, conduct surveillance, and respond to CWD presence should the disease be detected on or near refuge land (USFWS 2008e). This plan places high priority on coordinating actions and sharing resources with other state and federal agencies.

## Epizootic Hemorrhagic Disease (EHD)

EHD is a common viral disease in deer that is contracted from the bite of a species of midge known as *Culiocoides sonorensis*. EHD is typically localized and does not spread from deer to deer. It cannot be transmitted to humans and although livestock can be infected, the disease is relatively benign in livestock. New Jersey has documented occasional, localized outbreaks of EHD in various parts of the State for more than 50 years. EHD was reported in Salem County in 2010 and in East Amwell Township (Hunterdon County), Hopewell Township (Mercer County) and Hillsborough (Somerset County) in 2011 (NJDEP 2011d). EHD outbreaks were confirmed at the refuge in circa late 1950s, 2007, and 2011. The 2011 outbreak was severe and resulted in notable declines in the refuge's deer population (refer to chapter 3).

Infected deer initially lose their appetite and fear of humans, then grow progressively weaker and often salivate excessively. As the disease progresses, the infected deer breathe heavily and develop a fever, often causing the deer to go to water. Eight to 36 hours after the onset of observable signs, the infected

deer pass into a shock-like state, become prostrate and die. Deer typically die within 5 to 10 days of infection (NJDEP 2011d).

#### Rabies

Rabies is a preventable, viral disease of mammals, including humans. The virus is found in the saliva of a rabid animal and is transmitted by a bite, or possibly by saliva contamination of an open cut or mucus membranes (i.e., nose, eyes or mouth) (CDC 2011). If left untreated, rabies attacks the nervous system and causes death. Rabies occurs most often in wildlife, particularly raccoons, bats, skunks, groundhogs, coyotes, and foxes. These animals represent 95 percent of the cases in the United States. Less than 1 percent of bats carry rabies and human attacks by bats are extremely rare. In New Jersey, cats account for the vast majority of domestic rabies cases. Farm animals, dogs, and other domestic pets can also become infected from wild animals. Small rodents such as rats, mice, chipmunks, and squirrels are rarely infected. Rabid animals typically exhibit abnormal behaviors, such as aggression, nervousness, friendliness, excessive drooling and foaming at the mouth (NJDHSS and Communicable Disease Service 2007).

Refer to sections 3.1.5 and 3.1.7 for additional information on wildlife and plant diseases.

## 4.3.16 Protecting Wetlands, Riparian Corridors, and Rare Habitat Communities

The refuge provides vital brooding, nesting, feeding, and resting habitat for a variety of migratory bird species, including waterfowl. Although established primarily for migratory birds, the refuge's mosaic of forested wetlands, emergent wetlands, open water, and various successional stages of upland vegetation provides habitats for a diversity of wildlife species. The refuge's habitats are recognized as important community types in the NJWAP (2009), the FWS Significant Habitats and Habitat Complexes of the New York Bight Watershed Report (1997), and the NJDEP Natural Heritage Program.

The 2008 NatureServ study revealed the presence of one rare vegetation association, known as Floodplain Pool (globally imperiled), which is described as an herbaceous community that may form a continuous bed along the side of slowly flowing water in larger streams, or be characteristic of smaller channels within the floodplain of the larger streams (Sneddon 2008). The Floodplain Pool Association is mapped along portions of the Passaic River, Black Brook and Great Brook. The New Jersey NHP database revealed three historic records of rare wetland plants on or immediately adjacent to the refuge, including featherfoil, water-plantain spearwort, and black-girdle woolgrass. Featherfoil was confirmed on the refuge by Brooklyn Botanic Garden botanists during the 2011 BioBlitz. In addition, water horehound, a State-ranked imperiled or vulnerable plant, was also identified by Bowman's Hill Wildlife Preserve during a vegetation survey in 2008. No other rare plants were recorded on or adjacent to the refuge. Further information about rare plant species and communities is provided in chapter 3.

#### 4.3.17 Research

One of the major purposes of Great Swamp NWR was to serve as an "Ecological Laboratory" for study (USFWS 1987). Accordingly, numerous academic, professional and volunteer research and monitoring activities have occurred at the refuge. Research and monitoring at Great Swamp NWR has been vital in the management of the refuge while also contributing to the academic community. Some examples of recent research projects and refuge studies include roost selection and landscape movements of female Indiana bat; wood turtle and bog turtle surveys and telemetry data collection; waterfowl banding and counts; and vernal pool surveys.



**USFWS** 

In 1967, 746 acres in the eastern portion of the present Wilderness Area were declared a Research Natural Area by the Director of the FWS. This area, known as the M. Hartley Dodge Research Natural Area, contains natural shrub swamp habitat and many small upland islands (USFWS 1987). A Research Natural Area is defined as "any tract of land or water that supports high quality examples of terrestrial or aquatic ecosystems, habitats, and populations of rare or endangered plant or animal species, or unique geological study of the features, and is managed in a way that allows natural processes to predominate with minimal human intervention" (USDA 2012a). Under certain circumstances, intentional

manipulation may be used to maintain the unique features for which the research natural area was established (USFWS 2012d). Activities in research natural areas are generally limited to research, study, observation, monitoring, and educational activities that are non-destructive, non-manipulative, and maintain unmodified conditions.

The FWS encourages and supports research and management studies on refuge lands that will improve and strengthen natural resource management decisions. Research by non-FWS personnel is generally conducted to further the understanding of the natural environment and to improve the management of the refuge's natural resources. Much of the information generated by the research is applicable to management on and near the refuge. In many cases, this type of research ensures the perception of unbiased and objective information gathering, which can be important when using the research to develop management recommendations for politically sensitive issues. The refuge manager encourages and seeks research relative to approved refuge objectives that clearly improves land management and promotes adaptive management. The refuge will also consider research for other purposes that may not directly relate to refuge-specific objectives, but contribute to the broader enhancement, protection, use, preservation, and management of native populations of fish, wildlife and plants, and their natural diversity within the region or flyway.

The refuge will continue to encourage scientific study and research by colleges, universities, volunteers, and qualified organizations, which is directed toward fulfillment of refuge objectives. Typically, the refuge manager will approve permits for research projects that provide a direct benefit to the refuge or that will strengthen our decisions for managing natural resources for biological or public use programs on the refuge. The refuge manager may also consider research requests that do not relate directly to refuge objectives but instead relate to the protection or enhancement of native species and biological diversity in the region. Requests may also be considered if the research supports the goals of ecological conservation teams, such as the Atlantic Coast or Appalachian Mountains Joint Ventures and the Eastern Brook Trout Joint Venture and the Appalachian and North Atlantic Landscape Conservation Cooperatives.

All researchers will be required to submit detailed research proposals following the guidelines established by FWS policy and refuge staff. SUPs will also identify the schedules for progress reports, the criteria for determining when a project should cease, and the requirements for publication or other interim and final reports. All publications will acknowledge the FWS and the role of FWS staff as key partners in funding and/or operations. We will ask our refuge biologist(s), other divisions of the FWS, USGS, select

universities or recognized experts, and the NJDFW for peer review and comment on research proposals and draft publications, and will share research results internally, with these reviewers, and other conservation agencies and organizations. To the extent practicable, and given the publication type, all research deliverables will conform to FWS graphic standards.

Projects, such as those involving listed species, will require additional State and FWS permits. Research projects will not be approved until all required permits are received and the consultation requirements under the ESA have been met.

## 4.3.18 Adaptive Management

As climate, habitat, visitation, and social conditions are likely to change over the next 15 years, and pursuant to FWS policy, the refuge will use adaptive management to respond to changing conditions that impact the ability to achieve or refine the objectives and strategies of this CCP. The refuge will employ adaptive management as a method to ensure that we detect and respond to new information, conditions or events quickly. This requires that we establish and maintain a monitoring program.

We must adapt our strategies to respond to new information, spatial and temporal changes, threats, or environmental events that may or may not have been predicted. We will continually evaluate management actions, both formally and informally, through monitoring and research to determine whether our initial assumptions and predictions are still valid.

The refuge manager is responsible for changing management strategies if they do not produce the desired conditions. Significant changes may warrant additional NEPA analysis and public comment. Minor changes that do not alter the objectives analyzed in this CCP will not require additional analysis or public comment. In general, we have the ability to increase monitoring and research that support adaptive management without additional NEPA analysis, assuming the activity is determined to be compatible by the refuge manager. Many of our objectives identify monitoring needs, including climate change, threatened and endangered species, disease, invasive species, and pests.

NEPA requires site-specific analysis and disclosure of impacts for all major federal actions. Other routine administrative and management activities that have been found, individually and cumulatively, to have no significant effect on the environment, are categorically excluded from the NEPA requirements to prepare detailed environmental documents. Those generally include administrative actions.

## 4.3.19 Site Restoration and Removing Surplus Structures

The refuge will continue to address surplus structures currently located on FWS-owned lands, and will continue to restore previously disturbed or developed sites to the character of historic habitat conditions. Surplus structures include old residences, barns, and hunting platforms that are in disrepair and are deemed unnecessary by refuge management. These structures are not necessary and affect the aesthetic values of the refuge. Additionally, surplus structures have often not been structurally sound and have created a public safety hazard. For Great Swamp NWR, surplus structures are acquired as a part of the active land acquisition program. If we acquire land that has a building, we evaluate whether we will be able to use the building or if it should be removed. Structures and installations are generally prohibited in the Wilderness Area by policy and law.

The refuge will improve the trail system by eliminating less used and dead-end trails. These trails will be restored to natural conditions through active planting, if necessary, or vegetation will simply be allowed to succeed.

We will conduct the following with respect to surplus structures and unnecessary roads:

- Within 3 years of acquiring property that has a structure on it or impervious surface (such as pavement), the refuge will determine whether the structure is surplus to refuge needs and, if it is, remove the structure, assuming funding and staffing are available. The refuge will restore the site by re-grading it to the natural topography and hydrology, and revegetating it with native species to establish desirable conditions.
- Within 5 years of acquiring property that contains access roads, contingent upon staff and funding, the
  refuge may implement procedures to retire and restore any unnecessary roads to promote watershed
  and resource protection.

Implementing this program will support refuge goals 1, 2, and 3 by protecting wetlands from erosion and sedimentation; increasing groundwater infiltration and decreasing stormwater runoff; reducing transportation pathways for invasive species; reducing edge habitat and fragmentation; and reducing public safety hazards.

## 4.3.20 Fire Management

Prescribed fire has been identified as a potential management tool for grassland and scrub-shrub habitats. The refuge will evaluate and use fire as a management tool, where and when appropriate. Further details and guidance on using prescribed fire for habitat management can be found in the refuge's FMP.

## 4.3.21 Climate Change

The FWS has prepared a Strategic Plan for addressing climate change, which will help guide refuge actions, including planning, strategic habitat conservation, and adaptive management practices. These actions will help us address climate change effects on refuge resources. In general, the refuge will continue to work with partners and encourage research and monitoring activities, which will help build an information base to aid in the monitoring of changes and development of strategies to mitigate significant impacts over time. We will use adaptive management to evaluate conditions as they relate to our ability to meet our management objectives and integrate new management decisions into existing plans based on sound science and best professional judgment.

The refuge recognizes that conditions related to global climate change may affect our ability to meet long term biological objectives. In New Jersey, long-term data document an increase in average temperature and a rise in sea level that is consistent with observed and predicted global trends (NJDEP 2008d). In general, spring is arriving earlier, summers are becoming hotter, and winters are becoming warmer with less snow. Refer to section 3.1.7 for further details on observed and predicted effects of global climate change.

Global daily satellite data, available since 1981, indicates earlier onset of spring 'greenness' by 10-14 days over 19 years, particularly across temperate latitudes of the Northern Hemisphere (Myneni et al. 2001;

Lucht et al. 2002). Field studies confirm these satellite observations. Many species are expanding leaves or flowering earlier. There is evidence that the first flowering date of some plants has been advanced by an average of 4 days per degree centigrade over the past 100 years in temperate zones (Memmott et al. 2007). According to some climate change models, phenological shifts resulted in a reduction of floral resources available to 17 to 50 percent of all pollinator species due to a reduced temporal overlap between the pollinators and their floral food resources (Memmott et al. 2007). Specialized species with a limited range of food hosts may be especially vulnerable to these climate induced disruptions. As with other ecological predictions related to global climate change, we could expect great variation in responses among different species or the same species in various locations and conditions (Ibanez et al. 2010).

Increased CO<sub>2</sub> driven photosynthesis within some forests may result in increased growth and productivity rates for some species. This increased growth may result in more efficient water use caused by increased CO<sub>2</sub>, demand for soil nutrients, and accelerated decomposition rates and could potentially offset some CO<sub>2</sub> production by providing increases in carbon storage. However, such benefits could be neutralized by forest loss due to land use changes (Frumhoff et al. 2007).

Field, et al. (2007) reports that several species of animals in North America are responding to the effects of climate change. For example, the increase in average spring temperature has led to earlier nesting for 28 migrating bird species on the east coast (Butler 2003) and to earlier egg laying for tree swallows (Dunn and Winkler 1999). Several frog species appear to be responding by initiating breeding calls 10 to 13 days earlier than a century ago (Gibbs and Breisch 2001). Many North American species have shifted their ranges, typically to the north or to higher elevations (Parmesan and Yohe 2003). Red fox have expanded northward into northern Canada, resulting in the retreat of the competitively subordinate arctic fox (Hersteinsson and Macdonald, 1992).

Habitat specific and migratory species, especially northern forest birds, have been determined to be particularly vulnerable to global climate change (NABCI 2010). A number of less common Great Swamp NWR forest passerines and neotropical migrants, such as wood warblers (*Dendroica* spp.), yellow-bellied flycatcher (*Empidonax flaviventris*), veery (*Catharus fuscenscens*) and hermit thrush (*Catharus gluttatus*) have all been predicted to decline as a result of rising global temperatures (NABCI 2010; Frumhoff et al. 2007). Changes in migratory timing, including the seasonal availability of food resources, would be a major contributing factor to these declines (NABCI 2010). Monitoring habitat specific species may be useful in assessing the long-term effects of climate change to the refuge's biota.

Northern grassland areas are expected to become drier with increased evapotranspiration caused by global climate change impacts. It is also suspected that increased atmospheric carbon dioxide may contribute to faster succession of woody species in grassland habitats (NABCI 2010). Approximately 50 percent of grassland bird species of the United States, including the State-listed bobolink (*Dolichonyx oryzivorus*), are expected to be impacted by global climate change (NABCI 2010). Christmas bird count data indicates that grassland birds were the only general group of birds unable to shift north in response to global climate change over the last 40 years. This inflexible response has been attributed to the poor quality of northern grassland habitats (NABCI 2010).

Changes in global temperature may influence rainfall patterns and subsequent flow and cycling of water within ecological systems. Weather instability (including an increase in short-term droughts and floods) resulting from global climate change may impact water recharge or input timing, reduce storage capacity, and increase drought or flooding (NABCI 2010). Increase in precipitation during winter and spring months

may exacerbate flooding conditions during snowmelt. Within the Northeast, winter flooding, precipitation and high flow periods are expected to increase by as much as 20 to 30 percent with increased rainfall impacts under varying levels of emissions (Frumhoff et al. 2007). Some studies have projected two to five fold increases of extremely hot summer days and increases in short-term (one to three month) warm season droughts in the Northeast. Subsequent low flow (least amount of water volume within a stream) periods during summer seasons may be prolonged for northeastern streams. Water demands within ecosystems may also seasonally increase within the region due to increases in plant productivity and subsequent evapotranspiration (Frumhoff et al. 2007).

Since insects are poikilothermic (cold-blooded) animals and sensitive to temperature fluctuation, climate change may also result in redistributions of pest insects and subsequent forest impacts (Logan et al. 2003). Warmer winters and possible increased drought conditions could have the effect of increasing insect infestations. Drought conditions stress trees, which can also increase their susceptibility to insect pests (IPCC 2007). As growing and reproductive seasons are prolonged, some insects, including pest insects, will likely produce more generations per season (Ibanez et al. 2011). Insects that may benefit from warming scenarios may include the wooly adelgid, emerald ash borer, and gypsy moth. Certain parasitic fungi and other diseases, including Dutch elm disease, white pine blister rust, and beech bark disease are also expected to benefit from climate change (Frumhoff et al. 2007).

Recommendations for forest management include planning for potential changes in plant communities and maintaining and increasing native and natural diversity to create a more resilient forest community. Habitats will be maintained as large (greater than 50 acres), contiguous patches, where possible, to promote wildlife use, increase connectivity, decrease fragmentation, and reduce edge habitat. Larger, mature trees with well established root systems will likely fair better during drought conditions then smaller, less developed trees. In addition, a more mature and contiguous forest cover will help maintain cooler temperatures on the forest floor which creates more conducive conditions for natural regeneration and benefits associated wildlife. Increasing patch size and connectivity of forest habitats may also improve its resiliency to changes in average and seasonal temperatures and precipitation patterns over the next 50 years.

#### 4.3.22 Wilderness Review

As described in chapter 1, the Great Swamp Wilderness Act of 1968 designated the eastern portion of the refuge, comprised of 3,660 acres, as Wilderness Area. Great Swamp NWR wilderness was the first Wilderness Area designated within the Department of the Interior.

Although a portion of the refuge is already designated as Wilderness, Refuge System planning policy requires that we conduct a wilderness review during the CCP process. A wilderness review is the process we follow to identify and recommend for Congressional designation Refuge System lands and waters that merit inclusion in the NWPS. The wilderness review process includes three phases:

Inventory – We identify lands and waters that meet the minimum criteria for wilderness. These areas
are called Wilderness Study Areas (WSAs).

- **Study** We evaluate WSAs to determine if they are suitable for Wilderness designation.
- **Recommendation** We use the findings of the study to determine if we will recommend the area for designation as Wilderness in the final CCP. The Wilderness recommendations are proposed from the Director through the Secretary and the President to Congress in a Wilderness Study Report. Only Congress can designate Wilderness. By policy, the FWS manages WSAs, recommended, and proposed Wilderness Areas to preserve their wilderness character and thereby retain Congress' option to designate the area as Wilderness at some future time.

Our inventory of the refuge determined that approximately 161 acres within the southern and southwestern portions of the Wilderness Area met the eligibility criteria for a WSA as defined by FWS wilderness policy (610 FW 4). The results of the wilderness review are included in appendix B.

#### 4.3.23 Wild and Scenic River Review

As discussed in chapter 1, we are required to review river segments that cross the refuge for their potential for inclusion in the National Wild and Scenic River System. As a first step, we reviewed the National Rivers Inventory. The inventory is a listing of more than 3,400 free flowing river segments in the U.S. that are believed to possess one or more "outstandingly remarkable" natural or cultural values judged to be of more than local or regional significance. Great Swamp NWR is adjacent to a section of the Passaic that is potentially eligible as a Botanic segment. The inventory also includes Great Brook which runs through the refuge.

Refuge staff will work with the NPS Rivers, Trails, and Greenways Program to determine the most appropriate way to move forward with designation and management. Over the last 40 years, refuge staff have restored portions of Great Brook.



USFWS/George Gentry

## 4.3.24 Conducting Additional NEPA Analysis

NEPA requires site-specific analysis and discussion of Federal actions and their impacts, either in an EA or in an EIS. NEPA categorically excludes routine administrative and management activities from that requirement. Most of the major actions included in the CCP were fully analyzed in the draft CCP/EA and described in enough detail to comply with NEPA, and will not require additional environmental analysis. The following projects fall into that category:

- Enhance refuge's priority public use programs.
- Create new trails, trail connections, observation towers, and parking facilities.

The following is a list of planned actions that may require further NEPA analysis:

- Construction of a new headquarters facility, visitors center additions, and associated parking.
- Construction of a new or replacement of the bridge over Great Brook on Pleasant Plains Road at North Gate.
- Implement changes to the refuge's hunt program.
- Major changes to impoundment management.

## 4.4 Refuge Goals, Objectives, and Strategies

Accomplishing management strategies is dependent upon sufficient staff, funding, and continued participation of our conservation partners. Refer to section 4.2 for an explanation of goal, objective, and strategy development.

#### Introduction

This section presents an array of management Goals, Objectives and Strategies that, in our best professional judgment, work best towards achieving the refuge purposes, the vision and goals for the refuge, the mission of the Refuge System, and State and regional conservation plans. Refuge Goals, Objectives and Strategies are intended to balance the conservation of forest, non-forested and open water habitats with management of grassland and brushland habitats while enhancing compatible wildlife dependent recreational opportunities. Select habitats will be reconfigured and maintained to



USFWS/Bill Thompson

create large (greater than 50 acres), contiguous patches to promote wildlife use, increase connectivity, and decrease fragmentation. We believe that the actions proposed will allow the refuge to make the most significant ecological contribution possible at the local and landscape levels within the GSW, Northern Piedmont Region, and the Refuge System. Lastly, our management approach also addresses the Refuge System's mandate to consider managing refuge habitat under the BIDEH policy (601 FW 3).

The habitat types we describe support a wide variety of federal trust resources, including the federally threatened bog turtle, federally endangered Indiana bat, waterfowl, and a variety of birds of conservation concern identified in BCRs 28 and 29 and PIF Physiographic Areas 9 and 10. For each habitat type objective, we identify "focal species" whose life and growth requirements will guide management activities in that respective habitat type. Focal species were selected because they are federal trust resources, identified as priorities in local or regional resource planning documents, or Great Swamp NWR provides significant habitat for populations of those species. Focal species represent species whose habitat needs, in our professional opinion, broadly represent the habitat requirements for a majority of other federal trust species and native wildlife and plants dependent on that respective habitat type.

The hunt program will be expanded by permitting archery for deer and by opening turkey hunting. Wildlife observation and photography will be enhanced by creating trails, providing additional parking opportunities, expanding the Wildlife Tour Route, and constructing observation towers. We will expand Visitor Center hours and increase the number of environmental education and interpretation programs on and off the refuge. We will work to increase our presence in regional urban centers and to increase programs to bring urban youth to the refuge.

GOAL 1: Provide high quality diverse freshwater emergent wetlands with naturally varying hydric regimes, including wet meadows, freshwater emergent marsh, and open water wetland habitats dominated by native plants for migratory birds, endangered and threatened species and priority conservation species.

#### Discussion

Wetlands are critical natural resources because they perform a variety of important functions, including improvement of water quality through nutrient cycling, prevention of shoreline erosion, flood attenuation, groundwater recharge, and critical habitat for a diversity of plant and animal species, as well as providing aesthetic and recreational opportunities (Balzano et al. 2002).

Since the 1780s, New Jersey has lost approximately 39 percent of its wetlands, from an estimated 1,500,000 acres to approximately 916,000 acres in the 1970s (Tiner 1985; Balzano et al. 2002). Approximately 20 percent of this loss likely occurred between the 1950s and 1970s (Balzano et al. 2002). Wetlands were drained primarily for crop production and pastures and filled for residential development, transportation, industrialization, and landfills. Despite the implementation of the Freshwater Wetlands Protection Act in 1987, wetlands are still being lost and disturbed in the State at a rate of approximately 150 acres per year between 1988 and 2001 (Balzano et al. 2002).

The Northern Piedmont Plains contain more than 9,880 acres (4,000 hectares or 15.4 square miles) of emergent wetlands, most of which occur in Great Swamp NWR, Hackensack Meadowlands, Black Meadows, and Saw Mill Creek Wildlife Management Area (NJDEP 2008a). As discussed in chapter 3, land uses that pre-date the refuge resulted in extensive logging to clear land for agriculture and for timber production, as well as extensive wetland ditching and draining. In the 1960s, refuge staff began plugging the previously constructed drainage ditches and creating short dikes with small water control structures in attempt to restore the previously drained wetlands. The refuge currently contains approximately 690 acres of non-forested wetlands and open water habitat, as well as 480 acres of impoundments (refer to objective 1.2 below for impoundments).

The emergent wetlands and open waters of the refuge provide vital wintering and breeding habitat for a variety of waterfowl. The emergent plant community also provides a rich environment for aquatic macroinvertebrates, which in turn provides an important food source for wildlife, especially waterfowl and wading birds. Between 1969 and the early 1980s, five impoundments with low level dikes and water control structures were constructed in order to provide wildlife habitat and influence plant composition and abundance. The refuge currently manages the impoundments for marsh habitat that contains a diversity of wetland vegetation similar to natural marsh habitat in northern New Jersey. Waterfowl breeding and foraging habitat has traditionally been a major focus of management at Great Swamp NWR and the protection of waterfowl is a key element of the refuge's original purpose. The primary objectives of the impoundments are to maintain and improve native emergent vegetation communities, to increase habitat

diversity within a wetland, and to provide open water for the resting, staging and foraging activities of migratory waterfowl. Because of the water level differences within individual impoundments, often a single impoundment will help meet multiple objectives within the same year.

The refuge's impoundments encompass approximately 480 acres and are diverse, including areas of emergent, brushland and forested wetlands. Water levels are generally maintained between 6 to 12 inches; however, water levels can vary between 0 and 18 inches in some areas of the impoundments. Some impoundments are drawn down periodically (i.e., every 7 years) to alter plant composition and thereby provide a diversity of habitats among the impoundments (USFWS 2003b). During a drawdown year, the water is drawn down for one growing season which allows annual plant species to germinate and mature. The residual seeds from these annuals provide migratory and resident waterfowl with a nutritious food source when the pool is re-flooded in late-summer/early fall. Dead and decomposing plants also provide food for many kinds of invertebrates that, in turn, provide a protein source for waterfowl, wading birds, shorebirds, and turtles, such as spotted turtles and wood turtles. The cover from the perennials, with scattered openings, provides ideal conditions for waterfowl broods and migrating waterfowl. Additionally, the interspersion of emergent vegetation and small irregular water areas results in habitat conditions suitable for marsh-nesting birds.

Since the primary purpose of the refuge is to provide foraging, resting and staging habitat for migratory birds, maintaining a mixture of open water and open marsh will continue to benefit several migratory waterfowl species listed as priorities (highest, high, or medium) in the BCR 28 and 29 Plans, including American black duck, Canada goose (migratory Atlantic), hooded merganser, mallard, wood duck, and other waterfowl species that comprise the many thousands of ducks that pass through the refuge during migration. These habitats also benefit other species, such as the pied-billed grebe, a species of management concern for the FWS in the Northeast region and a species of greatest conservation concern as listed under the NJWAP. Great Swamp NWR is recognized by the New Jersey IBA Program for providing breeding, foraging, and wintering habitat for various waterfowl species, including American black duck, mallard, northern pintail, American widgeon, and green-winged teal. Waterfowl was one of the important criteria utilized in designating Great Swamp NWR as an IBA.

In addition to migratory waterfowl, the refuge's non-forested wetlands and open waters provide habitat for a variety of birds, reptiles, and amphibians, including the bog turtle. The Northern population of the bog turtle is federally listed as a threatened species and State-listed as endangered.

Threats to the refuge's non-forested wetlands and open water habitats include: invasive species, particularly purple loosestrife and common reed; increased flow and sedimentation from upstream development; water quality degradation (i.e., non-point source pollution); altered hydrology due to historic ditching and channeling; flooding and drought; forest succession; and lack of occasional fire.

We will evaluate the current impoundment management system and the benefits that are realized for waterfowl. Within five years, we will develop impoundment management recommendations based upon options for management including, maintaining current water management, creating additional open water, or other management options for the benefit of migratory waterfowl.

## Objective 1.1 Tussock Sedge Wet Meadows

Within five years, maintain and restore a minimum of 40 acres of high quality, spring-fed, open wet meadow dominated by a mixture of native sedges, including tussock sedge (*Carex stricta*), with a 10-30 percent scrub/shrub component and hydric regime suitable for bog turtle.

#### Rationale

The Northern population of the bog turtle is a federally listed threatened species and listed as endangered in the State of New Jersey. The New Jersey NHP's ranking system identifies the bog turtle as G3 (globally, either very rare and local throughout its range or found locally in restricted range or because of other factors making it vulnerable to extinction throughout its range) and S1 (critically imperiled in New Jersey because of extreme rarity) (Natural Heritage Program, 2008).

The NJWAP lists the species as a high priority with a goal to increase and stabilize the population in the Piedmont region of New Jersey. Among the contributing factors to the decline of bog turtles is habitat destruction due to development; illegal collection; wetland ditching; flooding and filling; water quality degradation; and forest succession or invasive species encroachment. Bog turtle populations inhabit areas on refuge, which are locally uncommon and unique. Bog turtles require open wet meadows, generally with a scrub/shrub component, with perennial groundwater seepage and typically several inches of mucky substrate (generally greater than 4 inches). These locally uncommon and unique areas are inhabited by Bog turtle populations on the refuge. Active management of these areas through suppression of vegetation succession and control of invasive species is necessary and will aid in providing basking habitat and increasing the probability of successful nesting. Protection of this species' habitat will benefit other key refuge resources of concern, including spotted turtle, American woodcock, and various passerines, including but not limited to common yellowthroat, golden-winged warbler, song sparrow, swamp sparrow, and blue-winged warbler.

#### **Strategies**

- Continue to conduct invasive species management, when and where necessary. Some examples of
  management include the release of *Galercucella* spp. beetles to control purple loosestrife and
  application of herbicides to control common reedgrass.
- Continue to maintain and restore, when necessary, bog turtle and wood turtle habitats.
- Continue to conduct vegetation and wildlife surveys, such as waterfowl banding data collection and bog turtle and wood turtle surveys to monitor trends, especially for species of conservation concern.
- Continue to cooperate with partners, students, and volunteers to conduct vegetation and wildlife surveys and research.
- Increase management and restoration of open, spring-fed wetlands for the purpose of benefitting the federally threatened bog turtle. Continue or increase, if necessary, monitoring of the bog turtle population.
- Where feasible, suppress woody plant succession to maintain emergent areas or restore emergent habitat to improve habitat diversity and wildlife viewing opportunities.

- Increase monitoring, early detection/rapid response (EDRR), and control of invasive species, especially
  in areas where change in management or land use occurs or emergent infestations develop and along
  dispersal corridors (roads, ditches, trails, etc.).
- Research the feasibility and risk of low density grazing for control of select woody and invasive vegetation.
- Increase use of biological control, where possible and practical.
- Evaluate feasibility of future reintroduction of bog turtle hatchlings to increase population and genetic variability on the refuge.


## **Objective 1.2 Emergent Marsh – Migrating Waterfowl**

Each year, maintain a minimum of 1,000 acres of spring (March-April) and fall (October-November) waterfowl migration and staging habitat consisting of shallow flooded wetlands (less than or equal to 12 inches of water) with a mix of native emergent vegetation and open water habitat, dominated by arrow arum (*Peltandra virginica*), cattail, bur-reed, woolgrass, bulrush, swamp rose mallow, buttonbush, millets (*Echinochloa* spp.), tussock sedge, duckweed (*Lemna* sp.), sedges, muskgrass (*Chara* spp.), spikerush (*Eleocharis* spp.), rice cutgrass (*Leersia oryzoides*), wild rice (*Sizania aquatica*), and pickerelweed (*Pontederia cordata*).

#### Rationale

The primary purpose of the refuge is to provide foraging, resting and staging habitat for migratory birds. Historic management efforts to provide habitat for migratory waterfowl were successful; however, the five major impoundments require periodic removal of perennial vegetation to prevent plant succession, which leads to wetland habitat loss. Maintenance of emergent marsh also benefits some nesting waterfowl species, including mallard.

Maintaining a mixture of open water and open marsh will benefit several waterfowl species listed as priorities (highest, high, or medium) in the BCR 28 and 29 Plans, including American black duck, Canada goose (migratory Atlantic), hooded merganser, mallard, wood duck, among other waterfowl species that comprise the thousands of ducks that pass through the refuge during migration. Managing for open



USFWS/James Prince

water/open marsh habitat will also benefit other species, such as the pied-billed grebe, a species of management concern for USFWS in the northeast region and a species of greatest conservation concern as listed under the NJWAP. Great Swamp NWR is recognized by the New Jersey IBA Program for providing breeding, foraging, and wintering habitat for various waterfowl species, including American black duck, mallard, Northern pintail, American widgeon, and green-winged teal. Waterfowl is one of the important criteria utilized in designating Great Swamp NWR as an IBA.

The refuge impoundments are extremely productive and dynamic habitats that provide nesting, feeding and roosting habitat for various waterbirds and shorebirds. The impoundments are especially important to migratory waterfowl. Numerous reptiles

and amphibians rely on the impoundments as well. The impoundments provide a substantial percentage of the available habitat for less common or threatened nesting species, such as rails, bitterns, herons, wood ducks, hooded mergansers, and blue-winged teal, as well as a wide variety of more common birds (Byland 2001).

The impoundments are subject to short and long-term hydrological fluctuations (i.e., flooding, drought), as well as sedimentation and natural vegetation succession. As a result, the ratios of open water and early successional habitat are variable. Refuge staff will evaluate each impoundment to determine the best management strategies that will benefit the refuge's priority wildlife species. Specifically, the staff will identify the factors that influence the habitats of each impoundment; determine the priority wildlife species that historically and currently rely upon each impoundment; utilize existing refuge specific data and recommendations from past studies; identify management constraints; and determine feasible management strategies that would either allow or impede vegetation succession. Most importantly, the staff will determine each impoundment's potential to make the greatest ecological contribution at a landscape scale.

## **Strategies**

- Continue to manage impoundments as natural marsh habitat with similar vegetation and characteristics as marsh habitat in northern New Jersey.
  - Continue to maintain impoundments with minimal manipulation, except conduct drawdowns every 7 years to mimic a natural drought cycle.
  - Continue to conduct repair and/or maintenance of water control structures, as needed.
- Within 5 years, evaluate each impoundment's ecological contribution to waterfowl and other priority species (i.e., benefits, maintenance, seasonal use, and food availability). As necessary, use contractors, University researchers, or refuge staff to perform the evaluation.
  - Based on findings, develop and implement management strategies to maximize each impoundment's ecological contribution at a landscape scale.
- Continue to conduct invasive species management, when and where necessary, including increased
  monitoring and early detection. Some examples of management include the release of *Galercucella*spp. beetles to control purple loosestrife and application of herbicides to control common reedgrass.
- Continue to conduct vegetation and wildlife surveys, such as waterfowl banding data collection and bog turtle and wood turtle surveys to monitor trends, especially for species of conservation concern.
- Continue to capture and relocate beaver, when necessary, to prevent dam building and flooding in undesired areas.

## **Objective 1.3 Emergent Marsh – Breeding Marshbirds**

Each year, provide a minimum of 700 acres of habitat for breeding marshbirds, including American bittern, consisting of an average mix of 50 to 70 percent vegetation and 30 to 50 percent open water with water depths often less than 4 inches (10 cm). Breeding habitats for American bittern consist of shallow marshes dominated by cattails, bulrushes, wild rice (*Zizania aquatic*), sedges, and arrow arum. Provide patches of nesting habitat ranging from 6.2 acres (2.5 hectares) to 27.2 acres (11 hectares) or larger, preferably within

98 feet (30 meters) of open water or aquatic bed vegetation habitat (USFWS 2001b). Larger patch sizes (greater than 27.2 acres) results in higher productivity (USFWS 2001b); therefore, emphasis will be placed on large patch sizes, wherever possible.

#### Rationale

The American bittern is listed as medium priority in BCRs 28 and 29. It is a species that is listed as Endangered (breeding) in New Jersey and is a species of regional conservation concern (USFWS). PIF Physiographic Area 9 identifies this species as a focal species, representing a suite of avian species that utilize these habitats. Efforts to protect these habitats will also benefit other important refuge Resources of Concern species such as green heron, least bittern, black-crowned night heron, Virginia rail, king rail, sora rail, Northern harrier; and the spotted turtle. American bitterns have been found to nest in habitat that is 6.2 to 27.2 acres or larger (Gibbs et al. 1991, Gibbs and Melvin 1992, Gibbs et al. 1992). American bitterns breed primarily in freshwater wetlands containing tall, emergent vegetation of native species and avoid uniformly-aged stands of older, dense or dry vegetation (USFWS 2001b).

Some of the regional threats to bitterns include loss or degradation of habitat due to drainage, filling, and conversion to agriculture; vulnerability to habitat fragmentation, pesticides and contaminants; and non-native invasive plants, especially purple loosestrife and common reed (Mid-Atlantic/New England/Maritimes Waterbird Working Group 2006). Human activity at breeding sites may also deter bitterns from nesting or cause nest abandonment (Beans and Niles, 2003).

## **Strategies**

- Continue to manage impoundments as natural marsh habitat with similar vegetation and characteristics as marsh habitat in northern New Jersey.
- Continue to maintain impoundments with minimal manipulation, except conduct draw-downs every 7
  years to mimic a natural drought cycle.
- Conduct an evaluation of impoundment management options to determine the management regime that will provide the biggest benefit to migratory birds.
- Continue to conduct repair and/or maintenance of water control structures, as needed.
- Continue to conduct invasive species management, when and where necessary. Some examples of
  management include the release of *Galercucella* spp. beetles to control purple loosestrife and
  application of herbicides to control common reedgrass.
- Continue to conduct vegetation and wildlife surveys, especially for species of conservation concern.
- Continue to cooperate with partners, students, and volunteers to conduct vegetation and wildlife surveys and research.

GOAL 2: Create and maintain an interspersion of brushland, grassland, and successional wet meadows comprised of native vegetation at various successional stages to enhance breeding and foraging habitat for priority species of conservation concern.

#### Discussion

The refuge contains approximately 840 acres of brushland habitats and 460 acres of early successional fields (Sneddon 2008). Brushland units are cut approximately every 4 to 8 years to prevent them from succeeding toward immature forest habitat. Early successional fields are mowed (some annually and the others every two or four years) to prevent succession toward brushland habitat. The American woodcock, a key early successional management species, is a USFWS priority species that has responded well to the staggered rotational management at Great Swamp NWR. According to a USFWS Biological Review Report for Great Swamp NWR, the refuge's woodcock data (singing route surveys between 1985 and 2006) indicated relatively stable populations relative to declining statewide populations (USFWS 2006). Under the refuge's current Upland Management Plan (1988), a total of 477 acres were targeted specifically for woodcock management with four cover type needs (singing grounds, feeding, nesting, and roosting cover). Areas were identified to be cut on a staggered rotation to provide field, brush, and early successional stages. An additional 131 acres were targeted for brushland habitat to increase wildlife diversity (USFWS 2006).

In addition to American woodcock, management of these habitat types also benefit a suite of species at the refuge, including Eastern towhee, prairie warbler, yellow-breasted chat, blue-winged warbler, willow flycatcher, Northern harrier, Baltimore oriole and rose-breasted grosbeak. Wood turtles and Eastern box turtles also utilize the refuge's early successional habitats for foraging, basking, and nesting.

Although some obligate grassland nesting bird species benefit from maintaining early successional fields, management objectives are not based on these species. Great Swamp NWR Biological Review (2006) stated that the size and habitat structure of the refuge's early successional fields are such that they will not attract significant numbers of grassland nesting birds. The latter typically require open habitats in excess of 100 acres that are free of hedgerows and other visual impediments.

Due to maintenance requirements for remediated landfills, the refuge's remediated landfills must be periodically mowed to keep the sites in a permanent state of early plant succession. This assures that the underlying substrate remains intact and also provides habitat for species that use early successional fields.

# Objective 2.1 Mid-Successional Wet Meadows/Brushland – Woodcock Nesting/Foraging & Blue-Winged Warbler Nesting

Continue to provide 500 acres of mid-successional wet meadow habitat (shrubs up to 6 feet in height at cover densities of approximately 70 percent) dominated by native species containing a mixture of shrubs and herbaceous vegetation throughout the refuge to provide foraging and breeding habitat for brushland and wet meadow-dependent birds, such as, American woodcock for nesting/brood cover and blue-winged warblers for nesting habitat. American woodcock nesting cover is ideally located within 300 feet of the male's courtship habitat (USFWS 2001c). Courtship habitats should be greater than 2.9 acres (1.2 hectares) in size and consist of open fields, pastures or brushland/forest clearings (USFWS 2001c). Nesting territories of the blue-winged warbler should range from 24 to 123 acres (10 to 50 hectares) in size (USFWS 2001d).

#### Rationale

A range of habitat types are included under successional wet meadow habitat, ranging from densely vegetated primarily herbaceous meadows to brushy old fields. These habitats support many species of high priority bird species in BCR 28 and 29 Plans, including American woodcock, blue-winged warbler, field sparrow, Eastern towhee, and Northern harrier.

Land use changes have reduced the amount of early-successional habitats (such as brushlands and grasslands) in the Northeastern United States (Oehler, 2003). Regional threats to these habitats include forest succession, multiple mowings in a single growing season and clearing for agriculture, residential, and other urban uses. As early-successional habitats have declined so have those bird species which are dependent on those habitats. Blue-winged warbler and woodcock are two species that require successional areas for reproduction. Displaying male woodcocks and nesting individuals require successional habitats with various successional stages of woody vegetation.

The American woodcock is listed as a highest priority species in BCR 28 and a high priority species in BCR 29. Significant population declines have been observed since surveys were first implemented in the mid-1960s (Woodcock Task Group et al. 2008). According to the American Woodcock Conservation Plan, New Jersey's population of singing males has declined by 83 percent since the early 1970s (Palmer 2008). The woodcock is also listed as highest priority (Tier IA) in both PIF Physiographic Areas 9 and 10. A Tier IA designation indicates a species has "High Continental Concern and High Regional Responsibility" (i.e., conservation in this region is critical for overall health of this species). The blue-winged warbler is a species of USFWS national and regional conservation concern and is of the highest priority in BCR 28 and medium priority in BCR 29. This warbler is listed in Tier IA in PIF Physiographic Area 9 and high priority (Tier IB) in PIF Physiographic Area 10. A Tier IB designation indicates a species has "High Continental Concern and Low Regional Responsibility" (i.e., species for which this region can contribute to rangewide conservation objectives where the species occurs). Both of these species have been identified as PIF focal species for their association with a suite of avian species occupying successional habitats.

## **Strategies**

## Management of All Brushland Habitats

- Continue to conduct invasive species management, when necessary.
- Continue to periodically conduct breeding bird surveys in brushland communities to identify species and monitor trends, especially for birds of conservation concern.
- Re-evaluate all existing artificial nesting and roosting structures and only maintain those required to meet the biological needs of priority conservation species. Remove artificial structures for species whose populations are now stable; however, consider maintaining a select number of structures for wildlife observation, photography, and interpretive purposes.

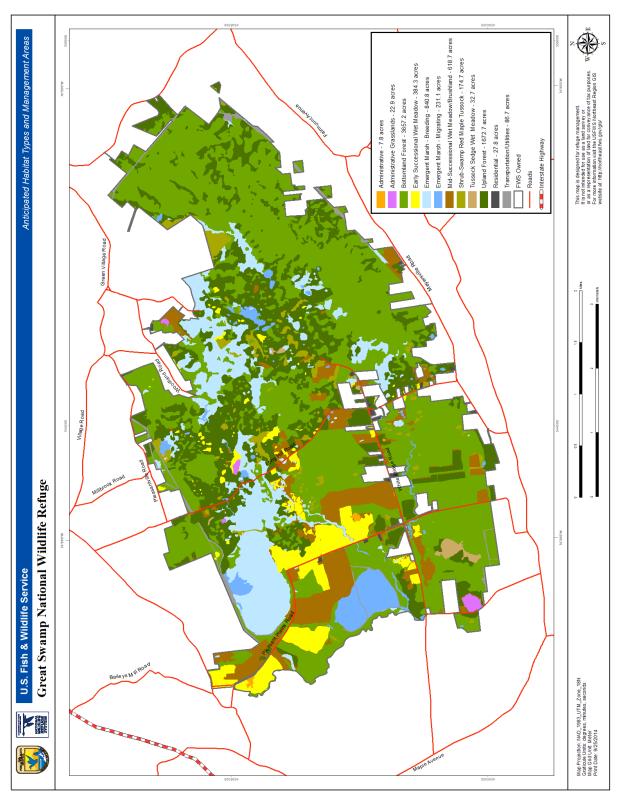


Figure 4-1: Anticipated habitat types and management areas

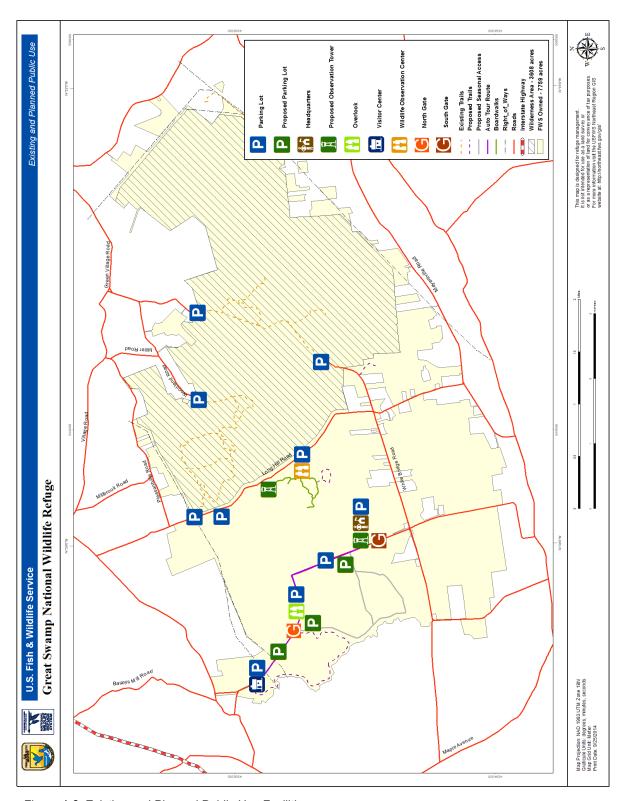


Figure 4-2: Existing and Planned Public Use Facilities

## Management of Actively Managed Brushland Habitats:

- Where appropriate, use prescribed burning to maintain desired stage of succession.
- In conjunction with objective 2.3, cut select fragmented brushland fields more frequently to regress back to grasslands, where appropriate to create larger blocks of grassland habitat.
- Increase monitoring, early detection, and control of invasive species, especially in areas where change in management or land use occurs and along dispersal corridors.
- Perform rotational mowing and cutting on two to six year cycles to maintain desired stage of succession and prevent succession to forest habitat.

# Objective 2.2 Early Successional Wet Meadows –Northern Harrier Foraging & American Woodcock Foraging/Displaying

Continue to provide 460 acres of early-successional field habitat dominated by native vegetation to provide wintering/foraging habitat for the Northern harrier and displaying/foraging habitat for American woodcock. Wet meadow habitat patches should be greater than 2.9 acres (1.2 hectares) in size to provide courtship habitat for American woodcock (USFWS 2001c) and greater than 2.47 acre (1 hectare) in size to provide foraging habitat for Northern harrier (USFWS 2001e). Additionally, 150 acres of these habitats should be maintained adjacent to riparian areas to support the refuge's wood turtle population.

#### Rationale

Prior to the Revolutionary War and through the early-1900s, much of the GSW was logged and cleared for agriculture, primarily "foul meadow" hay. Grassland species, such as Eastern meadowlarks, bobolinks, upland sandpipers, woodchucks, and voles increased as hayfields and pastures expanded during the early 19th century (Foss 1992; Foster and Motzkin 2003). Repeated attempts at draining, ditching, and stream alteration occurred in the Great Swamp Basin through the mid-1900s. Failure to effectively drain and manage flooding of the swamp eventually caused farming to be abandoned as unprofitable and too difficult to maintain and many farmers moved away. By the 1940s and 1950s, many of the remaining farmhouses were occupied by non-farming families, commuters, and local business owners, and abandoned farm fields began to naturally re-vegetate. After the establishment of the refuge, acquired fields that were managed for haying when in private ownership were continued to be managed as grasslands or early-successional wet meadows with shrub cover ranging from 6 to 60 percent, depending upon mowing frequency (Sneddon 2008).

Some refuge grasslands provide an ecological benefit to a variety of wildlife, including grassland birds, insect pollinators, and threatened or endangered species, such as wood turtles. The large grasslands, such as those near the Visitor Center also provide a unique visitor experience by providing exceptional wildlife viewing opportunities. The highest quality grasslands will be enhanced for both wildlife and viewing by the removal of hedgerows and obstructions that create predator perches and reduce the availability of nesting areas for grassland birds. The planned approach will improve the vegetation quality of these grasslands by evaluating and implementing ways to manage the flora, such as burning or plantings, to maximize their native ecological diversity and productivity.

Many of the small isolated refuge grassland areas along Pleasant Plains Road and Long Hill Road do not support obligate grassland birds or priority species, have less ecological value as grasslands, and do not

provide specific benefits to refuge visitors. The lack of suitability of these smaller grassland fragments for obligate grassland breeding birds (OGBBs) is reflected in grassland bird surveys (Little 2001; Little 2004). Grasslands (and managed brushlands; see objective 2.3) that do not currently support obligate grassland bird species or other priority species, such as American woodcock will be allowed to undergo natural succession. Based upon their limited patch size and location, allowing natural forest succession within these open areas will improve adjacent core forest health. Specifically, closure of these forest gaps will reduce brown–headed cowbird brood parasitism, invasive species establishment, and other impacts associated with edge effects (see Figure 4-1 Habitat Management map).

The Biological Review (2006) recommended that the refuge not be specifically managed for OGBBs, such as grasshopper or savannah sparrows, based on the relative size (less than 20 acre) of most grassland patches. Many of the OGBBs that occur on the refuge are occasional because they require large tracts of land (at least 50 acres) to support a breeding population, with grasslands over 100 acres being most optimal. Short-eared owl, for example, often prefer areas of 124 acres (50 hectares) or larger for both breeding and wintering habitat (Tate 1992; Dechant et al. 1999; USFWS 2001j). With respect to OGBBs which generally prefer upland habitats, the quality of grassland habitat of Great Swamp NWR is further reduced by the interspersion of wetlands and seasonal standing water in many areas.

The grassland fields provide food for various rodents, green browse for wildlife, and suitable hunting areas for raptors and other predators. The fields are frequently used by various songbirds, including the eastern bluebird. In 1976, the refuge began a bluebird nest box program. There are approximately 150 boxes on the refuge, which are maintained primarily by volunteers. Great Swamp NWR has one of the largest breeding populations of bluebirds in New Jersey because of this highly successful nest box program.

Threats to the refuge's grassland habitats include invasive species, particularly multiflora rose; succession to brushland or forest; and altered hydrology due to historic trenching, ditching and channelization. Some on-site early successional upland grasslands have management constraints due to the presence of remediated landfills and must be maintained as open fields as part of the O&M requirement.



USFWS/Tom Tetzner

The American woodcock is listed as a highest priority species in BCR 28 and a high priority species in BCR 29. The woodcock is also listed as highest priority (Tier 1A) in both PIF Physiographic Areas 9 and 10. Woodcock require fields in early succession for male courtship display, which have been monitored on the refuge since 1968 (see section 3.6.3). The Northern harrier is listed as Endangered (breeding) in New Jersey and regularly utilizes open meadows at the Great Swamp for foraging. Additional State-listed raptors such as the Cooper's hawk, short—eared owl and American kestrel utilize these open habitats at the refuge for foraging. The wood turtle is a

State-listed Threatened species that specifically utilizes patchworks of forest, wetland and successional habitats adjacent to streams. Box turtles, a State-listed Special Concern species, also regularly utilize

these habitats. The NJWAP has set a goal of maintaining or increasing all of these species in the Piedmont Region of New Jersey.

Great Swamp NWR currently provides exceptional open field habitat for these species. Rotational mowing is conducted in late-fall and winter months, and is required to inhibit woody growth and maintain grassy conditions for nesting songbirds, foraging raptors, and displaying/nesting woodcock. Ongoing management of Great Swamp's successional fields is required for continued use by these species.

In addition to the ecological benefits stated above, the consolidation and reduced fragmentation of grasslands and open areas will result in a long-term reduction of financial and staff resources. Small fragmented fields at the refuge, some of which contain wetlands, are often time consuming to maintain. The resources required for the regular management of each fragment could be utilized elsewhere to greater ecological or visitor benefit. Based upon current estimates, it takes four to nine staff weeks to manage fields each season.

As part of a reallocation of staff and volunteer time, box nesting programs of stable species, particularly the bluebird nest box program, will be evaluated and reduced as necessary. The bluebird program at the refuge has been highly successful and popular among the public and volunteers since 1976. As a result of its success at the refuge and elsewhere, bluebird populations have stabilized and the species is not prioritized under any relevant State or regional wildlife plans. Due to the popularity of this historically important program, some amount of highly visible bluebird boxes will continue to be maintained in grasslands strictly for public viewing, educational, and interpretive opportunities. The maintenance of approximately 150 bluebird boxes, however, is time consuming and the volunteer hours dedicated to their management may be more effectively utilized for the management of priority species.

One of the most highly effective ways to manage and improve grassland habitats is through the use of prescribed burning. The Refuge System began using prescribed burning on wildlife refuges in the 1920s, and although other agencies ceased to use this practice during the 1930s due to the perception that all fire was "bad," some refuges continued to burn. The Refuge System has been recognized by other agencies as a pioneer in developing and implementing scientifically-based prescribed burn plans for managing habitat and protecting wildlife (USFWS 2002b). Prescribed burning is a carefully planned and executed process. It is a cost effective and efficient tool used to restore, rejuvenate, and maintain wildlife habitat on refuges (USFWS 2008f; USFWS 2012a). Fire is known as a unique ecological process that shapes habitat structure and function, and under carefully planned conditions, it can mimic the ecological role of past fires (USFWS 2002b; USFWS 2012b). Prescribed burning benefits both human and wildlife communities. Controlled burning returns nutrients to the soil, removes dead and overgrown vegetation that can fuel large, damaging wildfires, and aids in plant germination. Fire also maintains meadow and grassland habitats, creates open water in marshes, and controls pests, disease, and non-native species, such as honeysuckle and autumn olive (USDA 2007; USFWS 2008f; USFWS 2012c). Some plant species, such as switchgrass, bluestem, and Indiangrass, rely on fire for reproduction and survival. These plant species provide nesting habitat for various migratory birds, including savannah sparrow, bobolinks, eastern meadowlarks, upland sandpipers, and some waterfowl, such as mallards and blue-winged teal (USFWS 2012c). Prescribed burns also benefit rare "secretive marsh birds," including bitterns, rails, and sparrows (USFWS 2011d). Without periodic fire, national wildlife refuges are more vulnerable to the effects of invasive species, climate change, and severe wildfires (USFWS 2012b).

It is understood that the creation or improvement of expansive grasslands at Great Swamp NWR may not result in substantial population increases of obligate breeding grassland bird populations. This is in part due to the high individual spatial requirements of OGBBs relative to the maximum amount of available refuge grasslands, and the general lack of grasslands within the regional landscape of the New Jersey Piedmont region (USFWS 2006e). The refuge approach acknowledges the value of maintaining the highest quality refuge grasslands in the largest contiguous blocks possible for both ecological and wildlife viewing purposes. Creation of large, contiguous patches of grasslands will increase our potential to provide habitat for some OBGGs based on the documented patch size requirements. We will improve the ecological conditions of the refuge's grassland habitat for documented grassland bird species, raptors, wildflowers, and insect pollinators while avoiding impacts to other prioritized habitats.

## **Strategies**

- Reconfigure vegetative communities in the Management Area to maximize patch size, reduce
  fragmentation, and optimize wildlife use and value. Concentrate on consolidation of the largest upland
  grassland patches adjacent to Pleasant Plains Road. Perform rotational mowing on one to four year
  rotational basis.
- When necessary, continue to conduct invasive species management, such as biological control of purple loosestrife, manual removal of Japanese stiltgrass, and herbicide treatment of common reedgrass.
- Continue to conduct vegetation and wildlife surveys, such as breeding bird surveys, to document species and trends.
- Continue to cooperate with partners, students, and volunteers, such as New Jersey Audubon Society, to conduct vegetation and wildlife surveys and research.
- Continue to cooperate with partners, such as the Friends of Great Swamp, to maintain and monitor existing artificial nesting and roosting structures. Reevaluate all existing artificial nesting and roosting structures and only maintain those required to meet the biological needs of priority conservation species. Remove artificial structures for species whose populations are now stable;



USFWS/Bill Thompson

however, consider maintaining a select number of structures for wildlife observation, photography, and interpretive purposes.

- Introduce prescribed burning as a habitat management tool, where possible.
- Over the short and long term, quantitatively evaluate the ecological results of habitat reconfiguration.
   Evaluations include pre- and post-management habitat and species surveys of consolidated grasslands, successional scrub-shrub, and forest.

# Great Swamp National Wildlife Refuge Comprehensive Conservation Plan

- Where feasible, eliminate hedgerows that are less than 25 feet wide to create larger grassland patch sizes.
- Research the feasibility and risk of low density grazing for control of select invasive species.
- Perform native wildlife plantings with focus on increasing plant and invertebrate diversity.
- Maintain high quality grasslands around the Visitor Center for wildlife viewing, photography, and environmental interpretation opportunities.

## Objective 2.3 Shrub-Swamp and Red Maple-Tussock Sedge Wooded Marsh

Maintain 800 acres of seasonally or semi-permanently flooded tussock-sedge wooded marsh dominated by native species, including red maple saplings and tussock sedge, and lesser areas of shrub-swamp containing a variety of shrubs including alders, buttonbush, swamp rose, black willow, Southern arrowwood, highbush blueberry, sweet pepperbush, and dogwood species, with greater than 50 percent woody vegetation to provide important nesting and migratory habitat for passerines and other bird species. Wooded marsh habitats, particularly riparian shrub habitat areas, should be greater than 1.7 acre (0.7 ha) to support nesting willow flycatcher (Walkinshaw 1966).

#### Rationale

Shrub-swamp and wooded marsh habitat types range from naturally maintained, seasonally wet scrub-shrub wetlands to permanently or semi-permanently flooded tussock sedge wooded marsh, containing shrubs and young trees growing on hummocks. The willow flycatcher is listed as an FWS Bird of Conservation Concern and a Species of Regional Conservation Concern. This species is also listed as Tier IB in PIF Physiographic Area 10. Additionally, a goal for increasing the population has been set in the Piedmont Region under the NJWAP. The willow flycatcher generally nests in riparian sites that are moist, shrubby areas often with standing or running water, generally containing willows (*Salix* spp.). In the central and Eastern United States, this species utilizes both wet and dry upland sites. Nests are generally close to the ground in the crotches of shrubs or small trees near water (Audubon Society 2009).

These naturally occurring shrub habitats support many species of high priority in BCR 28 and 29 Plans for nesting and/or during migration, including blue-and golden-winged warblers, Canada warbler, field sparrow, and Eastern towhee. In addition to birds, herptile and mammal resources of concern will benefit from the preservation of these habitats. Spotted turtles will also utilize these habitats for foraging.

In the United States, brushland habitats are found in natural systems, as well as in human altered systems, such as old fields and utility right-of-ways. Brushland habitats are characterized by low, multi-stemmed woody vegetation in young or stunted stages of succession. These habitats may be densely clustered or consist of a mosaic of low woody cover interspersed with herbaceous cover (USDA 2007). Trees may be present, but are widely spaced or scattered. Habitats consisting of woody shrubs and herbaceous plants have structural diversity that provides nesting sites, escape cover, and food for wildlife (Oehler et al. 2006). The edges of scrub-shrub habitats also provide hunting areas for predatory birds, such as kestrels (USDA 2007).

Early successional wildlife habitats have become critically rare in much of the eastern United States, especially in the Northeast, primarily due to land use changes (DeGraaf and Yamasaki 2003; Oehler 2003). Regional threats to these habitats include forest succession, multiple mowings in a single growing season,

invasive species, and clearing for agriculture, residential, and other urban uses. Early successional habitats are less common than they were in pre-settlement times in several regions of the Northeast, specifically southern and south-coastal New England and the coastal mid-Atlantic region. The landscape of the Northeast is dominated by man-altered habitats and human uses; therefore, maintaining early-successional habitats similar to pre-settlement levels is not possible (DeGraaf and Yamasaki 2003).

In comparison to grassland species, the refuge has much greater potential to support and expand viable breeding populations of regionally prioritized shrub-nesting birds. Populations of nesting field sparrow, willow flycatcher, American woodcock, blue-winged warbler, eastern kingbird, brown thrasher, and eastern towhee are all established at the refuge (USFWS 2006e; Little 2001; Little 2004). These species are typically capable of nesting at higher densities than OGBBs. The conversion of the many remaining less than 20 acre grassland habitats into forest habitats or areas of various stages of woody succession will more effectively contribute to the on-site population of these shrub nesting species, as well as highly prioritized forest species, such as wood thrush. In spite of the regional prioritization of shrub and forest habitats and species at the refuge, certain grassland habitats on the refuge have high ecological value for avian fauna.

American woodcock is identified as highest priority in BCR 28 and a high priority in BCR 29; a high continental concern and high regional responsibility for both PIF Physiographic Regions 9 and 10; and a priority in the North American Shorebird Plan for the Atlantic Flyway. The NJWAP sets a population goal for the Piedmont Region to increase this species. Woodcock was also identified as a priority in the North American Shorebird Plan for the Atlantic Flyway. The American woodcock, a key early successional management species, is a FWS priority species that has responded well to the staggered rotational management at Great Swamp NWR. One important contribution to the regional landscape is the refuge's support of a stable American woodcock population, which uses the refuge's patchwork of grassland, scrubshrub, forest and wetland habitats. Preservation of grassland habitat staging areas in conjunction with nesting habitat improvements will create habitat conditions that would support woodcock. According to the American Woodcock Conservation Plan (Wildlife Management Institute 2008), a landscape-level approach to woodcock management involves using management units of 500 to 1,000 acres (202.3 to 404.7 hectares), which should support approximately 500 woodcock. Ideally, several units should be located within 1 to 2 miles (1.6 to 3.2 km) of each other to allow interchange of birds. Within management units, habitat treatments should be centered on broad-leaved deciduous or on deciduous brushland wetlands where moist soils are found. By locating (where allowable) treatments across wet areas or streams, suitable woodcock habitat will be created along a moisture gradient that will provide a consistent supply of earthworms throughout summer. Even-age forest management treatments of more than or equal to 5 acres (2 hectares) will stimulate sprouting of shade-intolerant species to create ideal woodcock habitat. Short rotation cutting cycles of no more than 20 years ensures that forested habitat will not become too mature and will not experience a decline in woodcock use.

According to a Biological Review Report for Great Swamp NWR, the refuge's woodcock data (singing route surveys between 1985 and 2006) indicated relatively stable populations relative to declining statewide populations (USFWS 2006). Under the refuge's current Upland Habitat Management Plan (1988), a total of 477 acres were targeted specifically for woodcock management with four cover type needs (singing grounds, feeding, nesting, and roosting cover). Areas were identified to be cut on a staggered rotation to provide field, brush, and early successional stages. An additional 131 acres were targeted for brushland habitat to increase wildlife diversity (USFWS 2006). In addition to American woodcock, management of these habitat types also benefit a suite of wildlife species at the refuge. According to the Biological Review

Report (2006), field surveys suggest that the refuge supports fair numbers of brushland birds, including willow flycatcher, eastern kingbird, gray catbird, brown thrasher, eastern towhee, indigo bunting, and field sparrow.

Natural brushlands are among the most endangered ecosystems in the United States (DeGraaf and Yamasaki 2003). The refuge contains approximately 55 acres of natural brushlands. The refuge's naturally occurring shrub-swamp and wooded marsh habitat types range from seasonally wet brushland wetlands to permanently or semi-permanently flooded tussock sedge wooded marsh, containing shrubs and young trees growing on hummocks. These naturally occurring brushland habitats support many bird species of high priority in BCR 28 and 29 Plans during nesting and/or during migration, including blue- and golden-winged warblers, Canada warbler, field sparrow, willow flycatcher, and Eastern towhee. The golden-winged warbler, currently being considered for federal listing, occasionally utilizes the refuge. In addition to birds, priority herptiles (e.g., wood turtle, spotted turtle, bog turtle and Eastern box turtle and blue spotted salamander) and mammal (e.g., Indiana bat, little brown bat, and Northern long-eared bat) resources of concern benefit from these habitats.

Most wildlife associated with natural brushland and early successional habitats were once considered generalist species; however, these species have since been determined to be specialists in vegetation structure or area requirements (DeGraaf and Yamasaki 2003). One hundred thirty nine (139) species of reptiles, amphibians, birds, and mammals either prefer (17 species) or use (122 species) brushland and old field habitats (Oehler et al. 2006). Of 40 bird species associated with shrubland habitats, 22 are experiencing significant population declines in the eastern United States (Oehler et al. 2006). A few species in the region are limited to non-forested habitat types, including the northern harrier, savannah sparrow, and vesper sparrow (DeGraaf and Yamasaki 2003). Certain brushland bird species have not adapted to suburban conditions, such as brown thrashers, eastern towhees, and field sparrows, and as a result, are now declining across the region (DeGraaf and Yamasaki 2003). In addition, 58 species of butterflies and moths in the Northeast are dependent upon shrublands, 56 of which are considered rare (Oehler et al. 2006).

Early successional wildlife habitats have become critically rare in much of the eastern United States, especially in the Northeast, primarily due to land use changes (DeGraaf and Yamasaki 2003; Oehler 2003). Natural brushlands are among the most endangered ecosystems in the United States (DeGraaf and Yamasaki 2003). Regional threats to these habitats include forest succession, multiple mowings in a single growing season, invasive species, and clearing for agriculture, residential, and other urban uses. Early successional habitats are less common than they were in pre-settlement times in several regions of the Northeast, specifically southern and south-coastal New England and the coastal mid-Atlantic region. As early-successional habitats have declined, so have those bird species that are dependent upon those habitats. The refuge will continue to manage approximately 55 acres of natural brushlands. In addition, the refuge will consolidate the actively managed brushland habitats to create large (greater than 50 acre) patches. Small or isolated brushland patches that are difficult and costly to manage will be allowed to naturally succeed. The consolidation and reduced fragmentation of managed brushlands will result in improved habitat value for wildlife and a long-term reduction in maintenance costs.

The consolidation of the actively managed brushland habitats will benefit populations of regionally prioritized brushland bird species, including American woodcock, blue-winged warbler, prairie warbler, yellow-breasted chat, Eastern towhee, and field sparrow. Blue-winged warbler and American woodcock are two species that require successional areas for reproduction.

The blue-winged warbler is a species of national and regional conservation concern and is of the highest priority in BCR 28 and medium priority in BCR 29. This warbler is listed in Tier IA in PIF Physiographic Area 9 and high priority (Tier IB) in PIF Physiographic Area 10. A Tier IB designation indicates a species has "High Continental Concern and Low Regional Responsibility" (i.e., species for which this region can contribute to rangewide conservation objectives where the species occurs). The blue-winged warbler is somewhat of a generalist species that utilizes a variety of successional habitats that generally contain clumped shrubs and saplings. This species has a relatively large nesting territory, ranging from approximately 25 to 124 acres (USFWS 2001i); therefore, the consolidation of actively managed scrubshrub habitat will benefit breeding populations of the blue-winged warbler. Both the blue-winged warbler and American woodcock have been identified as PIF focal species for their association with a suite of avian species occupying successional habitats.

Prescribed burning is a cost effective and efficient tool used to restore, rejuvenate, and maintain wildlife habitat on refuges (USFWS 2008f; USFWS 2012a). Fire is known as a unique ecological process that shapes habitat structure and function, and under carefully planned conditions, it can mimic the ecological role of past fires (USFWS 2002b; USFWS 2012b). The objective of burning scrub-shrub habitats is to remove much or all of the standing vegetation and accumulated leaf litter, while leaving the rootstock and seed bank intact. With careful planning and execution, frequency and intensity of burns can be adjusted to achieve the desired plant structure (USDA 2007).

# **Strategies**

# Management of All Brushland Habitats

- Continue to conduct invasive species management, when necessary.
- Continue to periodically conduct breeding bird surveys in brushland communities to identify species and monitor trends, especially for birds of conservation concern.
- Re-evaluate all existing artificial nesting and roosting structures and only maintain those required to meet the biological needs of priority conservation species. Remove artificial structures for species whose populations are now stable; however, consider maintaining a select number of structures for wildlife observation, photography, and interpretive purposes.

# Management of Actively Managed Brushland Habitats:

- Where appropriate, use prescribed burning to maintain desired stage of succession.
- In conjunction with objective 2.1, cut select fragmented brushland fields more frequently to regress back to grasslands, where appropriate to create larger blocks of grassland habitat.
- Increase monitoring, early detection, and control of invasive species, especially in areas where change in management or land use occurs and along dispersal corridors.
- Perform rotational mowing and cutting on two to eight year cycles to maintain desired stage of succession and prevent succession to forest habitat.

GOAL 3:

Maintain a mosaic of wetland and upland forest, consisting of native understory species of varying densities and structure, to maximize the potential utilization by priority resources of concern.

# **Discussion**

Prior to European settlement, the composition and density of forests within the region may have been modified through fires set by Native Americans. Several land surveys conducted in the area in the early 1700s documented tree species such as swamp white oak, maple, poplar, beech, elm, and ash (Harris and Ziesing 2010). Prior to the Revolutionary War and through the early-1900s, much of the GSW was logged and cleared areas were then used for agriculture. By the mid-1800s, a majority of the lowest elevations in the basin may have been logged, and according to an 1899 report prepared by the New Jersey State Geologist, "cutting was most severe about 1850, and from 1850 to 1860 was the period of maximum deforestation" (Collins and Anderson, 1994). During the late-1800s, Great Swamp's woodlands were further logged. Repeated attempts of draining, ditching and stream alteration occurred through the mid-1900s; however, failure to effectively drain and manage flooding of the swamp eventually caused farming to be unprofitable and too difficult to maintain; therefore, many farmers moved away. By the 1940s and 1950s, many of the remaining farmhouses became occupied by non-farming families, commuters, and local business owners, and abandoned farm fields began to re-vegetate.

As discussed in section 3.1.5, the soil disturbances caused by agriculture resulted in soil homogeny (mixing) and depletion of key elements, such as carbon and nitrogen, which can last for decades or longer (Momsen 2007). In addition, late season harvests left agricultural soils exposed to harsh winter weather and subject to erosion. These soil impacts may have influenced current vegetation structure and composition. The dichotomy of vegetation patterns in the eastern (Wilderness Area) and western portions (Management Area) of the refuge reflect, in part, the differences in historic land use and land cover. The



Michael Stadelmeier

eastern portion of the present day refuge, while disturbed through logging, was not subject to the intensive soil and hydrologic alteration that resulted from agricultural practices. The western portion of the refuge has undergone soil disturbance from the clearing, ditching, and plowing associated with farming. As a result, the present day Wilderness Area vegetation patterns are consistent with the influence of post-glacial deposits that characterize the geologic history of the region. The pin-oak swamps and other vegetation communities of the western portion of the refuge more reflect post-colonization agricultural use (Momsen 2007).

The Northern Piedmont Plains contains approximately 82,780 acres (33,500 hectares or 129.3 square miles) of forest, including upland, wetland and riparian habitats (NJDEP 2008a). The largest patches of forested land occur in a scattered network of public natural lands, with the largest patch in Great Swamp NWR (NJDEP 2008a). The largest contiguous bottomland forested areas are located within the Wilderness Area of the refuge. These areas are dominated by red maple in the canopy. The Management Area of the refuge contains a mosaic of tracts of bottomland forest habitat, primarily in the southwestern and

western portions of the refuge. The majority of upland forested areas are centrally-located on the refuge and are dominated by American beech and oak species. Small upland "islands" of hardwood forest, dominated by American beech and chestnut oak, are also scattered throughout bottomland forest habitats within the Wilderness Area.

Loss of forested land and forest fragmentation due to development are two primary reasons for the decline in many forest-dependent bird species. Fragmentation of forested areas by means of development isolates stands from the main forest complex, increasing the amount of edge habitat and decreasing the amount of forest interior habitat. Negative effects associated with forest habitat fragmentation are well documented for breeding birds. Most forest interior species will only nest within a forest "core" that is at least 295 feet (90 meters) from the nearest forest edge. In addition, the forest core must be a minimum of about 25 acres (10 ha) in size (Dawson *et al.* 1993). Large tracts of contiguous forested areas are necessary to support breeding populations of migratory songbirds (Robbins, *et al.* 1989; Robinson *et. al.*, 1997) as well as forest dwelling raptors (Bosakowski *et al.* 1992; Bosakowski, 1994).

Fragmented forests are characterized by high levels of edge-related nest predation, brood parasitism, or both and prove undesirable for many area-sensitive species. In addition, forest fragmentation can facilitate the spread of invasive plant species that can dramatically change the habitat structure of the forest.

According to the 2008 NatureServ report, Great Swamp NWR contains approximately 4,550 acres of bottomland forest. The most contiguous bottomland forested areas are located within the Wilderness Area of the refuge (i.e., southeastern portion of refuge). These areas are dominated by red maple in the canopy. The Management Area of the refuge contains a mosaic of large tracts of bottomland forest habitat, primarily in the southwestern and western portions of the refuge. Based upon the 2008 NatureServ report, the refuge contains approximately 1,794 acres of upland hardwood forest. A majority of the upland forested areas are centrally-located on the refuge and are dominated by American beech and oak species. Small upland "islands" of hardwood forest, dominated by American beech and chestnut oak, are also scattered throughout bottomland forest habitats within the Wilderness Area.

Active management of forested areas in the Management Area consists primarily of invasive species control (i.e, Japanese barberry and Glossy buckthorn) and selective thinning to encourage understory growth. Although management in the Wilderness Area is already limited to non-mechanical and non-motorized techniques due to legal constraints, very little management occurs in these areas since this area historically experienced less land alteration and as a result, has experienced minimal presence of invasive species

Forests of Great Swamp NWR are known to support several priority resources of concern, including Indiana bat, barred owl, and various forest dependent birds (i.e., wood thrush). The Indiana bat is a federally and State-listed endangered species; the NJWAP has been targeted for increase in Piedmont populations of this species. The refuge is documented as having maternal roost colonies for Indiana bat in New Jersey (Kitchell 2008). Maternal roosts are typically established in agricultural areas with fragmented forests. Roosting by Indiana bat occurs within the Management and Wilderness Areas of the refuge where an interspersion of forests, brushland, open water, and wet meadow exists (Kitchell 2008). Foraging occurs primarily in and around forested habitats that include pole-stage mixed-oak forest, floodplain forest, upland forest, and forested wetlands (Butchkoski and Hassinger 2002; Gardner et al. 1991; Humphrey et al. 1977; Murray and Kurta 2004; Romme et al. 2002, Sparks et al. 2005). Pregnant or lactating bats forage primarily within wooded or riparian corridors, streams, associated floodplain forests, and impounded



**USFWS** 

bodies of water; however, they will sometimes use hedgerows, upland forest, early successional fields, and croplands (Kitchell 2008). Refer to section 3.6.1 for additional details on the habitat preferences and requirements of the Indiana bat.

The barred owl is a State-listed threatened species, which also has been targeted for increase in Piedmont populations in the NJWAP. Forests within Great Swamp NWR support a significant population of this species. Barred owls require large tracts of undisturbed forest dominated by mature and old growth stands and high canopy cover (Bosakowski et al.

1987; Bosakowski 1989). Barred owls prefer older stands but earlier stages of forest succession will be used if a suitable number of large diameter trees or snags is present (Allen 1987). In eastern North America, barred owls generally maintain established territories year-round with home ranging from 213 to 914 acres in size (Beans and Niles 2003). Although the barred owl is most often associated with densely forested woodlands, this species is not restricted to specific vegetative associations in their foraging activities. These owls have been documented foraging for amphibians traveling to and from vernal pools (Kenney and Burne 2002). Deciduous forests, especially riparian and lowland areas, are the most frequently recorded forest types for nesting throughout North America. A typical nest tree is tall, decadent, and has a suitable cavity or a nest site greater than 25 feet above the ground (Allen 1987). Barred owls have been known to use hawk nests when tree cavities are not available (Beans and Niles 2003). Owl sites were located a considerable distance (mean = 2,204 feet) from houses and other buildings (Bosakowski and Smith 1997), showing a significant avoidance of human disturbance and habitat alteration in northern New Jersey. This species demonstrates long-term site fidelity in areas that remained undisturbed (Bent 1937; Bosakowski et al. 1987).

The refuge supports various forest-interior breeding birds including wood thrush, eastern wood peewee, scarlet tanager, veery, and red-eyed vireo. The wood thrush is of the highest rank in BCR 28 and a high priority in BCR 29. Both PIF Physiographic Areas 9 and 10 designates this species as the highest (IA) priority. Wood thrush is listed as both a Bird of Conservation Concern and a Species of Regional Concern for the USFWS. Robbins (1979) estimated that a minimum area of 247 acres is required to support a viable breeding population of wood thrush. The forest patches required by this species for successful reproduction result in the protection of numerous other migratory and breeding forest interior birds at Great Swamp NWR.

The forest complex at Great swamp NWR is extremely important for large volumes of migratory songbirds, including but not limited to Cerulean warbler, Canada warbler, Prothonotary warbler, Louisiana waterthrush, veery, Cooper's hawk, red-headed woodpecker, Acadian flycatcher, and eastern screech owl.

#### Objective 3.1 Woodland Vernal Pool Habitat

Maintain and enhance 300 acres of vernal pool habitat (i.e., vernal pool and surrounding buffer) for blue-spotted salamander and other obligate vernal pool species, and where possible, maintain a 1,000-foot vegetated buffer around each vernal pool (NJDEP 2004). Buffers should consist of native vegetation and vernal pools should contain approximately 1 to 4 feet of isolated seasonal standing water with a 10 to 30 percent shrub component.

#### Rationale

The refuge contains approximately 35 acres of vernal pool habitat. Vernal pools are essential habitat for portions of the life cycles of many species, and are also the favored habitat for considerably more species, particularly amphibians, that use them for breeding and foraging in an area of reduced predation (Kenney and Burne 2002). Vernal pool habitats support many other priority species, including spotted turtles and wood turtles, and may occasionally be utilized by barred owls for foraging. Vernal pools are indispensable to biodiversity both locally and globally. In New Jersey, seven species are dependent on vernal pools (i.e., obligate vernal pool species), including the blue-spotted salamander and wood frog (NJDFW 2008). In New Jersey, threats to vernal pool habitat include development, which often results in filling and clearing of surrounding vegetation; change in hydrology due to irrigation wells; overuse of fertilizers and pesticides; and mosquito control efforts (biological, chemical, and hydrological changes). Roadways near vernal pool habitats also contribute to high mortality due to vehicular traffic during annual migrations by amphibian species. Protection, maintenance, and enhancement of vernal pools, as well as the surrounding vegetated buffer, is critical for vernal pool-dependent wildlife. The refuge's vernal pools are monitored annually in early spring for amphibian presence and reproduction as part of an on-going USGS study. Habitat management of the vernal pools includes tree thinning and installation egg mass attachment sites, such as branches.

The blue-spotted salamander is a State listed endangered species. Additionally, this species is listed in the NJWAP; however, it is not identified for the Piedmont Region. The blue-spotted salamander breeds during late winter and early spring in woodland vernal pools, marshes, swamps, and drainage ditches. Blue-spotted salamander larvae develop for about 2 to 4 months in a vernal pool before metamorphosing into terrestrial juveniles. The terrestrial adult utilizes rotting logs and deep humus for cover around vernal pools and in forested wetlands, slightly above the water level (Kenney and Burne).

Vernal pool habitats support many other priority species, including spotted turtles and wood turtles, and may occasionally be utilized by barred owls for foraging. Additionally, the wood duck, a high priority species in BCR 29, may also utilize vernal pools as nesting habitat. The spotted turtle is a State-listed species of Special Concern and a goal for maintaining the population has been established in the Piedmont Region under the NJWAP. Research has demonstrated that vernal pools provide important foraging areas for spotted turtles (Colburn, 2004). Spotted turtles spend considerable amounts of times in vernal pools during early spring (March and April) feeding on amphibian eggs, invertebrates, and other sources of food. These turtles also utilize vernal pools for basking and breeding (Kenney and Burne).

The wood turtle is a State-listed Threatened species. Additionally, a goal for increasing the population has been set in the Piedmont Region under the NJWAP. The wood turtle is a riparian species and typically uses a mosaic of wetland and upland habitats in the vicinity of its stream habitat; however, this species often uses vernal pools located in the vicinity of streams during early spring to feed on amphibian eggs, larvae, and invertebrates (Kenney and Burne).

The barred owl is a State-listed Threatened species and a goal for increasing the population has been set in the Piedmont Region under the NJWAP. In Northern New Jersey, barred owls inhabit mature, mixed deciduous wetland or riparian forests and prefer flat, lowland terrain (Beans and Niles, 2003). Nocturnal owls have been documented foraging for amphibians traveling to and from vernal pools (Kenney and Burne).

# **Strategies**

- Continue to protect all known vernal pools and maintain surrounding intact forest. Map locations of, and protect any new vernal pools located on the refuge. Evaluate newly identified vernal pools for presence of indicator species (i.e., fairy shrimp, wood frogs, and blue-spotted salamanders).
- Continue to conduct population surveys (i.e., egg mass counts of blue-spotted salamanders and wood frogs) at vernal pools to monitor trends in indicator species activity.
- Periodically inventory and monitor snags. Continue to allow dead trees and snags to persist (i.e., no cutting or removal), to provide additional microhabitats (e.g., natural cavities), for various wildlife species, including bats, woodpeckers, owls, and other wildlife species, as well as future cover and egg site attachment sites for amphibians.
- Continue to monitor, maintain, and restore vernal pool habitat, where practical. Document the extent that invasive plants are occurring in vernal pool habitat and carry out targeted control when necessary. Enhance condition of poor-quality vernal pools [i.e., add thin, long branches and twigs to provide amphibian egg laying sites, maintain large woody debris, brush piles, and rock piles in surrounding forest to provide moist protected cover for adult amphibians, and carry out habitat restoration activities (i.e., native shrub plantings and tree girdling to open the canopy, create snags, and increase percentage of shrub cover) as needed].

# **Objective 3.2 Riparian Corridors**

Where practical, maintain a minimum of a 492 foot (150 meter) wide (Fischer 2000) buffer of riparian corridor along all of the streams on the refuge, including floodplain and swamp forest, dominated by native species, such as American sycamore, pin oak, American elm, and Southern arrowwood, to maintain connectivity of mature bottomland hardwood forest and riverine habitat; to protect the water quality of the Great Brook, Loantaka Brook, Black Brook, Primrose Brook and the Passaic River; to provide roosting and foraging habitat for Indiana bat; and to provide nesting habitat for barred owl, wood duck, wood turtle, and other species of conservation concern.

# Rationale

Riparian corridors, including floodplain and swamp forest habitat types, support numerous forest dependent bird species, bat species, and freshwater fisheries. The Indiana bat, a State- and federally listed endangered species, utilizes riparian corridors at Great Swamp NWR for foraging and roosting (see Objective 3.3 for additional information and details on habitat use) (Kitchell 2008). The barred owl is a State-listed threatened species. Additionally, a goal has been established by the NJWAP to increase the barred owl population in the Piedmont region of New Jersey (see Objective 3.3). The State-threatened wood turtle utilizes the aquatic portions of the riparian corridor for foraging and reproduction. The wood turtle also utilizes submerged riparian root systems for brumation and are found in mid-successional forest dominated by oaks, red maple and black birch. Wood turtles have declined in many historic sites in New Jersey due to habitat loss and stream degradation (Beans and Niles, 2003). Wood turtles generally require undisturbed pollutant-free habitats, often at least 0.5 miles away from development (Beans and Niles, 2003). The wood duck has long been historically and successfully managed at Great Swamp NWR and is associated with the refuge purpose. Wood ducks are a cavity-nesting species that may nest in forests typically within 600 feet of slow moving streams or other standing water. The wood duck is a species listed as high priority in BCR 29 and the NJWAP seeks to maintain populations of this species within the Piedmont. Additional forest bird resources of concern that utilize riparian forest habitats at Great Swamp

NWR for foraging and/or nesting include Louisiana waterthrush, red-headed woodpecker, hooded merganser, Cooper's hawk, rose-breasted grosbeak and yellow-throated vireo. The cerulean warbler and over a dozen other warbler species identified on the Great Swamp Resources of Concern list may also utilize the riparian habitats during migration.

In addition to preventing water quality degradation through nutrient, sediment and pollutant control, riparian corridors allow wildlife to move between habitat patches. The best corridors are those that are the widest possible and those that connect the largest patches of habitat. Forest interior and neotropical migrant birds, although able to disperse effectively, have been found to have a higher probability of using wider corridors (Keller, *et al.* 1993). Hodges and Krementz (1996) recommend that the minimum corridor width be no less than 330 feet (100 meters) in width.

The improvement, stabilization, protection and maintenance of riparian corridors will also benefit aquatic fauna, particularly freshwater fisheries and macroinvertebrate species. Riparian vegetation species provide an important food base for benthic organisms that break down fallen organic matter, making this material available to other aquatic organisms. Riparian vegetation shades stream corridors, which provides suitable trout habitat while supplying adequate root mass for bank stabilization. The native brook trout (*Salvelinus fontinalis*), a refuge resource of concern, depends on small, cold and clear streams. Brook trout cannot tolerate temperatures greater than 77.5 degrees Fahrenheit (25.3 degrees Celsius), with a maximum temperature for self-sustaining populations at about 66.2 degrees Fahrenheit (19 degrees Celsius) (Detar 2007). One resident fish species, commonly found in streams of the refuge, typically associated with brook trout is the blacknose dace (*Rhinichthys atratulus*). The protection and improvement of stream health and aquatic resources will contribute to biodiversity of the refuge.

These riparian corridor habitats of Great Swamp NWR may be interspersed with patches of shrub and emergent wetland, including the floodplain pool association (see chapter 3 for a full description). The floodplain pool association is a narrow herbaceous community located between streams and the adjacent forested habitat. The floodplain pool association may be particularly important for a variety of aquatic amphibians and is identified as globally imperiled (Sneddon, 2008).

#### **Strategies**

- Continue to conduct invasive species management, as necessary.
- Continue to allow dead trees and snags to persist (i.e., no cutting or removal), which will provide additional microhabitats (e.g., natural cavities), for various wildlife species, including bats, woodpeckers, owls, and other wildlife species.
- Continue selective cutting using chainsaws or other techniques.
- Continue to maintain existing Atlantic white cedar plantings.
- Evaluate and reduce the number of wood duck nest boxes.

# **Monitoring Elements:**

Inventory and monitor snags for wood ducks.

- Continue to conduct vegetation and wildlife surveys, such as Indiana bat surveys, to monitor trends, especially for species of conservation concern.
- Continue to cooperate with partners, students, and volunteers to conduct vegetation and wildlife surveys, such as bat emergence counts.

# **Objective 3.3 Bottomland Forest**

For the life of the plan, maintain 3,700 acres of mature and late successional stages of bottomland forest consisting of a mix of native vegetation of pin oak, red maple, swamp white oak, shagbark hickory, black gum, American elm, sweet gum, and green ash in the canopy with understories of Southern arrowwood, hornbeam, and sweet pepperbush at varying densities. Target high priority areas for removal of invasive plants, based upon level of threat and potential for re-colonization, and prevent the establishment of invasive species in unaffected areas to maintain biodiversity and ecosystem health. Bottomland forest patches should be large and contiguous (with other patches of both wetland and upland forest) to the greatest extent practicable. Patches in excess of 700 acres should be maintained at the refuge to provide ideal nesting habitat for barred owl, wood thrush and numerous other forest interior breeding species. Maintenance of mature bottomland forest, containing both dead and dying trees, will also provide roosting habitat for Indiana bat and other bat species.

#### Rationale

The Indiana bat is a federally and State-listed endangered species. Additionally, a goal for increasing this population was also set for the Piedmont Region under the NJWAP. Great Swamp NWR is documented as having one or more maternal roost colonies for Indiana bat in New Jersey (Kitchell 2008). Maternal roosts are typically established in agricultural areas with fragmented forests. Roosting by Indiana bat occurs within the Management and Wilderness areas of the refuge, where an interspersion of forests, shrubland, open water, and wet meadow exists (Kitchell 2008). Roost trees are found within a variety of forested habitats, including wetlands and riparian areas, and primarily include snags or nearly dead trees with peeling or exfoliating bark. Primary roost trees are of large diameter (greater than 22 inches dbh) in open

areas with high exposure to sunlight, while alternate roosts are generally smaller in diameter and located within forest interior (Kitchell 2008). Foraging occurs primarily in and around forested habitats that include pole-stage mixed-oak forest, floodplain forest, upland forest, and forested wetlands (Butchkoski and Hassinger 2002, Gardner et al. 1991, Humphrey et al. 1977, Murray and Kurta 2004, Romme et al. 2002, Sparks et al. 2005). Pregnant or lactating bats forage primarily within wooded corridors, streams, associated floodplain forests and impounded bodies of water, but will sometimes use hedgerows, upland forest, early successional fields and along croplands (Kitchell 2008).



USFWS/Nell Baldaccino

The barred owl is a State-listed threatened species, which has also been given a goal of increasing Piedmont populations in the NJWAP. Barred owls require large tracts of mature interspersed wetland and upland forest. In eastern North America, barred owls generally maintain established territories year-round,

with home ranging from 213 to 914 acres (86 to 370 ha) in size (Beans and Niles, 2003). Forests within Great Swamp NWR support a significant population of this species.

The wood thrush is of the highest rank in BCR 28 and is a high priority in BCR 29. Both PIF Physiographic Areas 9 and 10 designate this species as the highest (IA) priority. Wood thrush is listed as both a Bird of Conservation Concern and a Species of Regional Concern for the USFWS. Robbins (1979) estimated that a minimum area of 247 acres (100 ha) is required to support a viable breeding population of wood thrush. The protection of forest patches of sufficient size and connectivity results in the protection of numerous other migratory and breeding forest interior bird species at Great Swamp NWR, including but not limited to Cerulean warbler, Canada warbler, Prothonotary warbler, Louisiana waterthrush, veery, Cooper's hawk, red-headed woodpecker, Acadian flycatcher, and Eastern screech owl. Red-shouldered hawks are listed as endangered (breeding) in New Jersey and have been recorded nesting in Great Swamp NWR, but were not chosen as a focal species due to the limitations on forest expansion. Additionally, the maintenance of large tracts of forested land for barred owl will benefit red-shouldered hawk.

In the early 1900s, the wood duck population was reduced to exceedingly low levels due to over harvesting. The Migratory Bird Treaty Act, harvest regulations, and management actions have allowed the wood duck population to increase dramatically. In the Northeast, wood duck populations have increased in response to recovering beaver populations, the use of artificial nesting boxes, and increasing amounts of mature cavity trees. Approximately 7,800 juveniles are produced annually in nest boxes at all Region 5 refuges combined, or 0.24 percent of the fall population of juvenile birds. Great Swamp NWR contains approximately 200 wood duck nest boxes that are primarily maintained and monitored by volunteers (USFWS 2006e). The overall contribution of the wood duck box program should be assessed to determine the refuge's contribution to the local population. Volunteer resources may be more valuable and beneficial in other management programs, such as invasive species detection and control. Although wood ducks are ranked a "high priority" in BCR 29, the refuge contains high quality snags and mature cavity trees which provides natural habitat for many cavity dwelling or snag-dependent species, including wood ducks, redheaded woodpeckers, screech owls, and bats. Continuation of the wood duck box program may no longer be necessary.

Threats to bottomland forest in New Jersey include habitat fragmentation; invasive species, especially Japanese stiltgrass; development and associated encroachment; change in hydrology (i.e., increase in flooding, siltation, erosion) due to development; browsing pressure by white-tailed deer; forest succession to a climax stage (impediment to regeneration); and parasites, disease, and infestations, such as gypsy moth, Dutch elm disease, bacterial leaf scorch, and chestnut blight.

Active management of forested areas in the Management Area consists primarily of invasive species control (i.e., Japanese barberry and Glossy buckthorn) and selective thinning to encourage understory growth. Although management in the Wilderness Area is already limited to non-mechanical and non-motorized techniques, very little management occurs in these areas since this area historically experienced less land alteration and as a result has fewer occurrences of invasive species.

#### **Strategies**

- Continue to conduct invasive species management, as necessary.
- Continue to allow dead trees and snags to persist (i.e., no cutting or removal), which will provide additional microhabitats (e.g., natural cavities), for various wildlife species, including bats, woodpeckers, owls, and other wildlife species.
- Continue selective cutting using chainsaws or other techniques.
- Reconfigure vegetative communities to maximize patch size, reduce fragmentation, and optimize wildlife use and value.
- Increase monitoring and early detection of forest disease and pests, including sudden oak death syndrome and emerald ash borer.
- Where feasible and practical, use feathered edges to create softer transitions between forest and adjacent habitats.
- Evaluate the ecological value of the wood duck box program to determine its contribution to the local population.
  - Identify and remove boxes that are not generally productive, attract non-desirable species, are prone to dump nesting, or are subject to high predation.
  - Less valuable boxes that become old and dilapidated should not be replaced.
  - Combine box removal activities with public outreach effort, emphasizing the importance of high quality snags for cavity nesting species, including wood ducks, red-headed woodpecker, and bats.
  - Consider maintaining a select number of structures for the purpose of providing wildlife observation, photography, and interpretative opportunities.

#### **Monitoring Elements:**

- Continue to conduct vegetation and wildlife surveys, such as Indiana bat surveys, to monitor trends, especially for species of conservation concern.
- Continue to cooperate with partners, students, and volunteers to conduct vegetation and wildlife surveys, such as bat emergence counts.

#### Objective 3.4 Mature Upland Forest

Provide 1,700 acres of mature-late successional upland forest dominated by native species of oak, hickory and beech to benefit migratory breeding birds, including Eastern wood pewee, scarlet tanager and wood thrush. Focus forest management and restoration on parcels within 500 acre blocks of forest or more, if possible, with an emphasis on those parcels with minimal edge habitat, and maintain forests in close proximity to one another.

#### Rationale

The Eastern wood pewee is a high priority species in BCR 29, a moderate priority in BCR 28, and a high regional priority in PIF Physiographic Area 9. Additionally, a goal to increase the population of this species was set for the Piedmont Region under the NJWAP. The Eastern wood pewee is a generalist species that occupies primarily deciduous, evergreen, and mixed woodland types, but will also utilize open, park-like conditions on xeric sites with limited canopy cover and low shrub densities (Robbins and others, 1989; McCarty 1996). This species will also utilize small forest fragments; however, it may require a minimum amount of forest in the landscape (60 to 90 percent with optimal levels between 80 and 90 percent in 0.62 mile radius).

The scarlet tanager is a moderate priority in BCR 28, highest priority in PIF Physiographic Area 9, and high priority in PIF Physiographic Area 10. A goal to increase the population of this species was set for the Piedmont Region under the NJWAP. This species prefers mature forest, especially where oaks are common, but may occur in young successional woodlands. Scarlet tanagers prefer to nest in large trees with horizontal limbs and small branches (Mowbray, 1999; Stokes, 1983). Notably, as the amount of forest in the surrounding landscape block decreases below 70 percent, the minimum area required by tanagers increases as the amount of forest in the landscape is reduced.

The wood thrush is of the highest rank in BCR 28 and is a high priority in BCR 29. Both PIF Physiographic Areas 9 and 10 designate this species as the highest (IA) priority. Refer to *Objective 3.3 – Bottomland Forest* above for additional details and habitat requirements.

Threats to upland forests in New Jersey include habitat fragmentation; invasive species, especially Japanese barberry and garlic mustard; urban sprawl, development and associated encroachment; browsing pressure by white-tailed deer; and parasites, disease, and infestations (i.e., gypsy moth, Dutch elm disease, bacterial leaf scorch, and chestnut blight).

Large tracts of contiguous forested areas are necessary to support breeding populations of migratory songbirds (Robbins et al. 1989; Robinson et al. 1997), as well as forest dwelling raptors (Bosakowski et al. 1992; Bosakowski 1994). Most forest interior species will only nest within a forest "core" that is at least 295 feet from the nearest forest edge. In addition, the forest core must be a minimum of about 25 acres in size (Dawson et al. 1993). Multiple regional plans stress the importance of developing larger contiguous or core mature forest patches within the regional landscape (Northern Piedmont Plains). Various forest interior species are expected to directly benefit from the consolidation of forest habitat, including wood thrush, scarlet tanager, Acadian flycatcher, and a number of warblers (e.g., Canada warbler, cerulean warbler, black-and-white warbler, and Kentucky warbler, among others).

Loss of forested land and forest fragmentation due to development are two primary reasons for the decline in many forest-dependent bird species. Fragmentation of forested areas by means of development isolates stands from the main forest complex, increases the amount of edge habitat, and decreases the amount of forest interior habitat. Negative effects associated with forest habitat fragmentation are well documented for forest interior breeding birds (Whitcomb et al. 1981; Robinson et al. 1995). Fragmented forests are characterized by high levels of edge-related nest predation and brood parasitism, and prove undesirable for many area-sensitive species, including Arcadian flycatcher, Louisiana waterthrush, prothonotary warbler, wood thrush, veery, and scarlet tanager (Rich et al. 1994; Robinson et al. 1995). In addition, forest fragmentation can facilitate the spread of invasive plant species that can dramatically change the habitat

structure of the forest. We will consolidate habitats into larger patch sizes, which will reduce fragmentation and edge effects and associated ecological impacts.

Feathered edges, also known as cut-back borders, may be used to create a softer ecotonal transition between mature forest and adjacent habitat types like grassland, scrub-shrub, or wetland. In general, feathered edges are at least 50 feet wide with a rough, irregular edge composed of various young trees, shrubs, vines, and herbaceous plants (Arbuthnot 2008; USDA undated). Feathered edges can serve as important travel and dispersal corridors, and can reduce fragmentation effects (Arbuthnot 2008). Feathered edges provide important nesting, foraging, and escape cover for a variety of wildlife species. In addition, feathered edges improve flowering plants for pollinators and soft mast producing shrubs for wildlife food (Oehler et al. 2006; USDA undated).

Active management of forested areas in the Management Area consists primarily of invasive species control (i.e., Japanese barberry and Japanese wisteria) and selective thinning to



USFWS

encourage understory growth. Although management in the Wilderness Area is already limited to non-mechanical and non-motorized techniques, very little management occurs in these areas since this area historically experienced less land alteration and as a result has fewer occurrences of invasive species.

# **Strategies**

- Continue to conduct invasive species management, as necessary.
- Continue to allow dead trees and snags to persist (i.e., no cutting or removal), which will provide additional microhabitats (e.g., natural cavities), for various wildlife species, including bats, woodpeckers, owls, and other wildlife species.
- Continue selective cutting using chainsaws or other techniques.

#### **Monitoring Elements:**

- Continue to conduct vegetation and wildlife surveys, such as Indiana bat surveys, to monitor trends, especially for species of conservation concern.
- Continue to cooperate with partners, students, and volunteers to conduct vegetation and wildlife surveys, such as bat emergence counts.
- GOAL 4 Provide opportunities for visitors of all ages and abilities to enjoy wildlife-dependent recreation, appreciate the cultural and natural resources of Great Swamp National Wildlife Refuge, and increase their understanding and support of the refuge's mission.

# **Objective 4.1 (Hunting)**

Maintain the deer population at a level that does not negatively impact wildlife habitat and the integrity of ecological communities and provide quality, safe, compatible hunting opportunities according to State regulations and seasons through a refuge permit system. Provide additional hunting opportunities to the public and promote awareness regarding the ecological benefits of hunting.

#### Rationale

Hunting is one of the six priority public uses to receive enhanced consideration on National Wildlife Refuges in accordance with the Refuge Improvement Act of 1997 and as such needs to be considered at each refuge. If deemed compatible, refuges have a proactive responsibility to provide safe, high-quality public hunting opportunities. Hunting is recognized in the Refuge System as a healthy, traditional outdoor past time, and is deeply rooted in our American heritage.

Hunting opportunities within Northern New Jersey and particularly in the vicinity of Great Swamp NWR are continually reduced by expanding land development and loss of hunting opportunity. As a result of the local reduction of available hunting lands, the demand for hunting on public lands has increased. During the USGS visitor survey, 24 percent of those surveyed identified hunting as an activity they have participated in at the refuge during the past 12 months. With this in mind, the refuge seeks to provide this quality experience to all interested participants, including groups that have limited hunting access or opportunity, such as youths and disabled individuals.

The refuge will provide two separate and distinct white-tailed deer hunting seasons, including a fall archery (bow) season each October and a firearm season each November. Archery provides the refuge with an additional tool for deer management that does not disrupt current levels of access or reduce the refuge experience for non-hunting visitors. The refuge also proposes the addition of spring wild turkey (*Meleagris gallopavo silvestris*) hunt, which will include a one-day youth hunt at the end of April followed by a regular hunt during a one-week period in late May. Spring turkey hunting will be conducted within the framework of New Jersey State regulations, federal regulations in 50 CFR pertaining to the upland game hunting, and refuge-specific regulations. Season dates and bag limits will be managed to ensure that refuge hunts are compatible with the principles of sound wildlife management and otherwise in the public interest, and will be modified, as needed, on an annual basis. Allowing turkey hunting at the refuge will provide a new and sustainable wildlife-dependent recreational opportunity to the public without interference or additional limits on other wildlife-dependent uses of the refuge.

Fall archery hunting will be allowed on approximately 5,000 acres of the refuge, or about 65 percent of the total area (7,768 acres), which includes the Wilderness Area east of Long Hill Road and Management Area south of White Bridge Road, with exception of land designated as "Safety Zone" or "No Entry." Firearm hunting will continue to be allowed on approximately 6,376 acres of the refuge, or about 82 percent of the total area, which includes the Wilderness and Management Areas, with exception of land designated as "Safety Zone" or "No Entry." Similar to archery hunting, wild turkey hunting will be allowed on approximately 5,000 acres of the refuge or about 65 percent of the total area, which includes the Wilderness Area east of Long Hill Road and Management Area south of White Bridge Road, with exception of land designated as "Safety Zone" or "No Entry."

The additional Great Swamp NWR hunting opportunities provided will expand wildlife-dependent recreational opportunities without reducing access or other non-hunting wildlife opportunities at the refuge. Hunting opportunities at the refuge will be designed to provide the widest range of opportunities with safe,

high-quality hunting conditions. These conditions include reasonable harvest expectations, low hunter densities with few conflicts between hunters, relatively undisturbed wildlife, and limited disruption from or use of mechanized equipment.

As is done with the existing hunting program at the refuge, populations of hunted wildlife will be closely and regularly monitored. Parameters of the hunt, including seasons and limits, will be adjusted as needed to maintain healthy populations of hunted wildlife.

- Continue to host annual deer hunt consisting of 1 day youth and 4 day regular season.
- Continue to coordinate with adjacent land managers, including county environmental education centers and NJDFW to encourage cooperative, managed deer hunts.
- Continue to permit use of shotgun and muzzleloader.
- Continue to use antlerless-deer-first or either-sex harvest strategies to regulate the harvest of fawnbearing females to control deer numbers and protect wildlife habitat.
- Continue to adjust bag limits to allow for an increase or decrease in antierless harvest, depending on the refuge deer population.
- Continue to evaluate new land acquisitions and incorporate those lands deemed suitable into the hunting program. Addition of new hunting lands will be contingent on a change in the Code of Federal Regulations.
- Continue to provide parking in designated areas for hunting.
- Continue to conduct deer spotlight surveys to obtain population trend data.
- Continue to provide special accommodations to individuals possessing a State disabled hunting license/permit, or a Golden Access Passport, if they qualify.
- Within 2 years, complete the requirements to open a fall archery hunt for white-tailed deer, which will precede the current shotgun and muzzleloader season. This hunt will occur within the Wilderness Area and on refuge lands south of White Bridge Road. The target goal is to maintain levels of deer at 18 to 20 per square mile.
- Within 2 years, complete the requirements to open a spring wild turkey hunt for gobblers (males) in the Wilderness Area and on refuge lands south of White Bridge Road. The hunt will sustain low daily densities of hunters. There will be no fall hunt for wild turkey.
- Provide a one-day youth hunt for turkey during the spring season.
- Collect data on the refuge's turkey population through regular winter and spring counts.
- Use data about the turkey population to set initial bag limits and revise over time as necessary.

- The additional hunts proposed will not result in changes to public access such as additional trail closures of the refuge to the non-hunting visitors.
- Coordinate with Somerset and Morris County EECs to synchronize hunting periods to maximize deer harvest and avoid use conflicts.
- Promote outreach and education programs to increase understanding of the impacts of overabundant deer and other species and the role hunting can play in wildlife management and outdoor recreation.
- Provide additional hunting opportunities for various sectors of the population including veterans and disabled individuals (days, access, hunting blinds, etc.).

# **Objective 4.2 (Fishing)**

Fishing will continue to not be permitted on the refuge.

#### Rationale

Although fishing is identified in the Improvement Act as a priority public use ("Big Six" public use); multiple resource, access and safety issues at Great Swamp NWR have resulted in the activity not being allowed.

Although the refuge has found some evidence of unauthorized fishing, demand for the activity on the refuge has remained limited. Amongst the general visitor population, approximately 75 percent of those surveyed did not consider fishing "somewhat important" or "very important" when visiting Great Swamp NWR. The largest proportion of visitors surveyed (45 percent) considered fishing "very unimportant" with reference to their visit (Sexton et al. 2012). In addition, off-site fishing derbies previously hosted by the refuge were discontinued as interest and participation in the program declined.

Some of the larger open waters, such as the Passaic River, support a warmwater fishery dominated by panfish, pickerel, black crappie, largemouth bass, catfish, and carp. Trout are stocked by the State in the Passaic River starting at the bridge on White Bridge Road and some points downstream. Stocking only occurs in the spring when water temperatures are cooler for trout survival. The opportunities for fishing at the refuge are limited by on-site conditions. Access to fishing areas, where evidence of fishing has been identified, is limited by lack of available parking opportunities. Some of these locations are potentially hazardous for fishing due to their proximity to busy roads. Expanded safe access to fishing areas will likely require new trails and parking areas, and could not be achieved without impacts to refuge resources. A few small ponds on the refuge may have fish, but access is limited and/or ponds are located in areas not opened to the public because of wildlife disturbance issues. If wildlife disturbance were not an issue, overall, there is very limited fishing opportunity currently available.

Multiple offsite organizations and locations are generally well suited to meet local demand for fishing opportunities. The Somerset County Environmental Education Center, a close partner of Great Swamp NWR, provides a quality alternative to fishing on the refuge. The Center provides designated fishing access and parking areas on the far bank of the Passaic River immediately west of the refuge. Fishing in the river is also allowed. As mentioned above, off-site stocking occurs at the White Bridge Road Bridge (Passaic River). Other opportunities for fishing that have been discussed, such as expansion of open water

and stocking of existing refuge ponds are limited by resource allocation and an anticipated complex wetland and environmental permitting process.

# **Strategies**

Continue to enforce the "no fishing" policy.

# Objective 4.3 (Wildlife Observation, Photography and Public Access)

Provide high quality wildlife observation and photography opportunities by facilitating various forms of access. Allow pedestrian and some vehicular access to large portions of the refuge in ways that minimize impacts to wildlife. Access may continue to be expanded in special circumstances such as during the annual deer hunt or through the issuance of a SUP. Enhance or expand the variety of wildlife observation and photography opportunities and improve the quality of access while minimizing user conflicts and impacts to wildlife.

#### Rationale

Wildlife observation and nature photography represent two of the six priority public uses ("Big Six" public uses) identified in the National Wildlife Refuge System Improvement Act of 1997. The refuge offers many opportunities to view and photograph wildlife, plants, and habitats. The refuge permits the public to use several different modes of access to facilitate opportunities for wildlife observation and photography. The permitted modes of access have been determined to minimize user conflicts and impacts to the refuge's resources.

During the first CCP scoping period, individuals and members of various organizations expressed interest in expanding public access through the creation of new trails and parking areas; maintaining existing trails, boardwalks, and blinds; and improving and maintaining the WOC, access roads, and Pleasant Plains Road. The FWS is constantly trying to achieve a balance between protecting wildlife and offering a quality visitor experience.

We will extend existing trails, provide limited access to existing service roads, and create new trails; provide additional parking and pull-offs; expand the Wildlife Tour Route; and construct observation towers. Providing increased opportunities for the public on the refuge promotes visitor appreciation and support for refuge programs as well as habitat conservation efforts in the GSW and region.

- Expand Wildlife Tour Route from Great Brook Bridge to the Visitor Center.
- Provide additional pull-offs or parking opportunities along the Wildlife Tour Route and White Bridge Road for additional wildlife observation and photography opportunities.
- Evaluate and determine ways to encourage visitors to explore the refuge beyond the Visitor Center, such as the Wilderness Area, WOC, Wildlife Tour Route, and the Headquarters.
- Create additional pollinator gardens within areas viewable to the public to promote awareness of native plants and pollinators.

- Construct two observation towers for viewing and teaching opportunities of impoundments and moist soil units. Observation towers will be located near the display pond by the Headquarters and at the WOC.
- Construct additional trails at the Visitor Center for wildlife viewing and educational opportunities.
- Increase communication between individuals staffing the WOC and the Visitor Center during high visitation periods to better direct visitors, reduce overcrowding, and improve visitor's experiences.
- Increase maintenance of or renovate blinds at the WOC, when necessary, to improve visitor's experience.
- Coordinate with partners to provide refuge visitors with additional access opportunities (i.e., closed areas, after-hours tours, etc.) by taking advantage of existing programs, such as the Raptor Trust's Owl Prowl.
  - Consider jointly sponsoring events with partners.

#### Objective 4.4 (Non-Wildlife Recreational Opportunities)

Continue to allow select non-wildlife dependent recreational activities that have been determined appropriate and compatible. Certain non-wildlife dependent recreational activities are permitted in very specific locations to avoid impacts to wildlife, plants, and habitats.

#### Rationale

Some recreational activities are not dependent on the presence of fish and wildlife, nor dependent on the expectation of encountering fish and wildlife. Although not directly related to wildlife, non-wildlife dependent activities draw visitors and ultimately promote appreciation for the refuge, its resources, and the Refuge System. Some non-wildlife dependent recreational activities are disruptive or harmful to fish, wildlife or plants, or may interfere with the use and enjoyment of a refuge by others engaged in wildlife-dependent recreation. These uses may more appropriately be conducted on private land or other public lands not specifically dedicated for wildlife conservation. All non-wildlife dependent recreational activities must be determined appropriate in accordance with the Policy on Appropriateness (603 FW1) and compatible in accordance with the Policy on Compatibility (603 FW 2).

- Continue to permit jogging, bicycling, and horseback riding on the 2.5 mile section of Pleasant Plains Road that is owned and controlled by the refuge.
- Continue to permit walking of properly licensed, leashed dogs on the 2.5 mile section of Pleasant Plains Road that is owned and controlled by the refuge, as well as in designated parking areas, including the Visitor Center and WOC parking lots.
- Continue to issue SUPs on a case-by-case basis.
- Allow virtual (i.e. no physical objects placed on the refuge) geo-caching to promote awareness and use
  of the refuge.

Continue to allow cross-country skiing and snow-shoeing in areas open to the public.

# **Objective 4.5 (Environmental Education)**

Moderately expand standard-based educational opportunities, programming, and materials for all educational levels; and increase opportunities for urban populations.

# Rationale

Environmental education is identified in the National Wildlife Refuge System Improvement Act of 1997 as a priority public use ("Big Six" public use). Environmental education in the Refuge System incorporates onsite, off-site, and distance-learning materials, activities, programs, and products that address the audience's course of study, the mission of the Refuge System and the management purposes of the refuge. The goal of environmental education is to promote awareness of the basic ecological foundations for the interrelationships between human activities and natural systems. Through curriculum-based environmental education, both on- and off-refuge, refuge staff and partners hope to motivate students and other persons interested in learning the role of management in maintaining healthy ecosystems and conserving our fish and wildlife resources.

The refuge will work to expand its Visitor Services staff to increase and improve environmental education programming. This will allow the refuge to reach more teachers and students each year and develop new multidisciplinary programs that meet State curricula standards. In addition, we will expand the Visitor Center hours of operation contingent upon additional staffing. The Visitor Center is currently open four

days a week, specifically Thursdays-Fridays (noon to 4 PM) and Saturdays-Sundays (10 AM to 4 PM). The Friends of Great Swamp Nature Shop, which is located in the Visitor Center and staffed solely by volunteers, is also open during these times.

The refuge will continue to encourage volunteers and partners to provide on- and off-site programs and environmental education materials. In addition, the refuge will create new and enhance existing partnerships with educational institutions, county education centers, and other organizations. The internship program will be expanded by providing additional opportunities



William Lynch

for students to gain a valuable learning experience and to help meet college employment program requirements.

- Increase Visitor Services staff to four full-time employees.
- Increase environmental education opportunities by providing up to five programs per year at the refuge and three programs per year off the refuge.
- Within 3 years, provide at least 2 on-site environmental education opportunities for nearby urban communities, such as Morristown or Newark.

- Provide programs that raise awareness of the Service mission and share how the conservation of natural resources is important to the local urban community.
- Include a continuum of nature experiences for students and urban residents that moves from awareness to engagement.
- Highlight the value of wildlife that lives in urban areas, and foster connections between wildlife and urban residents.
- Work with local urban communities, to secure grant funding in support of environmental education, including transportation and programming.
- Develop a special relationship with an urban school or class and host a series of on-site and off-site events over the course of a school year.
- Translate refuge brochures and website into Spanish.
- Work with partners like Boy/Girl Scouts, NJ Audubon, TNC, Passaic River Coalition, local colleges to promote visits by organized urban youth groups/clubs (birding club, AP biology class, scout troops, etc.).
- Rotate refuge display among urban schools and follow-up with an on or off-site visit.
- Expand partnership opportunities with county Environmental Education Centers and The Raptor Trust to increase educational opportunities and promote the Great Swamp NWR within the local community.
- Secure grants through National Fish and Wildlife Foundation and others to increase the number of programs offered.
- Work more closely with partner institutions to provide additional curricula-based classes and educational resources.
- Reach out to community colleges, colleges, and universities to promote refuge-based educational programs as part of their curriculum and employment experience requirements.
- Increase opportunities share interns with partners to provide a broader educational experience and to stimulate interest and motivation.
- Increase refuge internship program to accommodate six to eight interns per year, including biological, visitor services, and maintenance interns. Expand internship opportunities beyond the summer months.
- Develop one new multidisciplinary program every 2 years that meets State curricula standards and relates to current events and issues, such as global conservation, climate change, aquatic resources, biology, and pests and diseases.

# **Objective 4.6 (Environmental Interpretation)**

Moderately expand environmental interpretation to incorporate more informal educational opportunities to reach a greater and more diverse audience, especially in the New Jersey-New York metropolitan area.

#### Rationale

Environmental interpretation is identified in the Improvement Act as a priority public use ("Big Six" public use). Interpretation is an educational activity aimed at revealing relationships, examining systems, and exploring how the natural world and human activities intertwine. One of its goals is to stimulate additional interest and positive action. Interpretation is both educational and recreational in nature. That is, participants voluntarily become involved in interpretive activities because they enjoy them, and in the process, they learn about the complex issues confronting fish and wildlife resource managers. Although audiovisual media, exhibits, demonstrations, and presentations are often advantageous and necessary components in interpretation, the program emphasizes first-hand experience with the environment.

As discussed in Objective 4.5, additional staff will be requested, which will allow the refuge to enhance its environmental interpretation program. Additionally, the operational hours of the Visitor Center will be expanded, which will provide visitors access to exhibits, displays, and audiovisual media that serve to educate the public about the refuge's resources. Expanded operational hours will also allow for additional opportunities and more flexible schedules for demonstrations, presentations, and other interpretative programs at the Center. Expanding the Visitor Center hours will allow the refuge to reach more visitors and promote increased usage during non-peak visitation periods.

- Increase Visitor Services staff to four full-time employees.
- Expand the Visitor Center's operational hours to 7 days per week year round.
- Increase environmental interpretation opportunities by providing up to five programs per year at the refuge and three per year off the refuge.
- Promote the Visitor Center through a variety of media to increase awareness of the FWS mission, refuge purposes, and refuge resources.
- Use the USGS Visitor Survey and other sources to guide environmental interpretation based on public interest, current events, refuge or FWS priorities, and ongoing refuge management.
- Expand opportunities for first-hand wildlife connections that inspire, instill appreciation, and raise awareness. When possible, provide or sponsor opportunities with partners.
- Collaborate with partners to promote outreach in urban and minority communities.
- Provide temporary moveable interpretative signage to inform visitors on the purpose and benefit of management activities, such as rotational mowing and brush cutting.
- Increase interpretative programs about climate change and its impact upon wildlife and vegetation communities.

- Use, promote, and provide interpretative programs about the benefits of green technology.
- Increase the use of technology, such as Q-R tags, on interpretive materials to provide visitors with additional information about the refuge's resources while reducing waste and publication costs.

GOAL 5 Collaborate with the local community and partners to complement biological and visitor services programs on the refuge and surrounding landscape.

# **Objective 5.1 (Volunteers and Partnerships)**

Maintain and expand relationships and cooperate with partners, organizations and volunteers to accomplish the purposes of the refuge and the mission of the Refuge System.

#### Rationale

Partnerships and volunteers are vital to refuge management by providing labor, knowledge, and enthusiasm for biological, public use, and maintenance programs beyond what could be provided by staff alone. Their work includes wildlife surveys, invasive species identification and control, bluebird and wood duck box monitoring and maintenance, visitor services support, environmental interpretation programs, and cleanup or grounds maintenance (see chapter 3, section 3.4.6).

Each year, Great Swamp NWR allows certain special events to occur throughout the refuge, including areas generally closed to the public. The refuge does not administer these events, but rather controls participant access to the refuge in areas and at times typically closed to the public. For example, several special birding events, including the "World Series of Birding" (hosted by New Jersey Audubon Society), "Christmas Bird Count" (sponsored by National Audubon Society), "Big Sit" (hosted by Bird Watcher's Digest), and "Owl Prowls" (hosted by The Raptor Trust) are held at the refuge each year. These events not only provide ample opportunities for wildlife observation, a priority wildlife-dependent public use, but also provide the refuge with valuable avian data at no additional cost from experienced bird watchers. Over time, the species lists submitted from the various events have provided information useful for monitoring bird populations and updating the refuge's bird list. These events also improve recognition and appreciation for the refuge, the Refuge System, and the FWS among neighbors, local leaders, conservation organizations, and elected officials, thereby generating support for conservation in the region.

The existing volunteer program and partnerships will be expanded to encourage learning and study of the refuge, increase volunteer participation, and promote coordination between partners, volunteers, and the refuge.

- Identify groups and individuals in the urban community with whom to partner to better conserve wildlife and accomplish conservation efforts previously unachievable.
- Promote awareness and coordination between volunteers, organizations, and refuge and increase volunteer participation (e.g., host biannual meetings).
- Partner with Morris and Somerset County tourism boards to promote eco-tourism at the refuge.

- Expand partnerships with educational institutions, such as Morris and Somerset County Community Colleges, Drew University, Fairleigh Dickinson University, College of Saint Elizabeth's, and Rutgers University, to promote formal educational uses and study of the refuge.
- Promote Heritage Trail, similar heritage resources, and "Crossroads of the American Revolution National Heritage Area."
- Within 2 years, establish partnerships with two local private companies in accordance with Refuge System policies.

# **Objective 5.2 (Public Outreach)**

Expand outreach in such a way that increases visitation and usage without negatively impacting the diversity of wildlife, plants, or vegetation communities on the refuge or creates user conflicts.

#### Rationale

Expanding public outreach will improve recognition of and appreciation for the refuge, the Refuge System, and the FWS among neighbors, local leaders, conservation organizations, and elected officials, thereby generating support for conservation in the region. Outreach can take many forms, including off-site exhibits and displays; news media relations; internet, intranet, and Listservers; partnerships; environmental education; memberships in professional and community organizations; and Congressional relations.

Because of its location in a highly urbanized and populated area, the refuge has the potential to reach out to millions of children and adults making Great Swamp NWR the ideal place to implement the Refuge System's new "Urban Refuges" initiative. New Jersey is the most densely populated state in the country with an estimated 1,195 people per square mile (US Census Bureau 2011a). New York City, the most populated city in the U.S. (8,175,133), is located approximately 35 highway miles from the refuge. Philadelphia, the fifth most populated city in U.S. (1,526,006), is located approximately 80 highway miles from the refuge (US Census Bureau 2011b). The top five most populated cities in New Jersey are located within 30 highway miles, including Newark, Jersey City, Paterson, Elizabeth, and Edison. The New Jersey-New York metropolitan area is very racially diverse and Hispanics or Latinos (of any race) are the dominant minority group in New Jersey, making up 17.7 percent of the State population (US Census Bureau 2011c). Public outreach will benefit communities in the greater New Jersey-New York metropolitan area by raising awareness, instilling appreciation, and educating individuals about the unique natural resources found on the refuge and about current environmental issues.

In recent years, the use of wireless communications and the internet have become primary methods of communication. The volume of wireless data traffic in the U.S. grew by 50 percent from the end of 2009 to June 2010. By 2015, it is estimated that 98 percent of U.S. mobile web traffic will come from smart phone users and the number of wireless internet users will increase from 84 million to nearly 160 million (CTIA 2011). The first cell phone "app" was launched in July 2008. Since then, more than 500,000 "apps" have become available from numerous providers (CTIA 2011). For example, an "app" entitled *myRefuge Maps* provides maps and information about bird watching, trails, and historic sites at participating National Wildlife Refuges, including Great Swamp NWR. The refuge will embrace these types of communications as methods of public outreach. Use of the internet (i.e., refuge website), cell phone "apps", and social media websites (such as, but not limited to, Facebook, Twitter, Google+, YouTube) will allow the refuge to reach individuals in the local community, in the New Jersey-New York Metropolitan Area, and across the world.

#### **Strategies**

- Expand the use of web cams for viewing wildlife to reach a broader audience and instill interest.
- Re-establish the Youth Conservation Corps summer program as a tool for outreach and recruitment of urban and minority youths.
- Promote public awareness in neighboring communities and develop partnerships to address important
  environmental issues such as the spread of invasive plant species and the availability of native plant
  alternatives.
- Develop a "virtual refuge tour" to reach a broader audience on the internet with the goal of encouraging visitation.
- Improve design of and information contained on the refuge's website.
- Increase media and publicity by promoting the refuge in local and regional papers, such as the Chatham Patch.
- Reach out to minority groups and partner with organizations in the New Jersey-New York metropolitan area to raise awareness and appreciation.
- Develop cell phone applications ("apps") to provide tours and maps.
- Develop a "Watershed Wagon" or mobile visitor center similar to Silvio O. Conte NWR's "Watershed on Wheels" to reach out to communities and schools throughout the area.
- Create educational videos to reach a broader audience on the internet, such as "You Tube" videos.

#### **Objective 5.3 (Climate Change)**

Increase efforts to address global climate change through outreach, interpretation and education, refuge habitat planning and water management, partnerships, green technology, and maintenance.

# Rationale

Worldwide scientific consensus tells us that our climate is changing and that these changes are already impacting our natural resources, as well as the people, communities, and the economies that depend on them. The observed changes in climate have been directly correlated to the increasing levels of carbon dioxide and other greenhouse gases in the atmosphere (USFWS et al. 2012). Signs of rapidly changing climate are unmistakably evident, including melting glaciers, more frequent and more intense heat waves and droughts, flowers blooming earlier, birds delaying their migrations, rising sea levels, and increases in global average air and ocean temperatures (USFWS et al. 2012; IPCC 2007). Refer to section 3.1.7 for additional details and examples of climate change impacts.

In response to accelerating climate change, the FWS prepared a plan entitled "Rising to the Urgent Challenges of a Changing Climate: A Strategic Plan for Responding to Accelerating Climate Change in the 21st Century", which was finalized in September 2010 (USFWS 2010a). The primary purposes of the plan are to present a vision for accomplishing the FWS mission in the face of accelerating climate change, to provide direction for our organization and its employees, and to define our role within the context of the

Department and the larger conservation community (USFWS 2010a). The plan calls for the FWS and its partners to face challenges, lay the foundation for science-based decision making in the future, and take actions now to ensure that our nation's fish and wildlife resources will thrive in the years to come.

In 2009, Congress urged the CEQ and the Department to develop a national, government-wide climate adaptation strategy to assist fish, wildlife, plants, and related ecological processes in becoming more resilient, adapting to, and surviving the impacts of climate change (USFWS et al. 2012). In a cooperative effort among federal, State, and Tribal governments, the FWS prepared a draft plan entitled "National Fish, Wildlife, and Plants Climate Adaptation Strategy," which was released for public review and comment in January 2012. The purpose and overarching goal of the plan is to provide a nationwide, unified approach, reflecting shared principles and science-based practices, to protect the nation's biodiversity, ecosystem functions, and sustainable human uses of fish, wildlife, and plants in a changing climate (USFWS et al. 2012). The plan provides a basis for sensible actions that can be taken now, in spite of uncertainty that exists about the specific impacts of climate change, and presents guidance about what actions are most likely to promote natural resource adaptation (National Fish, Wildlife and Plants Climate Adaptation Partnership 2012). In the context of climate change, adaptation is defined as an "adjustment in natural or human systems in response to actual or expected climatic stimuli or their effects, which moderates harm or exploits beneficial opportunities" (USFWS et al. 2012). The plan was finalized in 2013.

In accordance with the Adaptive Management Implementation Policy [522 Department Manual (DM) 1], all Department bureaus and offices are encouraged to incorporate adaptive management strategies into their land and resource management decisions. Adaptive management is defined as "a process that promotes flexible decision making that can be adjusted in the face of uncertainties as outcomes from management actions and other events become more understood" (DOI 2008). Environmental assessments are necessary to determine resource status, promote learning, and evaluate progress toward achieving objectives whenever using adaptive management.

Climate change poses significant new challenges for refuge managers, natural resource professionals, legislators, and other decision makers. However, each year, more is being learned on how the climate will change, its impacts on our natural resources, and how future management and policy decisions will affect these impacts (USFWS et al. 2012). Although there is much uncertainty in terms of climate change, adaptive management is structured in way that new information can be incorporated into decision-making over time without delaying needed management actions. Adaptive management actions must be made using the best science-based information available while always striving to improve our knowledge and management capabilities.

According to the 2010 to 2011 USGS Visitor's Survey of Great Swamp NWR, approximately 80 percent of those surveyed indicated that future generations will benefit from addressing climate change impacts to fish, wildlife, and habitats in the present and that addressing these issues will improve their quality of life. While 62 percent of visitors surveyed felt that the catastrophic effects of climate change have not been overemphasized, 39 percent of visitors felt that there is too much scientific uncertainty to adequately understand the specific effects of climate change on fish, wildlife and habitats. These results indicate that visitors generally grasped the seriousness of and supported actions to address climate change impacts to ecological systems. More than half of visitors (51 percent) indicated that their experience would be enhanced if Great Swamp NWR provided information about how they could help address the effects of climate change on fish, wildlife, and their habitats. Our strategies address the visiting public's general concern for the issue tempered with the need for a clearer understanding of impacts. In essence, Great

Swamp NWR will continue to focus on the importance of the issue while collecting the best on-site and regional data available and will adapt educational and management strategies accordingly.

#### **Strategies**

- Continue to recognize and respond to global climate change issues through the use of green technologies to reduce the refuge's carbon footprint. Continue to incorporate the FWS Strategic Plan (finalized September 2010) as guidance for policy.
- Increase education and awareness programs about climate change.
- Monitor for climate change-related species impacts, disease, and vegetation shifts. If feasible, establish a "Citizen Science Program" to assist in the collection of data through citizen participation, while immersing the public into the scientific process.
- Use adaptive management and mitigation, if practical and necessary, to protect native plants, wildlife, and habitats, especially resources of conservation concern.
- Increase monitoring, early detection, and control of invasive species that may increase as a result of climate change.
- Stay informed, current, and educated on climate change and share such information with partners and the public.
- Develop partnerships with scientists and scientific organizations to participate climate change research on the refuge and disseminate information on climate change to the public.
- Apply for grants to conduct long-term climate change monitoring.
- Participate in Project Budburst which will allow the public to directly participate in the scientific process in a meaningful way by collecting and sharing climate change data.
- Use the Wilderness Area as a natural control and compare it to more intensively managed areas on the refuge and beyond.

#### **Objective 5.4 (Wilderness Area)**

Maintain, monitor and preserve the character of the Wilderness Area in accordance with the Wilderness Act of 1964, the Great Swamp Wilderness Act of 1968, and FWS Wilderness Stewardship Policy (610 FW 1-4). Expand the existing designated Wilderness to include an additional 161 acres of wooded swamp and bottomland forest.

#### Rationale

Although a portion of the refuge is already designated as a Wilderness Area, Refuge System planning policy requires that we conduct a wilderness review during the CCP process. A wilderness review is the process we follow to identify and recommend for Congressional designation Refuge System lands and waters that merit inclusion in the NWPS. The results of the wilderness review are included as appendix B. The results of the wilderness review determined that approximately 161 acres of wooded swamp and bottomland forest, contiguous with the southern and southwestern portions of the present day Wilderness

Area, meet the eligibility criteria for a WSA, as defined by FWS wilderness policy (610 FW 4). See section 4.3.22 above for details regarding the wilderness review process and appendix B for the results of our wilderness review.

# **Strategies**

- Continue to maintain trails as necessary using wilderness-appropriate tools and methods.
- Continue to conduct invasive species management using wilderness-appropriate methods, when and where necessary.
- Continue to maintain and restore, when necessary, bog turtle and wood turtle habitats using wilderness-appropriate methods.
- Continue to conduct vegetation and wildlife surveys, such as Indiana bat maternal roost surveys, using wilderness-appropriate methods to monitor trends, especially for species of conservation concern.
- Continue to cooperate with partners, students, and volunteers to conduct appropriate vegetation and wildlife surveys and research using wilderness-appropriate methods.
- As part of the wilderness review, recommend the addition of 160.6 acres to the existing Wilderness Area.
- Manage the recommended areas as Wilderness per Service policy until designated or released by Congress.

# **Objective 5.5 (Nuisance Wildlife Control)**

Maintain biological integrity, diversity, and environmental health through control of nuisance wildlife, as necessary. Promote public awareness of nuisance wildlife and associated impacts.

#### Rationale

The term nuisance wildlife is often associated with an animal that causes or has potential to cause damage to property, presents a threat to public health or safety, or causes an annoyance within, under, or upon a structure. An animal that results in negative impacts to other wildlife species or their habitat may also be considered nuisance wildlife. Nuisance wildlife species can be native, non-native, or feral, and are often adapted to living in fragmented habitat and in close proximity to humans. Certain species are periodically problematic at the refuge, such as raccoons, Canada geese, beavers, and feral cats. Management or control of nuisance wildlife may be required to prevent impacts to other wildlife (i.e., predation, competition, and spread of disease) or habitat (i.e., undesired flooding or excessive herbivory).

People that intentionally or accidentally feed, provide shelter, or release rehabilitated, feral, or other wild animals onto or near the refuge can perpetuate ecological impacts associated with nuisance wildlife. Promoting awareness about the ecological effects of nuisance wildlife may help prevent or reduce the frequency of problematic wildlife that occur as a result of human actions.

#### **Strategies**

Promote public awareness regarding the ecological impacts of nuisance wildlife.

Chapter 4: Management Direction and Implementation

# **Chapter 5**



Temporary Picture

# **Consultation and Coordination**

- Introduction
- Planning to Protect Land and Resources
- Partners Involved in Refuge Planning
- Contact Information
- Members of the Core Planning Team
- Assistance from Other Service Personnel

# 5.0 Introduction

This chapter describes how we engaged others in developing the CCP. In chronological order, this chapter details our efforts to encourage the involvement of the public and conservation partners: other Federal and State agencies, county officials, civic groups, non-governmental conservation and education organizations, and use groups. This chapter does not detail the dozens of informal discussions the refuge manager and his staff have had since the CCP planning process began. These informal discussions involved a wide range of audiences, including Congressional representatives or their staffs, organizations, local community leaders and other residents, refuge neighbors, refuge visitors, and other interested individuals. During those discussions, the refuge manager and his staff often would provide an update on our progress and encourage comments and other participation. This chapter also identifies who contributed to writing the plan or significantly contributed to its contents.

According to Service policy, we must review and update our final CCP at least once every 15 years. We may update the plan sooner in response to significant new information that would markedly change management direction or, our Director or Regional Director deem it necessary. If so, we will once again announce our revised planning and encourage your participation.

# 5.1 Planning to Protect Land and Resources

Our refuge planning began informally in 2008 to become familiar with the planning process and to start collecting information on refuge resources and public use. Subsequently, we initiated State and involvement in September 2008. An initial strategy meeting between the refuge staff and regional office staff was held at the refuge in July 2009. One major outcome of this meeting was a timetable for accomplishing the major steps in the planning process and determining when and how we should involve others. Please contact the refuge manager for additional details.

# July 2008

We began to prepare for developing a CCP by becoming familiar with the planning process and collecting information on refuge resources and public uses.

# September 2008

We initiated coordination and involvement with the state and tribes.

# July 2009

Refuge and regional office planning staff met on the refuge. We identified preliminary issues and management concerns, and developed preliminary vision statements and goals.

# **July 2010**

Our public scoping period began. We distributed approximately 500 copies of the initial CCP planning announcement newsletter to local conservation and interest groups; research organizations; local, State and Federal government agencies; federally-recognized tribes; and interested individuals. We also posted the July 2010 newsletter on the refuge's website to reach a broader audience. The newsletter described the CCP planning process, provided an overview of the refuge, identified draft goals, presented our draft vision statement, and announced the date and location of our first public scoping meetings.

Great Swamp National Wildlife Refuge Final Comprehensive Conservation Plan

# July 19, 2010

We published a Notice of Intent to prepare a CCP/EA in the *Federal Register* (Volume 75, Number 137).

# July 28, 2010

We hosted two public scoping meetings at Chatham Township Municipal Building at 1 PM and 6 PM. At each meeting, we presented an overview of current refuge management, described the CCP planning process, and explained how people can get involved. We also shared our preliminary vision and goals for the refuge and the issues we already know we need to address. We requested feedback and encouraged public involvement, and answered any questions about the planning process. A total of 31 attendees, including six (6) organizations, participated in the public scoping meeting, and 21 written comments from both individuals and organizations were received.

# September 2010

Our core planning team was expanded to include Amy S. Greene Environmental Consultants, Inc. (Flemington, New Jersey).

#### October-November 2010

USGS began conducting a visitor survey at the refuge, which included two sampling periods, one of which was completed in the fall of 2010 and the other in the spring of 2011. The survey is designed to help us gain further insight into visitors' desires and concerns regarding public use opportunities and facilities at the refuge.

# January 2011

We distributed a second planning update newsletter to everyone on our mailing list. The newsletter provided the results of the first public scoping period, which included a summary of public comments received at the public scoping meeting and by mail. The newsletter also provided an update on the progress of the CCP planning process.

#### March 15-16, 2011

We hosted a one-day alternatives workshop, focusing on ecosystems and natural resources, to discuss ideas, issues, and opportunities for the refuge as part of the planning process. Participants of this workshop included the core planning team, other refuge staff, and representatives from the Natural Resources Conservation Service, Friends of Great Swamp NWR, The Nature Conservancy, and The Land Conservancy of New Jersey.

A one-day alternatives workshop, focusing on public use and visitor services, was also hosted to discuss ideas, issues, and opportunities for the refuge. Participants of this workshop included the core planning team, other refuge staff, and representatives from the Somerset County Park Commission Environmental Education Center, The Raptor Trust, Friends of Great Swamp NWR, National Park Service Morristown National Historical Park, Alliance for New Jersey Environmental Education, and American Museum of Natural History.

Comments from the workshops were carefully considered in the development of the CCP.

# April-May 2011

USGS completed the refuge visitor survey for the spring sampling period. A total of 336 visitors agreed to participate in the survey during the two sampling periods. In all, 219 visitors completed the survey for a 67% response rate and ±5% margin of error at the 95% confidence level.

#### February 2012

We distributed our third planning update newsletter. This newsletter provided a status update on the CCP planning process, a summary of draft alternatives, an updated vision statement, and a planning timeline.

#### June 2012

We submitted the draft CCP/EA to the regional office for review.

# May 2014

We distributed our fourth planning update newsletter, which announced the release of the draft CCP/EA. On May 14, 2014, we published a NOA in the *Federal Register* announcing the release of the draft CCP/EA to the public for a 45-day comment period from May 14 to June 30, 2014.

#### June 2014

We hosted two public scoping meetings to provide a presentation on the draft CCP/EA and to give attendees the opportunity to ask questions and submit comments. Meetings were hosted at the Chatham Township Municipal Building on June 11 at 10:00 AM and at the Long Hill Township Municipal Building on June 12 at 6:30 PM. Hardcopies of the draft CCP/EA were also made available for the public to review at Headquarters, the Visitor Center, and four local libraries, including Bernards Township, Long Hill, Library of the Chathams, and Harding. Approximately 40 people attended the two meetings and about 80 comments were received.

#### July-August 2014

We reviewed and summarized all comments received, wrote responses, and revised the CCP. The responses to the comments can be found in appendix F.

#### September 2014

We submitted the final CCP to our Regional Director for approval.

# September 2014

The Regional Director determined that a FONSI was warranted (see appendix E), and that our analysis was sufficient to simultaneously issue a decision adopting this CCEP for the refuge.

#### November 2014

We announced the final decision by publishing a NOA in the Federal Register.

# 5.2 Partners Involved in Refuge Planning

Refuge programs enjoy a great deal of support from outside the Service in many fields: conducting biological surveys, enhancing public use and refuge programs, restoring habitat, and protecting land. Our partnerships will continue to expand under the increasing interest in conserving refuge resources. During

Great Swamp National Wildlife Refuge Final Comprehensive Conservation Plan

the past few years, we contacted the following partners to encourage their involvement in the planning process.

- Alliance for New Jersey Environmental Education
- American Museum of Natural History
- Association of New Jersey Environmental Commissions
- Drew University
- Ducks Unlimited
- Friends of Great Swamp National Wildlife Refuge
- Great Swamp Watershed Association
- Morris County Park Commission
- Natural Resource Conservation Service
- New Jersey Audubon Society
- New Jersey Conservation Foundation
- New Jersey Division of Fish and Wildlife
- New Jersey Division of Parks and Forestry
- New Jersey Endangered and Non-Game Species Program
- New Jersey Land Conservancy
- New Jersey State Historic Preservation Office
- Rutgers University
- Skylands Magazine
- Somerset County Park Commission
- The Nature Conservancy
- The Raptor Trust
- Trust for Public Lands

William Patterson University

# 5.2.1 Contact Information

Great Swamp National Wildlife Refuge 241 Pleasant Plains Road Basking Ridge, New Jersey Phone: 973-425-1222 http://greatswamp.fws.gov

Bill Perry, Natural Resource Planner U.S. Fish and Wildlife Service, Region 5 300 Westgate Center Drive Hadley, Massachusetts 01035-9589 Phone: 413-253-8688

Facsimile: 413-253-8468

http://www.fws.gov/northeast/planning/index.html

# 5.2.3 Members of the Core Planning Team

Bill Perry, Regional Natural Resource Planner, USFWS Regional Office
Bill Koch, Refuge Manager, Great Swamp NWR
Steve Henry, Deputy Refuge Manager, Great Swamp NWR
Dorothy Fecske, Wildlife Biologist, Great Swamp NWR
Jonathan Rosenberg, Visitor Services Manager, Great Swamp NWR
Harry Strano, Project Manager, Amy S. Greene Environmental Consultants, Inc.
Jennifer LaStella, Project Manager, Amy S. Greene Environmental Consultants, Inc.
Patrick Carr, Supervising Wildlife Biologist, New Jersey Division of Fish and Wildlife Tamara Francis, Cultural Preservation Director, The Delaware Nation

# 5.2.4 Assistance from Other Service Personnel

Bill Koch, Refuge Manager, Great Swamp NWR, retired
Robert Allen, Contaminants Biologist, Great Swamp NWR, retired
Craig Bitler, Wildlife Biologist, Great Swamp NWR, retired
John Eaton, Regional Cartographer and Spatial Data Services Specialist, USFWS Regional Office
Andrew Ferreira, former Biological Science Technician and active Volunteer, Great Swamp NWR
Beth Goldstein, former Refuge Planner for Great Swamp NWR CCP, USFWS Regional Office
Michael Horne, Refuge Manager, Wallkill River NWR Complex
Marilyn Kitchell, Wildlife Biologist, Wallkill River NWR Complex
David Miller, Engineering Equipment Operator, Great Swamp NWR
Colin Osborn, Fish and Wildlife Biologist, Wallkill River NWR
Monica Patel, former Wilderness Fellow, Great Swamp NWR
Jerfelis Pimentel, Office Automation Clerk, Great Swamp NWR
David Sagan, Visitor Services Specialist, Great Swamp NWR
Janith Taylor, Chief, NWRS Division of Natural Resources, USFWS Regional Office

Great Swamp National Wildlife Refuge Final Comprehensive Conservation Plan

Will Waldron, Realty Specialist, USFWS Regional Office, retired

## LITERATURE CITED

- Allen, A.W. 1987. Habitat suitability index models: barred owl. U.S. Department of the Interior, U.S. Fish and Wildlife Service. Biol. Rep. 82 (10.143). 17pp. Accessed February 2012 at: http://www.nwrc.usgs.gov/wdb/pub/hsi/hsi-143.pdf.
- Amphibian Ark (AARK). 2011. Information of the chytrid fungus. Accessed September 2011 at: http://www.amphibianark.org/the-chrisis/chytrid-fungus/.
- Anderson, J.D. 1967. Great Swamp National Wildlife Refuge amphibian and reptile list (plus progress reports 1969, 1970, 1973, 1975, 1976).
- Appalachian Mountains Joint Venture (AMJV) Management Board. 2008. Implementation Plan for the Appalachian Mountains Joint Venture: A Foundation for All-bird Conservation in the Region. Brian W. Smith (ed.). Appalachian Mountains Joint Venture, Frankfort, KY. Accessed December 2010 at: http://www.amjv.org/library/amjv.pdf.
- Agency for Toxic Substance and Disease Registry (ASTDR) 2011. Toxic Substances Portal acrolein and formaldehyde. Center for Disease Control (CDC). Last updated March 3, 2011. Accessed August 2011 at: http://www.atsdr.cdc.gov.
- Arbuthnot, M. 2008. A Landowner's Guide to New England Cottontail Habitat Management. Environmental Defense Fund. p.20. Accessed March 2012 at: http://apps.edf.org/documents/8828\_New-England-Cottontail-Guide.pdf.
- Atlantic Coast Joint Venture (ACJV). June 2005. North American Waterfowl Management Plan, Atlantic Coast Joint Venture Waterfowl Implementation Plan Revision.
- ---. 2009. Atlantic Coast Joint Venture Strategic Plan. Updated July 2009. Accessed December 2010 at: http://www.acjv.org/documents/ACJV\_StrategicPlan\_2009update\_final.pdf.
- Audubon Society. 2007. The 2007 Audubon Watchlist. Accessed December 2010 at: http://birds.audubon.org/2007-audubon-watchlist.
- Balzano, S., A. Ertmann, L. Brancheau, W. Smejkal, M. Kaplan, and D. Fanz. 2002. Research Project Summary: Creating Indicators of Wetland Status (Quantity and Quality): Freshwater Wetland Mitigation in New Jersey." Pub. New Jersey Department of Environmental Protection, Division of Science, Research and Technology, Trenton, New Jersey. March 2002. Accessed February 2012 at: http://www.state.nj.us/dep/dsr/research/wetlands.pdf.
- Barbour, M.T. 1997. Revision to rapid bioassessment protocols for use in streams and rivers: periphyton, benthic macroinvertebrates, and fish. USEPA Document 841-D-97-002
- Barbour, H., M.G. Anderson et al. 2003. Lower New England Northern Piedmont Ecoregional Conservation Plan; First Iteration, Edited. The Nature Conservancy, Northeast & Caribbean Division, Boston, MA
- Bates, B.C., Z.W. Kundzewicz, S. Wu, and J.P. Palutikof, Eds. 2008: Climate change and water. Technical paper of the Intergovernmental Panel on Climate Change, IPCC Secretariat, Geneva, 210 pp.
- Beans B. and L. Niles. 2003. Endangered and Threatened Wildlife of New Jersey. Rutgers University Press, New Brunswick, NJ and London, pp 1-7, 181-185.

- Behler, J.L., and F.W. King. 1979. The Audubon Society Field Guide to North American Reptiles and Amphibians. Alfred A. Knopf, New York. 744 pp
- Bent, A. 1937. Life Histories of North American Birds Of Prey. Washington, DC: United States National Museum Bulletin No. 167. 409pp.
- Blehert, D.S., et al. Bat white-nose syndrome: An emerging fungal pathogen? October 30, 2008. USGS, National Wildlife Health Center, Madison, Wisconsin. Accessed January 2014 at: http://www.whitenosesyndrome.org/sites/default/files/resource/blehert\_et\_al\_2008\_wns\_fungus\_total.pdf.
- Borrell B. 2009. Is the frog-killing chytrid fungus fueled by climate fluctuations? Article from Scientific American August 11, 2009.
- Bowman's Hill Wildflower Preserve. 2008a. Bowman's Hill Wildflower Preserve's Plant Stewardship Index Report (Site Name: GSNWR Forest 08). 7 July 2008.
- ---. 2008b. Bowman's Hill Wildflower Preserve's Plant Stewardship Index Report (Site Name: GSNWR Field & Road Edge 08). 9 July 2008. Accessed November 2011 at: http://www.bhwp.org/psi/.
- Bosakowski, T. 1989. B.G. Pendleton [ED.], Barred Owl. Proceedings from the Northeast raptor management symposium and workshop. National Wildlife Federation, Washington DC.
- ---. 1994. Landsat reveals negative effect of forest fragmentation on barred owl distribution. Records of New Jersey Birds 20:66-70.
- Bosakowski, T., D.G. Smith, and R. Speiser. 1992. Nest sites and habitat selected by Cooper's hawks, *Accipiter Cooperii*, In Northern New Jersey and Southeastern New York. Can. Field-Nat. 106:474-479.
- Bosakowski, T. and D.G. Smith. 1997. Distribution and species richness of a forest raptor community in relation to urbanization. *J.* Raptor Research 31:26-33.
- Bosakowski, T., R. Speiser and J. Benzinger. 1987. Distribution, density, and habitat relationships of the barred owl in northern New Jersey. Pages 135-143, in: Proceedings, Biology And Conservation Of Northern Forest Owls. Winnipeg, Manitoba. USDA Forest Service General Technical Report RM-142.
- Boyle, W.H. 1986. Bird Finding in New Jersey. Rutgers University Press, New Brunswick, NJ.
- Breden, T.F. 1989. A preliminary natural community classification for New Jersey. Pages 157-191 in: E.F. Karlin, editor. New Jersey's rare and endangered plants and animals. Institute for Environmental Studies, Ramapo College, Mahwah, NJ.
- Browne, F.X. 1997. Great Swamp Watershed Management Plan. June 1997. F.X. Browne, Inc., Lansdale, Pennsylvania, FXB File No. NJ1356-01. Prepared for Ten Towns Great Swamp Watershed Committee. Accessed December 2012 at: http://www.greatswamp.org/Education/WatershedPlan.htm.
- Bull, A. and M. Felsenthal. 2009. Bernanke says recession is "very likely" over. Reuters. 15 September 2009. Accessed September 2009 at: http://www.reuters.com/article/newsOne/idUSN1433952620090915.
- Bureau of Labor Statistics. 2010a. Labor force statistics from the current population survey. Accessed January 2014 at: http://www.bls.gov/cps/.

- ---. 2010b. Local area unemployment statistics. Accessed May 2010 at: http://www.bls.gov/lau/data.htm.
- ---. 2011. Bureau of Labor statistics (BLS). Local area unemployment statistics. Accessed September 2011 at: http://www.bls.gov/lau/data.htm.
- ---. 2012a. National unemployment rate. Accessed May 2012 at: http://www.bls.gov/lau/data.htm
- ---. 2012b. Local area unemployment statistics. Accessed May 2012 at: http://data.bls.gov/timeseries/LASST34000003.
- ---. 2014. Labor Force Statistics from the Current Population Survey. http://data.bls.gov/timeseries/LNS14000000 (Accessed 21 Aug. 2014)
- Butchkoski C. and J.D. Hassinger. 2002. Ecology of a building maternity site. Pages 130-142 in A. Kurta and J. Kennedy, editors. The Indiana bat: biology and management of an endangered species. Bat Conservation International, Austin, TX, USA.
- Butler, C.J. 2003. The disproportionate effect of global warming on the arrival dates of short-distance migratory birds in North America. Ibis, 145, 484-495.
- Carver, E. and J. Caudill. 2007. Banking on Nature 2006: The economic benefits to local communities of national wildlife refuge visitation. September 2007. U.S. Department of the Interior, U.S. Fish and Wildlife Service, Division of Economics, Washington, DC. 372 pp. Accessed January 2014 at: http://www.fws.gov/refuges/about/pdfs/BankingOnNature2006\_1123.pdf.
- Cavanaugh, C. 1978. Saving the Great Swamp: The People, the Power Brokers and an Urban Wilderness. Columbia Pub. Co. (Frenchtown, N.J. and New York (ISBN 0914366114)
- Center for Invasive Species and Ecosystem Health (CISEH). 2010. Information on Japanese wisteria. Accessed September 2011 at: http://www.invasive.org.
- Center for Disease and Control (CDC). 2009a. West Nile Virus: Vertebrate Ecology. Center for Disease and Control, Division of Vector-Borne Diseases. 28 April 2009. Accessed November 2011 at: http://www.cdc.gov/ncidod/dvbid/westnile/birdspecies.htm.
- ---. 2009b. West Nile Virus: Vertebrate Ecology. Center for Disease and Control, Division of Vector-Borne Diseases. 30 April 2009. Accessed November 2011 at: http://www.cdc.gov/ncidod/dvbid/westnile/birds&mammals.htm.
- ---. 2010. Key facts about avian influenza (bird flu) and highly pathogenic avian influenza A (H5N1) virus. Center for Disease and Control. 21 Nov. 2010. Accessed November 2011 at: http://www.cdc.gov/flu/avian/get-info/facts.htm.
- ---. 2011. Information on rabies. Center for Disease and Control. 6 Dec. 2011. Accessed April 2012 at: http://www.cdc.gov/rabies/.
- Clavel, J.R. Julliard, and V. Devictor. 2011. Worldwide decline of specialist species: toward a global functional homogenization? Frontiers in Ecology and the Environment 9:222–228.

- Collins, B.R. and K.H Anderson. 1994. Plant Communities of New Jersey. Rutgers University Press, New Brunswick, NJ.
- Cooper, T.R., and R.D. Rau. 2012. American woodcock population status, 2012. U.S. Fish and Wildlife Service, Laurel, MD. 16 pp.
- Cromartie, J. (ed.). 1982. New Jersey's endangered and threatened plants and animals second symposium on endangered plants and animals of New Jersey. Center for Environmental Research, Stockton State College, Pomona, NJ.
- Dawson, D.K., L.J. Darr, and C.S. Robbins. 1993. Predicting the distribution of breeding forest birds in a fragmented landscape. Trans. 58th N.A. Wildl. & Natur. Resour. Conf., pp. 35-43.
- Dechant, J.A., M.L. Sondreal, D.H. Johnson, L.D. Igl, C.M. Goldade, M.P. Nenneman, and B.R.Euliss. 1999. Effects of management practices on grassland birds: short-eared owl. Northern Prairie Wildlife Research Center, Jamestown, ND.
- DeGraaf, R.M. and M. Yamasaki. 2001. New England Wildlife: Habitat, Natural History, and Distribution. University Press of New England, Hanover, NH.
- ---. 2003. Options for managing early-successional forest and shrubland bird habitats in the northeastern United States. Forest Ecology and Management. 185 (2003) 179-191. Accessed February 2012 at: http://www.fs.fed.us/ne/newtown\_square/publications/other\_publishers/OCR/ne\_2003\_degraaf001.pdf.
- ---. 1995. Neotropical Migratory Birds: Natural History, Distribution and Population Change. Comstock Publishing Associates, Ithaca, NY. 1995. 676 pp.
- Delaware Tribe of Indians. 2009. Website homepage. Accessed June 2009 at: http://www.delawaretribeofindians.nsn.us
- Department of Conservation and Natural Resources, State of Pennsylvania. 2002. Invasive exotic plant tutorial for natural lands managers: Reed Canary Grass. Accessed October 2011 at: http://www.dcnr.state.pa.us/forestry/invasivetutorial/reed\_canary\_grass.htm
- Department of the Interior (DOI). 2008. Departmental Manual: Adaptive Management Implementation Policy (Part 522, Chapter 1). U.S. Department of the Interior, Office of Environmental Policy and Compliance. Effective Date: 1 Feb. 2008. Accessed January 2012 at: http://elips.doi.gov/app\_dm/act\_qetfiles.cfm?relnum=3786.
- Dettmers, R. and K. Rosenburg. 2000. Partners in Flight Landbird Conservation Plan: Physiographic Area 9: Southern New England. Version 1: October 2000. Accessed January 2014 at: http://www.partnersinflight.org/bcps/plan/pl\_09\_10.pdf.
- Devictor, V., R. Julliard, F. Jiguet, and D. Couvet. 2007. Distribution of specialist and generalist species along spatial gradients of habitat disturbance and fragmentation. Oikos 117, 507-514.
- D.K. Shifflet & Associates. 2009. New Jersey: FY2008p Visitor profile. Prepared for New Jersey Department of State Division of Travel and Tourism. March 2009. Accessed May 2010 at: http://www.visitnj.org/sites/visitnj.org/files/nj-visitor-profile-fy2008.pdf.

- Ducks Unlimited, Inc. 2005. Ducks Unlimited International Conservation Plan: Meeting the Annual Life Cycle Needs of North America's Waterfowl. Ducks Unlimited, Inc., Boards of Directors. Rev. March 2005. Accessed December 2010 at: http://www.ducks.org/conservation/conservation-plan/international-conservation-plan.
- ---. 2011. Ducks Unlimited: New Jersey Chapter. Accessed September 2011 at: http://www.ducks.org/new-jersey/.
- Dunn, P.O. and D.W. Winkler. 1999. Climate change has affected the breeding date of tree swallows throughout North America. Proc. R. Soc. Lond. *B.* 266, 2487-2490.
- Eastern Brook Trout Joint Venture. 2008. Conserving the Eastern Brook Trout: Action Strategies. Eastern Brook Trout Joint Venture, Conservation Strategy/Habitat Work Group. Accessed December 2010 at: <a href="http://easternbrooktrout.org/docs/EBTJV\_Conservation\_Strategy\_July\_08.pdf">http://easternbrooktrout.org/docs/EBTJV\_Conservation\_Strategy\_July\_08.pdf</a>.
- ---. 2010. Eastern Brook Trout: Roadmap to Restoration. Eastern Brook Trout Joint Venture. Accessed December 2010 at: http://easternbrooktrout.org/index.aspx.
- Edwards, R. and K. Curran. 2008. Water Quality in Loanaka Brook: 2005-2007 Monitoring Results. Great Swamp Watershed Association, New Vernon, NJ. May 2008. Accessed January 2014 at: http://www.greatswamp.org/GSWA-ST-NJDEP-LB-Report2008.pdf.
- Emergency Wetlands Resources Act of 1986, Public Law 99-645, approved November 10, 1986 (100 Stat. 3582).

  Accessed January 2014 at: http://www.fws.gov/laws/lawsdigest/emwet.html.
- Endangered Species Act of 1973, 16 U.S.C. 1531-1544, 87 Stat. 884, as amended by Public Law 93-205, approved December 28, 1973 and as amended through Public Law 106, January 24, 2002. Accessed January 2014 at: http://www.fws.gov/laws/lawsdigest/esact.html.
- Ernst, C.H., J.E. Lovich, and R.W. Barbour. 1994. Turtles of the United States and Canada. Smithsonian Institution Press, Washington, 578 pp.
- Escobedo, F., R. Northrop, and W. Zipperer. 2007. Developing an urban forest management plan for hurricane-prone communities. University of Florida.
- Fei, Songlin and K. C. Steiner. 2007. Evidence for Increasing Red Maple Abundance in the Eastern United States. Forest Science, Volume 53, Number 4, August 2007, pp. 473-477(5).
- Foss, C.R. 1992. Wildlife in a changing landscape. Pages 14-22 in R. Ober, editor. At what cost? Shaping the land we call New Hampshire. New Hampshire Historical Society and the Society for the Protection of NH Forests, Concord, NH.
- Foster, D. R. and G. Motzkin. 2003. Interpreting and Conserving openland habitats of coastal New England: Insights from Landscape History. Forest Ecology and Management 185 127-150
- Foster, D.R., G. Motzkin, D. Bernardos, and J. Cardoza. 2002. Wildlife dynamics in the changing New England landscape. Journal of Biogeography, 29:1337-1357.
- Forest Encyclopedia Network. 2008. Fire effects on soil nutrients. Encyclopedia ID: p679. Last modified 18 Nov. 2008. Accessed April 2012 at: http://www.forestencyclopedia.net/p/p679.

- Frumhoff, P.C., J.J. McCarthy, J.M. Melillo, S.C. Moser, and D.J. Wuebbles. 2007. Confronting climate change in the U.S. Northeast: Science, impacts, and solutions. Synthesis report of the Northeast Climate Impacts Assessment (NECIA). Cambridge, MA: Union of Concerned Scientists (UCS).
- Gardner, J.E., J.D. Garner, and J.E. Hofmann. 1991. Summer roost selection and roosting behavior of *Myotis sodalis (Indiana bat)* in Illinois. Champaign, IL: Illinois Natural History Survey.
- Gibbs, J.P. and A.R. Breisch. 2001. Climate warming and calling phylogeny of breeding frogs near Ithaca New York 1900-1999. Conservation Biology 15 1175-78.
- Gibbs, J.P., J.R. Longcore, D.G. McAuley, and J.K. Ringelman. 1991. Use of wetland habitats by selected nongame waterbirds in Maine. U.S. Fish & Wildlife Service. Res. 9. 57 p.
- Gibbs, J.P. and S. Melvin. 1992. American bittern. Pp 51-88 in Schneider, K.J. and D.M. Pence (eds.). Migratory Nongame Birds of Management Concern in the Northeast. 1992 U.S. Fish and Wildlife Service, Newton Corner, MA. 400p.
- Gibbs, J.P., S. Melvin and F.A. Reid. 1992. American Bittern, Botaurus lentiginosus. In A. Poole and F. Gill, (eds.) The Birds of North America, No. 18. The Academy of Natural Sciences, Philadelphia, and The American Ornithologists' Union, Washington, D.C.
- Great Swamp Watershed Advisory Committee (GSWAC). 1993. April 1993 Final Report of the Great Swamp Watershed Advisory Committee to the NJ Department of Environmental Protection and Energy.
- Great Swamp Watershed Association (GSWA). 2009. Great Swamp Watershed Association. Bioblitz data provided by H. England, 2009. Accessed June 2011 at: http://www.greatswamp.org.
- ---. 2011. Information regarding the history and mission of the Great Swamp Watershed Association. Accessed June 2011 at: http://www.greatswamp.org.
- Harris, M.D. and G.H. Ziesing. 2010. Cultural Resources overview of the Great Swamp National Wildlife Refuge, Morris County, NJ. John Milner Associates, Inc., Philadelphia, PA. Pp. 23, 29-30, 55, 57.
- Hersteinsson, P. and D.W. Macdonald. 1992. Interspecific competition and the geographical distribution of red and Arctic foxes, *Vulpes vulpes* and *Alopex lagopus*. Oikos, 64, 505-515.
- Historic Preservation Acts. Antiquities Act, 16 U.S.C. 431-433, approved June 8, 1906 (34 Stat. 225). Archeological Resources Protection Act, 16 U.S.C. 470aa-470ll, Public Law 96-95, approved October 31, 1979 (93 Stat. 721). Archaeological and Historic Preservation Act, 16 U.S.C. 469-469c, Public Law 86-523, approved June 27, 1960 (74 Stat. 220), as amended by Public Law 93-291, approved May 24, 1974 (88 Stat. 174). Historic Sites, Buildings and Antiquities Act, 16 U.S.C. 461-462, 464-467, approved August 21, 1935 (49 Stat. 666), as amended by Public Law 89-249, approved October 9, 1965 (79 Stat. 971). National Historic Preservation Act of 1966, 16 U.S.C. 470-470b, 470c-470n, Public Law 89-665, approved October 15, 1966 (80 Stat. 915) and repeatedly amended. Accessed January 2014 at: http://www.fws.gov/laws/lawsdigest/historc.html.
- Horne, Michael. 2009. Interview on environmental contaminants on Great Swamp NWR. 1 June 2009.
- Horsley, S.B., S.L. Stout, and D.C. DeCalesta. 2003. White-tailed deer impact on the vegetation dynamics of a northern hardwood forest. Ecological Applications 13:98-118.

- Humphrey, S. R., A.R. Richter, and J.B. Cope. 1977. Summer habitat and ecology of the endangered Indiana bat, *Myotis sodalis*. Journal of Mammalogy 58: 334-346.
- Ibáñez, Inés, R.B. Primack, A.J. Miller-Rushing, E. Ellwood, H. Higuchi, S.D. Lee, H. Kobori, and J.A. Silander. 2010. Forecasting phenology under global warming. Philosophical Transactions. Royal Society 12 October 2010 vol. 365 no. 1555 3247-3260.
- Intergovernmental Panel on Climate Change (IPCC). 2007. Climate Change 2007: Synthesis Report. Contribution of Working Groups I, II and III to the fourth assessment report of the intergovernmental panel on climate change [Core Writing Team, Pachauri, R.K and Reisinger, A. (eds.)]. Geneva, Switzerland, 104 pp. Accessed March 2011 at: http://www.ipcc.ch/pdf/assessment-report/ar4/syr/ar4\_syr.pdf.
- Iverson, L., A. Prasad, and S. Matthews. 2008. Modeling potential climate change impacts on the trees of northeastern United States. Mitigation and Adaptation Strategies for Global Change 13(5-6).
- Kearney, Richard. 2003. Partners in Flight Landbird Conservation Plan: Physiographic Area 10: Mid-Atlantic Piedmont. Version 1: September 2003. Accessed January 2014 at: http://www.partnersinflight.org/bcps/plan/pl\_10\_10.pdf.
- Kenney, Leo P. and Matthew Burne. 2002. Field Guide to the Animals of Vernal Pools. Vernal Pool Association, Peabody, MA and MA NHESP, Westboro, MA.
- Kitchell, Marilyn. 2008. Roost selection and landscape movements of female Indiana bats at the Great Swamp National Wildlife Refuge, New Jersey. Master's of Science Thesis, William Paterson University, Wayne, NJ.
- ---. 2011. Personal communication regarding use of hibernacula and White-Nose Syndrome in New Jersey. 1 Feb. 2011.
- Kitchell, M.E. and L.A. Wight. Undated. Community ecology of bats on the maternity range: a comparison pre- and post-white-nose syndrome. U.S. Department of the Interior, U.S. Fish and Wildlife Service, Wallkill River National Wildlife Refuge, Sussex, NJ and William Paterson University, Department of Biology, Wayne, NJ.
- Klein, M.L. 1993. Waterbird behavioral responses to human disturbance. Wildlife Society Bulletin 21:31-39.
- Klein, M.L., S.R. Humphrey, and H.F. Percival. 1995. Effects of ecotourism on distribution of waterbirds in a wildlife refuge. Conservation Biology 9:1454-1465.
- Kolby, J.E., G.E. Padgett-Flohr, and R. Field. 2009. Amphibian chytrid fungus *Batrachochytrium dendrobatidis* in Cusuco National Park, Honduras. *Diseases of Aquatic Organisms*. Published online 6 May 2009. Accessed April 2012 at: http://www.opwall.com/Library/Opwall%20library%20pdfs/Journal%20publications/Kolby%20et%20al%20200 9.pdf.
- Land Conservancy of New Jersey. 2011. The Land Conservancy of New Jersey. Accessed September 2011 at: http://www.tlc-nj.org.
- Lieb, Amy S and F.X. Browne, Ph.D., P.E. 2002. Great Swamp Watershed Water Quality Monitoring Report. F.X. Browne, Inc., Landsdale, PA. Accessed January 2014 at: http://www.users.drew.edu/ctimmons/gswa/docs/Water\_Quality\_Report\_June\_2002.pdf.

- Little, R.S. 2004. Standard Marsh Bird Survey Great Swamp National Wildlife Refuge. Unpublished paper prepared for Great Swamp NWR.
- Litvaitis, J.A. 2003. Are pre-Columbian conditions relevant baselines for managed forests in the northeastern United States. Forest Ecology and Management, 185:113-126.
- Logan, J.A., J. Regniere, and J. A. Powell. 2003. Assessing the impacts of global warming on forest pest dynamics. Frontiers in Ecology and Evolution; 1(3): 130-137.
- Lucht, W., I.C. Prentice, R.B. Myneni, S. Sitch, P. Friedlingstein, W. Cramer, P. Bousquet, W. Buermann, and B. Smith. 2002. Climate control of the high-latitude vegetation greening trend and Pinatubo effect. *Science*, 296, 1687-1689.
- Matthews, S., L. Iverson, and S. Stoleson. 2008. Pennsylvania bird habitat and climate change. In review. www.northeastclimateimpacts.org
- Mauser, L. 2009. The Delaware Indians. Accessed January 2014 at: http://www.delawareindians.com
- McCormick, J. Frank and R. B. Platt. 1980. Recovery of an Appalachian forest following the chestnut blight or Catherine Keever you were right! American Midland Naturalist. Vol. 104, No. 2, pp. 264-273
- Mehrhoff, L.J., J.A. Silander, Jr., S.A. Leicht, E.S. Mosher, and N.M. Tabak. 2003. IPANE: Invasive Plant Atlas of New England. Department of Ecology and Evolutionary Biology, University of Connecticut, Storrs, CT. Accessed January 2014 at: http://www.eddmaps.org/ipane/.
- Memmott, J., P.G.Craze, N.M. Waser, and M.V. Price. 2007. Global warming and the disruption of plant–pollinator interactions. Ecology Letters, 10: 710–717.
- Momsen, J. 2007. A multi-scale approach to reconstructing landscape history in the Great Swamp National Wildlife Refuge, Morris County, New Jersey. Dissertation submitted to the Graduate School New Brunswick Rutgers, The State University of New Jersey.
- Morris County Park Commission. 2011. Great Swamp Outdoor Education Center. 2011. Accessed September 2011 at: http://www.morrisparks.net/aspparks/gswampmain.asp.
- Murray, S.W. and A. Kurta. 2004. Nocturnal activity of the endangered Indiana bat *Myotis sodalis*. Journal of Zoology 262: 197-206.
- Myneni, R.B., J. Dong, C.J. Tucker, P.E. Kaufmann, J. Kauppi, L. Liski, J. Zhou, V. Alexeyev, and M.K. Hughes. 2001. A large carbon sink in the woody biomass of northern forests. Proc. Nat. Acad. Sci., 98, 14784-14789.
- National Climatic Data Center. 2011. National Oceanographic and Atmospheric Administration Website: Frequently asked questions regarding global climate change. Accessed October 2011 at: http://www.ncdc.noaa.gov/faqs/climfaq13.html.
- National Fish Habitat Action Plan (NFHAP). 2006. National Fish Habitat Action Plan. Association of Fish and Wildlife Agencies, Washington, DC. Accessed December 2010 at: http://www.fishhabitat.org/documents/plan/National\_Fish\_Habitat\_Action\_Plan.pdf.

- ---. 2012. National Fish Habitat Action Plan: Second Edition. Association of Fish and Wildlife Agencies, Washington, D.C. July 2012. http://fishhabitat.org/sites/default/files/www/NFHP\_AP\_Final.pdf (Accessed 19 Aug. 2014)
- National Environmental Policy Act of 1969, 42 U.S.C. 4321-4347, Public Law 91-190, approved January 1, 1970 (83 Stat. 852), as amended by Public Law 94-52, approved July 3, 1975 (89 Stat. 258) and Public Law 94-83, approved August 9, 1975 (89 Stat. 424). Accessed January 2014 at: http://www.fws.gov/laws/lawsdigest/natlep.html.
- National Fish, Wildlife and Plants Climate Adaptation Partnership. 2012. National Fish, Wildlife and Plants Climate Adaptation Strategy, Association of Fish and Wildlife Agencies, Council on Environmental Quality, Great Lakes Indian Fish and Wildlife Commission, National Oceanic and Atmospheric Administration, and U.S. Fish and Wildlife Service. Washington, DC. http://www.wildlifeadaptationstrategy.gov/pdf/NFWPCAS-Final.pdf (Accessed Aug. 2014)
- National Invasive Species Council. 2008. 2008-2012 National Invasive Species Management Plan. August 2008. http://www.invasivespecies.gov/home\_documents/2008-2012%20National%20Invasive%20Species%20Management%20Plan.pdf (Accessed 19 Aug. 2014).
- National Oceanographic and Atmospheric Administration. 1999. Paleoenvironmental atlas of Berengia. Accessed August 2011 at: http://www.ncdc.noaa.gov/paleo/parcs/atlas/beringia/.
- National Park Service. 2002. Crossroads of the American Revolution in New Jersey. Special Resource Study, National Heritage Area Feasibility Study, Environmental Assessment. U.S. Department of the Interior, National Park Service, Northeast Region, Philadelphia, PA.
- ---. 2002a. NPS Historical Handbook: Morristown. Web-book. Accessed July 2011 at: http://www.nps.gov/history//history/online\_books/hh/7/hh7toc.htm.
- ---. 2008. National Natural Landmarks Program: Supporting Conservation of America's Natural Heritage (brochure).

  U.S. Department of the Interior, National Park Service, National Natural Landmarks Program. Accessed

  November 2011 at: http://www.nature.nps.gov/nnl/docs/NNLBrochure.pdf.
- ---. 2009. National Registry of Natural Landmarks. U.S. Department of the Interior, National Park Service, Natural Resources Stewardship and Science, Washington, DC. Accessed November 2011 at: http://www.nature.nps.gov/nnl/docs/NNLRegistry.pdf.
- ---. 2011. Morristown National Historical Park. Accessed September 2011 at: http://www.nps.gov/morr/naturescience/index.htm.
- National Wildlife Federation (NWF). 2011. Website information on Habitat Loss. Accessed October 2011 at: http://www.nwf.org/Wildlife/Wildlife-Conservation/Threats-to-Wildlife/Habitat-Loss.aspx.
- National Wildlife Refuge System Administration Act of 1966, 16 U.S.C. 668dd-669-ee, Public Law 89-669, approved October 15, 1966 (80 Stat. 927), as amended through Public Law 105-57, approved October 9, 1997 (111 Stat. 1253). Accessed January 2014 at: http://www.fws.gov/laws/lawsdigest/nwrsact.html.
- National Wildlife Refuge System Centennial Act of 2000, Title III of Public Law 106-408. Accessed January 2014 at: http://www.fws.gov/laws/lawsdigest/nwrcent.html.

- National Wildlife Refuge System Improvement Act of 1997, 16 U.S.C. 668dd et seq., Public Law 105-57, approved October 9, 1997 (111 Stat. 1253). Accessed January 2014 at: http://frwebgate.access.gpo.gov/cgi-bin/getdoc.cgj?dbname=105\_cong\_public\_laws&docid=f:publ57.pdf.
- Natural Heritage Program. 2008. Explanation of codes used in natural heritage reports. Accessed January 2014 at: http://www.state.nj.us/dep/parksandforests/natural/heritage/nhpcodes\_2008.pdf.
- NatureServ. 2009. NatureServ conservation status. Accessed January 2014 at: http://www.natureserve.org/explorer/ranking.htm.
- NEPARC (Northeast Partners in Amphibian and Reptile Conservation). 2010a. Model State Herptofauna Regulatory Guidelines. Ed. PARC's, Policy, Regulations and Trade Committee. Accessed December 2010 at: http://www.pwrc.usgs.gov/neparc/Products/PDFs/HERPETOFAUNARegulatoryGuidelines.pdf.
- ---. 2010b. Northeast amphibian and reptile species of regional responsibility and conservation concern. Northeast Partners in Amphibian and Reptile Conservation (NEPARC). Publication 2010-1. Accessed January 2014 at: http://northeastparc.org/products/pdfs/NEPARC\_NEspeciesofresponsibility.pdf.
- New Jersey Audubon Society. 2011. New Jersey Audubon homepage. Accessed Sept. 2011 at: http://www.njaudubon.org/Home.aspx.
- NJDEP. 2000. Ambient Biomonitoring Network. Watershed Management Areas 3, 4, 5, and 6, Passaic Region, 1998 benthic macroinvertebrate data, water quality monitoring report. New Jersey Department of Environmental Protection, Bureau of Freshwater and Biological Monitoring, Trenton, NJ. Accessed November 2011 at: http://www.state.nj.us/dep/wms/bfbm/download/neb98.pdf.
- ---. 2005a. Geology of New Jersey. New Jersey Department of Environmental Protection, New Jersey Geological Survey, Trenton, NJ. Accessed July 2011 at: http://www.state.nj.us/dep/njgs/enviroed/freedwn/psnjmap.pdf.
- ---. 2005b. Chronic wasting disease (CWD) survey information: 1998-2005. New Jersey Department of Environmental Protection, Division of Fish and Wildlife. Accessed November 2011 at: http://www.state.nj.us/dep/fgw/pdf/cwd\_surveys.pdf.
- ---. 2006. 2005-2006 Chronic wasting disease survey. New Jersey Department of Environmental Protection, Division of Fish and Wildlife, Office of Health and Forensics. Accessed November 2011 at: http://www.state.nj.us/dep/fgw/pdf/2006/cwdsurvey06.pdf.
- ---. 2007a. 2008-2012 New Jersey Statewide Comprehensive Outdoor Recreation Plan. New Jersey Department of Environmental Protection, Green Acres Program, Trenton, NJ. Accessed December 2010 at: http://www.nj.gov/dep/greenacres/pdf/scorp.pdf
- ---. 2007b. Air quality report, air quality index, and air toxics summaries. New Jersey Department of Environmental Protection, Bureau of Air Quality Monitoring. 2007. Accessed January 2014 at: http://www.njaqinow.net.
- ---. 2007c. The Bird Flu. New Jersey Department of Environmental Protection, Division of Fish and Wildlife, Trenton, NJ. October 2007. Accessed November 2011 at: http://www.njfishandwildlife.com/birdflu07.htm.
- ---. 2008a. New Jersey Wildlife Action Plan. New Jersey Department of Environmental Protection, Division of Fish and Wildlife, Trenton, NJ. Accessed December 2010 at: http://www.state.nj.us/dep/fgw/ensp/waphome.htm.

- ---. 2008b. New Jersey Landscape Project Map Book. New Jersey Department of Environmental Protection, Division of Fish and Wildlife. Accessed January 2014 at: http://www.state.nj.us/dep/fgw/ensp/mapbook.htm.
- ---. 2008c. Land Use and Land Cover. New Jersey Department of Environmental Protection, Division of Science, Research and Technology, Trenton, NJ. Accessed January 2008 at: http://www.nj.gov/dep/dsr/trends2005/pdfs/landuse.pdf.
- ---. 2008d. Climate change in New Jersey: trends in temperature and sea level. New Jersey Department of Environmental Protection, Division of Science, Research and Technology, Trenton, NJ. Accessed October 2008 at: http://www.nj.gov/dep/dsr/trends2005/pdfs/climate-change.pdf.
- ---. 2008e. Ambient Biomonitoring Network, Northeast Water Region, Passaic River Drainages, Watershed Management Areas 3, 4, 5, and 6, Round 3 Benthic Macroinvertebrate Data, Volume 1 of 2, water quality monitoring report. New Jersey Department of Environmental Protection, Bureau of Freshwater and Biological Monitoring, Trenton, NJ. Accessed November 2011 at: http://www.state.nj.us/dep/wms/bfbm/download/nebRnd3.pdf.
- ---. 2009a. White-nose syndrome status update for ENSAC. New Jersey Department of Environmental Protection, Division of Fish and Wildlife, Hampton, NJ. Accessed February 2011 at: http://www.state.nj.us/dep/fgw/ensp/pdf/wns\_update5-20-09.pdf.
- ---. 2010. Climate change in New Jersey: Temperature and sea level. New Jersey Department of Environmental Protection, Division of Science, Research and Technology, Trenton, NJ. Accessed December 2010 at: http://www.nj.gov/dep/dsr/trends2005/pdfs/climate-change.pdf.
- ---. 2010b. Bureau of Water Monitoring and Standards, NJ integrated water quality and assessment report 303(d) list of water quality impaired waters Draft 2010 report. Accessed January 2014 at: http://www.nj.gov/dep/wms/bwqsa/2010 integrated report with appx.pdf.
- ---. 2010c. Wildlife Populations: Passerines (Perching Birds) Environmental Trends Report Office Of Science. Accessed January 2014 at: http://www.nj.gov/dep/dsr/trends/pdfs/wildlife-perching.pdf.
- ---. 2011a. Asian Longhorned Beetle. New Jersey Department of Environmental Protection, Division of Parks and Forestry. Accessed January 2014 at: http://www.nj.gov/dep/parksandforests/forest/community/alb.html.
- ---. 2011b. DEP teams up with Montclair State University, Conserve Wildlife Foundation in study of amphibian fungus. NJDEP Press Release. Accessed September 2011 at: http://www.state.ni.us/dep/daw/amphibian/index.htm
- ---. 2011c. News Release: Public advised to be alert for west-central New Jersey deer that may have a virus; disease cannot be transmitted to people. New Jersey Department of Environmental Protection, Trenton, NJ. Accessed November 2011 at: http://www.nj.gov/dep/newsrel/2011/11\_0103.htm.
- ---. 2012. Air quality report, airy quality index, and air toxics summaries. New Jersey Department of Environmental Protection, Bureau of Air Quality Monitoring. http://www.njaqinow.net (Accessed Aug. 2014)
- ---. 2013. Protocols for the Establishment of Exceptional Resource Value Wetlands Pursuant to the Freshwater Wetlands Protection Act (N.J.S.A. 13:9B-1 et seq.) Based on Documentation of State or Federal Endangered or Threatened Species. January 2013. New Jersey Department of Environmental Protection, Division of Land Use Regulation, Endangered and Nongame Species Program. http://www.nj.gov/dep/landuse/download/fw\_016.pdf

- New Jersey Department of Health and Senior Services (NJDHSS). 2010. Right to Know Hazardous substance fact sheet: Formaldehyde. Accessed September 2011 at: http://nj.gov/health/eoh/rtkweb/documents/fs/0946.pdf.
- NJDHSS and Communicable Disease Service. 2007. Rabies: Frequently asked questions. August 2007. Accessed April 2012 http://www.state.nj.us/health/cd/documents/fag/rabies.pdf
- New Jersey Invasive Species Council. 2009. New Jersey Strategic Management Plan for Invasive Species. Trenton, NJ. 110 pages. Accessed November 2011 at: http://www.nj.gov/dep/njisc/docs/Final%20NJ%20Strategic%20Management%20Plan%20for%20Invasive%20Species%2011.09.pdf
- New Jersey State Planning Commission. 2010. Final draft New Jersey state development and redevelopment plan. Accessed December 2010 at: http://www.nj.gov/dca/divisions/osg/plan/df.html.
- Niles, L.J., M. Valent, P. Winkler and P. Woerner. 2012. *New Jersey's Landscape Project, Version 3.1.* New Jersey Department of Environmental Protection, Division of Fish and Wildlife, Endangered and Non-Game Species Program.
- North American Bird Conservation Initiative (NABCI). 2010a. North American bird conservation initiative United States. Accessed December 2010 at: http://www.nabci-us.org.
- ---. 2010b. State of the birds 2010 report on climate change, United States of America. U.S. Department of the Interior: Washington, DC.
- North American Waterfowl Management Plan (NAWMP). 2004. North American Waterfowl Management Plan: 2004. Strategic Guidance. Accessed December 2010 at: http://www.acjv.org/documents/nawmp\_2004.pdf.
- ---. 2009. North American Waterfowl Management Plan 2011/12 Plan revision announcement. Accessed January 2014 at: http://www.fws.gov/birdhabitat/nawmp/files/PlanRevisionCommunique-090209.pdf.
- ---. 2012. North American Waterfowl Management Plan 2012: People Conserving Waterfowl and Wetlands. 2012. http://www.nawmprevision.org/sites/default/files/NAWMP-Plan-EN-may23.pdf (Accessed 19 August 2014)
- Northeast Partners in Amphibian and Reptile Conservation (NEPARC). Undated. NEPARC Website: Information on NEPARC Model State Herpetofauna Regulatory Guidelines. http://www.northeastparc.org/products/modelherpregs.htm
- ---. 2010. Northeastern Amphibians and Reptiles of Regional Concern. Northeast Partners in Amphibian and Reptile Conservation. Publication 2010-1.
- Oehler, J.D. 2003. State efforts to promote early-successional habitats on public and private lands in the Northeastern United States. For. Ecol. Manage. 185, 169-177.
- Oehler, J.D., D.F. Covell, S. Capel, and B. Long. 2006. Managing grasslands, shrublands, and young forest habitats for wildlife: a guide for the northeast. Pub. Northeast Upland Habitat Technical Committee and Massachusetts Division of Fisheries and Wildlife. Accessed February 2012 at: http://www.nj.gov/dep/fgw/managing\_for\_wildlife\_quide.htm.

- Office of the State Climatologist of New Jersey (OSCNJ). 2009. The climate of New Jersey overview. Office of the State Climatologist of New Jersey, Rutgers University, Piscataway, NJ. Accessed January 2014 at: http://climate.rutgers.edu/stateclim/?section=uscp&target=NJCoverview.
- ---. 2010. Boonton station monthly normals: 1971-2000. Office of the State Climatologist of New Jersey, Rutgers University, Piscataway, NJ. Accessed February 2011 at: http://climate.rutgers.edu/stateclim\_v1/norms/monthly/index.html.
- Olsen, P.E. 1980. The latest Triassic and Early Jurassic formations of the Newark Basin (eastern North America, Newark Supergroup): Stratigraphy, structure, and correlation. New Jersey Academy of Science, Bulletin, v.25, p.25-51.
- Palmer, William L. 2008. American woodcock in bird conservation Region 29: Piedmont In American Woodcock Conservation Plan: A Summary of and Recommendations for Woodcock Conservation in North America (Woodcock Task Force, Migratory Shore and Upland Game Bird Working Group, and Association of Fish and Wildlife Agencies; Ed. James R. Kelley, Jr. and Scot J. Williamson). Wildlife Management Institute.
- Palmer, D.T., D.A. Andrews, R.O. Winters, and J.W. Francis. 1980. Removal techniques to control an enclosed deer herd. Wildlife Society Bulletin 8:29-33.
- Parmesan, C. and G. Yohe, 2003. A globally coherent fingerprint of climate change impacts across natural systems. *Nature*, 421, 37-42.
- Parrish, Karen and Anthony Walmsley. 1997. Saving Space: The Great Swamp Watershed Greenway and Open Space Plan. Bethlehem, PA: Christmas City Printing.
- Partners in Amphibian and Reptile Conservation (PARC). 2004. National State Wildlife Agency Herpetological Conservation Report. Sept. 2004 (Draft). Accessed December 2010 at: http://www.parcplace.org/documents/PARCNationalStates2004.pdf.
- Pennsylvania Department of Conservation and Natural Resources (DCNR). 2002. Invasive Exotic Plant Tutorial for Natural Lands Managers. Author: J. M. Swearingen. Accessed September 2011 at: http://www.dcnr.state.pa.us/forestry/invasivetutorial/japanese\_euro\_barberry.htm.
- Perschel, R.A. Evans, and M. Summers. 2007. Climate change, carbon, and the forests of the northeast. Forest Guild, Santa Fe, NM. Accessed February 2012 at: www.forestguild.org/publications/2007/ForestGuild\_climate\_carbon\_forests.pdf.
- Pimentel, D., R. Zuniga, and D. Morrison. 2005. Update on the environmental and economic costs of alien-invasive species in the United States. Ecological Economics Volume 52, Issue 3, Pages 273-288.
- Pounds J.A., M.R. Bustamante, L.A. Coloma, J.A. Consuegra, M.P.L. Fogden, P.N. Foster, E. La Marca, K.L. Masters, Andrés Merino-Viteri, Robert Puschendorf, Santiago R. Ron, G. Arturo Sánchez-Azofeifa, Christopher J. Still and Bruce E. Young. 2006. Widespread amphibian extinctions from epidemic disease driven by global warming. Nature 439: 161–167.
- Raptor Trust. 2006. Welcome to the raptor trust (Raptor Trust homepage). Accessed September 2011 at: http://theraptortrust.org.

- Record, J. 1995. An amphibian and reptile survey of Great Swamp National Wildlife Refuge emphasizing endangered and threatened species with management recommendations. Thesis for Master of Science, State University of New York college of Environmental Science and Forestry, Syracuse, NY.
- Refuge Recreation Act of 1962, 16 U.S.C. 460k-460k-4, Public Law 87-714, approved September 28, 1962 (76 Stat. 653), as amended by Public Law 89-669, approved October 14, 1966 (80 Stat. 930), and Public Law 92-534, approved October 23, 1972 (86 Stat. 1063). Accessed January 2014 at: http://www.fws.gov/laws/lawsdigest/refrecr.html.
- Rich, A.C., D.S. Dobkin, and L. J. Niles. 1994. Defining forest fragmentation by corridor width: the influence of narrow forest-dividing corridors on forest-nesting birds in southern New Jersey. Volume 8, Issue 4, pages 1109–1121.
- Robbins, C.R. 1979. Effect of forest fragmentation on bird populations. Pp. 198-212. Management of Northcentral and Northeastern Forests for Non-game Birds (R.M DeGraaf and K.E. Evans, eds.). USDA Forest Serv. Gen. Tech. Rep. NC-51.
- Robbins, C.R., D.K. Dawson and B.A. Dowell. 1989. Habitat area requirements of breeding forest birds of the middle Atlantic states. Wildl. Monogr. 103:1-34.
- Robinson, Scott K., F.R. Thompson III, ; T.M. Donovan, D.R. Whitehead, and J. Faaborg. 1995. Regional forest fragmentation and the nesting success of migratory birds. Science. Vol. 267 no.: p. 1987-1990.
- Rohr, J.R. N.T. Halstead and T. R. Raffel. 2011. Modeling the future distribution of the amphibian chytrid fungus: the influence of climate and human associated factors. Journal of Applied Ecology 8, 174-176.
- Romme, R., A. Henry, R. King, T. Glueck, and K. Tyrell. 2002. Home range near hibernacula in spring and autumn. Pp. 153-164 in A. Kurta, J. Kennedy, eds. The Indiana Bat: Biology and Management of an Endangered Species. Austin, TX: Bat Conservation International.
- Roscoe, D. and G.P. Howard. 1974. The face of famine. The Conservationist Dec./Jan. 1974-1975.
- Rosenberg, K.V., R.S. Hames, R.W. Rohrbaugh, Jr., S. Barker Swarthout, J.D. Lowe, and A.A. Dhondt. 2003. A land manager's guide to improving habitat for forest thrushes. The Cornell Lab of Ornithology. Accessed October 2012 at: http://www.birds.cornell.edu/conservation/thrush/thrushguide.pdf.
- Rutgers Cooperative Extension. 2014. Pest and Plant Advisory: Invasive Emerald Ash Borer Detected in New Jersey. Rutgers The State University of New Jersey, New Jersey Agricultural Experiment Station, Rutgers Cooperative Extension, New Brunswick, New Jersey. 21 May 2014. http://plant-pest-advisory.rutgers.edu/invasive-emerald-ash-borer-detected-in-new-jersey/ (Accessed 27 Aug. 2014)
- Ruth, J.M. 2006. Partners in Flight U.S. Website. Served by the USGS Patuxent Wildlife Research Center, Laurel, MD. Accessed January 2014 at: http://www.partnersinflight.org.
- Schmuck, Evie. 2012. Summary of data collected on bog turtles (*Glyptemys muhlenbergii*) captured at Great Swamp National Wildlife Refuge.
- Sexton, N.R., A.M. Dietsch, A.W. Don Carlos, L. Koontz, A.N. Solomon, and H.M. Miller. 2012. National Wildlife Refuge Visitor Survey 2010/2011: Individual refuge results for great swamp national wildlife refuge (Sampling Periods I and II). U.S. Department of the Interior, U.S. Geological Survey, Reston, VA. January 2012 (Draft).

- Simonson, S., D. Barnett, T. Stohlgren, and USFWS. 2004. The invasive species survey: a report on the invasion of the national wildlife refuge system. A Technical Report for the National Wildlife Refuge System. 38 pp.
- Small, Shelley. 2009. Electronic mail from Shelley Small of USFWS to Lia McLaughlin of USFWS entitled "Re: Fw: Great Swamp NWR Cultural Resources questions", dated 18 May 2009.
- Sneddon, Lesley. 2008. Vegetation classification and mapping of Great Swamp National Wildlife Refuge.

  NatureServe. Study prepared for Great Swamp National Wildlife Refuge.
- Snyder, D. and S.R. Kaufman. 2004. An overview of nonindegenous plant species in New Jersey. New Jersey Department of Environmental Protection, Division of Parks and Forestry, Office of Natural Lands Management, Trenton, NJ. 107pp.
- Somerset County Park Commission. 2011. Somerset County Environmental Center. Accessed Sept. 2011 at: http://www.somersetcountyparks.org/parksfacilities/eec/EEC.html.
- Sparks, D.W., C.M. Ritzi, J.E. Duchamp, and J.O. Whitaker, Jr. 2005. Foraging habitat of the Indiana myotis (*Myotis sodalis*) at an urban-rural interface. Journal of Mammalogy 86: 713-718.
- Spurr, Stephen H. and Burton V. Barnes. 1980. Forest Ecology. 3rd Ed. Pages 545-548. Malabar: Krieger.
- Stanford, Scott D. 2007. Glacial Lake Passaic. Unearthing New Jersey, Vol. 3, No. 2. pp. 2-3.
- Stanko, Carole. 2011. Personal communication regarding testing for chronic wasting disease in deer in New Jersey.

  Deer Project Leader for NJ Division of Fish and Wildlife. 18 Nov. 2011.
- Stout, S., L. Iverson, A. Prasad, and M. Peters. 2008. Potential changes of tree species habitats in the Pennsylvania wilds. www.northeastclimateimpacts.org
- Swanston, C., M. Janowiak, L. Iverson, L. Parker, D. Mladenoff, L. Brandt, M., St. Pierre, A. Prasad, S. Matthews, M. Peters, D. Higgins, and A. Dorland. 2011. Ecosystem vulnerability assessment and synthesis: a report from the climate change response framework project in northern Wisconsin. Gen. Tech. Rep. NRS-82. Newtown Square, PA: U.S. Department of Agriculture, Forest Service, Northern Research Station. 142 p.
- Ten Towns Committee. 2012. Ten Towns Committee, Great Swamp Watershed Management Committee, Cedar Knolls, NJ. Accessed January 2014 at: http://www.tentowns.org/
- Thomas, R.A. 1978. A cultural resources survey of at the Great Swamp National Wildlife Refuge, New Jersey.

  Report submitted to Heritage Conservation and Recreation Service, Interagency Archeological Services,

  Atlanta. Mid-Atlantic Archaeological Research, Inc., Newark, DE.
- Trust for Public Land. 2011. The Trust for Public Land: New Jersey. Accessed September 2011 at: http://www.tpl.org/what-we-do/where-we-work/new-jersey.
- Turner, M.M., A.P. Rockhill, C.S. DePerno, J.A. Jenks, R.W. Klaver, A.R. Jarding, T.W. Grovenburg, and K.H. Pollock. 2011. Evaluating the effect of predators on white-tailed deer: movement and diet of coyotes. Journal of Wildlife Management 75: 905-912.
- U.S. Census Bureau. 2010. Population Estimates Program and American Fact Finder. Retrieved September 2011. http://factfinder.census.gov/home/saff/main.html?\_lang=en.

- ---.. 2011a. Guide to State and Local Census Geography New Jersey. U.S. Department of Commerce, Economics and Statistics Administration, U.S. Census Bureau. Last Rev. 22 Dec. 2011. Accessed January 2012 at: http://www.census.gov/geo/www/guidestloc/pdf/NJ GSLCG.pdf.
- ---. 2011b. 2010 Census: New Jersey Profile. U.S. Department of Commerce, Economics and Statistics Administration, U.S. Census Bureau. Created 25 Aug. 2011; Last Rev. 22 Dec. 2011. Accessed January 2012 at: http://www.census.gov/geo/www/guidestloc/pdf/34\_NewJersey.pdf.
- ---. 2011c. Interactive population map. U.S. Department of Commerce, Economics and Statistics Administration, U.S. Census Bureau. Accessed January 2012 at: http://2010.census.gov/2010census/popmap/
- U.S. Department of Agriculture (USDA). 1996. USDA Great Swamp hydrologic unit area project final report. U.S. Department of Agriculture, Natural Resources Conservation Service.
- ---. 2007. Scrub-Shrub Birds. U.S. Department of Agriculture, Natural Resources Conservation Service, Washington, DC. Fish and wildlife habitat management leaflet, number 42. Accessed February 2012 at: http://www.nrcs.usda.gov/internet/FSE\_DOCUMENTS/nrcs143\_022210.pdf.
- ---. 2010. Plant health: Asian longhorned beetle. U.S. Department of Agriculture, Animal and Plant Health Inspection Service. Accessed January 2011 at: http://www.aphis.usda.gov/plant\_health/plant\_pest\_info/asian\_lhb/background.shtml.
- ---. 2012a. Research Natural Areas. U.S. Department of Agriculture, Forest Service, Northern Region, Missoula, MT. Accessed January 2014 at: http://www.fs.usda.gov/detail/r1/specialplaces/?cid=stelprdb5172218
- ---. 2012b. Emerald Ash Borer information. USDA Forest Service Michigan State University, Purdue University, and Ohio State University. Accessed January 2014 at: http://na.fs.fed.us/fhp/eab/.
- ---. Undated. Early Successional Habitat Management: "Feathered Edge" Conservation Practice Job Sheet NH-647. Accessed Mar 2012 at: ftp://ftp-fc.sc.egov.usda.gov/NH/WWW/Technical/Ecology/FeatheredEdge.pdf
- U.S. Environmental Protection Agency. 2008. *Asbestos Dump (EPA ID# NJD980654149)*. U.S. Environmental Protection Agency, Region 2, Congressional District 11. 26 Nov. 2008. Accessed January 2014 at: http://www.epa.gov/region02/superfund/npl/0200769c.pdf.
- ---. 2011a. Rolling Knolls Landfill (EPA ID# NJD980505192). U.S. Environmental Protection Agency, Region 2, Congressional District 11. Accessed January 2014 at: http://www.epa.gov/region02/superfund/npl/0200542c.pdf
- ---. 2011b. Asbestos Dump (EPA ID NJD980654149) NPL listing history. EPA Region 20 Congressional District 11 Millington, Morris County. Accessed June 2011 at: http://www.epa.gov/region02/superfund/npl/0200769c.pdf.
- U.S. Fish and Wildlife Service (USFWS).1984. Great Swamp National Wildlife Refuge Hydrology Study. Joint Study prepared by USFWS and the Morris County Soil Conservation District. Marvin Armstrong and David Westerling. U.S. Department of the Interior, U.S. Fish and Wildlife Service, Newton Corner MA.
- ---. 1987. Final Environmental Impact Statement, Master Plan, Great Swamp National Wildlife Refuge. U.S. Department of the Interior, U.S. Fish and Wildlife Service, Newton Corner, MA.

- ---. 1990. Regional Wetlands Concept Plan, Emergency Wetlands Resources Act, Northeast Region. U.S. Department of the Interior, U.S. Fish and Wildlife Service, Newton Corner, MA. Oct. 1990. Accessed January 2011 at: http://library.fws.gov/wetlands/regionalwetlands\_ne1990.pdf.
- ---. 1997a. Significant Habitats and Habitat Complexes of the New York Bight Watershed. U.S. Department of the Interior, U.S. Fish and Wildlife Service, Southern New England-New York Bight Coastal Ecosystems Program, Charlestown, RI. Completed November 1996; Published November 1997. Accessed January 2011 at: http://library.fws.gov/pubs5/begin.htm.
- ---. 1997b. Significant Habitats and Habitat Complexes of the New York Bight Watershed: Passaic Meadows (Complex #24). U.S. Department of the Interior, U.S. Fish and Wildlife Service, Southern New England-New York Bight Coastal Ecosystems Program, Charlestown, RI. Completed November 1996; Published November 1997. Accessed January 2014 at: http://library.fws.gov/pubs5/web\_link/text/pme\_form.htm#Passaic%20Meadows.
- ---. 1997c. National Wildlife Refuge System Improvement Act of 1997. Public Law 105-57. October 9, 1997. Accessed January 2014 at: http://www.fws.gov/northeast/planning/downloads/NWRSimprovementact.pdf.
- ---. 1997d. Final rule to list Northern population of the bog turtle threatened and the southern population as threatened due to similarity of appearance. Federal Register Notice November 4, 1997. Vol. 62 No. 213
- ---. 2000a. Fish and Wildlife Service Refuge Management, Part 602 National Wildlife Refuge System Planning, Chapter 1 Refuge Planning Overview (602 FW 1). 21 June 2000 (FWM 355; Supersedes 602 FW 1, 06/23/96, FWM 201). Accessed January 2014 at: http://www.fws.gov/policy/602fw1.pdf.
- ---. 2000b. Fish and Wildlife Service Refuge Management, Part 602 National Wildlife Refuge System Planning, Chapter 3 Comprehensive Conservation Planning Process (602 FW 3). 21 June 2000 (FWM 355; Supersedes 602 FW 3, 06/23/96, FWM 201). Accessed January 2014 at: http://www.fws.gov/policy/602fw3.pdf.
- ---. 2000c. Fish and Wildlife Service Refuge Management, Part 602 National Wildlife Refuge Systems Planning, Chapter 4 Step-Down Management Planning (602 FW 4). 21 June 2000 (FWM 355). Accessed January 2014 at: http://www.fws.gov/policy/602fw4.pdf.
- ---. 2000d. Fish and Wildlife Service Refuge Management, Part 603 National Wildlife Refuge System Uses, Chapter 2 Compatibility (603 FW 2). 17 Nov. 2000 (Supersedes 5 RM 20). Accessed January 2014 at: http://www.fws.gov/policy/603fw2.pdf.
- ---. 2001a. Fish and Wildlife Service Refuge Management, Part 601 National Wildlife Refuge System, Chapter 3
  Biological Integrity, Diversity, and Environmental Health (601 FW 3). 16 April 2001 (FWM 366). Accessed
  January 2014 at: http://www.fws.gov/policy/601fw3.pdf.
- ---. 2001b. Bog Turtle [Clemmys muhlenbergii] Northern Population Recovery Plan. May 15, 2001. U.S. Department of the Interior, U.S. Fish and Wildlife Service, Hadley, Massachusetts. Accessed January 2014 at: http://ecos.fws.gov/docs/recovery\_plan/010515.pdf.
- ---. 2001c. A Handbook for Outreach. U.S. Department of the Interior, U.S. Fish and Wildlife Service. March 2001. Accessed January 2012 at: http://library.fws.gov/pubs/outreach\_handbook01pdf.pdf.

- ---. 2001d. Draft American bittern habitat model. U.S. Department of the Interior, U.S. Fish and Wildlife Service, Region 5 Gulf of Maine Program, Falmouth, Maine. March 2001. Accessed January 2012 at: http://www.fws.gov/r5gomp/gom/habitatstudy/metadata/american\_bittern\_model.htm.
- ---. 2001e. Draft Northern harrier habitat model. U.S. Department of the Interior, U.S. Fish and Wildlife Service, Region 5 Gulf of Maine Program, Falmouth, Maine. May 2001. Accessed January 2012 at: http://www.fws.gov/r5gomp/gom/habitatstudy/metadata/northern\_harrier\_model.htm.
- ---. 2001f. Draft blue-winged warbler habitat model. U.S. Department of the Interior, U.S. Fish and Wildlife Service, Region 5 Gulf of Maine Program, Falmouth, Maine. Accessed March 2012 at: http://www.fws.gov/r5gomp/gom/habitatstudy/metadata/blue-winged\_warbler\_model.htm.
- ---. 2001g. Draft short-eared owl habitat model. U.S. Department of the Interior, U.S. Fish and Wildlife Service, Region 5 Gulf of Maine Program, Falmouth, Maine. June 2001. Accessed March 2012 at: http://www.fws.gov/r5gomp/gom/habitatstudy/metadata/short-eared\_owl\_model.htm.
- ---. 2002a. Revenue sharing payments. January 2002. U.S. Department of the Interior, U.S. Fish and Wildlife Service, Division of Realty. Accessed September 2012 at: http://library.fws.gov/Pubs9/revenue\_sharing02.pdf.
- ---. 2002b. Wildlife and Habitat Management. U.S. Department of the Interior, U.S. Fish and Wildlife Service, National Wildlife Refuge System, Arlington, Virginia. Accessed March 2012 at: http://www.fws.gov/fire/outreach/Wildlife\_and\_Habitat\_Management.pdf.
- ---. 2003a. The National Strategy for Management of Invasive Species for the National Wildlife Refuge System. 23

  April 2003. Accessed January 2014 at: http://www.fws.gov/invasives/pdfs/NationalStrategyFinalRevised0504.pdf.
- ---. 2003b. Annual Wetlands and Water Management Program for Managed Wetlands for Great Swamp National Wildlife Refuge. U.S. Department of the Interior, U.S. Fish and Wildlife Service, Basking Ridge, NJ.
- ---. 2003c. Migratory Bird Disease Contingency Plan for Great Swamp National Wildlife Refuge. U.S. Department of the Interior, U.S. Fish and Wildlife Service, Great Swamp National Wildlife Refuge, Basking Ridge, New Jersey.
- ---. 2004a. A Blueprint for the Future of Migratory Birds: Migratory Bird Program Strategic Plan 2004-2014. U.S. Department of the Interior, U.S. Fish and Wildlife Service, Migratory Birds and State Programs, Arlington, Virginia. 2004. Accessed March 2012 at: http://www.fws.gov/migratorybirds/AboutUS/mbstratplan/finalmbstratplan.pdf
- ---. 2004b. Writing Refuge Management Goals and Objectives: A Handbook. U.S. Department of the Interior, U.S. Fish and Wildlife Service, National Wildlife Refuge System. Accessed January 2014 at: http://library.fws.gov/Pubs9/writingrefugegoals04.pdf.
- ---. 2006a. Fish and Wildlife Service Refuge Management, Part 601 National Wildlife Management System, Chapter 1 National Wildlife Management System Mission and Goals and Refuge Purposes (601 FW 1). 26 July 2010 (Supersedes Director's Order 132 and Exhibit 1, 01/18/01, and 2 RM 1, 03/12/82). Accessed January 2014 at http://www.fws.gov/policy/601fw1.pdf.

- ---. 2006b. Fish and Wildlife Service Refuge Management, Part 603 National Wildlife Refuge System Uses, Chapter 1 Appropriate Refuge Uses (603 FW 1). 26 July 2006. Accessed January 2014 at: http://www.fws.gov/policy/603fw1.pdf
- ---. 2006c. Fish and Wildlife Service Refuge Management, Part 605 Wildlife-Dependent Recreation, Chapter 1 General Guidelines for Wildlife-Dependent Recreation (605 FW 1). 26 July 2006 (Supersedes 8 RM 1, 05/24/85). Accessed January 2014 at: http://www.fws.gov/policy/605fw1.pdf.
- ---. 2006d. 2007 Administrative Guidelines for State Wildlife Grants. October 18, 2006. U.S. Department of the Interior, U.S. Fish and Wildlife Service, Washington, DC.
- ---. 2006e. Memorandum from the Regional Chief, National Wildlife Refuge System, to Refuge Manager, Great Swamp National Wildlife System regarding the Final Biological Review Report. U.S. Department of the Interior, U.S. Fish and Wildlife Service, Hadley, Massachusetts. 17 Jan. 2006.
- ---. 2007a. Indiana Bat (*Myotis sodalis*) Draft Recovery Plan: First Revision. U.S. Department of the Interior, U.S. Fish and Wildlife Service, Fort Snelling, Minnesota. Accessed January 2014 at: http://www.fws.gov/northeast/nyfo/es/IndianaBatapr07.pdf.
- ---. 2007b. USFWS Strategic Plan Fiscal Year 2007 to 2011, Region 5, Partners for Fish and Wildlife Program, Coastal Program. U.S. Department of the Interior, U.S. Fish and Wildlife Service, Northeast Regional Office, Hadley, Massachusetts. August 2007. Accessed December 2010 at: http://www.fws.gov/partners/Strategic\_Plans/Regions/Final\_rR5\_Partners\_and\_Coastal\_Strategic\_Plan%20.pdf.
- ----. 2008a. National Wildlife Refuge Administration Act, Executive Order 12996. Accessed January 2014 at: http://www.fws.gov/refuges/policiesandbudget/EOFactSheet.html.
- --. 2008b. Birds of Conservation Concern 2008. U.S. Department of Interior, Fish and Wildlife Service, Division of Migratory Bird Management, Arlington, Virginia. 85 pp. Accessed January 2014 at: http://www.fws.gov/migratorybirds/NewReportsPublications/SpecialTopics/BCC2008/BCC2008.pdf.
- ---. 2008c. Digest of Federal Resource Laws of Interest to the U.S. Fish and Wildlife Service: Endangered Species Act of 1973. U.S. Department of the Interior, U.S. Fish and Wildlife Service. Accessed January 2014 at: http://www.fws.gov/laws/lawsdigest/esact.html
- ---. 2008d. Indiana Bat Revised 2007 rangewide population estimate. U.S. Department of the Interior, U.S. Fish and Wildlife Service, Endangered Species Program, Ecological Services Field Office, Bloomington, Indiana. http://www.fws.gov/midwest/endangered/mammals/inba/inba 2007pop.html.
- ---. 2008e. Chronic Wasting Disease Surveillance and Contingency Plan for Great Swamp National Wildlife Refuge.
  U.S. Department of the Interior, U.S. Fish and Wildlife Service, Great Swamp National Wildlife Refuge,
  Basking Ridge, New Jersey.
- ---. 2008f. Fire Management in the Northeast: Keeping Fire on Our Sides. U.S. Department of the Interior, U.S. Fish and Wildlife Service, Fire Management Program, Hadley, Massachusetts. Accessed March 2012 at: http://www.fws.gov/northeast/refuges/fire/pdf/Fire\_Management\_in\_the\_Northeast\_brochure.pdf.
- ---. 2009a. Deer Hunting Plan for Great Swamp National Wildlife Refuge. U.S. Department of the Interior, U.S. Fish and Wildlife Service, Great Swamp National Wildlife Refuge, Basking Ridge, New Jersey.

- ---. 2009b. North Atlantic Conservation Cooperative. Development and Operations Plan. U.S. Department of the Interior, U.S. Fish and Wildlife Service. Northeast Regional Office, Hadley, Massachusetts. Accessed Jan 2012 at: http://www.fws.gov/northeast/science/pdf/NorthAtlanticLCCfinal.pdf.
- ---. 2010a. Rising to the Urgent Challenge: Strategic Plan for Responding to Accelerating Climate Change. U.S. Department of the Interior, U.S. Fish and Wildlife Service.
- ---. 2010b. National Wildlife Refuge System. U.S. Department of the Interior, U.S. Fish and Wildlife Service. Accessed December 2010 at: http://www.fws.gov/refuges/.
- ---. 2010c. The White-Nose Syndrome Mystery: Something is Killing Our Bats. U.S. Department of the Interior, U.S. Fish and Wildlife Service, Hadley, MA. Accessed February 2011 at: http://www.fws.gov/whitenosesyndrome/pdf/White-nose\_mystery.pdf.
- ---. 2010d. Invasive Species. U.S. Department of the Interior, U.S. Fish and Wildlife Service, Environmental Contaminants Program. Accessed October 2011 at: http://www.fws.gov/contaminants/Issues/InvasiveSpecies.cfm.
- ---. 2010e. Youth in Conservation Careers: Understanding the Public Lands Corps Act and the Youth Conservation Corps. U.S. Department of the Interior, U.S. Fish and Wildlife Service. Accessed November 2011 at: http://www.fws.gov/letsgooutside/PDF/youth\_fact\_sheet\_final.pdf.
- ---. 2011a. Permits: Special Use Permits. U.S. Department of the Interior, U.S. Fish and Wildlife Service, National Wildlife Refuge System. Accessed August 2011 at: http://www.fws.gov/refuges/visitors/permits.html.
- ---. 2011b. United States Fish and Wildlife Service Cadastral Geodatabase FwsInterest. U.S. Department of the Interior, U.S. Fish and Wildlife Service, Arlington, VA. May 1, 2011. Accessed October 2011 at: http://www.fws.gov/GIS/data/CadastralDB/FwsInterest.html.
- ---. 2011c. Digest of Federal Resource Laws of Interest to the U.S. Fish and Wildlife Service: Youth Conservation Corps Act. Accessed November 2011 at: http://www.fws.gov/laws/lawsdigest/youthcn.html.
- ---. 2011d. Chesapeake Marshlands National Wildlife Complex: Using Science to Burn for Wildlife. U.S. Department of the Interior, U.S. Fish and Wildlife Service, MD/DE Fire Management Zone, Cambridge, Maryland. March 2011. Accessed March 2012 at: http://www.fws.gov/northeast/refuges/fire/pdf/Ches\_Marshlands\_final\_burning\_for\_wildlife.pdf.
- ---. 2012a. Fire on National Wildlife Refuges. U.S. Department of the Interior, U.S. Fish and Wildlife Service. Accessed March 2012 at: http://www.fws.gov/fire/outreach/Fire on National Wildlife Refuges.pdf.
- ---. 2012b. Burning for Wildlife. U.S. Department of the Interior, U.S. Fish and Wildlife Service. Accessed March 2012 at: http://www.fws.gov/fire/outreach/BurningforWildlife.pdf.
- ---. 2012c. Prescribed Fire Maintains Native Grasslands in Upstate New York. U.S. Department of the Interior, U.S. Fish and Wildlife Service. Accessed March 2012 at: http://www.fws.gov/northeast/refuges/fire.pdf/Iroquoisfacts.pdf.
- ---. 2012d. Special Management Areas. U.S. Department of the Interior, U.S. Fish and Wildlife Service, National Wildlife Refuge System. Accessed April 2012 at: http://www.fws.gov/refuges/whm/wilderness.html.

- ---. 2012e. White-nose syndrome surveillance and summer monitoring of bats at Great Swamp National Wildlife Refuge: detecting presence of the disease and evidence of recovery during the maternity season. U.S. Department of the Interior, U.S. Fish and Wildlife Service, Great Swamp National Wildlife Refuge, 2012.
- ---. 2012f. Summary of bat research at Great Swamp National Wildlife Refuge, Morris County, New Jersey during 2006-2012. U.S. Department of the Interior, U.S. Fish and Wildlife Service, Great Swamp National Wildlife Refuge, 2012.
- ---. 2012g. Annual deer hunt program 2012: Great Swamp National Wildlife Refuge. U.S. Department of the Interior, U.S. Fish and Wildlife Service, Great Swamp National Wildlife Refuge, Basking Ridge, New Jersey. 2012.
- ---. 2012h. Assessing impact of predators on bog turtles at Great Swamp National Wildlife Refuge. U.S. Department of the Interior, U.S. Fish and Wildlife Service, Great Swamp National Wildlife Refuge, Basking Ridge, New Jersey. Information by Dorothy Fecske, Refuge Biologist, 2012.
- ---. 2012i. Assessing effectiveness of habitat restoration activities at restoring historic bog turtle habitat at Great Swamp National Wildlife Refuge. U.S. Fish and Wildlife Service, Great Swamp National Wildlife Refuge, Basking Ridge, New Jersey. Information by Dorothy Fecske, Refuge Biologist, 2012.
- ---. 2012j. Summary of Woodcock (*Philohela minor*) data collected on Great Swamp National Wildlife Refuge by New Jersey Division of Fish and Wildlife and the U.S. Fish and Wildlife Service (1968 2012). (Draft) Prepared by Evie Schmuck.
- USFWS. 2014. White-Nose Syndrome: The Devastating Disease of Hibernating Bats in North America. Department of the Interior, US Fish & Wildlife Service. June 2014. https://www.whitenosesyndrome.org/sites/default/files/resource/white-nose\_fact\_sheet\_6-2014\_1.pdf (Accessed August 2014)
- US Fish & Wildlife Service, National Park Service, US Forest Service, and Bureau of Land Management. White-Nose Syndrome. 2014. www.whitenosesyndrome.org (Accessed August 2014)
- USFWS, NOAA, New York Division of Fish, Wildlife and Marine Resources, and AFWA. 2012. The National Fish, Wildlife and Plants Climate Adaptation Strategy: Public Review Draft. January 2012. Accessed February 2012 at: http://www.wildlifeadaptationstrategy.gov.
- U.S. Forest Service. 2011. Northeastern Area: Forest Health Protection Bacterial Leaf Scorch. U.S. Forest Service, Northeastern Area Office, Newtown Square, PA. Accessed January 2014 at: http://www.na.fs.fed.us/fhp/bls/.
- U.S. Geological Survey (USGS). 2007. Chronic Wasting Disease (Fact Sheet 2007-3070). U.S. Department of the Interior, U.S. Geological Survey, National Wildlife Health Center, Madison, WI. August 2007. Accessed November 2011 at: http://www.nwhc.usgs.gov/disease\_information/chronic\_wasting\_disease/index.jsp.
- ---. 2010. National Wetlands Research Center Strategic Plan: 2010-2015. U.S. Department of the Interior, U.S. Geological Survey. Accessed December 2010 at: http://www.nwrc.usgs.gov/about/5-year-plan.htm
- ---. 2011a. Chronic Wasting Disease. U.S. Department of the Interior, U.S. Geological Survey, National Wildlife Health Center, Madison, WI. Accessed November 2011 at: http://www.nwhc.usgs.gov/disease\_information/chronic\_wasting\_disease/index.jps.

- ---. 2011b. Distribution of chronic wasting disease in North America (map). U.S. Department of the Interior, U.S. Geological Survey, National Wildlife Health Center, Madison, WI. Accessed November 2011 at: http://www.nwhc.usgs.gov/images/cwd/cwd\_map.jpg.
- ---. 2011c. West Nile Virus. U.S. Department of the Interior, U.S. Geological Survey, National Wildlife Health Center, Madison, WI. Accessed November 2011 at: http://diseasemaps.usgs.gov/wnv\_background.html.
- ---. 2011d. West Nile Virus: New Jersey Bird (map). U.S. Geological Survey. Accessed November 2011 at: http://diseasemaps.usgs.gov/wnv\_nj\_bird.html.
- ---. 2011e. West Nile Virus: New Jersey Human (map). U.S. Geological Survey. Accessed November 2011 at: http://diseasemaps.usgs.gov/wnv\_nj\_human.html.
- Valent, Mick. 2011. Personal communication regarding the status and effects of White-Nose Syndrome in New Jersey. 1 Feb. 2011.
- Whitcomb, R.F., C.S. Robbins, J.F. Lynch, B.L. Whitcomb, M.K. Klimkiewicz, D. Bystrak. 1981. Effects of forest fragmentation on avifauna of the eastern deciduous forest. Ecological Studies.
- White, Lindsay. In Prep. Roost selection of Indiana bats (*Myotis sodalis*) in northern New Jersey, at local and landscape levels. M.S. Thesis research proposal: William Paterson University, Wayne, NJ. 20 pp.
- Wild and Scenic Rivers Act of 1968, 16 U.S.C. 1271-1287, Public Law 90-542, approved October 2, 1968 (82 Stat. 906), as amended by Public Law 98-444, approved October 4, 1984 (98 Stat. 1714) and Public Law 99-663, approved November 17, 1986 (100 Stat. 4294). Accessed January 2014 at: http://www.fws.gov/laws/lawsdigest/wildriv.html.
- Wilderness Act of 1964, 16 U.S.C. 1131-1136, 78 Stat. 890, Public Law 88-577, approved September 3, 1964. Accessed January 2014 at: http://www.fws.gov/laws/lawsdigest/wildrns.html.
- Wisconsin Department of Agriculture, Trade, and Consumer Protection (DATCP). 2012. Wisconsin's emerald ash borer information source. Wisconsin Department of Agriculture, Trade, and Consumer Protection, Madison, WI. Accessed October 2012 at: http://datcpservices.wisconsin.gov/eab/index.jsp.
- Woodcock Task Force, Migratory Shore and Upland Game Bird Working Group, and Association of Fish and Wildlife Agencies. 2008. American Woodcock Conservation Plan: A Summary of and Recommendations for Woodcock Conservation in North America. James R. Kelley, Jr. and Scot J. Williamson (ed.). Wildlife Management Institute.

## Appendix A



USFWS

Tree Swallow

## Suspected or Known Species on Great Swamp National Wildlife Refuge

Table A-1. VERTEBRATE SPECIES DOCUMENTED AT GREAT SWAMP NWR

		easons tional W			Swamp (Birds) <sup>2</sup>	CCP	Foca	
Species <sup>1</sup>	Spring	Summer	Fall	Winter	Nesting	CCP Resource of Concern	Focal Species	
		B	IRDS					
Loons, Grebes and Cormorar	nts		IINDO					
Red-throated loon		I				Π		
Common Ioon								
American Coot								
Horned grebe	+	1	r			Х		
Double-crested cormorant	+		<u>'</u>			^		
Pied-billed grebe	u	r	0	r		X		
Herons and Ibis	u							
Least bittern	u	u	u	l	Υ	X		
American Bittern	u	u	u		Y	X		
Little blue heron	0	0	0		I	X		
Black-crowned night heron	-	0	0			^		
Yellow-crowned night heron	r	r				Х		
Green Heron	ı	ı				^		
Glossy Ibis	+							
White Ibis				^ ^	l cidental			
Cattle Egret			1	AC	Cidentai			
Snowy egret	-					V		
	r	r	r			X		
Coots and Rails			T	I		Т		
American coot								
King rail					.,	X		
Virginia rail	С	С	С	r	Y	Х		
Sandhill Crane			ı	1	cidental	T 1/2 T		
Sora	u	u	u	r	Υ	X		
Gulls	1	T	T	I	T			
Herring gull	0	0	0	u				
Ring-billed gull	u	1	u	С				
Laughing gull								
Greater black-backed gull								
Lesser black-backed gull	Accidental							
Black-tern	Accidental							
Ducks and Geese								
American black duck	С	u	С	u	Υ	Х		
American widgeon	u	r	С	0		Х		
Atlantic brant	Accidental							
Atlantic Canada goose				С		X		

	Se Nat	easons ional W	on the /ildlife	Great S Refuge	Swamp (Birds) <sup>2</sup>	CCP of C	Foca
Species <sup>1</sup>	Spring	Summer	Fall	Winter	Nesting	CCP Resource of Concern	Focal Species
(migrant)							
Atlantic Canada goose	С	С	С	С	Υ		
Blue-winged teal	u	u	u		Y	Х	
Bufflehead	r		r	r			
Canvasback	r		r	r		Х	
Common goldeneye	<del>                                     </del>		r	r		X	
Common merganser	r		<u> </u>	r		X	
Gadwall	u	r	u	0		X	
Greater White-fronted goose	+ -	'	u		cidental	Λ	
Green –winged teal	С	r	С	u	Y	Х	
Hooded merganser	u	u	u	0	Y	X	
Lesser scaup	+ <del>u</del>	l u	u	_	cidental		
Mallard	а	а	а	a	Y		
Mute swan (e)	a	а	а	а	Į.		
Northern pintail	u	r	С	u		Х	
Northern shoveler	0	r	0	r		X	
Red-breasted merganser	1 0	'	0	r		X	
Ring-necked duck	С			0		X	
Ruddy duck	-		r			X	
Snow goose	<u> </u>		r	r		^	
Tundra swan	r		0	0	oidontal		
Wood duck	+				cidental	Х	
	a	а	а	u	Y		
Wrens/Nuthatches House wren	Τ ,				Υ	T	
Marsh wren	С	a	С	_	Y	X	
Carolina wren	С	С	С	r	Y	X	
Common grackle	С			u	Y	^	
Red-breasted nuthatch	a	С	a	0	ī		
Cedar waxwing	0	0	u	0	Y		
Downy woodpecker	С	u	С	u	Y		
Eastern meadowlark	С	С	С	С	Y	X	
Brown Creeper	u	u	u	0	Y	X	
White-breasted nuthatch	u	u	u	u	Y	^	
Winter wren	C	С	С	C	Ť	X	
	u		u	u			
Woodpeckers Pileated woodpecker					V	T	
Northern flicker	0	0	0	0	Y	X	
Hairy woodpecker	С	С	С	u	Y	X	
Red-headed woodpecker	u	u	u	u	Y	X	
iven-lieanen moonbeckei	0	0	0	u	Y	٨	

	Se Nat	easons tional W	on the	Great S Refuge	Swamp (Birds) <sup>2</sup>	CCP Resource of Concern	Foca
Species <sup>1</sup>	Spring	Summer	Fall	Winter	Nesting		Focal Species
Red-bellied woodpecker	С	С	С	С	Y		
Horned lark		r	r	r	·	Х	
Yellow-bellied sapsucker	u		u	r		X	
Shrikes and Vireos				-			
White-eyed vireo	u	u	u		Υ		
Northern shrike	r		r	r			
Yellow-throated vireo	u	u	u		Υ	Х	
Philadelphia vireo			0				
Red-eyed vireo	С	С	С		Υ		
Warbling vireo	С	u	r		Υ		
Loggerhead shrike		1	1	Ac	cidental	I	
Owls							
Eastern screech-owl	u	u	u	u	Υ	Х	
Barred owl	u	u	u	u	Υ		
Barn owl	0	0	0	0		Х	
Northern saw-whet owl	r		r	r		Х	
Long-eared owl	0		0	0		Х	
Short-eared owl	r			r		Х	
Great horned owl	С	С	С	С	Υ		
Swallows, Swifts and Nightjars	S	•	•			•	
Cliff swallow	u					Х	
Bank swallow	u	u	u				
Chimney swift	С	С	С		Υ	Х	
Common nighthawk	u	u	С			Х	
Purple martin	u	u			Υ	Х	
Tree swallow	а	а	а	r	Υ		
Chuck-will's widow				Ac	cidental		
Tanagers, Grosbeaks and Bur	tings						
Evening grosbeak	0		0	r			
Indigo bunting	u	0	u		Υ	Х	
Snow bunting			r	r			
Rose-breasted grosbeak	С	С	С		Υ	X	
Orchard oriole	u	u			Υ		
Summer tanager		1	1	Ac	cidental	1	
Scarlet tanager	С	С	С		Υ	X	Х
Cardinal, Finches and Old Wo	rld Finc	hes		ı			
American goldfinch	а	а	С	С	Υ		
Purple Finch	u		u	u		X	
Baltimore oriole	С	С	С		Υ	X	

		easons ional W	CCP of 0	Foca			
Species <sup>1</sup>	Spring	Summer	Fall	Winter	Nesting	CCP Resource of Concern	Focal Species
House finch	С	С	С	С	Υ		
Northern cardinal	С	С	С	С	Y		
White-winged crossbill			r	r	<u>'</u>		
Red crossbill			r	r		X	
Pine siskin	0		0	0		^	
Gallanaceous Birds				U			
Ring-necked pheasant (e)				Δο	cidental		
Wild turkey	С	С	С	C	Y		
Crows and Jays				·	<u> </u>		
American crow	а	а	а	а	Y		
Fish crow	u	0	u	0	<u>'</u> Ү		
Doves and Cuckoos	<u> </u>		u	U	ı		
Black-billed cuckoo	T u	u	0		Υ	X	
Mourning dove	a	a	a	а	<u>'</u> Ү		
Yellow-billed cuckoo	u	u	0	a	Y	Х	
Rock dove	C	C	С	С	Y	^	
Sanpipers and Plovers				C	ı ı		
American woodcock	а	С	а	0	Υ	Х	X
Common snipe	a	r	С	0	<u>·</u> Y	X	
Dunlin	r	'		Ŭ		X	
Greater yellowlegs	u	u	u			X	
Killdeer	С	C	С	0	Υ	X	
Least sandpiper	С	u	0	Ŭ		X	
Lesser yellowlegs	u	0	u			X	
Pectoral sandpiper	u	u	u			X	
Ruff		, <u> </u>		Ac	cidental	,,	
Semipalmated sandpiper	0	0	0	, (0		Х	
Short-billed dowitcher	r	r				X	
Solitary sandpiper	С	u	u			X	
Spotted sandpiper	С	u	u		Υ	X	
Upland sandpiper	r	<u> </u>				X	
Flycatchers	<u> </u>						
Acadian flycatcher	0	0			Υ	Х	
American pipit	u		u		· ·	, ,	
American robin	a	а	а	u	Υ		
Eastern kingbird	С	С	С	<u> </u>	Y	Х	
Eastern phoebe	С	С	С	r	<u>·</u> Y	, ,	
Eastern wood pewee	С	С	С	'	Y	Х	Х
Great-crested flycatcher	С	С	С		Y	X	

	Se Nat	easons tional W	on the ildlife l	Great S Refuge	Swamp (Birds) <sup>2</sup>	of C	Focal Species
Species <sup>1</sup>	Spring	Summer	Fall	Winter	Nesting	CCP Resource of Concern	
Least flycatcher	u	0	0		Υ	Х	
Olive-sided flycatcher	0	r	0			Х	
Yellow-bellied flycatcher	0	r	0			X	
Willow flycatcher	С	С	С		Υ	Х	Χ
Hawks, Eagles, Falcons, Ospr	ev						
American kestrel	С	u	С	u	Υ	Х	
Bald eagle	0	0	0	0		Х	
Cooper's hawk	u	u	u	u	Υ	Х	
Golden eagle			r	r		Х	
Merlin	0		0	r			
Northern harrier	С	r	С	С		Х	Х
Osprey	u		u			Х	
Peregrine falcon			r			Х	
Red-shouldered hawk	u	u	u	0	Υ	Х	
Red-tailed hawk	С	u	С	С	Υ		
Rough-legged hawk	r		r	0			
Sharp-shinned hawk	u		С	u		Х	
New World Vultures							
Turkey vulture	С	С	С	С			
Black vulture	u	u	u	u	Υ		
Thrushes and Mimics							
Brown thrasher	С	С	С	r	Υ	Х	
Eastern bluebird	С	С	С	С	Υ		
Gray catbird	а	а	а	r	Υ	Х	
Gray-cheeked thrush	u		0			Х	
Hermit thrush	С		С	0			
Northern mockingbird	С	С	С	С	Υ		
Swainson's thrush	u		u				
Veery	С	С	С		Υ	Х	
Varied thrush		ı	I	Ac	cidental	, ·	
Wood thrush	С	С	С		Υ	X	X
Chickadees and Titmice			ı			Ţ .	
Tufted titmouse	а	а	а	а	Y		
Golden-crowned kinglet	С		С	u			
Ruby-crowned kinglet	С		С	0			
Black -capped chickadee		<u> </u>					
Warblers	T T	1	l		V		
American redstart	С	С	С		Y	\ \ \ \ \ \ \ \ \ \ \ \ \ \ \ \ \ \ \	
Black-and-white warbler	С	С	С		Υ	X	

	Se Nat	easons ional W	on the	Great S Refuge	Swamp (Birds) <sup>2</sup>	CCP Resource of Concern	Foca
Species <sup>1</sup>	Spring	Summer	Fall	Winter	Nesting		Focal Species
Blackburnian warbler	u	0	u			X	
Blackpoll warbler	С	0	С			,	
Black-throated blue warbler	С	0	С			Х	
Black-throated green warbler	С	0	С			X	
Blue-winged warbler	С	С	С		Υ	X	X
Canada warbler	С	r	С		'	X	
Cerulean warbler	0	0				X	
Common yellowthroat	a	a	а	r	Y		
Connecticut warbler	- u	u	0	'	'		
Golden-winged warbler	0					Х	
Hooded warbler	0		0			X	
Blue-gray gnatcatcher						,	
Kentucky warbler	0	r				Х	
Louisiana waterthrush	u	0	0		Υ	X	
Magnolia warbler	C	0	С		•		
Mourning warbler	u	0	0				
Nashville warbler	u		u			Х	
Northern parula	С	0	С			X	
Northern waterthrush	С	u	u		Υ		
Ovenbird	С	С	С		Υ		
Palm warbler	С		u				
Pine warbler	u		0			Х	
Prairie warbler	0					Х	
Prothonotary warbler	0	r	r		Υ	Х	
Tennessee warbler	u	0	u				
Wilson's warbler	u		u			Х	
Worm-eating warbler	u	0				Х	
Yellow warbler	а	а	u		Υ		
Yellow-breasted chat	0	0	0		Υ	Х	
Yellow-rumped warbler	а		С				
Yellow-throated warbler	r					Х	
Sparrows, Towhees, Juncos							
Chipping sparrow	С	С	С	r	Υ		
Eastern towhee	а	а	а	r	Υ	Х	Х
Dark-eyed junco	С		С	С			
Field sparrow	С	С	С	u	Υ	Х	
Fox sparrow	u		u	0			
Grasshopper sparrow	r		r			Х	
Savannah sparrow	u		u	r		Χ	

		easons tional W	CCP of 0	Foca			
Species <sup>1</sup>	Spring	Summer	Fall	Winter	Nesting	CCP Resource of Concern	Focal Species
Lincoln's sparrow	0		u				
White-throated sparrow	С		С	С		Х	
Swamp sparrow	a	а	a	u	Υ		
Vesper sparrow	0	r	0	r	•	Х	
American tree sparrow	С		С	С			
Common redpoll	r		r	r			
Le Conte's Sparrow	1	<u>l</u>	1 -		cidental	<u>ı                                      </u>	
Sharp-tailed Sparrow (Nelson's)				Ac	cidental		
White-crowned sparrow	0		0				
Song sparrow	а	а	а	С	Υ		
Blackbirds and Orioles							
Red winged blackbird	а	а	а	u	Υ		
Rusty blackbird	С		С	u		Х	
bobolink						Х	
Ruby-throated hummingbird	u	0	u		Υ		
Brown headed cowbird	С	С	С	0	Υ		
Yellow-headed blackbird				Ac	cidental		
Monk Parakeet (e)					cidental		
		MA	MMALS				
Beaver							
Big brown bat							
black bear							
Coyote							
Eastern chipmunk							
Eastern cottontail							
Eastern red bat						X	
Eastern small-footed bat						X	
Gray fox							
Gray squirrel							
Hoary bat						Х	
house mouse Indiana bat						X	X
Little brown bat						X	^
Longtail weasel						^	
Masked shrew							
Meadow jumping mouse  Meadow vole							
Mink							

	Se Nat	easons tional W	CCP of 0	Foca			
Species <sup>1</sup>	Spring	Summer	Fall	Winter	Nesting	CCP Resource of Concern	Focal Species
Muskrat							
Northern myotis						Х	
Opossum							
raccoon							
Red fox							
Red squirrel							
River otter						Х	
Short-tailed shrew							
Silver-haired bat						Х	
Smoky shrew							
Southern flying squirrel							
Southern red-backed vole							
Starnose mole							
Striped skunk							
Tri-colored bat						Х	
White-footed mouse							
Whitetail deer							
Woodchuck							
Woodland jumping mouse							
Woodland vole							
		AMP	HIBIANS	3			
Blue-spotted salamander						X	Х
Red-spotted newt							
Northern dusky salamander							
Redback salamander							
Northern slimy salamander							
Four –toed salamander						Х	
Northern red salamander							
Upland chorus frog							
Spring peeper							
Northern cricket frog							
Northern gray treefrog							
Bullfrog							
Green frog							
Wood frog							
Pickerel frog	1						
Northern leopard frog	1						
Southern leopard frog							
American toad							

		easons tional W	CCP of (	Foca			
Species <sup>1</sup>	Spring	Summer	Fall	Winter	Nesting	CCP Resource of Concern	Focal Species
Fowler's toad							
		REI	PTILES				
Eastern mud turtle							
Black rat snake							
Bog turtle						Х	Х
Common musk turtle							
Common snapping turtle							
Eastern box turtle						Х	
Eastern garter snake							
Eastern hognose snake							
Eastern milk snake							
Eastern ribbon snake							
Eastern smooth earth snake							
Eastern worm snake							
Five-lined skink							
Northern black racer							
Northern brown snake							
Northern ringneck snake							
Northern water snake							
Painted turtle							
Redbelly turtle							
Red-eared slider							
Smooth green snake						Х	
Spotted turtle						Х	
Wood turtle						X	Χ
		F	ISH				
American Brook Lamprey						Х	
Banded Killifish							
Banded Sunfish						Х	
Black Crappie							
Blacknose Dace							
Bluegill							
Bluespotted sunfish Bridle Shiner						\ \ \ \ \ \ \ \ \ \ \ \ \ \ \ \ \ \ \	
						X	
Brook Trout						X	
Brown trout							
Brown Bullhead Chain Pickerel							
			<u> </u>				
Common Carp							

	Se Nat	easons ional W	CCP of	Foca			
Species <sup>1</sup>	Spring	Summer	Fall	Winter	Nesting	CCP Resource of Concern	Focal Species
Common Shiner							
Creek Chub							
Creek Chubsucker							
Eastern Mudminnow							
Eastern Silvery Minnow							
Fallfish							
Golden Shiner							
Grass Pickerel							
Green Sunfish							
Inland Silverside							
Johnny Darter							
Largemouth Bass							
Mud Sunfish							
Pumpkinseed							
Redbreast Sunfish							
Redfin Pickerel							
Satinfin Shiner							
Smallmouth Bass							
Spotfin Shiner							
Spottail Shiner							
Tessellated Darter							
White Crappie							
White Sucker							
Yellow Bullhead							
Yellow Perch							

## **NOTES**

<sup>&</sup>lt;sup>1</sup> Species List compiled from Great Swamp NWR Inventory Lists and NJDEP Bureau of Freshwater Fisheries (2009)

Seasonal occurrence is based upon the likelihood of viewing a species while birding at the refuge (a = abundant, c = common, u = uncommon, o = occasional, r = rare), as indicated in the US Fish and Wildlife Service Great Swamp National Wildlife Refuge Bird List (http://www.fws.gov/northeast/greatswamp/).

Table A-2. INVERTEBRATE SPECIES DOCUMENTED AT GREAT SWAMP NW

Class or Subclass	Order/Suborder	Family/Subfamily	Genius/Species	Common Name
		Bu	utterflies	
Insecta	Lepidoptera	Pieridae	Colias philodice	Clouded sulphur
Insecta	Lepidoptera	Pieridae	Colias eurytheme	Orange sulfur
Insecta	Lepidoptera	Pieridae	Phoebis sennae	Cloudless sulphur
Insecta	Lepidoptera	Pieridae	Pieris rapae	Cabbage white
Insecta	Lepidoptera	Papilionidae	Battus philenor	Pipevine swallowtail
Insecta	Lepidoptera	Papilionidae	Papilio glaucus	Eastern tiger swallowtail
Insecta	Lepidoptera	Papilionidae	Papilio troilus	Spicebush swallowtail
Insecta	Lepidoptera	Lycaenidae	Feniseca tarquinius	Harvester
Insecta	Lepidoptera	Lycaenidae	Lycaena philaeas	American copper
Insecta	Lepidoptera	Lycaenidae	Satryium titus	Coral hairstreak
Insecta	Lepidoptera	Lycaenidae	Satryium calanus	Banded hairstreak
Insecta	Lepidoptera	Lycaenidae	Satryium liparops	Striped hairstreak
Insecta	Lepidoptera	Lycaenidae	Parrhasius m-album	White M hairstreak
Insecta	Lepidoptera	Lycaenidae	Satyrium favonius	Southern hairstreak
Insecta	Lepidoptera	Lycaenidae	Strymon melinus	Gray hairstreak
Insecta	Lepidoptera	Lycaenidae	Everes comyntas	Eastern tailed blue
Insecta	Lepidoptera	Lycaenidae	Celastrina ladon	Spring azure
Insecta	Lepidoptera	Lycaenidae	Celastrina neglecta	Summer Azure
Insecta	Lepidoptera	Lycaenidae	Callophrys augustinus	brown elfin
Insecta	Lepidoptera	Nymphalidae	Speyeria cybele	Great spangled fritillary
Insecta	Lepidoptera	Nymphalidae	Phyciodes tharos	Pearl crescent
Insecta	Lepidoptera	Nymphalidae	Euphydryas phaeton	Baltimore checkerspot
Insecta	Lepidoptera	Nymphalidae	Polygonia interrogationis	Question mark
Insecta	Lepidoptera	Nymphalidae	Polygonia comma	Eastern comma
Insecta	Lepidoptera	Nymphalidae	Nymphalis vau-album	Compton tortoiseshell
Insecta	Lepidoptera	Nymphalidae	Nymphalis antiopa	Mourning cloak
Insecta	Lepidoptera	Nymphalidae	Vanessa virginensis	American lady
Insecta	Lepidoptera	Nymphalidae	Vanessa cardui	Painted lady
Insecta	Lepidoptera	Nymphalidae	Vanessa atalanta	Red admiral
Insecta	Lepidoptera	Nymphalidae	Junonia coenia	Common buckeye
Insecta	Lepidoptera	Nymphalidae	Lirnenitis arthemis astynax	Red-spotted purple
Insecta	Lepidoptera	Nymphalidae	Lirnenitis archippus	Viceroy
Insecta	Lepidoptera	Nymphalidae/ Satyrinae	Enodia anthedon	Northern pearly-eye
Insecta	Lepidoptera	Nymphalidae/ Satyrinae	Satyrodes eurydice	Eyed brown
Insecta	Lepidoptera	Nymphalidae/ Satyrinae	Satyrodes appalachia	Appalachian brown
Insecta	Lepidoptera	Nymphalidae/ Satyrinae	Megisto cymela	Little wood-satyr
Insecta	Lepidoptera	Nymphalidae/ Satyrinae	Cercyonis pegala	Common wood-nymph
Insecta	Lepidoptera	Nymphalidae/ Danainae	Danaus plexippus	Monarch

Class or Subclass	Order/Suborder	Family/Subfamily	Genius/Species	Common Name
Insecta	Lepidoptera	Hesperiidae	Epargyreus clarus	Silver -spotted skipper
Insecta	Lepidoptera	Hesperiidae	Achalarus lyciades	Hoary edge
Insecta	Lepidoptera	Hesperiidae	Thorybes bathyllus	Southern cloudywing
Insecta	Lepidoptera	Hesperiidae	Erynnis horatius	Horace's duskywing
Insecta	Lepidoptera	Hesperiidae	Erynnis juvenalis	Juvenal's duskywing
Insecta	Lepidoptera	Hesperiidae	Erynnis baptisiae	Wild indigo duskywing
Insecta	Lepidoptera	Hesperiidae	Nastra Iherminier	Swarthy skipper
Insecta	Lepidoptera	Hesperiidae	Ancyloxypha numitor	Least skipper
Insecta	Lepidoptera	Hesperiidae	Thymelicus lineola	European skipper
Insecta	Lepidoptera	Hesperiidae	Hyephila phyleus	Fiery skipper
Insecta	Lepidoptera	Hesperiidae	Polites themistocles	Tawny-edged skipper
Insecta	Lepidoptera	Hesperiidae	Polites peckius	Peck's skipper
Insecta	Lepidoptera	Hesperiidae	Polites orignenes	Crossline skipper
Insecta	Lepidoptera	Hesperiidae	Wallengrenia egeremet	Northern broken-dash
Insecta	Lepidoptera	Hesperiidae	Pompeius verna	Little glassywing
Insecta	Lepidoptera	Hesperiidae	Atalopedes campestris	Sachem
Insecta	Lepidoptera	Hesperiidae	Anatrytone logan	Delaware skipper
Insecta	Lepidoptera	Hesperiidae	Poanes massasoit	Mulberry wing
Insecta	Lepidoptera	Hesperiidae	Poanes hobomok	Hobomok skipper
Insecta	Lepidoptera	Hesperiidae	Poanes zabulon	Zabulon skipper
Insecta	Lepidoptera	Hesperiidae	Poanes viator	Broad-wing skipper
Insecta	Lepidoptera	Hesperiidae	Euphyes dion	Dion skipper
Insecta	Lepidoptera	Hesperiidae	Euphyes conspicua	Black dash
Insecta	Lepidoptera	Hesperiidae	Euphyes vestris	Dun skipper
Insecta	Lepidoptera	Hesperiidae	Panoquina ocola	Ocola skipper
Moths				
Insecta	Lepidoptera	Apatelodidae	Apelodes torrefacta	
Insecta	Lepidoptera	Apatelodidae	Olceclostera angelica	
Insecta	Lepidoptera	Arctiidae	Cisseps fulvicollis	
Insecta	Lepidoptera	Arctiidae	Clamensia albata	
Insecta	Lepidoptera	Arctiidae	Crambidia pallida	
Insecta	Lepidoptera	Arctiidae	Cycnia tenera	
Insecta	Lepidoptera	Arctiidae	Ecpantheria scribonia	
Insecta	Lepidoptera	Arctiidae	Grammia virgo	
Insecta	Lepidoptera	Arctiidae	Halysidota tessellaris	
Insecta	Lepidoptera	Arctiidae	Haploa clymene	
Insecta	Lepidoptera	Arctiidae	Hyphantria cunea	
Insecta	Lepidoptera	Arctiidae	Lophocampa caryae	
Insecta	Lepidoptera	Arctiidae	Phragmatobia fulignosa	
Insecta	Lepidoptera	Arctiidae	Phragmatobia lineata	
Insecta	Lepidoptera	Arctiidae	Pyrrharctia isabella	
Insecta	Lepidoptera	Arctiidae	Spilosoma virginica	
Insecta	Lepidoptera	Attevidae	Atteva punctella	
Insecta	Lepidoptera	Cossidae	Zeuzera pyrina	
Insecta	Lepidoptera	Drepanidae	Drepana arcuata	

Class or Subclass	Order/Suborder	Family/Subfamily	Genius/Species	Common Name
Insecta	Lepidoptera	Drepanidae	Drepana bilineata	
Insecta	Lepidoptera	Drepanidae	Oreta rosea	
Insecta	Lepidoptera	Gelechiidae	Arogalea cristifasciella	
Insecta	Lepidoptera	Gelechiidae	Chionodes mediofuscella	
Insecta	Lepidoptera	Geometridae	Alsophila pometaria	
Insecta	Lepidoptera	Geometridae	Anavitrinella pampinaria	
Insecta	Lepidoptera	Geometridae	Cepphis armataria	
Insecta	Lepidoptera	Geometridae	Chloroclystis rectangulata	
Insecta	Lepidoptera	Geometridae	Coryphista meadii	
Insecta	Lepidoptera	Geometridae	Costaconvexa centrostrigaria	
Insecta	Lepidoptera	Geometridae	Cyclophora pendulinaria	
Insecta	Lepidoptera	Geometridae	Ectropis crepuscularia	
Insecta	Lepidoptera	Geometridae	Ennomos magnaria	
Insecta	Lepidoptera	Geometridae	Ennomos subsignaria	
Insecta	Lepidoptera	Geometridae	Eubaphe mendica	
Insecta	Lepidoptera	Geometridae	Euchlaena serrata	
Insecta	Lepidoptera	Geometridae	Eulithis gracilineata	
Insecta	Lepidoptera	Geometridae	Euphyia unangulata intermediata	
Insecta	Lepidoptera	Geometridae	Eupithecia miserulata	
Insecta	Lepidoptera	Geometridae	Eusarca confusaria	
Insecta	Lepidoptera	Geometridae	Eutrapela clemataria	
Insecta	Lepidoptera	Geometridae	Haematopis grataria	
Insecta	Lepidoptera	Geometridae	Heliomata cycladata	
Insecta	Lepidoptera	Geometridae	Idaea dimidiata	
Insecta	Lepidoptera	Geometridae	Itame pustularia	
Insecta	Lepidoptera	Geometridae	Lytrosis unitaria	
Insecta	Lepidoptera	Geometridae	Melanophia signataria	
Insecta	Lepidoptera	Geometridae	Metarranthis homuraria	
Insecta	Lepidoptera	Geometridae	Nacophora quemaria	
Insecta	Lepidoptera	Geometridae	Nematocampa limbata	
Insecta	Lepidoptera	Geometridae	Nemoria mimosaria	
Insecta	Lepidoptera	Geometridae	Orthonama centrostrigaria	
Insecta	Lepidoptera	Geometridae	Paleacrita merricata	
Insecta	Lepidoptera	Geometridae	Paleacrita vernata	
Insecta	Lepidoptera	Geometridae	Phigalia denticulata	
Insecta	Lepidoptera	Geometridae	Phigalia strigataria	
Insecta	Lepidoptera	Geometridae	Phigalia titea	
Insecta	Lepidoptera	Geometridae	Pleuroprucha insularia	
Insecta	Lepidoptera	Geometridae	Scopula inductata	
Insecta	Lepidoptera	Geometridae	Scopula limboundata	
Insecta	Lepidoptera	Geometridae	Semithothsia aequiferaria	
Insecta	Lepidoptera	Geometridae	Tetracis crocallata	
Insecta	Lepidoptera	Geometridae	Xanthotype utricaria	
iiisecia	Lepidopiera	Geometridae	Λαπιποιγρ <del>ο</del> υπισαπα	

Class or Subclass	Order/Suborder	Family/Subfamily	Genius/Species	Common Name
Insecta	Lepidoptera	Lasiocampidae	Artace cribraria	
Insecta	Lepidoptera	Lasiocampidae	Malacosoma americanum	
Insecta	Lepidoptera	Lasiocampidae	Malacosoma disstria	
Insecta	Lepidoptera	Limacodidae	Apoda biguttata	
Insecta	Lepidoptera	Limacodidae	Apoda y-inversum	
Insecta	Lepidoptera	Limacodidae	Parasa chloris	
Insecta	Lepidoptera	Limacodidae	Sibine stimulea	
Insecta	Lepidoptera	Lymantriidae	Dasychira cinnamomea	
Insecta	Lepidoptera	Mimallonidae	Lacosoma chiridota	
Insecta	Lepidoptera	Lymantriidae	Acronicta americana	
Insecta	Lepidoptera	Lymantriidae	Orgyia leucostigma	
Insecta	Lepidoptera	Noctuidae	Acronicta oblinita	
Insecta	Lepidoptera	Noctuidae	Acronicta ovata	
Insecta	Lepidoptera	Noctuidae	Agrotis ipsilon	
Insecta	Lepidoptera	Noctuidae	Allotria elonympha	
Insecta	Lepidoptera	Noctuidae	Amphipyra pyramidoides	
Insecta	Lepidoptera	Noctuidae	Anagrapha falcifera	
Insecta	Lepidoptera	Noctuidae	Anathix ralla	
Insecta	Lepidoptera	Noctuidae	Apamea dubitans	
Insecta	Lepidoptera	Noctuidae	Apamea ophiogramma	
Insecta	Lepidoptera	Noctuidae	Archanara oblonga	
Insecta	Lepidoptera	Noctuidae	Autographia precationis	
Insecta	Lepidoptera	Noctuidae	Balsa labecula	
Insecta	Lepidoptera	Noctuidae	Bellura anoa	
Insecta	Lepidoptera	Noctuidae	Bomolocha manalis	
Insecta	Lepidoptera	Noctuidae	Caenurgina erechtea	
Insecta	Lepidoptera	Noctuidae	Catocala amica	
Insecta	Lepidoptera	Noctuidae	Catocala andromedae	
Insecta	Lepidoptera	Noctuidae	Catocala blandula	
Insecta	Lepidoptera	Noctuidae	Catocala cara	
Insecta	Lepidoptera	Noctuidae	Catocala coccinata	
Insecta	Lepidoptera	Noctuidae	Catocala concumbens	
Insecta	Lepidoptera	Noctuidae	Catocala connubialis	
Insecta	Lepidoptera	Noctuidae	Catocala gracilis	
Insecta	Lepidoptera	Noctuidae	Catocala grynea	
Insecta	Lepidoptera	Noctuidae	Catocala ilia	
Insecta	Lepidoptera	Noctuidae	Catocala lineella	
Insecta	Lepidoptera	Noctuidae	Catocala obscura	
Insecta	Lepidoptera	Noctuidae	Catocala palaeogama	
Insecta	Lepidoptera	Noctuidae	Catocala praeclara	
Insecta	Lepidoptera	Noctuidae	Catocala residua	
Insecta	Lepidoptera	Noctuidae	Catocala retecta	
Insecta	Lepidoptera	Noctuidae	Catocala serena	
Insecta	Lepidoptera	Noctuidae	Catocala ultronia	
Insecta	Lepidoptera	Noctuidae	Cerma cerintha	
Insecta	Lepidoptera	Noctuidae	Chaetaglaea sericea	

Class or Subclass	Order/Suborder	Family/Subfamily	Genius/Species	Common Name
Insecta	Lepidoptera	Noctuidae	Chrysnaympha formosa	
Insecta	Lepidoptera	Noctuidae	Cirrhophanus triangulifer	
Insecta	Lepidoptera	Noctuidae	Coenophila opacifrons	
Insecta	Lepidoptera	Noctuidae	Colocasia flavicornis	
Insecta	Lepidoptera	Noctuidae	Condica videns	
Insecta	Lepidoptera	Noctuidae	Cucullia asteroides	
Insecta	Lepidoptera	Noctuidae	Cucullia convexipennis	
Insecta	Lepidoptera	Noctuidae	Egira altemans	
Insecta	Lepidoptera	Noctuidae	Epigalea decliva	
Insecta	Lepidoptera	Noctuidae	Euagrotis illapsa	
Insecta	Lepidoptera	Noctuidae	Eudryas grata	
Insecta	Lepidoptera	Noctuidae	Eudryas unio	
Insecta	Lepidoptera	Noctuidae	Eupsilia devia	
Insecta	Lepidoptera	Noctuidae	Eutelia pulcherrima	
Insecta	Lepidoptera	Noctuidae	Feltia subgothica	
Insecta	Lepidoptera	Noctuidae	Galgula partita	
Insecta	Lepidoptera	Noctuidae	Harrisimemna trisignata	
Insecta	Lepidoptera	Noctuidae	Heliothis zea	
Insecta	Lepidoptera	Noctuidae	Himella intractata	
Insecta	Lepidoptera	Noctuidae	Hyppa xylinoides	
Insecta	Lepidoptera	Noctuidae	Hypsoropha hormos	
Insecta	Lepidoptera	Noctuidae	ldia aemula	
Insecta	Lepidoptera	Noctuidae	Idia americalis	
Insecta	Lepidoptera	Noctuidae	Idia lubricalis	
Insecta	Lepidoptera	Noctuidae	Lacinipolia meditata	
Insecta	Lepidoptera	Noctuidae	Lacinipolia renigera	
Insecta	Lepidoptera	Noctuidae	Lemmeria digitalis	
Insecta	Lepidoptera	Noctuidae	Leucania lapidaria	
Insecta	Lepidoptera	Noctuidae	Leucania ursula	
Insecta	Lepidoptera	Noctuidae	Leuconycta diphteroides	
Insecta	Lepidoptera	Noctuidae	Macrochilo orciferalis	
Insecta	Lepidoptera	Noctuidae	Megalographa biloba	
Insecta	Lepidoptera	Noctuidae	Meropleon diversicolor	
Insecta	Lepidoptera	Noctuidae	Metaxaglaea viatica	
Insecta	Lepidoptera	Noctuidae	Morrisonia confusa	
Insecta	Lepidoptera	Noctuidae	Nedra ramosula	
Insecta	Lepidoptera	Noctuidae	Noctua pronuba	
Insecta	Lepidoptera	Noctuidae	Ochropleura implecta	
Insecta	Lepidoptera	Noctuidae	Oligia chlorostigma	
Insecta	Lepidoptera	Noctuidae	Orthodes cynica	
Insecta	Lepidoptera	Noctuidae	Orthosia rubescens	
Insecta	Lepidoptera	Noctuidae	Paectes abrostolooides	
Insecta	Lepidoptera	Noctuidae	Palthis angulalis	
Insecta	Lepidoptera	Noctuidae	Pangrapta decoralis	
Insecta	Lepidoptera	Noctuidae	Panopoda rufimargo	
Insecta	Lepidoptera	Noctuidae	Papaipema arctivorens	

Class or Subclass	Order/Suborder	Family/Subfamily	Genius/Species	Common Name
Insecta	Lepidoptera	Noctuidae	Papaipema baptisiae	
Insecta	Lepidoptera	Noctuidae	Papaipema cerussata	
Insecta	Lepidoptera	Noctuidae	Papaipema inquaesita	
Insecta	Lepidoptera	Noctuidae	Papaipema nelita	
Insecta	Lepidoptera	Noctuidae	Pericroma saucia	
Insecta	Lepidoptera	Noctuidae	Perigea xanthioides	
Insecta	Lepidoptera	Noctuidae	Phosphila miselioides	
Insecta	Lepidoptera	Noctuidae	Plagiomimicus pityochromus	
Insecta	Lepidoptera	Noctuidae	Plathypena scabra	
Insecta	Lepidoptera	Noctuidae	Plusia contexta	
Insecta	Lepidoptera	Noctuidae	Polia detracta	
Insecta	Lepidoptera	Noctuidae	Psaphida rolandi	
Insecta	Lepidoptera	Noctuidae	Pseudaletia unipuncta	
Insecta	Lepidoptera	Noctuidae	Pseudeustrotia cameola	
Insecta	Lepidoptera	Noctuidae	Raphia frater	
Insecta	Lepidoptera	Noctuidae	Schinia arcigera	
Insecta	Lepidoptera	Noctuidae	Schina rivulosa	
Insecta	Lepidoptera	Noctuidae	Scoliopteryx libatrix	
Insecta	Lepidoptera	Noctuidae	Simyra henrici	
Insecta	Lepidoptera	Noctuidae	Spodoptera omithogalli	
Insecta	Lepidoptera	Noctuidae	Sunira bicolorago	
Insecta	Lepidoptera	Noctuidae	Trichoplusia ni	
Insecta	Lepidoptera	Noctuidae	Ulolonche culea	
Insecta	Lepidoptera	Noctuidae	Xestia dilucida	
Insecta	Lepidoptera	Noctuidae	Xestia dolosa	
Insecta	Lepidoptera	Noctuidae	Xestia smithii	
Insecta	Lepidoptera	Noctuidae	Zale aeruginosa	
Insecta	Lepidoptera	Noctuidae	Zale horrida	
Insecta	Lepidoptera	Noctuidae	Zale lunata	
Insecta	Lepidoptera	Notodontidae	Datana contracta	
Insecta	Lepidoptera	Notodontidae	Datana ministra	
Insecta	Lepidoptera	Notodontidae	Heterocampa guttivitta	
Insecta	Lepidoptera	Notodontidae	Heterocampa obliqua	
Insecta	Lepidoptera	Notodontidae	Hyparpax aurora	
Insecta	Lepidoptera	Notodontidae	Macrurocampa marthesia	
Insecta	Lepidoptera	Notodontidae	Nadata gibbosa	
Insecta	Lepidoptera	Notodontidae	Psaphida rolandi	
Insecta	Lepidoptera	Notodontidae	Pseudaletia unipuncta	
Insecta	Lepidoptera	Notodontidae	Pseudeustrotia cameola	
Insecta	Lepidoptera	Notodontidae	Oligcentria lignicolor	
Insecta	Lepidoptera	Notodontidae	Peridea angulosa	
Insecta	Lepidoptera	Notodontidae	Peridea ferruginea	
Insecta	Lepidoptera	Notodontidae	Pheosia rimosa	
Insecta	Lepidoptera	Notodontidae	Schizura unicornis	
Insecta	Lepidoptera	Notodontidae	Symmerista albifrons	

Class or Subclass	Order/Suborder	Family/Subfamily	Genius/Species	Common Name
Insecta	Lepidoptera	Oecophoridae	Agonopterix pulvipennella	
Insecta	Lepidoptera	Oecophoridae	Semioscopis inornata	
Insecta	Lepidoptera	Pyralidae	Aglossa cuprina	
Insecta	Lepidoptera	Pyralidae	Agriphila vulgivagella	
Insecta	Lepidoptera	Pyralidae	Desmia funeralis	
Insecta	Lepidoptera	Pyralidae	Herculia infimbrialis	
Insecta	Lepidoptera	Pyralidae	Herpetogramma aegealis	
Insecta	Lepidoptera	Pyralidae	Munroedes futilalis	
Insecta	Lepidoptera	Pyralidae	Munroessa icciusalis	
Insecta	Lepidoptera	Pyralidae	Nomophila nearctica	
Insecta	Lepidoptera	Pyralidae	Parapediasia teterrella	
Insecta	Lepidoptera	Pyralidae	Pediasia trisecta	
Insecta	Lepidoptera	Pyralidae	Peoria approximella	
Insecta	Lepidoptera	Pyralidae	Thaumatopsis pexella	
Insecta	Lepidoptera	Pyralidae	Udea rubigalis	
Insecta	Lepidoptera	Pyralidae	Urola nivalis	
Insecta	Lepidoptera	Saturnidae	Actias luna	
Insecta	Lepidoptera	Saturnidae	Antheraea polyphemus	
Insecta	Lepidoptera	Saturnidae	Automeris io	
Insecta	Lepidoptera	Saturnidae	Callosamia anguifera	
Insecta	Lepidoptera	Saturnidae	Callosamia promethea	
Insecta	Lepidoptera	Saturnidae	Dryocampa rubicunda	
Insecta	Lepidoptera	Saturnidae	Hyalophora cecropia	
Insecta	Lepidoptera	Saturnidae	Podosesia syringae	
Insecta	Lepidoptera	Sesiidae	Synanthedon acerni	
Insecta	Lepidoptera	Sesiidae	Synanthedon exitiosa	
Insecta	Lepidoptera	Sphingidae	Ceratomia amyntor	
Insecta	Lepidoptera	Sphingidae	Ceratomia undulosa	
Insecta	Lepidoptera	Sphingidae	Darapsa myron	
Insecta	Lepidoptera	Sphingidae	Darapsa pholus	
Insecta	Lepidoptera	Sphingidae	Darapsa versicolor	
Insecta	Lepidoptera	Sphingidae	Dolba hyloeus	
Insecta	Lepidoptera	Sphingidae	Eumorpha pandorus	
Insecta	Lepidoptera	Sphingidae	Laothoe juglandis	
Insecta	Lepidoptera	Sphingidae	Manduca quinquemaculata	
Insecta	Lepidoptera	Sphingidae	Paonias astylus	
Insecta	Lepidoptera	Sphingidae	Paonias excaecatus	
Insecta	Lepidoptera	Sphingidae	Smerinthus jamaicensis	
Insecta	Lepidoptera	Tortricidae	Acleris logiana	
Insecta	Lepidoptera	Tortricidae	Acleris chalybeana	
Insecta	Lepidoptera	Tortricidae	Acleris schalleriana vibumana	
Insecta	Lepidoptera	Tortricidae	Argyrotaenia velutinana	
Insecta	Lepidoptera	Tortricidae	Chimoptesis pennsylvaniana	
Insecta	Lepidoptera	Tortricidae	Pandemis limitata	

Class or Subclass	Order/Suborder	Family/Subfamily	Genius/Species	Common Name
Insecta	Lepidoptera	Noctuidae	Zale undularis	
Insecta	Lepidoptera	Noctuidae	Renia nemoralis	
Insecta	Lepidoptera	Noctuidae	Archanara subflava ?	
Insecta	Lepidoptera	Arctiidae	Cycnia tenera?	
Insecta	Lepidoptera	Arctiidae	Holomelina opella	
Insecta	Lepidoptera	Geometridae	Eulithis sp.	
Insecta	Lepidoptera	Geometridae	Eupithecia sp.	
Insecta	Lepidoptera	Geometridae	Metarranthis sp.	
Insecta	Lepidoptera	Geometridae	Nemoria bistriana?	
Insecta	Lepidoptera	Geometridae	Pero sp.	
Insecta	Lepidoptera	Noctuidae	Eupsilia sp.	
Insecta	Lepidoptera	Noctuidae	Leucania	
Insecta	Lepidoptera	Tortricidae	Cydia sp.	
Insecta	Lepidoptera	Tortricidae	Phaneta sp.	
Insecta	Lepidoptera	Tortricidae	Pseudexentera sp.	
		Additional I	nsects/Myriapods	
Insecta	Hymenoptera	Formicidae spp.		Ants
Insecta	Hymenoptera	Vespidae		Hornets
Insecta	Neuroptera	Chrysopidae		Green lacewing
Insecta	Neoptera	Corydalidae		Dobsonflies
Insecta	Diptera	Lauxaniidae		Lauxanid flies
Insecta	Diptera	Simulidae		Black flies
Insecta	Diptera	Asilidae		Robber flies
Insecta	Diptera	Chironomidae spp (4)		Midges
Insecta	Diptera	Tipulidae spp (3)		Crane flies
Insecta	Diptera	Cucilidae spp (3)		Mosquitoes
Insecta	Diptera	Muscidae		House flies
Insecta	Diptera	Tipulidae	Muscus sp.	Crane flies
Insecta	Diptera	Dolichopodiadae	•	Long legged flies
Insecta	Diptera	Lauxaniidae		Lauxanid flies
Insecta	Diptera	Ichneumoninae		Ichneumous flies
Insecta	Diptera	Tabanidae		Horse-flies
Insecta	Diptera	Tenthredinidae		Common sawflies
Insecta	Trichoptera	Psychomyiidae		Trumpet net/tube making caddisflies
Insecta	Trichoptera	Leptoceridae	Psychomyia sp.	Long-horned caddisflies
Insecta	Trichoptera spp. (3)		, , ,	Caddisflies
Insecta	Trichoptera	Philopotamida		Little black sedges
Insecta	Trichoptera	hydropsychida	Chimarra sp.	Great gray-spotted sedges
Insecta	Odonata	Libellulidae	Arctopsyche sp.	Skimmers/pearcher dragonflies
Insecta	Odonata/Zygoptera	Coenagrionidae spp (2)	. , .	Damselflies
Insecta	Odonata/Zygoptera	Coenagrionidae		Pond damselflies
Insecta	Diptera/Nematocera	Simuliidae	Argia sp.	Black fly
Insecta	Ephemeroptera	Heptageniidae	Simulium vittatum	March brown and Cahill mayflies

Class or Subclass	Order/Suborder	Family/Subfamily	Genius/Species	Common Name
Insecta	Ephemeroptera	Heptageniidae	Stenonema sp.	Little maryatt
Insecta	Hemiptera/	Membracidae	Epeorus sp.	Treehoppers
mocota	Homoptera	spp.(2)		Песпоррега
Insecta	Hemiptera /Homoptera	Cicadellidae spp. (7)		Leafhoppers
Insecta	Hemiptera	Aphididae		Aphids
Insecta	Hemiptera	Pentatonidae		Green stink bug
Insecta	Hemiptera	Pentatonidae sp.	Acrosternum hilare	Stink bugs
Insecta	Hemiptera	Miridae spp. (2)		Plant bugs
Insecta	Hemiptera	Mesoveliidae		Water treaders
Insecta	Hemiptera	Lygaeidae spp. (2)		Seed bugs
Insecta	Hemiptera	Reduviidae spp (2)		Assasin bugs
Insecta	Hemiptera	Notonectidae spp (2)		Backswimmers
Insecta	Hemiptera	Belostomatidae		Giant waterbugs
Insecta	Hemiptera	Nepidae		Water scorpions
Insecta	Hemiptera	Corixidae		Water Boatman
Insecta	Hemiptera	Pleidae		Pigmy backswimmers
Insecta	Hemiptera	Saldidae		Shore bugs
Insecta	Coleoptera	Buprestidae		Metallic wood-boring beetles
Insecta	Coleoptera	Staphylinidae		Rove beetles
Insecta	Coleoptera	Silphidae		Sexton beetle
Insecta	Coleoptera	Coccinelidae	Nicrophorus orbicollis	Asian multicolored lady bug
Insecta	Coleoptera	Coccinelidae	Harmonia axyridis	14-spotted lady beetle
Insecta	Coleoptera	Elateridae	Propylea quatuordecimpuretata	Click beetles
Insecta	Coleoptera	Histeridae	,	Hister beetles
Insecta	Coleoptera	Cicinolelidae		6-spotted tiger beetle
Insecta	Coleoptera	Dyticidae	Cincinadela sexgutata	Diving beetles
Insecta	Coleoptera	Halipidae		Crawling water beetles
Insecta	Coleoptera	carabidae		Big headed ground beetle
Insecta	Coleoptera	Carabidae		Bombardier beetle
Insecta	Coleoptera	Carabidae		Ground beetle
Insecta	Coleoptera	Carabidae spp. (9)	Chlaenius sp.	Ground beetle
Insecta	Coleoptera	Scarabaeidae		Scarab beetle
Insecta	Coleoptera	Scarabaeinae	Phyllophaga sp.	True dung beetles
Insecta	Coleoptera	Cantharidae		Soldier beetles
Insecta	Coleoptera	Curculionidae spp. (5)		True weevils
Insecta	Coleoptera	Hydrophilidae spp (2)		Water scavenger beetles
Insecta	Coleoptera	Hydrophilidae		Water scavenger beetles
Insecta	Coleoptera	Chrysomelidae	Oculatais	Lily Pad Leaf Beetle
Insecta	Coleoptera	Chrysomelidae spp. 8	Donacia sp.	Leaf beetles
Insecta	Dictyoptera/Blattaria	Blattellidae		Wood roaches

Class or Subclass	Order/Suborder	Family/Subfamily	Genius/Species	Common Name		
Insecta	Dictopterya/Isoptera			Termites		
Insecta	Dictopterya/ Mantoidea			Mantids		
Insecta	Orthoptera	Acrididae		Short horned grasshoppers		
Insecta	Orthoptera	Tetrigidae		Pygmy grasshoppers		
Insecta	Orthoptera	Tettigoniidae		Long horned grasshoppers		
Insecta	Orthoptera	Cercopidae		spittle bugs		
Insecta	Orthoptera	Gryllidae		Field crickets		
Chilopoda	Lithobiomorpha			Stone centipedes		
		Ar	rachnids			
Arachnida	Araneae spp.(24)			Typical spiders		
Arachnida	Araneae	Pisauridae		Fishing spider		
Arachnida	Acariformes	Ixodidae	Dolomedes sp.	Deer tick		
Arachnida	Acariformes	Ixodidae	Ixodes scapularis	Wood tick		
Arachnida	Acariformes	Hydrachnidia	Dermacentor variabilis	Water mites		
Arachnida	Acariformes	Tetranychidae		Spider mite		
		Cru	istaceans			
Crustacea	Amphipoda	Gammaridae		Scuds		
Crustacea	Amphipoda	Talitridae	Gammarus sp.	Landhopper		
Crustacea	Isopoda	Porcellionidae		Wood louse		
Crustacea	Isopoda	Philosciidae	Porcellio sp.	Common striped wood louse		
		M	lollusks			
Mollusca	Bivalva/Unionoida	Unionidae	Philoscia muscorum	N. Elliptio mussel		
Mollusca	Bivalva	Sphaeriidae	Elliptio complanata	Fingernail clam		
Mollusca	Gastropoda		<i>Sphaerium</i> sp.	Snail		
	Annelid Worms					
Annelida	Oligochaeta			Earthworm		
Annelida	Hirudinea			Leech		
SOURCES						
2009 Great	2009 Great Swamp NWR Bioblitz					
North Amer	ican Butterfly Associati	on Surveys, 1994-20	09			
Aquatic Invertebrate Survey, D.Cook and E.Hill, 2001						
Moth data, Ken Bliss, 2001-2003						

Table A-3. PLANT SPECIES DOCUMENTED AT GREAT SWAMP NWR

Family	Scientific Name	Common Name
Aceraceae	Acer rubrum	red maple
Aceraceae	Acer saccharum	sugar maple
Aceraceae	Acer negundo	boxelder
Aceraceae	Acer platenoidies	Norway maple
Aceraceae	Acer saccharinum	slilver maple
Acoraceae	Acorus calamus	calamus
Alismataceae	Alisma sp.	water plantain
Alismataceae	Alisma subcordatum	American water plantain
Alismataceae	Sagittaria sp.	arrowhead
Alismataceae	Sagittaria latifolia	broadleaf arrowhead
Anacardiaceae	Rhus glabra	smooth sumac
Anacardiaceae	Toxicodendron radicans	eastern poison ivy
Apiaceae	Cicuta bulbifera	bulblet-bearing water hemlock
Apiaceae	Cicuta maculata	spotted water hemlock
Apiaceae	Daucus carota	Queen Anne's lace
Apiaceae	Sanicula	sanicle
Apiaceae	Sium suave	hemlock waterparsnip
Apocynaceae	Apocynum androsaemifolium	spreading dogbane
Apocynaceae	Apocynum cannabinum	Indianhemp
Apocynaceae	Apocynum sp.	dogbane
Aquifoliaceae	llex opaca	American holly
Aquifoliaceae	llex verticillata	common winterberry
Araceae	Arisaema triphyllum	Jack-in-the-pulpit
Araceae	Calla palustris	wild calla
Araceae	Peltandra virginica	green arrow arum
Araceae	Symplocarpus foetidus	skunk cabbage
Araliaceae	Panax quinquefolius	American ginseng
Araliaceae	Panax trifoliata	dwarf ginseng
Asclepiadaceae	Asclepias incarnata	swamp milkweed
Asclepiadaceae	Asclepias purpurea	purple milkweed
Asclepiadaceae	Asclepias syriaca	common milkweed
Asclepiadaceae	Asclepias sp.	milkweed
Asclepiadaceae	Cynanchum laeve	honeyvine
Asteraceae	Achillea millefolium	common yarrow
Asteraceae	Ageratina altissima var. altissima	white snakeroot
Asteraceae	Ageratina altissima var. altissima	white snakeroot
Asteraceae	Ambrosia artemisiifolia	annual ragweed
Asteraceae	Aster divaricatus	white wood aster
Asteraceae	Arctium minus	lesser burdock
Asteraceae	Ambrosia trifida	great ragweed
Asteraceae	Artemisia vulgaris	common wormwood
Asteraceae	Aster sp.	aster
Asteraceae	Bidens cernua	nodding beggartick
Asteraceae	Bidens connata	purplestem beggarticks
Asteraceae	Bidens discoidea	small beggarticks

Family	Scientific Name	Common Name
Asteraceae	Bidens frondosa	devil's beggartick
Asteraceae	Bidens sp.	beggartick
Asteraceae	Bidens tripartita	threelobe beggarticks
Asteraceae	Centaurea stoebe ssp. Micranthos	spotted knapweed
Asteraceae	Chrysanthemum leucanthemum	oxeye daisy
Asteraceae	Cichorium intybus	blue chicory
Asteraceae	Cirsium sp.	thistle
Asteraceae	Cirsium arvense	Canada thistle
Asteraceae	Conyza canadensis	Canadian horseweed
Asteraceae	Coreopsis sp.	tickseed
Asteraceae	Erechtites hieraciifolia	American burnweed
Asteraceae	Erigeron annuus	daisy fleabane
Asteraceae	Erigeron philadelphicus	Philadelphia fleabane
Asteraceae	Eupatorium dubium	coastal plain joe-pyeweed
Asteraceae	Eupatorium fistulosum	trumpetweed
Asteraceae	Eupatorium maculatum	spotted joepyeweed
Asteraceae	Eupatorium perfoliatum	common boneset
Asteraceae	Eupatorium rugosum	white snakeroot
Asteraceae	Eurybia divaricata	white wood aster
Asteraceae	Euthamia graminifolia	flat-top goldentop
Asteraceae	Galinsoga quadriradiata	shaggy soldier
Asteraceae	Gnaphalium obtusifolium	fragrant cudweed
Asteraceae	Hieracium caespitosum	meadow hawkweed
Asteraceae	Hieracium pilosella	hawkweed
Asteraceae	Krigia biflora	two-flower dwarf dandelion
Asteraceae	Lactuca cf. canadensis	Canada lettuce
Asteraceae	Mikania scandens	climbing hempweed
Asteraceae	Packera aurea	golden ragwort
Asteraceae	Packera (Senecio) paupercula	ragwort
Asteraceae	Solidago caesia	wreath goldenrod
Asteraceae	Solidago canadensis	Canada goldenrod
Asteraceae	Solidago gigantea	giant goldenrod
Asteraceae	Solidago patula	rough leaf goldenrod
Asteraceae	Solidago rugosa	wrinkleleaf goldenrod
Asteraceae	Solidago sp.	goldenrod
Asteraceae	Symphyotrichum divaricatum	lawn American-aster
Asteraceae	Symphyotrichum lateriflorum	calico aster
Asteraceae	Symphyotrichum puniceum	purple-stem aster
Asteraceae	Symphyotrichum racemosum	small-head aster
Asteraceae	Taraxacum officinale	common dandelion
Asteraceae	Vernonia noveboracensis	New York ironweed
Balsaminaceae	Impatiens sp.	touch-me-not
Balsaminaceae	Impatiens capensis	jewelweed
Berberidaceae	Berberis thunbergii	Japanese barberry
Berberidaceae	Podophyllum peltatum	mayapple
Betulaceae	Alnus serrulata	hazel alder
Betulaceae	Betula alleghaniensis	yellow birch

Family	Scientific Name	Common Name
Betulaceae	Betula lenta	sweet birch
Betulaceae	Betula populifolia	gray birch
Betulaceae	Carpinus caroliniana	American hornbeam
Betulaceae	Ostrya virginiana	hophornbeam
Boraginaceae	Hackelia virginiana	beggarslice
Boraginaceae	Myosotis laxa	small forget-me-not
Brassicaceae	Alliaria petiolata	garlic mustard
Brassicaceae	Barbarea vulgaris	garden yellowrocket
Brassicaceae	Capsella bursa-pastoris	shepherd's purse
Brassicaceae	Cardamine bulbosa	bulbous bittercress
Brassicaceae	Cardamine hirsuta	hairy bittercress
Brassicaceae	Cardamine impatiens	,
Brassicaceae	Cardamine pensylvanica	cuckoo flower
Brassicaceae	Cardamine pratensis	cuckoo flower
Brassicaceae	Lepidium campestre	field pepperweed
Brassicaceae	Lepidium virginicum	Virginia pepperweed
Callitrichaceae	Callitriche sp.	water starwort
Callitrichaceae	Callitriche terrestris	Callitriche
Campanulaceae	Lobelia cardinalis	cardinalflower
Caprifoliaceae	Lonicera japonica	Japanese honeysuckle
Caprifoliaceae	Lonicera morrowii	Marrow's honeysuckle
Caprifoliaceae	Sambucus canadensis	common elderberry
Caprifoliaceae	Viburnum acerifolium	mapleleaf viburnum
Caprifoliaceae	Viburnum dentatum	southern arrowwood
Caprifoliaceae	Viburnum prunifolium	blackhaw
Caryophyllaceae	Arenaria serpyllifolia	thymeleaf sandwort
Caryophyllaceae	Cerastium fontanum ssp. vulgare	big chickweed
Caryophyllaceae	Cerastium vulgatum	mouse-ear chickweed
Caryophyllaceae	Stellaria graminea	grass-like starwort
Celastraceae	Celastrus orbiculatus	oriental bittersweet
Celastraceae	Celastrus scandens	American bittersweet
Celastraceae	Euonymus alatus	winged burning bush
Celastraceae	Euonymus americana	American strawberry-bush
Ceratophyllaceae	Ceratophyllum demersum	coon's tail
Clethraceae	Clethra alnifolia	coastal sweet pepperbush
Chenopodiaceae	Chenopodium album	goosefoot
Clusiaceae	Hypericum ascyron	great St. Johnswort
Clusiaceae	Hypericum boreale	northern St. Johnswort
Clusiaceae	Hypericum sp.	St. Johnswort
Clusiaceae	Triadenum virginicum	Virginia marsh St. Johnswort
Convallariaceae	Uvularia sessilifolia	wild oats
Convolvulaceae	Convolvulus arvensis	field bindweed
Convolvulaceae	Calystegia sepium	hedge false bindweed
Cornaceae	Cornus amomum	silky dogwood
Cornaceae	Cornus florida	flowering dogwood
Cornaceae	Cornus racemosa	gray dogwood
Cornaceae	Cornus sericea	red-osier dogwood

Family	Scientific Name	Common Name
Cornaceae	Cornus sp.	dogwood
Crassulaceae	Hylotelephium telephium	witch's moneybags
Crassulaceae	Penthorum sedoides	ditch stonecrop
Cupressaceae	Juniperus virginiana	eastern redcedar
Cuscutaceae	Cuscuta gronovii	scaldweed
Cuscutaceae	Cuscuta sp.	dodders
Cyperaceae	Carex sp.	sedge
Cyperaceae	Carex abscondita	concealed sedge
Cyperaceae	Carex albicans var. emmonsii	Emmon's sedge
Cyperaceae	Carex amphibola	eastern narrow leaf sedge
Cyperaceae	Carex aquatilis	water sedge
Cyperaceae	Carex atlantica	prickly bog sedge
Cyperaceae	Carex blanda	Eastern woodland sedge
Cyperaceae	Carex brunescens	brown sedge
Cyperaceae	Carex canescens	silvery sedge
Cyperaceae	Carex comosa	longhair sedge
Cyperaceae	Carex communis	sedge
Cyperaceae	Carex complanata	flattened sedge
Cyperaceae	Carex crinita	fringed sedge
Cyperaceae	Carex debilis	white-edge sedge
Cyperaceae	Carex exilis	meager sedge
Cyperaceae	Carex folliculata	northern long sedge
Cyperaceae	Carex gravida	heavy-fruited sedge
Cyperaceae	Carex grayi	Gray's sedge
Cyperaceae	Carex grisea	inflated narrow-leaf sedge
Cyperaceae	Carex intumescens	greater bladder sedge
Cyperaceae	Carex lacustris	hairy sedge
Cyperaceae	Carex laxiculmis	spreading sedge
Cyperaceae	Carex laxiflora	broad looseflower sedge
Cyperaceae	Carex lupulina	hop sedge
Cyperaceae	Carex Iurida	shallow sedge
Cyperaceae	Carex obtusata	blunt sedge
Cyperaceae	Carex pensylvanica	Pennsylvania sedge
Cyperaceae	Carex radiata	Eastern star sedge
Cyperaceae	Carex scoparia	broom sedge
Cyperaceae	Carex squarrosa	squarrose sedge
Cyperaceae	Carex stipata Muhl. ex Willd.	awlfruit sedge
Cyperaceae	Carex straminea	straw sedge
Cyperaceae	Carex stricta	upright sedge
Cyperaceae	Carex swanii	Swan's sedge
Cyperaceae	Carex tribuloides	blunt broom sedge
Cyperaceae	Carex versicaria	inlfated sedge
Cyperaceae	Carex vulpinoidea var. vulpinoidea	fox sedge
Cyperaceae	Cyperus esculentus	yellow nutsedge
Cyperaceae	Cyperus sp.	flatsedge
Cyperaceae	Cyperus strigosus	strawcolored flatsedge
Cyperaceae	Dulichium arundinaceum	threeway sedge

Family	Family Scientific Name Common N		
Cyperaceae	Eleocharis sp.	spikerush	
Cyperaceae	Eleocharis erythropoda		
Cyperaceae	Eleocharis ovata	ovate spikerush	
Cyperaceae	Eleocharis palustris	marsh spikerush	
Cyperaceae	Eleocharis sp.	spikerush	
Cyperaceae	Eleocharis tenuis var. pseudoptera	slender spikerush	
Cyperaceae	Eleocharis tenuis var. tenuis	slender spikerush	
Cyperaceae	Scirpus atrovirens	black bulrush	
Cyperaceae	Scirpus cyperinus	woolgrass	
Cyperaceae	Scirpus sp.	bulrush	
Cyperaceae	Schoenoplectus fluviatilis	river bulrush	
Dennstaedtiaceae	Dennstaedtia punctilobula	eastern hayscented fern	
Dicranaceae	Dicranum sp.	broom moss	
Dioscoreaceae	Dioscorea quaternata	fourleaf yam	
Dioscoreaceae	Dioscorea villosa	yellow yarn	
Dipsacaceae	Dipsacus fullonum	teasel	
Dryopteridaceae	Athyrium filix-femina	lady fern	
Dryopteridaceae	Dryopteris carthusiana	spinulose shieldfern	
Dryopteridaceae	Dryopteris cristata	crested woodfern	
Dryopteridaceae	Dryopteris marginalis	marginal woodfern	
Dryopteridaceae	Onoclea sensibilis	sensitive fern	
Dryopteridaceae	Polystichum acrostichoides	Christmas fern	
Elaeagnaceae	Elaeagnus umbellata	autumn olive	
Elaeagnaceae	Eleagnus angustifolia	Russian-olive	
Equisetaceae	Equisetum sp.	horsetail	
Equisetaceae	Equisetum arvense	field horsetail	
Ericaceae	Gaylussacia baccata	black huckleberry	
Ericaceae	Gaylussacia frondosa	dangleberry	
Ericaceae	Gaylussacia sp.	huckleberry	
Ericaceae	Kalmia angustifolia	sheep laurel	
Ericaceae	Kalmia latifolia	mountain laurel	
Ericaceae	Lyonia ligustrina	maleberry	
Ericaceae	Rhododendron periclymenoides	pink azalea	
Ericaceae	Rhododendron sp.	rhododendron	
Ericaceae	Rhododendron viscosum	swamp azalea	
Ericaceae	Vaccinium angustifolium	Low-bush blueberry	
Ericaceae	Vaccinium corymbosum	highbush blueberry	
Ericaceae	Vaccinium pallidum	hillside blueberry	
Ericaceae	Vaccinium sp.	blueberry	
Ericaceae	Vaccinium stamineum	deerberry	
Euphorbiaceae	Acalypha rhomboidea	Three-seeded mercury	
Fabaceae	Amphicarpaea bracteata	American hog peanut	
Fabaceae	Apios americana groundnut		
Fabaceae	Gymnocladus dioicus Kentucky coffeetre		
Fabaceae	Lotus corniculatus bird's-foot trefoil		
Fabaceae	Medicago lupulina black medick		
Fabaceae	Melilotus alba	yellow sweetclover	

Family	mily Scientific Name Common N		
Fabaceae	Robinia pseudoacacia	black locust	
Fabaceae	Securigera varia	crownvetch	
Fabacae	Trifolium campestre	low hop-clover	
Fabacae	Trifolium pratense	red clover	
Fabaceae	Trifolium repens	white clover	
Fabaceae	Vicia cracca	Canada pea	
Fabaceae	Vicia tetrasperma	lentil vetch	
Fagaceae	Fagus grandifolia	American beech	
Fagaceae	Quercus alba	white oak	
Fagaceae	Quercus bicolor	swamp white oak	
Fagaceae	Quercus coccinea	scarlet oak	
Fagaceae	Quercus palustris	pin oak	
Fagaceae	Quercus prinus	chestnut oak	
Fagaceae	Quercus rubra	northern red oak	
Fagaceae	Quercus velutina	black oak	
Gentianaceae	Bartonia virginica	yellow screwstem	
Geraniaceae	Geranium maculatum	spotted geranium	
Haloragaceae	Myriophyllum spicatum	Eurasian water milfoil	
Haloragaceae	Proserpinaca palustris	marsh mermaidweed	
Hamamelidaceae	Hamamelis virginiana	American witchhazel	
Hamamelidaceae	Liquidambar styraciflua	sweetgum	
Hydrocharitaceae	Vallisneria americana	Eel-grass	
Iridaceae	Iris sp.	iris	
Iridaceae	Iris pseudacorus	paleyellow iris	
Iridaceae	Iris versicolor	harlequin blueflag	
Iridaceae	Sisyrinchium angustifolium	pointed blue eyed grass	
Iridaceae	Sisyrinchium montanum	Blue-eyed grass	
Isoetaceae	Isoetes sp.	quillwort	
Juglandaceae	Carya alba	mockernut	
Juglandaceae	Carya sp.	hickory	
Juglandaceae	Carya cordiformis	bitternut hickory	
Juglandaceae	Carya glabra	pignut hickory	
Juglandaceae	Carya ovalis	red hickory	
Juglandaceae	Carya ovata	shagbark hickory	
Juglandaceae	Juglans cinerea	butternut	
Juglandaceae	Juglans nigra	black walnut	
Juncaceae	Juncus sp.	rush	
Juncaceae	Juncus acuminatus	sharp fruit rush	
Juncaceae	Juncus effusus	soft rush	
Juncaceae	Juncus militaris	bayonet rush	
Juncaceae	Juncus tenuis poverty rush		
Juncaceae	Luzula multiflora path rush		
Lamiaceae	Glechoma hederacea ground ivy		
Lamiaceae	Lycopus americanus	water-horehound	
Lamiaceae	Lycopus sp. water-horehound		
Lamiaceae			
Lamiaceae	Lycopus virginicus	Virginia water-horehound	

Family	Scientific Name	Scientific Name Common Name		
Lamiaceae	Mentha sp. mint			
Lamiaceae	Mentha arvensis	field mint		
Lamiaceae	Physostegia virginiana	false dragon-head		
Lamiaceae	Prunella vulgaris	common selfheal		
Lamiaceae	Pycnanthemum Michx.	mountainmint		
Lamiaceae	Pycnanthemum tenuifolium	narrowleaf mountainmint		
Lamiaceae	Pycnanthemum virginianum	mountain-mint		
Lamiaceae	Scutellaria lateriflora	blue skullcap		
Lamiaceae	Stachys tenuifolia	smooth hedgenettle		
Lauraceae	Lindera benzoin	northern spicebush		
Lauraceae	Sassafras albidum	sassafras		
Lemnaceae	Lemna sp.	duckweed		
Lemnaceae	Lemna minor	lesser duckweed		
Lemnaceae	Spirodela polyrhiza	common duckmeat		
Lemnaceae	Wolffia sp.	watermeal		
Lemnaceae	Wolffia columbiana	Columbian watermeal		
Lemnaceae	Wolfiella brasiliensis	pond scum		
Lentibulariaceae	Utricularia macrorhiza	common bladderwort		
Lentibulariaceae	Utricularia vulgaris	greater bladderwort		
Leucobryaceae	Leucobryum sp.	moss		
Liliaceae	Allium vineale	wild garlic		
Liliaceae	Erythronium americanum	dogtooth violet		
Liliaceae	Maianthemum canadense	Canada mayflower		
Liliaceae	Medeola virginiana	Indian cucumber		
Liliaceae	Uvularia sessilifolia	sessile leaf bellwort		
Lycopodiaceae	Lycopodium digitatum	fan clubmoss		
Lycopodiaceae	Lycopodium obscurum	princess pine		
Lythraceae	Decodon verticillatus	hairy swamp loosestrife		
Lythraceae	Lythrum salicaria	purple loosestrife		
Magnoliaceae	Liriodendron tulipifera	tuliptree		
Malvaceae	Hibiscus moscheutos ssp. moscheutos	crimsoneyed rosemallow		
Monotropaceae	Monotropa uniflora	indian pipe		
Moraceae	Morus alba	white mulberry		
Myricaceae	Comptonia peregrina	sweet-fern		
Myricaceae	Morella pensylvanica	northern bayberry		
Nymphaeaceae	Nuphar lutea ssp. advena	broad-leaf pond-lily		
Nyssaceae	Nyssa sylvatica	blackgum		
Nyssaceae	Nyssa aquatica	tupelo		
Oleaceae	Fraxinus sp.	ash		
Oleaceae	Fraxinus americana	white ash		
Oleaceae	Fraxinus nigra black ash			
Oleaceae	Fraxinus pennsylvanica green ash			
Onagraceae	Circaea quadrisulcata enchanter's nightsh			
Onagraceae	Epilobium ciliatum ssp. glandulosum fringed willowher			
Onagraceae	Epilobium coloratum purpleleaf willowhe			
Onagraceae	Epilobium leptophyllum	narrowleaf willowherb		
Onagraceae	Ludwigia palustris marsh seedbo			

Family	Scientific Name Common Name		
Onagraceae	Oenothera biennis	common evening primrose	
Orobanchaceae	Epifagus virginiana	beechdrops	
Osmundaceae	Osmunda cinnamomea	cinnamon fern	
Osmundaceae	Osmunda regalis	royal fern	
Oxalidaceae	Oxalis europea	wood sorrel	
Oxalidaceae	Oxalis stricta	upright yellow wood sorrel	
Plantaginaceae	Plantago lanceolata	narrowleaf plantain	
Plantaginaceae	Plantago major	common plantain	
Poaceae	Agrostis sp.	bentgrass	
		common bentgrass or	
Poaceae	Agrostis capillaris	browntop	
Poaceae	Agrostis gigantea	redtop	
Poaceae	Agrostis hymenalis	winter bentgrass	
Poaceae	Agrostis perennans	upland bentgrass	
Poaceae	Agrostis stolonifera	creeping bentgrass	
Poaceae	Andropogon glomeratus	bushy bluestem	
Poaceae	Andropogon virginicus	common broom-sedge	
Poaceae	Andropogon virginicus var. abbreviatus	common broom-sedge	
Poaceae	Anthoxanthum odoratum	sweet vernalgrass	
Poaceae	Arthraxon hispidus	carpgrass	
Poaceae	Brachyelytrum septentrionale	northern shorthusk	
Poaceae	Calamagrostis canadensis	blue-joint reedgrass	
Poaceae	Cinna arundinacea	sweet woodreed	
Poaceae	Cinna latifolia	drooping woodreed	
Poaceae	Dactylis glomerata	orchard grass	
Poaceae	Danthonia spicata	poverty oat grass	
Poaceae	Dichanthelium acuminatum	tapered rosette grass	
Poaceae	Dichanthelium clandestinum	deertongue	
Poaceae	Dichanthelium leucothrix	roughish witchgrass	
Poaceae	Digitaria sp.	crabgrass	
Poaceae	Echinochloa crus-gallii	barnyard grass	
Poaceae	Echinochloa muricata	rough barnyard grass	
Poaceae	Echinochloa walteri	long-awn cock's-spur grass	
Poaceae	Elymus hystrix	bottlebrush grass	
Poaceae	Elymus villosus	hairy wildrye	
Poaceae	Elymus virginicus	Virginia wild rye	
Poaceae	Elytrigia repens	quackgrass	
Poaceae	Eragrostis spectabilis	purple lovegrass	
Poaceae	Festuca filiformis	fine-leaf sheep fescue	
Poaceae	Festuca pratensis	meadow fescue	
Poaceae	Glyceria sp.	mannagrass	
Poaceae	Glyceria canadensis rattlesnake manna		
Poaceae	Glyceria striata fowl mannagrass		
Poaceae	Holcus lanatus	velvetgrass	
Poaceae	Hordeum vulgare	common barley	
Poaceae	Leersia oryzoides rice cutgrass		
Poaceae			

Family	Family Scientific Name Common N		
Poaceae	Leersia virginica	whitegrass	
Poaceae	Lolium perenne	perennial ryegrass	
Poaceae	Microstegium vimineum	Japanese stiltgrass	
Poaceae	Panicum sp.	panicgrass	
Poaceae	Panicum virgatum	switchgrass	
Poaceae	Phalaris arundinacea	reed canarygrass	
Poaceae	Phleum pratense	timothy	
Poaceae	Phragmites australis	common reed	
Poaceae	Poa nemoralis	wood bluegrass	
Poaceae	Poa palustris	fowl bluegrass	
Poaceae	Poa pratensis	Kentucky bluegrass	
Poaceae	Schedonorus pratensis	meadow fescue	
Poaceae	Schizachyrium scoparium	little bluestem	
Poaceae	Sorghastrum nutans	Indiangrass	
Poaceae	Tridens flavus	purpletop tridens	
Polygonaceae	Polygonum amphibium	water smartweed	
Polygonaceae	Polygonum arifolium	halberdleaf tearthumb	
Polygonaceae	Polygonum caespitosum	Oriental lady's thumb	
Polygonaceae	Polygonum hydropiper	marshpepper knotweed	
Polygonaceae	Polygonum hydropiperoides	swamp smartweed	
Polygonaceae	Polygonum lapathifolium	curlytop knotweed	
Polygonaceae	Polygonum pensylvanicum	Pennsylvania smartweed	
Polygonaceae	Polygonum persicaria	spotted ladysthumb	
Polygonaceae	Polygonum punctatum	dotted smartweed	
Polygonaceae	Polygonum robustius	stout smartweed	
Polygonaceae	Polygonum sagittatum	arrowleaf tearthumb	
Polygonaceae	Polygonum scandens	climbing false buckwheat	
Polygonaceae	Polygonum sp.	smartweed	
Polygonaceae	Polygonum virginianum	jumpseed	
Polygonaceae	Rumex acetosella	common sheep sorrel	
Polygonaceae	Rumex crispus	curly dock	
Polytrichaceae	Polytrichum commune	haircap moss	
Pontederiaceae	Heteranthera reniformis	kidneyleaf mud-plantain	
Pontederiaceae	Pontederia cordata	pickerelweed	
Portulacaceae	Claytonia virginica	Virginia springbeauty	
Potamogetonaceae	Potamogeton pusillus	lesser pondweed	
Primulaceae	Anagallis arvensis	scarlet pimpernel	
Primulaceae	Hottonia inflata	American featherfoil	
Primulaceae	Lysimachia ciliata	fringed loosestrife	
Primulaceae	Lysimachia nummularia creeping jenny		
Primulaceae	Lysimachia terristris	swamp candles	
Primulaceae	Trientalis borealis starflower		
Pyrolaceae	Chimaphila maculata	striped prince's pine	
Pyrolaceae	Pyrola sp. wintergreen		
Pyrolaceae	Pyrola rotundifolia	roundleaf wintergreen	
Ranunculaceae	Anemone quinquefolia	wood anenome	
Ranunculaceae	Clematis virginiana	devil's darning needles	

Family	Scientific Name Common Nam	
Ranunculaceae	Enemion biternatum false rue anend	
Ranunculaceae	Ranunculus abortivus	kidneyleaf buttercup
Ranunculaceae	Ranunculus acris	tall buttercup
Ranunculaceae	Ranunculus alleghaniensis	•
Ranunculaceae	Ranunculus pusillus	low spearwort
Ranunculaceae	Ranunculus recurvatus	hooked buttercup
Ranunculaceae	Ranunculus repens	creeping buttercup
Ranunculaceae	Ranunculus sp.	buttercup
Ranunculaceae	Thalictrum dioicum	'
Ranunculaceae	Thalictrum pubescens	king of the meadow
Ranunculaceae	Thalictrum sp.	meadowrue
Rhamnaceae	Frangula alnus	glossy buckthorn
Rhamnaceae	Rhamnus cahtartica	buckthorn
Rosaceae	Agrimonia parviflora	Many-flowered agrimony
Rosaceae	Amelanchier arborea	common serviceberry
Rosaceae	Amelanchier canadensis	Canada serviceberry
Rosaceae	Amelanchier sp.	serviceberry
Rosaceae	Aronia melanocarpa	,
Rosaceae	Crataegus sp.	hawthorn
Rosaceae	Fragaria virginiana	Virginia strawberry
Rosaceae	Geum canadense	Canada avens
Rosaceae	Geum laciniatum	rough avens
Rosaceae	Malus communis	apple
Rosaceae	Malus sp.	apple
Rosaceae	Photinia pyrifolia	red chokeberry
Rosaceae	Potentilla arguta	tall cinquefoil
Rosaceae	Potentilla canadensis	dwarf cinquefoil
Rosaceae	Potentilla simplex	old-field cinquefoil
Rosaceae	Potentilla sp.	cinquefoil
Rosaceae	Potentilla sterilis	barren strawberry
Rosaceae	Prunus serotina	black cherry
Rosaceae	Rosa multiflora	multiflora rose
Rosaceae	Rosa nitida	shining rose
Rosaceae	Rosa palustris	swamp rose
Rosaceae	Rosa sp.	rose
Rosaceae	Rosa virginiana	Virginia rose
Rosaceae	Rubus allegheniensis	Allegheny blackberry
Rosaceae	Rubus hispidus	bristly dewberry
Rosaceae	Rubus occidentalis	black raspberry
Rosaceae	Rubus pensilvanicus Pennsylvania black	
Rosaceae	Rubus phoenicolasius wine raspberry	
Rosaceae	Rubus sp. blackberry	
Rosaceae	Sanguisorba canadensis burnet	
Rosaceae	Spiraea alba var. latifolia white meadowswee	
Rosaceae	Spiraea tomentosa steeplebush	
Rubiaceae	Cephalanthus occidentalis common buttonbu	
Rubiaceae	Cruciata pedemontana Piedmont bedstr	

Family Scientific Name Con		Common Name	
Rubiaceae	Galium aparine	stickywilly	
Rubiaceae	Galium asprellum	rough bedstraw	
Rubiaceae	Galium cf trifidum	three petal bedstraw	
Rubiaceae	Galium mollugo	great hedge bedstraw	
Rubiaceae	Galium obtusum bluntleaf bedstr		
Rubiaceae	Galium palustre	common marsh bedstraw	
Rubiaceae	Galium sp.	bedstraw	
Rubiaceae	Galium uniflorum	one flower bedstraw	
Rubiaceae	Mitchella repens	partridgeberry	
Salicaceae	Populus balsamifera	balsam poplar	
Salicaceae	Populus deltoides	Eastern cottonwood	
Salicaceae	Populus grandidentata	bigtooth aspen	
Salicaceae	Populus tremuloides	quaking aspen	
Salicaceae	Salix sp.	willow	
Salicaceae	Salix atrocinerea	large gray willow	
Salicaceae	Salix eriocephala	Missouri River willow	
Salicaceae	Salix fragilis	crack willow	
Salicaceae	Salix nigra	black willow	
Salicaceae	Salix petiolaris	meadow willow	
Salicaceae	Salix sericea	silky willow	
Saururaceae	Saururus cernuus	lizard's tail	
Scrophulariaceae	Agalinis tenuifolia var. tenuifolia	slenderleaf false foxglove	
Scrophulariaceae	Lindernia dubia	yellowseed false pimpernel	
Scrophulariaceae	Mimulus alatus	sharp-wing monkey flower	
Scrophulariaceae	Mimulus ringens	Allegheny monkeyflower	
Scrophulariaceae	Penstemon digitalis	talus slope penstemon	
Scrophulariaceae	Verbascum thapsus	common mullein	
Scrophulariaceae	Veronica arvensis	corn speedwell	
Scrophulariaceae	Veronica peregrina	neckweed	
Scrophulariaceae	Veronica persica	bird's eye speedwell	
Simaroubaceae	Ailanthus altissima	tree of heaven	
Smilacaceae	Smilax glauca	cat greenbrier	
Smilacaceae	Smilax herbacea	smooth carrion flower	
Smilacaceae	Smilax rotundifolia	roundleaf greenbrier	
Solanaceae	Physalis heterophylla	clammy ground-cherry	
Solanaceae	Solanum carolinense	horse-nettle	
Solanaceae	Solanum dulcamera	climbing nightshade	
Solanaceae	Solanum nigrum	black nightshade	
Sparganiaceae	Sparganium sp.	bur-reed	
Sparganiaceae	Sparganium americanum	American bur-reed	
Sparganiaceae	Sparganium androcladum branched bur-re		
Sparganiaceae	Sparganium angustifolium greenfruit bur-ree		
Sparganiaceae	Sparganium eurycarpum		
Sphagnaceae	Sphagnum sp.	sphagnum	
Thelypteridaceae	Thelypteris noveboracensis New York fern		
Thelypteridaceae	Thelypteris palustris		
Tiliaceae	Tilia americana	linden	

Family Scientific Name Com		Common Name	
Typhaceae	Typha angustifolia	narrowleaf cattail	
Typhaceae	Typha latifolia	broadleaf cattail	
Ulmaceae	Ulmus americana	American elm	
Ulmaceae	Ulmus rubra	slippery elm	
Urticaceae	Boehmeria cylindrica	smallspike false nettle	
Urticaceae	Laportea canadensis	Canadian woodnettle	
Urticaceae	Pilea pumila	Canadian clearweed	
Verbenaceae	Verbena hastata	swamp verbena	
Verbenaceae	Verbena urticifolia	white vervain	
Violaceae	Viola cucullata	marsh blue violet	
Violaceae	Viola lanceolata	bog white violet	
Violaceae	Viola sororia	common blue violet	
Violaceae	Viola sp.	violet	
Vitaceae	Parthenocissus quinquefolia	Virginia creeper	
Vitaceae	Vinca minor	vinca	
Vitaceae	Vitis aestivalis	spring grape	
Vitaceae	Vitis labrusca	fox grape	
Vitaceae	Vitis sp.	grape	
	Bryophyta (Mosses)		
Amblystegiaceae	Amblystegium riparium		
Anomodontaceae	Anomodon attenuatus	tree skirt	
Aulacomniaceae	Aulacomnium palustre	club moss	
Bryaceae	Leptobryum pyriforme		
Climaciaceae	Climacium americanum	tree moss	
Dicranaceae	Dicranum scoparium	eyelash moss	
Entodontaceae	Entodon cladorrhizans		
Hypnaceae	Homomallium adnatum		
Hypnaceae	Hypnum curvifolium		
Hypnaceae	Hypnum imponens		
Leucobryaceae	Leucbyrum glaucum	white moss	
Leucobryaceae	Leucobryum albidum	cushion moss	
Mniaceae	Plagiomnium cuspidatum		
Orthotrichaceae	Orthotrichum ohioense		
Plagiotheciaceae	Plagiothecium laetum		
Polytrichaceae	Atrichum altecristatum		
Polytrichaceae	Polytrichum ohioense	Hairy-cap moss	
Sphagnaceae	Sphagnum cuspidatum	peat moss	
Sphagnaceae	Sphagnum fimbriatum	peat moss	
Sphagnaceae	Sphagnum inundatum	peat moss	
Sphagnaceae	Sphagnum palustre	peat moss	
Sphagnaceae	Sphagnum squarrosum pear moss		
Sphagnaceae	Sphagnum subsecundum peat moss		
Thuidiaceae			
Lycopodiophyta (Clubmosses)			
Lycopodiaceae	Lycopodium clavatum	club-moss	
Lycopodiaceae	Lycopodium dendroideum	ground-pine	
Lycopodiaceae Lycopodium digitatum running cedar		running cedar	

Table A-4. FUNGI SPECIES DOCUMENTED AT GREAT SWAMP NWR

Family	Genus and Species
Amanitaceae	Amanita brunnescens
Amanitaceae	Amanita citrina
Amanitaceae	Amanita flavoconia
Amanitaceae	Amanita gallica
Amanitaceae	Amanita rubescens
Amanitaceae	Amanita vaginata
Atheliaceae	Plicaturopsis crispa
Bankeraceae	Sarcodon atriviridis
Bankeraceae	Hydnellum scrobiculatum
Bolbitiaceae	Agrocybe erebia
Bolbitiaceae	Agrocybe pediades
Bolbitiaceae	Agrocybe praecox
Bolbitiaceae	Concybe lactea
Boletaceae	Boletus bicolor
Boletaceae	Boletus frostii
Boletaceae	Boletus hortonii
Boletaceae	Boletus pallidus
Boletaceae	Boletus spacidiceus
Boletaceae	Tylopilus alboater
Boletaceae	Tyoplius felleus
Cephaloziaceae	Odontoschisma denudatum
Ceratiomyxaceae	Ceratiomyxa fruticulosa
Ceratiomyxaceae	Fuligo septica
Ceratiomyxaceae	Lycogala epidendrum
Chanthatellaceae	Cantharellus cinnabarinus
Chanthatellaceae	Cantharellus minor
Clavariaceae	Clavulinopsis fusiformis
Clavariaceae	Ramariopsis kunzei
Coprinaceae	Psathyrella candolleana
Coprinaceae	Psathyrella conissans
Coprinaceae	Psathyrella velutina
Cortinariaceae	Inocybe geophylla
Cortinariaceae	Phaeomarasmius erinoceellus
Cortinariaceae	Rozites caperata
Deuteromycete	Chromelosporium carneum
Entolomataceae	Entoloma stricticus
Entolomataceae	Leptonia caesiocincta
Entolomataceae	Nolanea murraii
Entolomataceae	Nolanea verna
Fomitopsidaceae	Daedalea quercina
Fomitopsidaceae	Fomitopsis spraguei
Fomitopsidaceae	Piptoporus betulinus
Ganodermataceae	Ganoderma applanatum
Geocalycaceae	Chiloscyphus profundus

Family	Genus and Species
Gloeophyllaceae	Gloeophyllum sepiarium
Gyroporaceae	Gyroporus castaneus
Hapalopilaceae	Hapalopilus nidulans
Hapalopilaceae	Ischnoderma resinosum
Helotiaceae	Bisporella citrina
Hymenochaetaceae	Hydrochaete olivaceum
Hymenochaetaceae	Ionotus hispidus
Hymenochaetaceae	Phellinus everhartii
Hymenochaetaceae	Phellinus gilvus
Hymenochaetaceae	Phellinus sp
Jubulaceae	Frullania eboracensis
Leotiaceae	Leotia lubrica
Lycoperdaceae	Calvatia cyanthiformis
Lycoperdaceae	Lycoperdon perlatum
Marasimus	Marasmius pyrrhocephalus
Marasmiaceae	Armillaria gallica
Marasmiaceae	Armillaria mellea
Marasmiaceae	Armillaria tabescens
Meripilaceae	Grifola frondosa
Meruliaceae	Phlebia radiata
Nectriaceae	Leucogloea compressa
Nidulariaceae	Cyathus stercoreus
Pezizaceae	Peziza badioconfusa
Phallaceae	Mutinus elegans
Pleurotaceae	Hohenbuehelia mastrucata
Pleurotaceae	Hypsizygus tessulatus
Pleurotaceae	Pleurotus ostreatus
Pluteaceae	Pluteus cervinus
Polyporaceae	Daedaliopsis confragosa
Polyporaceae	Laetiporus sulfureus
Polyporaceae	Lenzites betulinus
Polyporaceae	Lenzites betulinus
Polyporaceae	Oligoporus caesius
Polyporaceae	Polyporus alveolaris
Polyporaceae	Polyporus craterellus
Polyporaceae	Polyporus elegans
Polyporaceae	Trametes conchifer
Polyporaceae	Trametes mesenterica
Polyporaceae	Trametes versicolor
Polyporaceae	Trichaptum biforme
Polyporaceae	Trichaptum biforme
Polyporaceae	Tyromyces chioneus
Pyronemataceae	Scutellina scutellata
Reticulariaceae	Lycogala epidendrum
Russulaceae	Lactarius aquifluus
Russulaceae	Lactarius chrysorheus
Russulaceae	Lactarius gerardi
	_aotanao gorarar

Family	Genus and Species	
Russulaceae	Lactarius subvellerus	
Russulaceae	Russula compacta	
Russulaceae	Russula nigricans	
Russulaceae	Russula ochroleucoides	
Russulaceae	Russula virescens	
Schizoporaceae	Oxyporus populinus	
Sclerodermataceae	Scleroderma areolatum	
Stemonitidaceae	Stemonitis sp.	
Stereaceae	Stereum striatum	
Stereaceae	Stereum complicatum	
Stereaceae	Stereum ostrea	
Stereaceae	Xylobolus frustulatus	
Strophariaceae	Hypholoma sublateritium	
Tremellaceae	Tremella mesenterica	
Tricholomataceae	Gymnopus biformis	
Tricholomataceae	Gymnopus castaneus	
Tricholomataceae	Gymnopus dryophilus	
Tricholomataceae	Gymnopus iocephalus	
Tricholomataceae	Gymnopus subnudus	
Tricholomataceae	Hygrophorus borealis	
Tricholomataceae	Hygrophorus conicus	
Tricholomataceae	Hygrophorus miniatus	
Tricholomataceae	Hygrophorus parvulus cf.	
Tricholomataceae	Laccaria amethystea	
Tricholomataceae	Mycena epipterygia	
Tricholomataceae	Mycena pura	
Tricholomataceae	Trichloloma resplendens	
Tricholomataceae	Trichloloma sejunctum	
Tricholomataceae	Trichloloma subluteum	
Tricholomataceae	Panellus stipticus	
Liche	ns	
Parmeliaceae	Parmotrema hypotropum	
Parmaliaceae	Flavoparmelia caperata	
Parmaliaceae	Parmelia sulcata	
Parmeliaceae	Punctelia rudecta	
Physciaceae	Physia millegrana	
Cladoniaceae	Cladonia cristatella	
SOURCE:		
Dorothy Smellen		
2009 Great Swamp NWR BioBlitz		

Great Swamp National Wildlife Refuge Final Comprehensive Conservation Plan

# Appendix B



Wilderness Review

#### **WILDERNESS REVIEW PROCESS**

The purpose of a wilderness review is to identify and recommend for Congressional designation National Wildlife Refuge System (Refuge System) lands and waters that merit inclusion in the National Wilderness Preservation System (NWPS). Wilderness reviews are a required element of Comprehensive Conservation Plans (CCPs). They are conducted in accordance with the U.S. Fish and Wildlife Service's (Service) wilderness review and evaluation policy guidance (610 FW 4) and according to the refuge planning process outlined in 602 FW 1 and 3, including public involvement and National Environmental Policy Act (NEPA) compliance.

There are three phases to the wilderness review process:

- 1) Wilderness Inventory. The wilderness inventory identifies lands and waters that meet the minimum criteria for wilderness. These areas are called wilderness study areas (WSAs).
- 2) Wilderness Study. The wilderness study evaluates a range of management alternatives to determine if a WSA is suitable for wilderness designation or management under an alternate set of goals and objectives that do not involve wilderness designation. The findings of the study determine whether we will recommend an area for wilderness designation in the final CCP.
- 3) Wilderness Recommendation. The recommendation phase consists of reporting recommendations for wilderness designation from the Director of the Service through the Secretary of the Interior and the President to Congress in a wilderness study report. The study report is prepared following completion of the CCP. Congress has reserved the authority to make final decisions on wilderness designation.

This appendix summarizes the inventory and study phases of the wilderness review for the Great Swamp National Wildlife Refuge (refuge).

# Wilderness Inventory

The wilderness inventory consists of identifying areas that minimally meet the requirements for wilderness as defined in the Wilderness Act of 1964 (Wilderness Act). It represents a broad look at the planning area to identify WSAs.

The definition of wilderness is found in section 2(c) of the Wilderness Act: "A wilderness, in contrast with those areas where man and his works dominate the landscape, is hereby recognized as an area where the earth and its community of life are untrammeled by man, where man himself is a visitor who does not remain. In this act, an area of wilderness is further defined to mean an area of undeveloped federal land retaining its primeval character and influence, without permanent improvements or human habitation, which is protected and managed so as to preserve its natural conditions and which (1) generally appears to have been affected primarily by the forces of nature, with the imprint of man substantially unnoticeable; (2) has outstanding opportunities for solitude or a primitive and unconfined type of recreation; (3) has at least five thousand acres of land or is of sufficient size as to make practicable its preservation and use in an unimpaired condition; and (4) may also contain ecological, geological, or other features of scientific, educational, scenic, or historic value."

#### Wilderness Study

During the study phase, lands and waters qualifying for wilderness as a result of the inventory are studied in greater detail to analyze values (e.g., ecological, recreational, cultural, economic, and symbolic), resources (e.g., wildlife, water, vegetation, minerals, and soils), public uses, and refuge management activities within the area. The analysis includes an evaluation of whether the WSA can be effectively managed to preserve its wilderness character.

An "All Wilderness Alternative" and a "No Wilderness Alternative" are analyzed for each WSA to compare the benefits and impacts of managing the area as wilderness as opposed to managing the area under an alternate set of goals, objectives, and strategies that do not involve wilderness designation. The environmental analysis addresses

# Great Swamp National Wildlife Refuge Final Comprehensive Conservation Plan

benefits and impacts to wilderness values and other resources under each management alternative. The study evaluates how each alternate will:

- Achieve the purposes of the Wilderness Act and the NWPS;
- Affect achieving refuge or planning unit purpose(s);
- Affect the refuge's contribution toward achieving the Refuge System mission;
- Affect maintaining and, where appropriate, restoring biological integrity, diversity, and environmental health at various landscape scales; and
- Meet other legal and policy mandates.

The findings of the study help determine the WSAs suitability for management and preservation as wilderness with regard to its primary purposes as a refuge. The information, analysis, and decisions in the CCP and associated NEPA document provide the rationale for wilderness suitability determinations and the basic source of information throughout the public, executive, and legislative review processes that follow.

#### Wilderness Recommendation

There is no requirement to recommend a WSA for congressional designation as wilderness. The final CCP and record of decision document the Service's determination on a WSA's suitability (or unsuitability) for wilderness and decision to recommend (or not recommend) an area for designation.

For a WSA recommended suitable for designation, additional steps will be required including preparing a wilderness study report that presents the results of the wilderness review, documentation of opportunities for public review, a copy of the final CCP, and a legislative Environmental Impact Statement (LEIS). Once these documents are prepared, they are transmitted from the Service Director to the Secretary of the Interior to the President, and ultimately to Congress for approval.

WSAs recommended as suitable for wilderness designation are managed according to the management direction provided in the final CCP. Recommended wilderness areas (RWAs) have been approved by the Director and forwarded to the Secretary for consideration. RWAs are managed to maintain their wilderness character. Proposed Wilderness Areas (PWAs) have been approved by the Secretary and forwarded to the President for consideration. PWAs are managed consistent with Service Wilderness Stewardship policy 610 FW 1-3 and sections 4.22B and C. Areas will be managed at their respective level of approval until either Congress legislatively designates the area as wilderness or the CCP is amended to modify or remove the wilderness proposal.

#### WILDERNESS INVENTORY OF GREAT SWAMP NWR

The wilderness inventory is a broad look at the CCP planning area to identify WSAs. WSAs are roadless areas within the refuge boundaries that meet the minimum criteria for wilderness identified in Section 2(c) of the Wilderness Act. A WSA must meet the minimum size requirement (or be a roadless island), appear natural, and provide outstanding opportunities for solitude or primitive recreation. Other supplemental values are evaluated, but not required. Our inventory of potentially eligible lands and waters and the application of the wilderness criteria are described in the following sections and summarized in Table B-1.

# Identification Lands of Potentially Eligible for Consideration as Wilderness

Identification of potentially eligible lands and waters required gathering land status maps, land acquisition documents including pre-acquisition surveys where available, land use and road inventory data, and aerial imagery of existing refuge tracts. First-hand knowledge by staff of the current and past history of tracts was also important in refining the analysis. Only roadless lands currently owned by the refuge were evaluated. "Roadless" refers to the absence of improved roads suitable and maintained for public travel by means of motorized vehicles primarily intended for highway use. Additionally, only lands and waters currently owned by the Service in fee title were included in the

evaluation. These lands and waters are included in five WSAs all contiguous with the existing Wilderness Area. Each unit is listed in Table B-1 and shown in Map B-1. WSAs are described in greater detail in the Wilderness Study section of this review.

#### **Evaluation of Size Criteria**

An inventory unit meets the size criteria for a WSA if any one of the following standards applies (610 FW 4.8):

- An area with over 5,000 contiguous acres. State and private lands are not included in making this acreage determination.
- A roadless island of any size. A roadless island is defined as an area surrounded by permanent
  waters or that is markedly distinguished from the surrounding lands by topographical or ecological
  features.
- An area of less than 5,000 contiguous Federal acres that is of sufficient size as to make practicable
  its preservation and use in an unimpaired condition, and of a size suitable for wilderness
  management.
- An area of less than 5,000 contiguous Federal acres that is contiguous with a designated wilderness, recommended wilderness, or area under wilderness review by another Federal wilderness managing agency such as the Forest Service, National Park Service, or Bureau of Land Management.

#### 1. Discussion

Great Swamp NWR encompasses 7,768 acres and has an approved acquisition boundary that would allow for expansion to a maximum of 9,429 acres. Great Swamp NWR is located 26 miles from New York City within the Townships of Chatham, Harding, and Long Hill of Morris County in north-central New Jersey. The surrounding area is heavily suburbanized and, as a result, the refuge has become an island of wildlife habitat in a sea of development. The Great Swamp NWR Wilderness Area (GSWA) is 3,660 acres in size and encompasses roughly the eastern half of the refuge with all designated wilderness lands lying east of New Vernon and Long Hill Roads. The GSWA was established by Congress on September 28, 1968 (Public Law 90-352) and has the distinction of being the first Wilderness Area within the Department of the Interior.

Lands and waters west of New Vernon and Long Hill Roads lie within the "Management Area" of the refuge. These lands are not contiguous with the GSWA, being separated by paved, heavily travelled county roads. They are managed intensively for wildlife, habitat, and public use to facilitate the accomplishment of refuge purposes and the mission of the Service. They are also heavily encumbered with permanent road and structures. Since these lands and waters are not contiguous with federally designated or proposed wilderness, do not exceed 5,000 acres in total, contain significant permanent roads and structures, and must be managed in ways inconsistent with the preservation of their character as wilderness, they do not meet the criteria for WSAs and were not evaluated further.

Most, but not all, refuge lands and waters east of New Vernon and Long Hill Roads lie within the GSWA. Approximately 654 acres east of this dividing line are either contiguous with or in close proximity to the GSWA. These non-wilderness tracts were either excluded from the original 1968 wilderness designation or were acquired subsequent to designation. The GSWA is bounded by a perimeter of major utility rights-of-way (ROW; gas and electric) along its southeastern and northeastern borders. The northern border below Pleasantville Road is also bounded in large part by a ROW. All of these ROWs pre-date the establishment of the GSWA. Approximately 206 acres comprised of 33 different tracts are either partially or completely separated from the GSWA by these ROWs. Given the significant infrastructure present and the intensive management and maintenance requirements of these ROWs, they effectively serve as barriers separating the refuge lands and waters that lie beyond the ROW from the wilderness lands that lie within its perimeter. Tracts beyond the ROW can therefore not be considered contiguous with the GSWA, are far smaller than 5,000 acres, and cannot be managed in a way that preserves wilderness character and maintains unimpaired conditions. Given that, refuge lands and waters lying beyond ROWs do not meet the criteria for WSAs and were not evaluated further.

The following five areas were identified for further evaluation as potential WSAs. All lie east of New Vernon and Long Hill Roads, are already owned by the refuge, are contiguous with the GSWA, and lie inside ROWs (see Map B-1).

The Meyersville A WSA encompasses 247.0 acres contiguous with the southwest corner of the GSWA (see Map B-2). It is located east of New Vernon Road and north of Meyersville Road. Tracts 122 and 343 are separated by the eastern terminus of White Bridge Road. Tracts 122a and 122m front New Vernon Road while tract 122q is bounded to the north by White Bridge Road. The southeast border of tracts 189 and 290 are bounded by a utility ROW. Several private properties are adjacent to the WSA and lie within the acquisition boundary of the refuge.

The Meyersville B WSA encompasses 156.7 acres also contiguous with the southwest corner of the GSWA (see Map B-3). It is located east of New Vernon Road and north of Meyersville Road. Tract 343 is bounded to the south by the eastern terminus of White Bridge Road. Several private properties are adjacent to the WSA and lie within the acquisition boundary of the refuge.

The Long Hill Lane WSA encompasses 3.9 acres contiguous with the southeastern boundary of the GSWA (see Map B-4). It is located north of Long Hill Lane. Several private properties are adjacent to the WSA and lie within the acquisition boundary of the refuge.

The Ferber WSA encompasses 39.4 acres contiguous with the boundary of the GSWA between Woodland and Meyersville Roads (see Map B-5). Several private properties are adjacent to the WSA and lie within the acquisition boundary of the refuge. Tract 276R (0.8 acres) is a small finger of refuge land a short distance to the west of the main WSA tracts that was acquired to provide access from Woodland Road to the GSWA. The tract follows a paved driveway between a residence to the east and a mowed field to the west before intersecting with the corner of wilderness tract 215.

The Britten WSA encompasses 2.0 acres contiguous with the northeast boundary of the GSWA (see Map B-6). Tract #269R extends from the wilderness boundary to Britten Road. The Britten WSA is a small finger of refuge land acquired to provide access from Britten Road to the GSWA. The WSA passes closely between two residences and landscaped yards and becomes increasingly impacted by human development as it nears the road. Despite connecting directly to the GSWA, the narrow, linear shape of the WSA combined with its small size and closely proximity to human habitation makes its management as wilderness impractical.

#### 2. Conclusion

Four of the five WSAs described above meet the wilderness size criteria of a roadless area of less than 5,000 contiguous Federal acres that is contiguous with a designated wilderness. The Britten WSA, while technically meeting the wilderness size criteria, is of such a size, shape, and location as to make its management as wilderness impractical and it has been excluded from further evaluation as a WSA. The size evaluation for each WSA is summarized in Table B-1.

#### **Evaluation of the Naturalness Criteria**

To qualify as a WSA, an area must meet the naturalness criterion (610 FW 4.9). Section 2(c) of the Wilderness Act defines wilderness as an area that "...generally appears to have been affected primarily by the forces of nature with the imprint of man's work substantially unnoticeable." The area must appear "natural" to the average visitor rather than "pristine." The presence of ecologically intact, historic landscape conditions is not required. An area may include some man-made features and human impacts provided they are substantially unnoticeable in the unit overall. In the inventory phase, the naturalness evaluation focuses on the existing physical impacts of refuge management activities, refuge uses, or human-caused hazards. At this stage, we do not disqualify an area from further study solely on the basis of established or proposed activities or uses that require the use of temporary roads, motor vehicles, motorized equipment, motorboats, mechanical transport, landing of aircraft, structures, and installations generally prohibited in designated wilderness. In addition, an area may not be considered unnatural in appearance solely on the basis of "sights and sounds" of human impacts and activities outside the boundary of the unit.

#### 1. Discussion

The wilderness inventory documented the following man-made features and evidence of human impact related to historic and existing uses and management activities and uses in the proposed WSAs.

The Meyersville A WSA has a long history of human use, predominantly agricultural use. The area was farmed and drainage ditches were dug for mosquito control and other purposes. These practices altered the hydrology of the landscape. After the refuge was established, the Service plugged drainage ditches to restore drained wetlands. Survey records show an old "woods road" leading south from historic Meyersville Road to a site containing "old cabins and a well" in the north-central portion of tract 122. The remains of an "old plank bridge" spanning Black Brook were also noted in the same area. Over time through intentional clean-up and natural decomposition, the landscape has largely reverted back to natural conditions and evidence of past human activity is substantially unnoticeable with the exceptions noted below. Land cover within the WSA is primarily wooded swamp and bottomland forest with occasional marshy areas, vernal pools, and knolls of upland hardwood forest. The WSA is an uninhabited place appearing to be subject to natural processes. In several locations, the boundary of the WSA fronts a road or ROW or abuts residential property. The sounds of the area vary depending on the proximity to roads and residential properties outside the refuge boundary. Additionally, frequent air traffic noise also impacts the soundscape of the WSA. The "sights and sounds" of human impacts and activities outside the boundary of the WSA do not disqualify the unit from being considered natural in appearance. Following acquisition, the refuge installed water control structures in the northern portion of tract 122 primarily to improve habitat management capabilities for waterfowl. Continued maintenance and use of these structures is necessary to meet the refuge's wildlife and habitat objectives. Tract 122q lies between a remediated asbestos Superfund site to the west and a potential remediation site to the east. Asbestos was removed from the tract during clean-up operations and the slope of the western boundary was armored with rock riprap to prevent erosion from the remediated site. Tracts 122a, 122m, and 290 front busy municipal roads and/or abut private residential properties. Tract 189 spans a utility ROW and contains a 3-foot diameter culvert within a 15-foot drainage easement running north-south along its eastern edge. The refuge currently manages four grassland fields (20.5 acres) and one brushland field (2.6 acres) within the WSA using motorized equipment. These treatments are being phased out and are proposed to cease in the CCP's preferred alternative. All fields will be allowed to revert to natural conditions.

The Meyersville B WSA has a long history of human use, predominantly agricultural use. The area was farmed and drainage ditches were dug for mosquito control and other purposes. These practices altered the hydrology of the landscape. After the refuge was established, the Service plugged drainage ditches to restore drained wetlands. Over time through intentional clean-up and natural decomposition, the landscape has largely reverted back to natural conditions and evidence of past human activity is substantially unnoticeable. Land cover within the WSA is primarily wooded swamp and bottomland forest with occasional marshy areas, vernal pools, and knolls of upland hardwood forest. The WSA is an uninhabited place appearing to be subject to natural processes. In two locations, the boundary of the WSA fronts a road or ROW. In only one location does the WSA abut a residential property (refugeowned quarters). The sounds of the area vary depending on the proximity to roads and residential properties outside the refuge boundary. Additionally, frequent air traffic noise also impacts the soundscape of the WSA. The "sights and sounds" of human impacts and activities outside the boundary of the WSA do not disgualify the unit from being considered natural in appearance. This WSA configuration eliminates the northern portion of tract 122, tracts 122a, m, and g, and tracts 189 and 290. Removing these tracts from this WSA eliminates many of the concerns discussed under option "A" but reduces the size of the WSA by 90.3 acres. The refuge currently manages one grassland field (6.2 acres) and one brushland field (2.6 acres) within the WSA using motorized equipment. These treatments are being phased out and are proposed to cease in the CCP's preferred alternative. Both fields will be allowed to revert to natural conditions.

The Long Hill Lane WSA is characterized by saturated to seasonally-flooded soils supporting broad-leaf deciduous forest with a scrub-shrub understory. The land has a history of minor timber extraction but the evidence of past human activity is substantially unnoticeable. The WSA is an uninhabited place appearing to be subject to natural processes. An undeveloped gas pipeline easement cuts from southwest to northeast across the bottom third of tract

122b. In order to avoid potential future complications, only that portion of the tract not crossed by the easement is included in the WSA. An easement also crosses the southwest corner of tract 10Aa creating a small area that is unsuitable for wilderness designation. Tract 401g is developed with a house, shed, barn, and driveway and is being used as a government quarters for refuge staff. Tracts 66 and 71 are crossed by a ROW and lie partially or completely outside the ROW and have therefore been excluded. The sounds of the area vary depending on the proximity to roads and residential properties outside the refuge boundary. This area is lightly settled on the rural side of suburban. Additionally, frequent air traffic noise also impacts the soundscape of the WSA. The "sights and sounds" of human impacts and activities outside the boundary of the WSA do not disqualify the unit from being considered natural in appearance.

The Ferber WSA has had a long history of intensive human use for agriculture and, more recently, horseback riding. The remnants of an old riding track and gravel access roads are still clearly visible. The property is dominated by old field habitat with a significant invasive species component. Great Brook crosses the northern portion of the WSA dividing tract 227b from tract 401f. Riparian forest lines the banks of the brook while upland broad-leaf deciduous forest covers the western portion of the area. In two locations, the boundary of the WSA reaches out to a municipal road for access. The WSA is nearly completely surrounded by residential development. The sounds of the area vary depending on the proximity to roads and residential properties outside the refuge boundary. Additionally, frequent air traffic noise also impacts the soundscape of the WSA. The "sights and sounds" of human impacts and activities outside the boundary of the WSA do not disqualify the unit from being considered natural in appearance. In the late-2000s the refuge made earthwork improvements to the site to facilitate the management of priority wildlife species. Such management requires the frequent use of motorized equipment and other uses generally prohibited in wilderness. Tract 276R a short distance to the west follows a paved driveway between a residence to the east and a mowed field to the west before intersecting the GSWA boundary. The small size and narrow configuration of this tract combined with its close proximity to occupied residences significantly reduces its natural value.

#### 2. Conclusion

Two of the four WSAs described above satisfy the wilderness naturalness criteria. The Meyersville A WSA does not meet the criteria due to the presence of water control structures, a culvert, an easement, a ROW, and landfill remediation infrastructure that must continue to be maintained and operated. Such operation and maintenance may require the use of generally prohibited uses. The Meyersville B WSA, on the other hand, eliminates the tracts (or portions thereof) that contain substantially noticeable structures resulting in a WSA that sufficiently satisfies the naturalness criteria to merit further consideration. Mechanical grassland and brushland treatments are being phased out in favor of natural habitat regeneration. The Long Hill Lane WSA satisfies the naturalness criteria and merits further consideration. The Ferber WSA does not meet the naturalness criteria due extensive and obvious evidence of human disturbance, the continued need for artificial structures, and the necessity to use generally prohibited uses to manage priority wildlife resources. The naturalness evaluation for these WSAs is summarized in Table B-1.

## Evaluation of Outstanding Opportunities for Solitude or Primitive and Unconfined Recreation Criteria

In addition to meeting the size and naturalness criteria to qualify as WSA, an area must provide outstanding opportunities for solitude or primitive recreation (610 FW 4.10). The area does not have to possess outstanding opportunities for both solitude and primitive recreation, and does not need to have outstanding opportunities on every acre. Further, an area does not have to be open to public use and access to qualify under these criteria. Congress has designated a number of Refuge System Wilderness Areas that are closed to public access to protect ecological resource values.

Opportunity for solitude refers to the ability of a visitor to be alone and secluded from other visitors in the area. Primitive and unconfined recreation means non-motorized, dispersed outdoor recreation activities that do not require developed facilities or mechanical transport. These primitive recreation activities may provide opportunities to experience challenge and risk, self-reliance, and adventure.

These two opportunity "elements" are not well defined by the Wilderness Act but in most cases can be expected to occur together. However, an outstanding opportunity for solitude may be present in an area offering only limited primitive recreation potential. Conversely, an area may be so attractive for recreation use that experiencing solitude is not an option.

#### 1. Discussion

The Meyersville B WSA is currently closed to the public but possesses ample opportunities for solitude or primitive and unconfined recreation, especially in the more interior areas. If designated, the WSA would be open to the public from dawn until dusk like the contiguous GSWA. One tract within the WSA abuts a road and another touches the corner of a ROW. The presence of vegetative screening, however, provides opportunities for seclusion and dispersed recreation even in these areas. The vast majority of the WSA abuts, and is buffered by, existing refuge lands, including designated wilderness. The wet, swampy habitat and presence of abundant mosquitoes and ticks during the warmer months will serve to naturally limit the number of people visiting the WSA thereby enhancing opportunities for solitude. The area is more accessible during the colder months when the ground is frozen and noxious insects have waned, however, fewer people are generally interested in visiting such areas under those conditions. Additionally, the WSA does not require developed facilities or mechanical transport for accessibility or recreational purposes. There is a great potential for primitive recreation activities that provide opportunities to experience challenge and risk, self-reliance, and adventure.

The Long Hill Lane WSA is also currently closed to the public but possesses ample opportunities for solitude or primitive and unconfined recreation, especially in the more interior areas. If designated, the WSA would be open to the public from dawn until dusk like the contiguous GSWA. The WSA abuts developed and undeveloped private lands and refuge lands, including designated wilderness. The lack of nearby access points and presence of abundant mosquitoes and ticks during the warmer months will serve to naturally limit the number of people visiting the WSA thereby enhancing opportunities for solitude. The area is more accessible during the colder months when the ground is frozen and noxious insects have waned however fewer people are generally interested in visiting such areas under those conditions. Additionally, the WSA does not require developed facilities or mechanical transport for accessibility or recreational purposes. There is a great potential for primitive recreation activities that provide opportunities to experience challenge and risk, self-reliance, and adventure.

#### 2. Conclusion

Both WSAs described above satisfy the wilderness solitude or primitive and unconfined recreation criteria. The Meyersville B and Long Hill Lane WSAs would open an additional 160.6 acres of refuge lands to the public. While not far from human development, both have the potential to provide visitors with an outstanding wilderness experience. Neither WSA currently has a trail system and the wilderness lands they abut are also largely without trails. The lack of recreational infrastructure makes these areas particularly attractive to those seeking solitude or wilderness recreation in the midst of this densely settled, heavily populated region. Since both WSAs abut the GSWA they can also serve as gateways to enjoyment of the larger wilderness area. The solitude or primitive and unconfined recreation evaluation for these WSAs is summarized in Table B-1.

## Supplemental Values

Supplemental values are defined by the Wilderness Act as "ecological, geological, or other features of scientific, educational, scenic, or historic value." These values are not required for consideration as a WSA but their presence is documented.

#### 1. Discussion

Both the Meyersville B and Long Hill Lane WSAs offer outstanding ecological values with features of scientific and educational interest. Land cover within the WSAs is broadly wetland, dominated by bottomland forest and marsh interspersed with occasional vernal pools and scrub-shrub and broad-leaf deciduous forest in areas of slightly higher

# Great Swamp National Wildlife Refuge Final Comprehensive Conservation Plan

elevation. These habitat types are increasingly rare in heavily developed New Jersey and provide important habitat for Federal- and State-listed rare plant and wildlife species. The WSAs have the potential to provide scientific and educational value to the larger community, since they located in the heart of one of the most highly developed, densely populated areas in the country. A unique opportunity exists to establish wilderness-compatible field research and education for scientists as well as students at the numerous neighboring schools and universities. There is potential for broader outreach to educate the public about the importance of wilderness, wetland habitat, and wildlife conservation in general.

#### 2. Conclusion

Both the Meyersville B and Long Hill Lane WSAs satisfy the supplemental values criteria. These values are not required but their presence complements the requirements for wilderness designation. The supplemental values evaluation for these WSAs is summarized in Table B-1.

# **Inventory Findings and Wilderness Study Areas**

Two areas of the five evaluated satisfy the minimum criteria for a WSA. Both the Meyersville B and Long Hill Lane WSAs are refuge-owned roadless lands contiguous with designated wilderness; appear to be primarily affected by the forces of nature; and offer outstanding opportunities for solitude or primitive and unconfined recreation. These WSAs are presented in Table B-1 and Maps B-1, B-3, and B-4.

Table C-1 Wilderne	ess Inventory									
Criteria Satisfied - Yes/No & Comments										
Refuge Unit and Acreage	(1) Has at least 5,000 acres of land or is of sufficient size to make practicable its preservation and use in an unimpaired condition, or is less than 5,000 acres and contiguous with a designated wilderness area;	(2) generally appears to have been affected primarily by the forces of nature, with the imprint of man's work substantially unnoticeable;	(3a) has outstanding opportunities for solituc	(3b) has outstanding opportunities for a primitive and unconfined type of recreation;	(4) contains ecological, geological, or other features of scientific, educational, scenic, or historical value.	Parcel qualifies as a Wilderness Study Area (meets criteria 1, 2, and 3a or 3b).				
Meyersville A	Yes, unit is	No				No				
247.0 acres	contiguous with a designated wilderness area.									
Meyersville B 156.7 acres	Yes, unit is contiguous with a designated wilderness area.	Yes	Yes	Yes	Yes, State and Federally-listed species habitat, important wetland, vernal pool, and upland habitat, scientific and educational values.	Yes				
Long Hill Lane 3.9 acres	Yes, unit is contiguous with a designated wilderness area.	Yes	Yes	Yes	Yes, State and Federally-listed species habitat, important wetland,	Yes				

				vernal pool, and upland habitat, scientific and educational values.	
Ferber WSA 39.4 acres	Yes, unit is contiguous with a	No	 		No
	designated wilderness area.				
Britten WSA	No, unit is		 		No
2.0 acres	contiguous with a				
	designated wilderness area				
	however is of such				
	a size and shape				
	as to make its				
	management as				
	wilderness				
	impractical.				

#### WILDERNESS STUDY OF GREAT SWAMP NWR

The two WSAs found to possess the required wilderness characteristics defined by the Wilderness Act were each further evaluated through the refuge planning process to determine their suitability for designation, management, and preservation as wilderness (610 FW 4.13). Considerations in this evaluation included:

- Quality of wilderness values;
- Evaluation of resource values, public uses, and associated management concerns, and;
- Capability for management as wilderness or "manageability/"

This information provides a basis to compare the impacts of a range of management alternatives and determine the most appropriate management direction for the WSA.

#### **Evaluation of Wilderness Values**

The following information considers the quality of the WSA's mandatory and supplemental wilderness characteristics.

#### 1. Size

The Meyersville B WSA is a 156.7-acre roadless area contiguous with designated wilderness and meets the minimum size criteria.

The Long Hill Lane WSA is a 3.9-acre roadless area contiguous with designated wilderness and meets the minimum size criteria.

#### 2. Naturalness

The Meyersville B WSA generally appears to have been affected primarily by the forces of nature. The imprint of human uses and activities is substantially unnoticeable (i.e., old drainage ditches dug for agriculture and mosquito control, periodically mowed grassland and brushland fields) and does not affect the overall apparent naturalness of the WSA.

The Long Hill Lane WSA generally appears to have been affected primarily by the forces of nature, with the imprint of human uses and activities substantially unnoticeable. The impacts of human presence are minimal in terms of human-made features and do not affect the overall apparent naturalness of the WSA.

3. Outstanding Opportunities for Solitude or Primitive and Unconfined Recreation

The Meyersville B WSA possesses outstanding opportunities for both solitude or primitive and unconfined recreation. The WSA is contiguous with 3,660 acres of designated wilderness. Although the WSA fronts a municipal road and ROW in two locations, vegetative screening provides sufficient cover to preserve these values. The interior of the WSA is especially well suited for solitude or wilderness-appropriate recreation.

The Long Hill Lane WSA possesses outstanding opportunities for both solitude or primitive and unconfined recreation. The WSA is contiguous with 3,660 acres of designated wilderness. Although the WSA is in proximity to residential properties, vegetative screening provides sufficient cover to preserve these values. The interior of the WSA is especially well suited for solitude or wilderness-appropriate recreation.

#### 4. Supplemental Values

Both WSAs offer outstanding ecological values with features of scientific and educational interest. The WSAs have the potential to provide scientific and educational value to the larger community, since they are located in the heart of one of the most highly developed, densely populated areas in the country. A unique opportunity exists to establish

Draft Comprehensive Conservation Plan and Environmental Assessment

wilderness-compatible field research and education for scientists as well as students at the numerous neighboring schools and universities. There is potential for broader outreach to educate the public about the importance of wilderness, wetland habitat, and wildlife conservation in general.

## 5. Evaluation of Manageability and Other Resource Values and Uses

Both WSAs can be managed to preserve their wilderness character in perpetuity, recognizing that a "minimum requirements analysis" and "minimum tool" approach will be required. There are no valid existing private rights or mineral rights in the WSAs. Private lands, easements, and ROWs have been specifically excluded to avoid conflicts with pre-existing rights.

The refuge lands and waters comprising both WSAs are currently closed to public use. Should these areas be designated as WSAs, appropriate administrative processes would be followed to open them to wilderness-compatible public uses such as hiking, wildlife observation, outdoor photography, and hunting.

Existing refuge management activities within the Meyersville B WSA (Tract 122d) include periodic (once every 4-8 years) motorized mechanical treatment of two fields, one grassland (6.2 acres), and one brushland (2.6 acres). These treatments are being phased out and are proposed to cease in the CCP's preferred alternative. Both fields will be allowed to revert to natural conditions. Invasive species control and/or re-vegetation using wilderness-compatible methods (backpack sprayers, hand pulling, hand tools, etc.) may be required to facilitate the reestablishment of native plant communities. The WSA would be managed in ways that would not diminish the wilderness character of the area or make impractical its preservation as wilderness. There are no plans to construct permanent roads, facilities, or structures within the Meyersville B WSA. A minimal system of low-impact hiking trails similar to that which currently exists within the GSWA might be developed to facilitate public use.

Existing refuge management activities within the Long Hill Lane WSA are minimal and consistent with management direction in the Wilderness Act and current Service wilderness stewardship policy. None of the current or expected refuge management activities would diminish the wilderness character of the WSA or make impractical its preservation as wilderness. There are no plans to construct permanent roads, facilities, or structures within the Long Hill Lane WSA.

#### Study Findings and Wilderness Study Areas

Wilderness designation and management of the Meyersville B and Long Hill Lane WSAs would be fully compatible with current and proposed refuge management. None of the values identified above would be forgone or adversely affected as a result of designation.

#### **Development of CCP Alternatives**

After evaluating the quality of wilderness values, manageability, and other resource values and uses, the following alternatives were developed and analyzed in the draft CCP/EA.

#### 1. Alternative A (Current Management)

This alternative is the "No Action" alternative required by NEPA. Alternative A defines our current management activities and serves as the baseline against which to compare the other alternatives. Under this alternative no additional lands would be proposed for wilderness designation. The lands under consideration as WSAs would remain closed to the public and continue to be managed as they have been in the past to accomplish refuge purposes and the mission of the Service in accordance with legal and policy guidance.

#### 2. Alternative B (Enhance Biological Diversity and Public Use Opportunties)

Under this alternative, both WSAs (160.6 acres) would be recommended as suitable for wilderness designation. Since Congress has reserved the authority to make final decisions on wilderness designation, the wilderness recommendations are preliminary administrative determinations that will receive further review and possible modification by the Director of the Service, the Secretary of the Interior, or the President of the United States. However, analysis of the environmental consequences of this alternative in chapter 4 is based on the assumption that Congress would accept the recommendation and designate both WSAs as wilderness.

If the two WSAs are designated as wilderness, they would be managed according to the provisions of the Wilderness Act and Service wilderness management regulations (50 CFR 35) and wilderness stewardship policy (610 FW 1-4). The areas would be managed to accomplish refuge purposes and the Refuge System mission, while also preserving wilderness character and values for future generations. The use of motorized vehicles, motorized equipment, mechanical transport, or the placement of any structure or installation may only be allowed to respond to emergencies involving the health and safety of persons within the wilderness area or when necessary to meet the minimum requirements for the administration of the area as wilderness and to accomplish refuge purposes. Proposed or new refuge management activities or refuge uses would be evaluated through a minimum requirements analysis and NEPA compliance to assess potential impacts and identify mitigating measures to preserve wilderness character. As required by law and policy, another wilderness review would be conducted 15 years from the approval of the CCP, if not sooner. Refuge lands and waters, including any new acquisitions, would be evaluated for suitability as wilderness at that time.

3. Alternative C (Emphasis on Maximizing Natural Vegetation)

Same as Alternative B.

4. Alternative D (Emphasis on Expanding Priority Public Uses)

Same as Alternative B.

#### Alternatives Considered but Eliminated from Detailed Study

Federal agencies are required by NEPA to rigorously explore and objectively evaluate all reasonable alternatives and to briefly discuss the reasons for eliminating any alternatives that were not developed in detail (40 CFR 1502.14). All reasonable alternatives consistent with law and policy were considered in this review. Of the five areas identified as having potential for wilderness designation, three were excluded from further evaluation for reasons detailed in the inventory and study sections of the review. The two remaining WSAs do appear suitable for wilderness designation and are being proposed for such designation as a result of this review.

#### GREAT SWAMP NWR RECOMMENDATIONS FOR WSA

In total, Great Swamp NWR recommends 160.6 acres to be designated by Congress as wilderness as defined by the Wilderness Act of 1964 and added to the existing GSWA.

Both the Meyersville B and Long Hill Lane WSAs contain valuable wilderness qualities and resources and have been effectively managed since the land was acquired to meet the purposes of the refuge and the mission of the Refuge System. Both WSAs are of such quality and character as to meet the purposes of the Wilderness Act and the Great Swamp NWR Wilderness Act of 1968. Great Swamp NWR has determined that the WSAs are substantially similar to contiguous designated wilderness lands both in terms of resource values, wilderness qualities, and management requirements. Therefore, Great Swamp NWR recommends these WSAs for wilderness designation.



# **Appendix C**



# **Compatibility Determinations**

- Wildlife Observation and Photography, Environmental Education and Interpretation
- Deer Hunting
- Special Birding Events
- Alternative Forms of Transportation
- Snowshoeing and Cross-Country Skiing
- Dog Walking
- Educational and Commercial Photography and Filming
- Wildlife Research
- Police and Fire Training
- National Weather Service Sensor

#### **COMPATIBILITY DETERMINATION**

#### **USE**

Wildlife Observation, Photography, Environmental Education, and Interpretation

## **REFUGE NAME**

Great Swamp National Wildlife Refuge

## **DATE ESTABLISHED**

1960

## **ESTABLISHING AND ACQUISITION AUTHORITY**

Great Swamp National Wildlife Refuge (refuge) was established primarily under the authorities of the Migratory Bird Treaty Act of 1918 (16 U.S.C. 703-711, 40 Stat. 755) and the Migratory Bird Conservation Act of 1929 (16 U.S.C. 715-715r, 45 Stat. 1222), as amended, by transfer of approximately 2,900 acres of land donated to the Federal Government by the Great Swamp Committee of the North American Wildlife Foundation.

## **REFUGE PURPOSES**

Based upon land acquisition documents and authorities, refuge purposes were identified as follows:

- "...for use as an inviolate sanctuary, or for any other management purpose, for migratory birds." (Migratory Bird Conservation Act of 1929; 16 U.S.C. 715d)
- "...suitable for (1) incidental fish and wildlife-oriented recreational development, (2) the protection of natural resources, (3) the conservation of endangered species or threatened species ..." (Refuge Recreation Act; 16 U.S.C. 460k-1) "the Secretary...may accept and use...real...property. Such acceptance may be accomplished under the terms and conditions of restrictive covenants imposed by donors"...(Refuge Recreation Act; 16 U.S.C. 460k-2, as amended)
- "...for the conservation of the wetlands of the Nation in order to maintain the public benefits they provide and to help fulfill international obligations contained in various migratory bird treaties and conventions ..." (Emergency Wetlands Resources Act of 1986; 16 U.S.C. 3901(b)); and,

"... to conserve (A) fish or wildlife which are listed as endangered species or threatened species .... or (B) plants ..." (Endangered Species Act of 1973; 16 U.S.C. 1534).

"...to secure for the American people of present and future generations the benefits of an enduring resource of wilderness... wilderness areas ... shall be administered for the use and enjoyment of the American people in such manner as will leave them unimpaired for future use and enjoyment as wilderness, and so as to provide for the protection of these areas, the preservation of their wilderness character, and for the gathering and dissemination of information regarding their use and enjoyment as wilderness: ..." (Wilderness Act of 1964; Public Law 88-577; 16 U.S.C. 1131-1136)

## NATIONAL WILDLIFE REFUGE SYSTEM MISSION

The Mission of the National Wildlife Refuge System (Refuge System) is to administer a national network of lands and waters for the conservation, management, and where appropriate, restoration of the fish, wildlife, and plant resources and their habitats within the United States for the benefit of present and future generations of Americans (National Wildlife Refuge System Improvement Act (Improvement Act); 16 U.S.C. 668dd(a)(2)).

## **DESCRIPTION OF PROPOSED USE**

#### (a) What is the use? Is the use a priority public use?

The uses are wildlife observation and photography, environmental education and interpretation. We are also allowing painting as part of wildlife observation. Wildlife observation, photography, environmental education, and interpretation are priority uses of the Refuge System under the National Wildlife Refuge System Administration Act of 1966 (16 U.S.C. 668dd-668ee), as amended by the National Wildlife Refuge System Improvement Act of 1997 (Public Law 105-57).

#### (b) Where would the use be conducted?

These uses have been allowed and will continue to be allowed on designated roads and trails in all U.S. Fish and Wildlife Service-owned (Service) areas open to the public. These areas include, but are not limited to, the 12 miles of existing designated roads and trails listed below.

Wild	derness	area	Trails
------	---------	------	--------

Ivory	0.8 miles
Yellow	0.9 miles
Blue	2.4 miles
Red	0.5 miles
Orange	1.6 miles

Silver
Green
0.4 miles
0.7 miles
Beige
0.5 miles
White
0.7 miles
Wildlife Observation Center
1.5 miles
Nature Detective Trail
0.3 miles
Bockhoven Trail
0.5 miles

Pleasant Plains Road 2.5 miles (vehicle use allowed)

Morris County Outdoor Edu. Center 0.1 miles

In addition, the Wilderness Area is open to off-trail use but due to seasonal changes some areas become difficult to traverse due to water levels.

#### (c) When would the use be conducted?

These uses occur throughout the year from sunrise to sunset when the refuge is open to the general public.

#### (d) How would the use be conducted?

Visitors enter the refuge at public entry points, designated parking areas or the north and south ends of Pleasant Plains Rd.

Wildlife observation, painting, and photography occur on an individual or group basis. Groups larger than 10 should to contact the refuge to plan their visit so staff or volunteers can direct or lead groups to an appropriate area. Visitors that will be participating in painting will occur in a way to not inhibit pedestrian or vehicle traffic.

Information kiosks and refuge brochures identify the roads and trails that are open.

#### (e) Why is this use being proposed?

The Improvement Act defines wildlife observation, photography, environmental education, and interpretation as public uses that, if compatible, are to receive our enhanced consideration over other general public uses. Authorizing these uses will provide opportunities for the public to enjoy wildlife and plants on the refuge in accordance with law, and it will produce better-informed public advocates for Service programs.

These uses will provide opportunities for visitors to observe and learn about wildlife and wild lands at their own pace in both structured and unstructured environments, and observe wildlife in their natural habitats firsthand. These four priority uses provide visitors with opportunities to enjoy refuge resources and gain a better understanding and appreciation of fish and wildlife, wild lands ecology, the relationships of plant and animal populations in an ecosystem, and wildlife management. These activities will enhance public understanding of natural resource management programs and ecological concepts, enable the public to better understand the problems facing our wildlife and wild lands resources, help visitors to better understand how they affect wildlife and other natural resources, and learn about the Service's role in conservation and restoration.

Photographers and artists will gain opportunities to photograph, sketch or paint landscapes and wildlife in its natural habitat. These opportunities will increase the publicity and advocacy of Service programs. Photography and painting provides wholesome, safe, outdoor recreation in a scenic setting, and entices those who come strictly for recreational enjoyment to participate in the educational facets of our public use program and become advocates for the refuge and the Service.

Visitors need a way to access these priority uses. By allowing visitors to walk, hike, and use motorized vehicles in designated areas of the refuge, we are providing access to these important priority public uses with minimal impacts to sensitive wildlife and habitat.

#### **AVAILABILITY OF RESOURCES**

The resources necessary to provide and administer this use are available within current and anticipated refuge budgets. Staff time associated with administration of this use is related to assessing the need for road and trail maintenance and repair, maintaining kiosks, gates and recording collected data, sign-posting roads and trails, analyzing visitor use patterns, monitoring the effects of public uses on refuge resources and visitors, and providing information to the public about the use.

Providing information to the public and Administration needs = \$10,000

Resource impact monitoring = \$10,000

Maintenance needs = \$9,000

Total = \$29,000

- FY 2012 Budget Allocations:
  - o Employee salaries and benefits = \$913,000
  - o Fixed costs (utilities, fuel, administrative) = \$110,000
  - o Discretionary funds (management capability) = \$344,000
  - $\circ$  Total available funds for FY 2012 = \$1,367,000

The use would be manageable with existing resources.

# ANTICIPATED IMPACTS OF THE USE

Access in the Wilderness Area is limited to mainly the designated trails due to the wet soil conditions. The highest numbers of visitors are during the spring and fall which coincides with the wettest soil conditions. Users are limited to mainly the designated trails. The summer is a drier time in the Wilderness Area but numbers of visitors is limited due to the high number of nuisance insects, low numbers of migratory birds, and dense vegetation that limits wildlife observation. During deep freeze in the winter, access is also improved in the Wilderness Area but numbers of visitors again is limited due to the cold temperatures, minimal wildlife, and dormant vegetation. The number of one-time users in the Wilderness Area is regulated by the

distribution, size and total number of access parking areas. This maintains a quality wilderness experience for the user while also reducing the resource impacts.

Following are descriptions of potential adverse effects on natural resources of wildlife observation, painting, photography, environmental education, and interpretation accessed by walking, hiking, and motorized vehicles in authorized areas within the refuge. Effects of other modes of access (e.g., snow-shoeing, cross-country skiing) are addressed in separate documents.

Effects on Hydrology and Water Quality: The refuge minimizes adverse effects on water resources in a variety of ways. The refuge has developed the trails to minimize erosion and adverse impacts to hydrology and water quality through planning and placement in areas that are not subject to high levels of erosion and that are not adjacent to sensitive areas. The refuge will monitor the amount of use on trails to prevent over use and erosion and degradation of trails. One way the refuge minimized the impacts has been to construct boardwalks on some of our heavily visited areas to prevent impacts to hydrology. Also the Wildlife Observation Center and wilderness trail parking lots are graveled and are, therefore, more porous than impervious surfaces such as asphalt or concrete. This allows precipitation to absorb into the ground and preventing storm runoff into the brooks and streams causing sediment loading and pollution run off.

Effects on Vegetation: To facilitate wildlife observation, photography, and environmental education, and interpretation, we allow hiking access on designed trails and access throughout the Wilderness Area. We will also allow vehicle access on Pleasant Plains Road. Short-term effects consist of the deterioration of plant material, whereas long-term effects of trampling include direct and indirect effects on vegetation and soils like diminishing soil porosity, aeration, and nutrient availability through soil compaction (Roovers et al. 2004). Compaction of soils thus limits the ability of plants, particularly rare and sensitive species, to re-vegetate affected areas (Hammitt and Cole 1998). Where adverse impacts to vegetation are observed, the refuge will take necessary measures, such as remediation and trail closures, to restore plant communities.

We anticipate that allowing use on designated routes will cause some vegetation loss. Foot travel may increase root exposure and trampling effects, however we anticipate that under current and projected use the incidence of these problems will be minor. Routes for pedestrian travel consist of existing trails and boardwalks that have been used for many years. Designated routes do not have any known occurrences of rare plant species on their surface or soils subject to compaction that will be impacted by this use. Users leaving designated trails could have impacts to adjacent vegetation. Trails will be monitored, problem areas will be identified, and appropriate restoration and protection efforts will be made.

Highly traveled trails such as the ones at the Wildlife Observation Center have had boardwalks built to lessen the impacts on vegetation and wildlife disturbance. This allows visitors to quietly walk through these areas with minimal disturbance to the surrounding wildlife. Boardwalks have also been observed to be used as cover by some of the common species of turtles, fox, frogs, snakes, and salamanders present in this area.

Effects on Soil: Under current levels of use, impacts to soils (erosion, compaction) are not likely to be significant. In addition, pedestrian travel is not likely to significantly increase erosion or stream alteration. Soils throughout Great Swamp are predominantly poor to poorly drained silt loam, stratified lacustrine sand, silt and clay. These soils by nature allow vegetation such as grasses, legumes, wild herbaceous plants, hardwoods and coniferous trees to recover rather quickly. (NRCS 1976) These naturally compact soils will have little change from pedestrian traffic. Years of observation from staff of ground impacts by foot traffic has revealed little to no change. Therefore, no significant hydrologic impacts are anticipated from this use subject to the stipulations in this compatibility determination.

Effects on Wildlife: We anticipate that there will be temporal disturbances to wildlife species using habitat on or directly adjacent to the designated trails and Pleasant Plains Road. Based on current levels of use these disturbances are likely to be short term as wildlife will be able to return during hours the refuge is closed to the public or on days of low use (week days). With current use there are still frequent sighting of wildlife along designated routs. Designated routes were selected based on refuge staff's long time observations and best available information concerning wildlife species and sensitive habitats on the refuge. Long-term impacts may include certain wildlife species avoiding trail corridors as a result of this use over time. These impacts are not likely to significantly affect wildlife populations along these routes based on the current use pattern.

Short-term and long-term adverse impacts will be expected for wildlife populations. Disturbances will vary by wildlife species involved and the type, level, frequency, duration, and the time of year activities occur. Beale and Monaghan (2004) found that adverse effects to wildlife increase as number of users increase. The study found that an animal's response to one visitor walking down a trail is entirely different than its response to a group of users walking down a trail. The refuge recognizes that large group sizes may amplify negative effects to wildlife; therefore, groups larger than 10 are required to notify the refuge prior to visiting. This will enable the refuge to understand which trails are preferred by large groups, and to monitor any potential excessive wildlife disturbance created by large groups. Having the ability to monitor these kinds of disturbances will also enable the refuge to mitigate impacts associated with large groups. Examples of mitigation may include directing large groups to less sensitive habitats during breeding seasons, assigning refuge staff to lead or meet with the group while on refuge lands to better monitor the group and/or limit over all group size.

Human disturbance can cause an animal to vacate an area or habitat due to the amount or frequency of disturbance. In a study done by Gill et al. (2001), the decision of whether or not to move away from disturbed areas will be determined by factors such as the quality of the site currently being occupied, the distance to and quality of other suitable habitats, the relative risk of predation or density of competitors in different sites, and the investment that an individual has made in a site (for example, in establishing a territory, gaining dominance status or acquiring information).

There is evidence to suggest that species most likely to be adversely affected are those where available habitat is limited, thus constraining them to stay in disturbed areas and suffer the costs of reduced survival or reproductive success (Gill et al. 2001). Because of the diversity of habitats

represented on the refuge any population level effects to wildlife species from trail use might be minimized by the abundance of habitat on the refuge and adjacent lands. Wildlife disturbance may be compounded by seasonal needs. For example, causing mammals to flee during winter months would consume stored fat reserves that are necessary to survive the winter. Hammitt and Cole (1998) found white-tailed deer females with young are more likely to flee from disturbance than those without young. Some species, like warblers, would be negatively affected by disturbance associated with bird watching particularly during the breeding season.

For songbirds, physiological changes in response to environmental stressors can reveal cryptic effects of disturbance that can potentially lead to species decline. However, such responses may vary with life history. In findings from (Bisson 2011) suggest that some song birds quickly acclimate to a limited amount of human disturbance during the breeding season. This response may be an adaptive response for any 'fast-living' species with a short life span and a short and synchronized breeding season.

We will take all necessary measures to minimize all of these impacts, particularly where group educational activities are involved. We will evaluate the sites and programs periodically to assess whether they are meeting the objectives, and to prevent site degradation. If evidence of unacceptable adverse impacts appears, we will rotate the activities to secondary sites, or curtail or discontinue them. We will post and enforce refuge regulations, and establish, post, and enforce closed areas.

#### **Effects on Threatened and Endangered Species:**

There are two Federal-listed species known to occur on the refuge. Indiana bats (*Myotis sodalis*), listed as endangered, are known to use the refuge's forested areas for foraging, roosting, and may have a summer maternity colony on refuge lands as well. There are also locations on the refuge that contain bog turtles (*Glyptemys muhlenbergii*) and other areas where the bog turtle was historically found.

Based on the research done on the refuge using radio-telemetry tracking and bat acoustic surveys, the refuge provides foraging and roosting habitat for Indiana bats. We are planning to continue mist net surveys to assess the status of Indiana bats within the refuge. Currently roost sites are in closed areas of the refuge or off trails. Indiana bat will continue to be monitored with cooperation of many of our partners and with New Jersey USFWS Ecological Field Office throughout the state and if they are found to use public areas or trail corridors on the refuge public use in those areas will be re-evaluated. We anticipate that these uses are not likely to adversely affect Indiana bats because these activities do not coincide with the area where this species is known to occur.

Based on radio-telemetry tracking the refuge provides foraging, nesting, and hibernation habitat for the bog turtle. The bog turtles will continue to be tracked and trapping will continue in areas that have historically had bog turtles to find all areas this species occurs on the refuge. All known and historical bog turtle sites are closed to the public and not located near trails. We anticipate that these uses are not likely to adversely affect bog turtles.

Since all known threatened or endangered animals utilizes areas of the refuge that are closed to the public, we anticipate no adverse effects on the populations.

## PUBLIC REVIEW AND COMMENT

As part of the CCP process for Great Swamp NWR, this compatibility determination underwent extensive public review during a 47-day public review and comment period on the draft CCP/EA from May 14 to June 30, 2014. We announced the public review and comment period in the Federal Register and through local media announcements. During the comment and review periods, we received several comments on wildlife observation, photography, environmental education, and interpretation (see appendix G). None of these comments resulted in changes to this compatibility determination.

## **DETERMINATION (CHECK ONE BELOW):**

	Use is not compatible
X	Use is compatible with the following stipulations

## STIPULATIONS NECESSARY TO ENSURE COMPATIBILITY

The refuge has developed a list of criteria for determining whether any given route would be appropriate for public wildlife observation, wildlife photography, environmental education or interpretation. These criteria apply to current and future trails. Criteria are as follows:

Checklist for Existing Routes to Be Eligible for Compatibility Consideration\*
\*(Routes must meet all criteria)

- 1. Route provides an opportunity to view a variety of habitats and wildlife.
- 2. Route is safe for the access proposed at current use levels.
- 3. Route requires minimal annual maintenance to ensure safe access and to prevent further habitat degradation.
- 4. Route has a low potential for fragmenting habitat or disturbing wildlife populations.
- 5. Any route crossing of sensitive or hydric soils occupies the shortest possible distance.
- 6. Continued use of the existing route is not likely to cause further wetland alteration or degradation. There is low risk that hydrology, soil stability, sensitive plant communities, riparian zones, and wildlife habitats would be adversely affected.

## Additional stipulations that will apply to ensure compatibility include:

- Refuge regulations will be posted and enforced. Closed areas will be established as needed, posted, and enforced. Signs necessary for visitor information, safety, and traffic control will be kept up to date.
- The known presence of a threatened or endangered species will preclude any new use of an area until the refuge manager determines otherwise.

- Locations for public uses will be chosen to minimize impacts to wildlife and habitat. We will periodically evaluate sites and programs to assess whether objectives are being met and to prevent site degradation. If evidence of unacceptable adverse impacts appears, the location(s) of activities will be rotated with secondary sites, curtailed, or discontinued.
- Walking and hiking are restricted to hours open to the general public.(Sunrise to sunset).
- The refuge conducts an outreach program to promote public awareness and compliance with public use regulations on the refuge.
- Group size is encouraged to be no more than 10 persons to promote public safety, accommodate other users, and reduce wildlife disturbance. Groups larger than 10 persons must contact the refuge office prior to visiting the trail system so the refuge can determine if the group will require a Special Use Permit (SUP). Groups traveling only on roads shared with vehicles are not required to contact the refuge office or obtain a SUP.
- All routes designated for public access are annually inspected for maintenance needs. Prompt action is taken to correct any conditions that risk public safety. Roads and trails are maintained at a level that reasonably accounts for safe travel.
- Guidelines to ensure the safety of all participants will be issued in writing to any special use permit holder for the activities and will be reviewed before the activity begins.
- Routes designated for public access are monitored periodically to determine if they continue to meet the compatibility criteria (listed above) established by the refuge. Should monitoring and evaluation of the use(s) indicate that the compatibility criteria are or will be exceeded, appropriate action will be taken to ensure continued compatibility, including modifying or discontinuing the use.
- Routine law enforcement patrols are conducted throughout the year. The patrols promote education and compliance with refuge regulations, monitor public use patterns and public safety, and document visitor interaction.

## **JUSTIFICATION**

Environmental education, interpretation, wildlife observation, and photography are all priority public uses and are to receive enhanced consideration on refuges, according to the Improvement Act. Providing increased wildlife-dependent recreational opportunities promotes visitor appreciation and support for refuge programs as well as habitat conservation efforts in New York metropolitan area and elsewhere.

Environmental education and interpretation activities generally support refuge purposes and impacts can largely be minimized. Environmental education and interpretation are public use management tools used to develop a resource protection ethic within society. These tools allow us to educate refuge visitors about endangered and threatened species management, wildlife management, ecological principles and ecological communities. Environmental education and interpretation also instill an 'ownership' or 'stewardship' ethic in visitors. They strengthen Service visibility in the local community.

The majority of visitors to the refuge are there to view and/or photograph the wildlife and upland, wetland, and grassland habitat areas. Some visit to develop an understanding of natural or cultural history. This purpose is in accordance with a wildlife-oriented activity and is an acceptable secondary use. There will be some visitor impacts from this activity, such as trampling vegetation (Kuss and Hall 1991) and disturbance to wildlife near trails (Burger 1981, Klein, 1989); however, stipulations to ensure compatibility will make these impacts minimal. For example, wildlife disturbance will be limited to the parts of the refuge that are open to the public which represents a fraction of the total wildlife habitat available at Great Swamp leaving the remaining area un-disturbed.

By allowing these uses on trails which have been evaluated by refuge staff to meet the criteria presented in this document, physical impacts to vegetation, soils, hydrology, wetland communities and ecological integrity of Great Swamp will be minimized. Through proper trail maintenance these impacts will be further reduced. Hydrologic and soil impacts were generally inherited with refuge lands and are being remediated through routine maintenance operations. These uses will not affect the refuge's ability to restore impacted lands nor will they materially increase sedimentation, erosion or hydrologic impacts on refuge lands.

By limiting the uses to designated trails on a small percentage of the refuge and within the most common habitat type, disturbance will be limited and manageable. For this reason disturbance effects will not prevent the refuge from fulfilling the purposes of the Fish and Wildlife Act (1956) or the mission of the Refuge System for conserving, managing, restoring, and protecting wildlife resources. Through these measures the refuge still fulfills its obligations to ensure the biological integrity of the refuge's wildlife, plant and habitat resources.

These uses will not have an effect on threatened or endangered species. No public use trails are open on lands which are occupied by the threatened bog turtle. The endangered Indiana bat is nocturnal and therefore these uses will not affect their foraging activities.

For the reasons discussed above, these uses will not affect the refuge's ability to conserve wetlands or protect, manage, and restore the wildlife and plant resources, as mandated through the Emergency Wetlands Resources Act (1986) and the Fish and Wildlife Act (1956), or the mission of the Refuge System. These uses will help add to the public's understanding of Wilderness through their engagement and not detract from our abilities to manage Wilderness as we are mandated to through the Wilderness Act of 1964. Based on this information, we have determined that environmental education and interpretation and wildlife observation and photography will not materially interfere with or detract from the mission of the Refuge System or the purposes for which the refuge was established.

(Date)

## **SIGNATURE:**

Refuge Manager:	Stren Janes	10/1/14	
	(Signature)	(Date)	
CONCURRENC			
		,	
Regional Chief:	J. B. K.	10/1/14	

MANDATORY 15-YEAR REEVALUATION DATE: 16/1/2029

(Signature)

#### LITERATURE CITED

Arrese, P. 1987. Age, intrusion pressure and defense against floaters by territorial male Song Sparrows. Animal Behavior 35:773-784.

Beal, C.M., and P. Monaghan. 2004. Human Disturbance: people as predation-free predators? Journal of Applied Ecology 41:335-343

Gill Jennifer A, Norris Ken, Sutherland William J. 2001. Why behavioral responses may not reflect the population consequences of human disturbance. Biological Conservation 97 (2001) 265±268

Gill, J.A., W.J. Sutherland, and A.R. Watkinson. 1996. A method to quantify the effects of human disturbance on animal populations. Journal of Applied Ecology 33:786-792.

Gutzwiller, K.J., R.T. Wiedenmann, K.L. Clements, and S.H. Anderson. 1994. Effects of human intrusion on song occurrence and singing consistence in subalpine birds. The Auk 111:28-37.

Hammitt, W.E. and D.N. Cole. 1998. Wildlife Recreation: Ecology and Management (2ndEdition). New York: John Wiley & Sons. 361p.

F. Eby, Carl and L. Seglin Lester. 1976. Soil Survey Morris County New Jersey. Soil Conservation Service

Bisson, I.A., Butler, L.K., Hayden, T.J., Kelley, P., Adelman, J.S., Romero, L.M., and Wikelski, M.C. 2011. Energetic response to human disturbance in an endangered songbird. Animal Conservation, 14:484–491.

Great Swamp National Wildlife Refuge Final Comprehensive Conservation Plan

#### **COMPATIBILITY DETERMINATION**

## <u>USE</u>

White-tailed Deer Hunt

## **REFUGE NAME**

Great Swamp National Wildlife Refuge

## **DATE ESTABLISHED**

1960

## **ESTABLISHING AND ACQUISITION AUTHORITY**

Great Swamp National Wildlife Refuge (refuge) was established primarily under the authorities of the Migratory Bird Treaty Act of 1918 (16 U.S.C. 703-711, 40 Stat. 755) and the Migratory Bird Conservation Act of 1929 (16 U.S.C. 715-715r, 45 Stat. 1222), as amended, by transfer of approximately 2,900 acres of land donated to the Federal Government by the Great Swamp Committee of the North American Wildlife Foundation.

## **REFUGE PURPOSES**

Based upon land acquisition documents and legal authorities, refuge purposes were identified as follows:

- "...for use as an inviolate sanctuary, or for any other management purpose, for migratory birds". (Migratory Bird Conservation Act of 1929; 16 U.S.C. 715d)
- "...suitable for (1) incidental fish and wildlife-oriented recreational development, (2) the protection of natural resources, (3) the conservation of endangered species or threatened species ..." (Refuge Recreation Act; 16 U.S.C. 460k-1) "the Secretary...may accept and use...real...property. Such acceptance may be accomplished under the terms and conditions of restrictive covenants imposed by donors"... (Refuge Recreation Act; 16 U.S.C. 460k-2, as amended)
- "...for the conservation of the wetlands of the Nation in order to maintain the public benefits they provide and to help fulfill international obligations contained in various migratory bird treaties and conventions ..." (Emergency Wetlands Resources Act of 1986; 16 U.S.C. 3901(b)); and,
- "... to conserve (A) fish or wildlife which are listed as endangered species or threatened species ... or (B) plants ..." (Endangered Species Act of 1973; 16 U.S.C. 1534).

"...to secure for the American people of present and future generations the benefits of an enduring resource of wilderness... wilderness areas ... shall be administered for the use and enjoyment of the American people in such manner as will leave them unimpaired for future use and enjoyment as wilderness, and so as to provide for the protection of these areas, the preservation of their wilderness character, and for the gathering and dissemination of information regarding their use and enjoyment as wilderness: ..."

(Wilderness Act of 1964; Public Law 88-577; 16 U.S.C. 1131-1136)

## NATIONAL WILDLIFE REFUGE SYSTEM MISSION

The Mission of the National Wildlife Refuge System (Refuge System) is to administer a national network of lands and waters for the conservation, management, and where appropriate, restoration of the fish, wildlife, and plant resources and their habitats within the United States for the benefit of present and future generations of Americans (National Wildlife Refuge System Improvement Act; 16 U.S.C. 668dd (a) (2)).

## **DESCRIPTION OF PROPOSED USE**

#### (a) What is the use? Is the use a priority public use?

The use is an annual white-tailed deer hunt each fall. Hunting is one of the six priority public uses identified by the National Wildlife Administration Act of 1966, as amended by the National Wildlife Refuge System Improvement Act of 1997. Archery deer hunting was proposed as a part of the CCP. This CD will be updated as a part of the process for preparing an opening package that would officially allow archery hunting on the refuge.

#### (b) Where the use would be conducted?

Firearm hunting will be allowed on approximately 6,376 acres of the refuge [about 82 percent of the total area (7,735 acres)], which includes the Wilderness and Management Areas, with the exception of land designated as "Safety Zone" or "No-Entry" (Bitler 2011).

The 3,660-acre Wilderness Area forms most of the eastern side of the refuge, and is comprised of bottomland red maple floodplain forest, small upland "islands" of American beech and chestnut oak-dominated hardwood forest, and a small amount of open water. The Management Area forms the western side, and is characterized by stands of bottomland and upland forest types (i.e., pin oak – swamp white oak and mesic beech – oak) interspersed among about 840 acres of scrub-shrub habitat, 460 acres of early successional fields, and five impoundments (570 acres). Additionally, Black Brook, Great Brook, Loantaka Brook, and Primrose Brook flow through the refuge and drain into the Passaic River that runs along portions of the western refuge boundary [U.S. Fish & Wildlife Service (Service) 2009].

Two federally listed species occur on the refuge, the endangered Indiana bat (*Myotis sodalis*) and the threatened bog turtle (*Glyptemys muhlenbergii*). Indiana bats are known to forage and roost throughout the Wilderness and Management Areas during the summer maternity

period (Kitchell 2008). Bats arrive in April and remain on the refuge into October, after which they migrate to winter hibernacula (USFWS 2007). A small population of bog turtles occurs in a few acres of emergent wetland habitat in a refuge Safety Zone area. Additionally, several wetlands associated with seeps that historically have supported bog turtles are scattered throughout the refuge; in the recent past, single occurrences of the species have been documented in two of these areas. State-listed species that have been documented on the refuge include the State-endangered peregrine falcon (Falco peregrinus), red-shouldered hawk (Buteo lineatus), bald eagle (Haliaeetus leucocephalus), vesper sparrow (Pooecetes gramineus), blue-spotted salamander (Ambystoma laterale) and bobcat (Lynx rufus), and the State-threatened barred owl (Strix varia), long-eared owl (Asio otus), red-headed woodpecker (Melanerpes erythrocephalus), and wood turtle (Glyptemys insculpta) [Bitler 2011, New Jersey Division of Fish & Wildlife (NJDFW) 2012a]. The refuge also contains about 31 acres of the globally rare herbaceous community called the Floodplain Pool Association along portions of the Passaic River, Black Brook, and Great Brook. Additionally, rare wetland plants documented on, or adjacent to, the refuge include featherfoil (Hottonia inflata), water-plaintain spearwort (Ranunculus ambigens), black-girdle woolgrass (Scirpus atrocinctus), and water horehound (Lycopus americanus) (USFWS 2009).

Much of the land adjacent to the refuge is residential, with the exception of four Farmland Preservation properties, a New Jersey Natural Lands Trust property, Somerset County Lord Stirling Park (along the western boundary), and Morris County Great Swamp Outdoor Education Center (along the eastern boundary) (USFWS 2009). Safety Zones (1,329 acres) include refuge lands within about 450 feet of all residences, buildings, parking areas, and equipment storage facilities. Carrying a loaded firearm within 450 feet of a building or within 450 feet of a playground (whether or not occupied) is prohibited. The refuge also has a 64-acre No Entry area, which cannot be entered by hunters due to acquisition deed restrictions. Designated hunter parking lots will be distributed throughout the Management Area and around the perimeter of the Wilderness Area to provide access. A Deer Check Station (located by the refuge headquarters) will be open from 7:00 a.m. – 7:00 p.m. during the days of the firearm hunt (Bitler 2011).

#### (c) When would the use be conducted?

The annual firearm deer hunt will be conducted during the fall season. In recent years, the hunt has occurred over a 5-day period in November, beginning with a 1-day youth hunt on a Saturday, and followed by a 4-day regular hunt the following Wednesday through Saturday. Currently, the regular hunt dates coincide with school closings associated with the annual New Jersey Teacher Convention to maximize youth hunting opportunities (Bitler 2011). In addition to the hunting days, during daylight hours, scouting will be permitted 2 days in the Management Area (the Saturday prior to, and the Sunday following, the day of the youth firearm hunt). As population surveys are conducted and biological data are collected from harvested deer and assessed annually, season dates may change and the season length be

extended or reduced. Hunting hours will be from one-half hour before sunrise to one-half hour after sunset.

#### (d) How would the use be conducted?

Firearm deer hunting will be conducted within the framework of New Jersey State regulations. The New Jersey Division of Fish and Wildlife (NJDFW) oversees the Statewide deer hunting program. The State is sub-divided into 70 Deer Management Zones and deer hunting opportunities and bag limits in most of the Zones are governed by eight State hunting regulation sets (NJDFW 2012b). The refuge comprises Deer Management Zone 38 and the refuge deer hunt is administered by the Service in cooperation with NJDFW. The NJDFW will issue up to 400 (maximum of 200 shotgun and 200 muzzleloader) Zone 38 permits. In addition to a State hunting license and a Zone 38 permit, hunters who wish to hunt on the refuge must also purchase a Federal permit and follow refuge-specific regulations. Regulations and information are mailed to hunters who purchase refuge hunting permits and are published in the New Jersey's annual hunting digest (Bitler 2011). The hunt, as currently proposed, complies with the Final Environmental Impact Statement (USFWS 1987), revised 2010 Environmental Assessment, and 2013 CCP/EA.

During the firearm deer hunt, the entire refuge will be closed to all other public use activities, except that during the 1-day youth hunt, only the western half (Management Area) of the refuge will be closed. Signs will be posted at public access points and the closure will be publicized in local newspapers. The refuge will establish season dates and bag limits annually. For example, from 2007 - 2011, the bag limit was two deer, with a limit of one antlered buck per hunter. Shotgun hunters could take either two antlerless deer or one antlerless followed by one antlered deer, whereas muzzleloader hunters could take, in any order, two antlerless or one antlered and one antlerless deer. Further, shotgun hunters could hunt in the Management Area, but hunters using muzzleloaders could hunt in both the Management and Wilderness Areas. During the youth hunt, the bag limit was one deer of either sex (Bitler 2011). In 2012 following an outbreak of Epizootic hemorrhagic desease (EHD), changes in refuge regulations included limiting the bag limit for all hunters to one deer of either sex. Hunters are required to bring their harvested deer to the refuge Deer Check Station where biological data on the animals will be collected by refuge staff.

#### (e) Why is this use being proposed?

An annual white-tailed deer firearm hunt has been conducted on the refuge since 1974 to maintain the refuge deer population at (or below) a level that will not negatively impact wildlife habitat and the integrity of ecological communities (about 20 deer/mi²; Tilghman 1989), while providing a safe, high-quality outdoor experience for refuge hunters. Deer are an integral part of the wildlife resources found at the refuge and serve important ecological functions. For example, deer browsing reduces the dominance of shrubs that form dense thickets, facilitating growth of other species, and thus, promoting ecological diversity (Royo

et al. 2010). Deer also represent a significant vector of seed dispersal via ingestion and subsequent defecation (Myers et al. 2004), and serve as important seasonal prey to coyotes, bobcats, and black bears (Miller et al., 2003, Turner et al. 2011, Northeast Deer Technical Committee 2009). However, in the absence of the intense predation pressure in which deer populations evolved, the species has the potential to grow beyond its biological carrying capacity (BCC) at a local and regional scale (Northeast Deer Technical Committee 2009). Overabundance of deer populations is one of the most challenging problems facing wildlife managers (Warren 1997).

While deer at moderate densities serve critical ecological functions, deer at high densities are known to significantly and negatively impact forest health. Over-browsing can eliminate the woody and herbaceous understory layer in forest stands, including seedlings and saplings of canopy trees. Rare plants may be lost entirely and the understory vegetation may become dominated by unpalatable plants [e.g., ferns, grasses, and sedges (Horsley et al. 2003); striped maple, American beech (Kain et al. 2011); and sugar maple (Anderson and Katz 1993)]. Less palatable, invasive plants (e.g., Japanese barberry) also may become established, outcompete native regenerating plants and become pervasive in the understory (Tilghman 1989, Miller et al. 1992). Ultimately, overbrowsing reduces habitat quality and results in the decline of many species that depend on well-developed, native understory. Long-term, forest composition changes, succession is altered, and the result is a loss of ecological diversity (Warren 1991, Rooney 2001, Horsley et al. 2003, Cote and Rooney 2004, Crimmins et al. 2010, Kain et al. 2011, Tanentzap et al. 2011).

In addition to reducing forest health, overpopulated herds exhibit reduced herd health, manifested by increased prevalence of parasites and disease, reduced body weights, and lower reproductive and winter survival rates (Miller et al. 2003, Northeast Deer Technical Committee 2009). High deer densities also increase the extent that human-wildlife conflicts occur, such as a greater number of deer/vehicle collisions, increased damage to landscape plants and agricultural crops, and an increased abundance of deer ticks (*Ixodes dammini*) that spread lyme disease (Miller et al. 2003; Northeast Deer Technical Committee 2009). In the early 1970s the refuge documented severe "browse lines" in forested habitat due to excessive deer herbivory, as well as reduced herd health, attributed to disease and starvation problems (Roscoe and Howard 1974); the first refuge deer hunt was initiated in 1974.

Deer populations are managed primarily by State agencies through regulated hunting seasons, and currently, hunting remains the only practical available option (Palmer et al. 1980, Northeast Deer Technical Committee 2009). Other techniques including: (1) trapping and transferring excess deer to other locations, (2) using fencing and repellents to manage conflicts, (3) using fertility control agents, (4) providing supplemental food, (5) controlling deer herds with sharpshooters, and (6) reintroducing large predators are all limited in applicability, prohibitively expensive, logistically impractical, and technically infeasible (Conover 2000, Northeast Deer Technical Committee 2009).

While similar hunting opportunities exist outside refuge boundaries at the county level, at the township level, hunting activity is limited due to all of the development that surrounds the refuge. At the county level, the refuge is bordered by State Deer Management Zone 13, which includes portions of Morris, Somerset, and Union Counties. State regulations in Zone 13 are liberal. For example, during the 2011-12 State deer harvest, a total of 1,706 deer were harvested from Zone 13. Currently, the archery season spans 135 days over three seasons, with a bag limit of three bucks and an unlimited number of antlerless deer per hunter; the muzzloader season spans 62 days, with a bag limit of one buck and unlimited antlerless deer; and the shotgun season spans 50 days over two seasons, with a bag limit of two bucks and unlimited antlerless deer. Additionally, there is a 1-day youth archery hunt, and 1-day youth firearm hunt, with bag limits of one deer of either sex (NJDFW 2012b).

At the township level, while a huntable deer population exists, there are limited public hunting opportunities as the majority of land surrounding the refuge is developed and privately owned. Because there are few large public places open for hunting, the refuge is providing a large contribution of deer control, which is not only benefiting refuge lands, but also the adjacent communities. Additionally, refuge regulations are more conservative that those of NJDFW, as one of the goals of the refuge deer hunt program is to provide a high-quality outdoor experience for refuge hunters, which includes increasing the likelihood of harvesting an older male (≥3.5 years; Bitler 2011). This coincides with USFWS policy, which emphasizes the need to consider age class distribution when managing wildlife populations (USFWS 2000). To attempt to maintain a buck age structure where at least 30 percent of the bucks are ≥3 years old, in 1999, the refuge instituted an Earn-a-Buck Program for shotgun hunters and limited all hunters to one antlered buck per year (Bitler 2011). The refuge's Comprehensive Conservation Plan also calls for adding an archery season to the Deer Hunting Program to provide archery hunters an opportunity to hunt on the refuge.

## **AVAILABILITY OF RESOURCES**

The annual Deer Hunting Program is administered by the Deputy Refuge Manager through Administrative, Biological, Law Enforcement, Maintenance, and Visitor Services staff. The Heavy Equipment Operator maintains 31 Hunter Parking Lots, many of which are gated and/or grass lots open only on the days of the hunt. Resource impacts are monitored by a Wildlife Biologist and resource protection is provided by a Federal Wildlife Officer. In addition to staff, volunteers contribute approximately 200 hours per year to the hunt program. Volunteers assist staff with carrying out pre-season deer spotlight surveys, marking Safety Zone and No Entry areas, and collecting information on harvested deer at the Deer Check Station.

Annual costs associated with the administration of the annual deer hunt on the refuge are estimated below:

■ Review annual deer hunting program, meet with staff, and conduct administrative tasks

GS 13 Refuge Manager:	2  days = \$716.73
GS 12 Deputy Refuge Manager:	5  days = \$1,734.80
GS 12 Visitor Services Manager:	7  days = \$1,512.00

■ Organize and conduct annual pre-season deer spotlight survey, analyze data, and prepare report

GS 12 Deputy Refuge Manager:	1  day = \$346.96
GS 12 Visitor Services Manager:	5  days = \$1,512.00
GS 11 Wildlife Biologist:	10  days = \$3,846.00
GS 9 Visitor Services Specialist:	3  days = \$519.00
GS 9 Federal Wildlife Officer:	3  days = \$615.12

■ Issue hunting permits and maintain a hunter database

■ Provide information to the public about the deer hunt

GS 12 Visitor Services Manager:	1  day = \$216.00
GS 9 Visitor Services Specialist:	2  days = \$346.00
GS 4 Administrative Assistant:	12  days = \$455.00

■ Maintain and/or prepare (mowing) hunter parking lots, maintain pink flagging to designate "Safety Zone" and "No Entry" areas, open and close gates, place "Refuge Closed" and hunter lot number (1-31) signs

GS 10 Engineering Equipment Operator:	5  days = \$1,017.20
GS 7 Maintenance Worker:	5  days = \$838.40
GS 11 Wildlife Biologist:	5  days = \$1,282.00

GS 12 Visitor Services Manager: 1 day = \$216.00GS 9 Visitor Services Specialist: 2 days = \$346.00

■ Operate Deer Check Station

GS 12 Visitor Services Manager:	4  days = \$864.00
GS 11 Wildlife Biologist:	5  days = \$1,282.00
GS 9 Visitor Services Specialist:	3  days = \$519.00

■ Monitor hunting activities pre-hunt, during the hunt, and post-hunt to ensure hunters and visitors are in compliance with all applicable laws and regulations. Law Enforcement also is available to assist with search and rescue and emergency response.

■ Analyze harvest data and prepare annual Deer Hunting Program report

GS 11 Wildlife Biologist:

7 days = \$3,846

Total cost of approximately \$26,000.

FY 2012 Budget Allocations:

- o Employee salaries and benefits = \$913,000.00
- Fixed costs (utilities, fuel, administrative) = \$110,000.00
- o Discretionary funds (management capability) =\$344,000.00
- $\circ$  Total available funds for FY 2012 = \$1,367,000.00

Upon analysis, the refuge has adequate resources to manage deer hunting on Great Swamp NWR.

## ANTICIPATED IMPACTS OF THE USE

Effects on Target Species Populations: Hunting activities will occur in the fall during deer mating season. It is possible that mature male deer may get harvested before they have had a chance to breed. This should not impact pregnancy rates, as does that fail to conceive are capable of coming into estrous every 21-30 days, from two to seven times. However, it could extend the breeding season (Miller et al. 2003). During the days of the hunt, individual deer will be exposed to some level of disturbance that could affect their daily activities. Hammitt and Cole (1998) found that white-tailed deer females with young are more likely to flee from disturbance than those without young. Deer that are disturbed repeatedly but not harvested could lose stored fat reserves, which are important for winter survival. However, long-term impacts from hunters to deer populations are believed to be minimal due to the limited number of hunters (maximum 400 permits) and the short duration of the hunt (5 days). Overall, the refuge deer hunting program will not impair the local or regional population of deer. In fact, the use of hunting as a management tool for controlling deer populations directly benefits the health and quality of the remaining deer.

Safety is a major consideration related to deer hunting on the refuge. Much of the land adjacent to the refuge is residential and some area residents have expressed concern over the use of firearms to hunt deer. To address these concerns, the refuge is closed to all other public uses on the scheduled days of the regular hunt, and the western half of the refuge is closed during the youth hunt. Additionally, "Safety Zones" are delineated, within which hunting will not be permitted. Closing the refuge may be an inconvenience to regular visitors of the refuge (i.e., visitors who view and photograph wildlife on Pleasant Plains Road, walk their dog, bicycle, jog, ride horseback, etc.) as well as visitors who are not aware that the refuge is closed. It is anticipated that this issue could be resolved with outreach and education by, for example,

explaining to the public that managing the white-tailed deer population helps to prevent overbrowsing of refuge habitats.

Effects on Wildlife: In addition to disturbing deer, hunter disturbance to resident wildlife likely will occur at some level and has the potential to negatively impact wildlife populations on the refuge. Direct impacts on wildlife from disturbance can be expected wherever humans have access to an area, and the degree varies depending on a number of factors (e.g. habitat type, species, degree, and duration of disturbance, etc.). In general, human presence disturbs most wildlife, which typically results in a temporary displacement with no long-term effects on individuals or populations. Responses of wildlife to human activities include avoidance or departure from the site, the use of sub-optimal habitat, altered behavior or habituation, or in some cases, attraction (Owen 1973, Erwin 1980, Williams and Forbes 1980, Burger 1981, Kaiser and Fritzell 1984, Morton et al. 1989, Ward and Stehn 1989, Belanger and Bedard 1990, Kahl 1991, Klein 1993, Whittaker and Knight 1998). Disturbance can have other effects on wildlife including shifts in habitat use, abandonment of habitat, and an increase in energy expenditure (Knight and Cole 1991). While temporary disturbance to wildlife may occur on the refuge due to the hunt, long-term negative effects are unlikely because of the timing and duration of the deer hunt, and the limited number of hunters using the refuge.

The hunt will occur during the fall, a time of year when small mammals, reptiles, amphibians, and invertebrates are not breeding, and are less active or inactive. Thus, the likelihood of hunter interaction with these animals will be rare, and any isolated encounters should not negatively impact these populations. State-listed bird species that possibly could be present and active on the refuge during the deer hunt include the State-endangered peregrine falcon, bald eagle, red-shouldered hawk, and vesper sparrow, and the State-threatened barred owl, long-eared owl, and red-headed woodpecker. In general, fall is the season for bird migration, and hunting could cause some level of disturbance to migrating birds during this time. Hunting activity may cause birds that are feeding and roosting in upland and wetland habitats to unnecessarily take flight, expending energy resources at a time when food resources are limited. While disturbance to the daily migrating and wintering activities of birds may occur, cumulative negative impacts should be negligible, because the hunting season does not coincide with the nesting season, which would impact reproduction, and the period of disturbance is short (5 days), reducing the likelihood that disturbance associated with the hunt would deplete important fat reserves.

Effects on Threatened and Endangered Species: Two federally listed species occur on the refuge, the endangered Indiana bat and the threatened bog turtle. Indiana bats are known to forage and roost throughout the Wilderness and Management Areas during the summer maternity period (Kitchell 2008). Bats arrive in April and remain on the refuge into October, after which they migrate to winter hibernacula (USFWS 2007). Disturbance by deer hunting to Indiana bats is unlikely because bats are gone from the refuge during the time of the hunt. The refuge also provides foraging, nesting, and hibernation habitat for the bog turtle. A small population occurs

in a few acres of emergent wetland habitat in a refuge Safety Zone area. Additionally, several wetlands associated with seeps that historically have supported bog turtles are scattered throughout the refuge; in the recent past, single occurrences of the species have been documented in two of these areas. In general, activity of bog turtles during fall is limited as the animals reduce their movements and enter hibernacula (e.g., ground water-washed root systems of woody plants). Also, it is very unlikely that a hunter will encounter a bog turtle, as the primary population falls within a Safety Zone and much of the area is protected by fencing.

Effects on Vegetation: Short term trampling of vegetation by hunters will occur to some degree throughout the refuge during the firearm and bow deer hunting season. Additionally, vegetation in designated grass parking lots temporarily will be compressed from vehicles. Plant species vary in their resistance to trampling, which can lead to changes in plant communities. In general, plant diversity has been shown to increase with slight use and to decrease as use intensifies (Liddle 1997). Regardless, the overall physical effects of deer hunting on refuge plant communities are expected to be minimal. The number of hunters (maximum 400 permits) and duration of the hunt (5 days) are limited by refuge staff, use of all-terrain vehicles (ATVs) and permanent tree stands are prohibited, and the hunt takes place during the dormant season. Finally, potential impacts to vegetation from an overabundant deer population far outweigh the limited impacts on vegetation that could occur from trampling by deer hunters. In fact, positive, indirect effects on the vegetation (i.e., increased ecological diversity) will result from continued management of the refuge's white-tailed deer population.

Effects on Soil: Soils can become compacted and eroded as a result of continued foot traffic, and soils associated with wetland habitats have been rated as either high or very high in their potential for compaction (Bell 2002). However, impacts on soils from hunters during the deer hunt likely will be minimal. The use of ATVs, which can cause soil erosion, is not permitted. The increased foot traffic prior to entering off-road hunting sites should not significantly impact soils because the trails in the Wilderness Area were constructed in areas that are not subject to high levels of erosion, and the boardwalks and gravel roads in the Management Area provide low impact travel routes. Additionally, impacts from off-trail foot-traffic by hunters also are expected to be minimal due to the low number of hunters allowed on the refuge and the short duration of the hunt. Hunters going off-trail often follow existing deer trails, but in areas where new vegetation is trampled, effects likely will be temporary. The soils throughout the refuge (predominantly poor, to poorly drained silt loam, stratified lacustrine sand, silt, and clay) by nature allow vegetation such as grasses, legumes, wild herbaceous plants, hardwoods and coniferous trees to recover rather quickly (NRCS 1976). Additionally, the hunt will occur during the dormant season; in general, impacts to soils are greater during the growing season than the dormant period due to the greater soil moisture content at that time of year. Also, during the November hunt, the soils may be frozen or covered in snow, further reducing any short-term impacts on soils by hunters.

Effects on Hydrology and Water Quality: In general, the refuge minimizes adverse effects on water resources in a variety of ways. Trails are placed in areas that are not subject to high levels of erosion or adjacent to sensitive areas to minimize erosion and adverse impacts to hydrology and water quality. Additionally, the refuge has constructed boardwalks on some of the heavily visited wetter areas to prevent impacts to hydrology. Further, the Wildlife Observation Center and three of the four Wilderness trailhead parking areas are graveled and are therefore more porous than impervious surfaces such as asphalt or concrete. This allows precipitation to absorb into the ground and prevents storm runoff into the brooks and streams causing sediment loading and pollution run off. The refuge also does not permit the public to drive off designated refuge roads or to use ATVs, which can cause depressions in the soil and divert water from original drainage patterns.

Activities associated with hunting could impact refuge water resources. Because hunters are not restricted to using only trails designed for other public use activities, they may travel through areas that are susceptible to erosion and subsequent sedimentation. In such areas, concentrated off-trail foot traffic can affect the hydrology of an area by removing vegetation, compacting the soil, and causing water to channel and pool. Long-term, this can result in some drainages becoming dry while others accelerate erosion by being forced to carrying more water. However, impacts of hunters on the hydrology and water quality should be negligible. Hunter numbers are limited and hunters will be dispersed across the refuge, which will reduce repeated erosive actions on soils. Additionally, the soils may be frozen during the November hunting season, further reducing the potential for erosion and downstream sedimentation.

#### PUBLIC REVIEW AND COMMENT

As part of the CCP process for Great Swamp NWR, this compatibility determination underwent extensive public review during a 47-day public review and comment period on the draft CCP/EA from May 14 to June 30, 2014. We announced the public review and comment period in the Federal Register and through local media announcements. During the comment and review periods, we received several comments on white-tailed deer hunting (see appendix G). None of these comments resulted in changes to this compatibility determination. As noted above, this CD will be revised as a part of the opening package that would allow archery deer hunting as outlined in the CCP.

## **DETERMINATION (CHECK ONE BELOW):**

	Use is not compatible
	•
X	Use is compatible with the following stipulations

# STIPULATIONS NECESSARY TO ENSURE COMPATIBILITY

To minimize inconvenience to the non-hunting public who use the refuge, signs that the refuge will be closed on the scheduled days of the regular firearm hunt and the western half of the refuge will be closed during the youth hunt will be posted at public access points, and the closure publicized in local newspapers.

To maintain a safe hunt, Safety Zones (lands within about 450 feet of all residences, buildings, parking areas, and equipment storage facilities, in which hunters are not permitted to carry a loaded firearm) will be established and delineated with pink flagging. Carrying a loaded firearm within 450 feet of building, within 450 feet of a playground (whether occupied or not), on public roads and in parking areas is prohibited. Additionally, hunters must wear a minimum of 400 square inches of solid-color hunter orange clothing or material in a conspicuous manner on the head, chest, and back.

To reduce the level of disturbance to wildlife, the number of hunters on the refuge will be limited to a maximum of 400 (200 shotgun and 200 muzzleloader NJDFW permits) and target practice will be prohibited. Additionally, 31 hunter parking lots will be established to help distribute hunters across the refuge. Vehicles will be restricted to public roads and in designated parking areas, use of ATVs will be prohibited, and fires and camping will not be permitted. Hunters will be allowed to set up temporary tree stands. It will be unlawful to hammer nails, spikes, or other metal objects into any tree.

To assess herd health as it relates to BCC, firearm hunters will be required to bring their harvested deer to the refuge Deer Check Station so that biological data can be collected [i.e., age class, body weight, antler beam diameter, disease and parasite prevalence (Miller et al. 2003, Northeast Deer Technical Committee 2009)].

In the event that the population density falls below desired levels, as evidenced by an annual evaluation of harvest data and pre-hunt spotlight surveys, bag limits and harvest strategies are adjusted to reduce harvest pressure on the herd. For the 2009 deer season, 113 deer were harvested, including 48 bucks and 65 antlerless animals (does and fawns). For the 2010 deer season, a total of 121 deer were harvested, including 56 bucks and 65 antlerless animals. For the 2011 deer season, a total of 42 deer were harvested, including 22 bucks and 18 antlerless animals. The significant decline in harvested deer was due to an outbreak of Epizootic hemorrhagic disease (EHD) in the summer of 2011 resulting in a significant deer die-off (refer to section 3.1.16 for information regarding EHD). Similar temporary declines were also evident in 2007 and 2008 deer harvest numbers following an EHD outbreak in 2007. In general, bag limits and harvest strategies were adjusted to reduce the number of adult does harvested. For example, rather than allowing the take of an unlimited number of antlerless deer and one antlered buck per hunter as had been the case from 2002 to 2006, from 2007 to 2011, the bag limit was reduced to two deer total, with a limit of one antlered buck per hunter; to help maintain a more natural buck age-class distribution, shotgun hunters were required to shoot an antlerles deer first, before harvesting a buck. However, following the 2011 season, the bag limit was further reduced to one deer of either sex per hunter. In general, recent levels of harvest are expected to maintain deer populations within the refuge to a density that reduces impacts to the forest understory and allows for forest regeneration.

# **JUSTIFICATION**

A deer hunt is necessary to fulfill one of the refuge's purposes; "the protection of natural resources." Deer population control will help maintain good health in the refuge deer herd and will help prevent ecosystem damage from over browsing and thus prevent adverse impacts on other wildlife species. Ecological benefits derived from regulated hunting include protection of the environment from over browsing, protection of flora and fauna that may be negatively impacted by deer overpopulation and the maintenance of healthy, viable deer populations for our benefit and that of future generations (Warren 1991, Rooney 2001, Horsley et al. 2003, Cote and Rooney 2004, Northeast Deer Technical Committee 2009, Crimmins et al. 2010, Kain et al. 2011, Tanentzap et al. 2011).

In addition to the ecological and biological reasons for continuing the annual deer hunt on the refuge, hunting is one of the six priority public uses as defined by the National Wildlife Refuge System Administration Act of 1966, as amended by the National Wildlife Refuge System Improvement Act of 1997. The Act states that hunting, if compatible, is to receive enhanced consideration over other general public uses in refuge planning and management.

The Service's policy is to provide expanded opportunities for recreational, public hunting when it is compatible with the Refuge System mission and specific refuge purposes, and consistent with sound wildlife management and public safety. We ensure that this use receives enhanced attention during planning and management. As listed in the purposes section of this compatibility determination, the refuge was established and subsequently land was acquired for a total of six purposes. Hunting will not materially interfere with or detract from the purposes related to wildlife conservation, because hunting seasons reduce deer populations to levels that reduce the intensity of grazing which provides improved wildlife habitat, a healthier deer population, and increased plant diversity. Hunting will not materially interfere with or detract from the purposes related to migratory bird conservation because deer hunting will reduce the deer herd which will improve forest interior habitat for migratory landbirds. Additionally, the number of hunters, and timing and duration of the hunt is regulated to minimize impacts associated with human disturbance on migrating birds. Hunting will not materially interfere with or detract from the mission of the Service, because providing hunting opportunities is a focus of the Refuge System.

# **SIGNATURE:**

Refuge Manager:	(Signature)	(Date)
CONCURREN	ICE:	
Regional Chief:	Sca B. Ken (Signature)	10/1/14 (Date)
MANDATORY	Y 15-YEAR REEVALUATIO	N DATE: 10/1/2029

# **LITERATURE CITED**

- Anderson, R.C., and A.J. Katz. 1993. Recovery of browse sensitive tree species following release from white-tailed deer *Odocoileus virginianus* browsing pressure. Biological Conservation 63:203-208.
- Bitler, 2011. Annual Deer hunting Program 2011, Great Swamp National Wildlife Refuge,
  Morris County, New Jersey. Department of the Interior, U.S. Fish & Wildlife Service,
  Basking Ridge, NJ.
- Conover, M. 2000. Resolving human-wildlife conflicts: the science of wildlife damage management. CRC Press LLC, Boca Raton, FL.
- Cote, S.D. and T.P. Rooney. 2004. Ecological impacts of deer overabundance. Ecology, Evolution, and Systematics 35:113-147.
- Crimmins, J.W., W. Edwards, M. Ford, P.D. Keyser, and J.M. Crum. 2010. Browsing patterns of white-tailed deer following increased timber harvest and a decline in population density. International Journal of Forestry Research 2010: 1-7.
- Hammitt, W.E., and D.N. Cole. 1998. Wildlife Recreation: Ecology and Management (2ndEdition). New York: John Wiley & Sons. 361p.
- Horsley, S.B., S.L. Stout, and D.C. DeCalesta. 2003. White-tailed deer impact on the vegetation dynamics of a northern hardwood forest. Ecological Applications 13:98-118.
- Kain, M., L. Battaglia, A. Royo, and W. P. Carson. 2011. Overbrowsing in Pennsylvania creates a depauperate forest dominated by an understory tree: results from a 60-year-old deer exclosure. Journal of the Torrey Botanical Society 138:322-326.
- Kitchell, M. 2008. Roost selection and landscape movements of female Indiana bats at the Great Swamp National Wildlife Refuge, New Jersey. Thesis. William Paterson University, Wayne, NJ.
- Miller, S.G., S.P. Bratton, and J.Hadidian. 1992. Impacts of white-tailed deer on endangered and threatened vascular plants. Natural Areas Journal 12:67-75.
- Miller, K.V., L.I. Muller, and S. Demarais. 2003. White-tailed deer. Pp. 906-930 *In* Feldhamer, G.A., B.C. Thompson, and J.A. Chapman, eds., Wild mammals of North America: biology, management, and conservation, 2nd edition. The Johns Hopkins University Press, Baltimore, MD.

- Myers, J.M., M. Vellend, S. Gardescu, and P.L. Marks. 2004. Seed dispersal by white-tailed deer: implications for long-distance dispersal, invasion, and migration of plants in eastern North America. Oecologia 139:25-44.
- NJDFW. 2012a. New Jersey's endangered and threatened wildlife. http://www.nj.gov/dep/fgw/tandespp.htm. Accessed 6 August 2012.
- NJDFW. 2012b. Deer Hunting Information. http://www.nj.gov/dep/fgw/deer.htm. Accessed 15 July 2012.
- Northeast Deer Technical Committee . 2009. An evaluation of deer management options (3rd edition). The Northeast Wildlife Administrators Association.
- Palmer, D.T., D.A. Andrews, R.O. Winters, and J.W. Francis. 1980. Removal techniques to control an enclosed deer herd. Wildlife Society Bulletin 8:29-33.
- Paquet, P.C. and L.N. Carbyn. 2003. Gray Wolf Pp 482-510 *In* Feldhamer, G.A., B.C. Thompson, and J.A. Chapman, eds. Wild mammals of North America: biology, management, and conservation, 2nd edition. The Johns Hopkins University Press, Baltimore, MD.
- Rooney, T.P. 2001. Deer impacts on forest ecosystems: a North American perspective. Forestry 74:201-208.
- Roscoe, D. and G.P. Howard. 1974. The face of famine. The Conservationist Dec./Jan. 1974-1975.
- Royo, A.A., S.L. Stout, D.S. DeCalesta, and T.G. Pierson. 2010. Restoring forest herb communities through landscape-level deer herd reductions: Is recovery limited by legacy effects? Biological Conservation 143:2425-2434.
- Tanentzap, A.J., D.R. Bazely, S. Koh, M. Timiciska, E.G. Haggith, T.J. Carleton, and D A. Coomes. 2010. Seeing the forest for the deer: do reductions in deer-disturbance lead to forest recovery? Biological Conservation 144:376-382.
- Tilghman, N.G. 1989. Impacts of white-tailed deer on forest regeneration in northwestern Pennsylvania. Journal of Wildlife Management 53:524-532.
- Turner, M.M., A.P. Rockhill, C.S. DePerno, J.A. Jenks, R.W. Klaver, A.R. Jarding, T.W. Grovenburg, and K.H. Pollock. 2011. Evaluating the effect of predators on white-tailed deer: movement and diet of coyotes. Journal of Wildlife Management 75:905-912.
- USFWS. 1987. Final Environmental Impact Statement, Master Plan, Great Swamp National

- Wildlife Refuge, Morris County, New Jersey. FES 74-58, Department of the Interior, USFWS, Basking Ridge, NJ.
- USFWS. 2000. Fish and Wildlife Service Manual, Chapter 3: Policy for Maintaining Biological Integrity on Refuges.
- USFWS. 2009. Great Swamp National Wildlife Refuge Habitat Management Plan, Final Draft, Great Swamp National Wildlife Refuge, Morris County, New Jersey. Department of the Interior, USFWS, Basking Ridge, NJ.
- Warren, R.J. 1991. Ecological justification for controlling deer populations in eastern National Parks. 56th North American Wildlife and Natural Resources Conference, Edmonton, Alberta, Canada.
- Warren, R.J. 1997. The challenge of deer overabundance in the 21st century. Wildlife Society Bulletin 25:213-14.
- Wright, B. 1972. The eastern panther: a question of survival. Clarke, Irwin, and Company, Toronto, Canada.

Great Swamp National Wildlife Refuge Final Comprehensive Conservation Plan

### **COMPATIBILITY DETERMINATION**

# **USE**

Special Birding Events

### **REFUGE NAME**

Great Swamp National Wildlife Refuge

# **DATE ESTABLISHED**

1960

# **ESTABLISHING AND ACQUISITION AUTHORITY**

Great Swamp National Wildlife Refuge (NWR, refuge) was established primarily under the authorities of the Migratory Bird Treaty Act of 1918 (16 U.S.C. 703-711, 40 Stat. 755) and the Migratory Bird Conservation Act of 1929 (16 U.S.C. 715-715r, 45 Stat. 1222), as amended, by transfer of approximately 2,900 acres of land donated to the Federal Government by the Great Swamp Committee of the North American Wildlife Foundation.

# **REFUGE PURPOSES**

Based upon land acquisition documents and authorities, refuge purposes were identified as follows:

- "...for use as an inviolate sanctuary, or for any other management purpose, for migratory birds". (Migratory Bird Conservation Act of 1929; 16 U.S.C. 715d)
- "...suitable for (1) incidental fish and wildlife-oriented recreational development, (2) the protection of natural resources, (3) the conservation of endangered species or threatened species ..." (Refuge Recreation Act; 16 U.S.C. 460k-1) "the Secretary...may accept and use...real...property. Such acceptance may be accomplished under the terms and conditions of restrictive covenants imposed by donors"...(Refuge Recreation Act; 16 U.S.C. 460k-2, as amended)
- "...for the conservation of the wetlands of the Nation in order to maintain the public benefits they provide and to help fulfill international obligations contained in various migratory bird treaties and conventions ..." (Emergency Wetlands Resources Act of 1986; 16 U.S.C. 3901(b)); and,

"... to conserve (A) fish or wildlife which are listed as endangered species or threatened species .... or (B) plants ..." (Endangered Species Act of 1973; 16 U.S.C. 1534).

"...to secure for the American people of present and future generations the benefits of an enduring resource of wilderness... wilderness areas ... shall be administered for the use and enjoyment of the American people in such manner as will leave them unimpaired for future use and enjoyment as wilderness, and so as to provide for the protection of these areas, the preservation of their wilderness character, and for the gathering and dissemination of information regarding their use and enjoyment as wilderness: ..." (Wilderness Act of 1964; Public Law 88-577; 16 U.S.C. 1131-1136)

# NATIONAL WILDLIFE REFUGE SYSTEM MISSION

The Mission of the National Wildlife Refuge System (Refuge System) is to administer a national network of lands and waters for the conservation, management, and where appropriate, restoration of the fish, wildlife, and plant resources and their habitats within the United States for the benefit of present and future generations of Americans (National Wildlife Refuge System Improvement Act; 16 U.S.C. 668dd(a)(2)).

### **DESCRIPTION OF PROPOSED USE**

### (a) What is the use? Is the use a priority public use?

The use is special birding events including, but not limited to, the "World Series of Birding" (WSB), Christmas Bird Count (CBC), "Big Sit" (BS), and "Owl Prowls" (OP).

<u>WSB</u>: The WSB is a 24-hour competitive birding event held throughout the State of New Jersey that typically takes place in mid-May to coincide with spring bird migration. The event is hosted by the New Jersey Audubon Society (NJAS) and is used as a fundraiser for numerous conservation organizations. Many teams (usually 3-6 individuals per team) raise money from pledges based on the number of bird species they identify by sight and sound during the course of the 24-hour contest. Annually, 15-25 teams have requested permission to participate in the event on the refuge since the WSB began in 1984. In addition to the event itself, a small number of scouting days are designated during the two weeks leading up to the event.

<u>CBC</u>: The CBC is an annual early-winter bird census sponsored by the National Audubon Society (NAS) that began in 1900. It is the longest running citizen science survey in the world and has grown to more than 2,000 counts done in countries throughout the Western Hemisphere. CBC volunteers follow specific routes through designated 15-mile diameter "circles" counting every bird seen or heard during the count period. The refuge lies within the "Great Swamp-Watchung Ridges" circle (circle code NJGS). CBCs have been done on and around the Great

Swamp since before the refuge was established and have continued annually since then. In recent years, four teams have requested permission to participate in the CBC on the refuge.

<u>BS</u>: The BS is an annual, international, noncompetitive birding event hosted by Bird Watcher's Digest. The refuge has hosted the event every fall since 2007 to coincide with the start of NWR Week. The Friends of Great Swamp NWR (FOGS) organizes the event and has used it as a fundraiser. The goal of the BS is to record all birds seen or heard in the area during a 24-hour period while remaining within a 17-foot diameter circle. The refuge's count circle is laid out in a publically accessible area and, at any given time, 6-12 participants are within the circle searching for birds. Many visitors (approximately 110 in 2011) stop by during the event to lend a hand and enjoy the event.

<u>OP</u>: Since 2008, the refuge has granted permission to The Raptor Trust (TRT), a local non-profit bird rehabilitation center, to lead guided night tours that focus on seeing or hearing owls. TRT staff lead between one to three OPs on the refuge annually during the fall and winter months when nights are longer and owls are easier to locate. Group size is limited to 20 participants. TRT uses the event as a fundraiser through the collection of voluntary donations from participants.

Special birding events are forms of wildlife observation and as such are a priority public uses (National Wildlife Refuge System Improvement Act of 1997; Public Law 105-57).

#### (b) Where would the use be conducted?

<u>WSB</u>: The WSB would be conducted throughout the entire refuge, including areas generally closed to the public.

<u>CBC</u>: The CBC would be conducted throughout the entire refuge, including areas generally closed to the public.

<u>BS</u>: The BS would be conducted in a publically accessible area of sufficient size to safely accommodate the count circle and stream of participants and visitors who attend throughout the day. To date, the parking area in the refuge's "Overlook" has been used for this event.

OP: OPs are conducted along Pleasant Plains Road which is open to the public during the day.

#### (c) When would the use be conducted?

<u>WSB</u>: The WSB typically takes place on a Saturday in mid-May and runs from midnight to midnight. The refuge has allowed scouting two weeks before the event on certain days and at certain times. Both day and night scouting has been allowed. In recent years, 6 scouting days have been allowed.

<u>CBC</u>: The CBC typically takes place within a week of Christmas Day and runs from several hours before sunrise to several hours after sunset.

<u>BS</u>: The BS has typically been held in mid-October on the first Saturday of NWR Week and runs from midnight to midnight, though participants have typically departed by 9 p.m. The general public is restricted to visiting during normal refuge hours (i.e. between sunrise and sunset).

<u>OP</u>: OPs have been conducted typically from October-February between 8-10 p.m. when the refuge is closed to the public for the night.

### (d) How would the use be conducted?

WSB: It is important to note that the refuge does not administer the WSB event itself but rather controls participant access to the refuge in areas and at times typically closed to the public. WSB teams requesting special access must secure a Special Use Permit (SUP) in advance of the event. SUPs are issued during a 2-week window from the Monday of the week before the event until the Friday prior. WSB participants not requesting special access do not require a SUP. Disabled individuals in need of assistance may qualify for special accommodations by making arrangements in advance with refuge staff. Teams are free to scout the refuge on the dates, times, and in the locations permitted. Access to areas closed to the public is by foot travel only. On the day of the event, teams record all of the bird species seen or heard on the refuge during all or part of the 24-hour contest period. Highly competitive teams generally spend a short time on the Refuge and quickly leave to travel the State in search of additional species. Information on the species identified is reported to Audubon as part of the competition. Teams also submit a list of the species recorded at Great Swamp to the refuge to supplement avian monitoring data.

<u>CBC</u>: CBC teams requiring access not typically granted to the public must request a SUP before being allowed to participate in the event on the refuge. Access to areas closed to the public is by foot travel only. CBC participants not requesting special access do not require a SUP. In recent years, four teams have requested SUPs. Teams larger than 10 individuals are required to split into groups of no more than 10 to minimize disturbance. Teams typically start several hours before sunrise and finish several hours after sunset. On the day of the event, teams record all of the bird species seen or heard on the Refuge during the count period. Teams are required to submit a list of the number of birds recorded by species at Great Swamp to the refuge to supplement avian monitoring data.

<u>BS</u>: A SUP is required for participation in the BS. Participants are allowed to enter the refuge at midnight and may stay until the event ends 24-hours later. The event, however, has typically ended by 9 p.m. A 17-foot diameter circle is laid out with chalk powder in the refuge's Overlook

parking area within which participants must remain to officially record bird observations. Participants bring their own lawn chairs, binoculars, and spotting scopes and are free to leave the count circle at any time. A portable canopy is erected to provide shade and tables are set up for refreshments and information in the adjacent kiosk. A running tally of bird observations is maintained on a white board for the public's enjoyment. Since the count circle (including a buffer for safety) occupies a large portion of the parking area, additional parking has been made available in the "turnaround" northwest of the Great Brook Bridge. Visitors are allowed to observe the event during normal refuge hours. BS participants are required to submit a list of the number of birds recorded by species to the refuge to supplement avian monitoring data.

<u>OP</u>: The refuge has issued a SUP to TRT for one to three OPs each season since the event began. Group size is limited to 20 participants. TRT staff lead a small caravan of vehicles down Pleasant Plains Road after sundown in search of owls. The caravan makes several stops either along the road or in refuge parking areas to listen for owls. TRT naturalists may also attempt to "call" owls to solicit a response. TRT is required to submit a report to the refuge of the number of participants involved and the number and species of owls identified during each outing.

### (e) Why is this use being proposed?

These special birding events are all forms of wildlife observation and, as such, are priority wildlife-dependent public uses. Refuges have a proactive responsibility to provide such uses when appropriate and compatible. In 1994, a compatibility determination (CD) was completed for the WSB given the scope and unique nature of the event. The use was determined to be compatible at that time. The current CD expands this focus to include additional special birding events, some of which (BS and OP) were not occurring in 1994. Note that wildlife observation in general is addressed in a separate CD.

# **AVAILABILITY OF RESOURCES**

The resources necessary to provide and administer this use are available within the current and anticipated refuge budgets. Staff time associated with administration of this use is related to coordinating with the various permittees (NJAS, NAS, FOGS, TRT), updating SUPs every year, issuing SUPs to the various requesters and answering questions, law enforcement to ensure safety and compliance during the events, follow-up contacts to ensure required reports are submitted to the refuge, reevaluating the appropriateness and compatibility of this use every 15 years, and monitoring to ensure that the conditions and stipulations of the SUPs and CD are followed. The deputy refuge manager, Federal wildlife officer, and office automation assistant have primary responsibility for these duties which require approximately 14 days of staff time per year.

GS-12 Deputy Refuge Manager: 3 days = \$1,041.00

GL-09 Federal Wildlife Officer: 3 days = \$639.00
 GS-04 Office Automation Assistant: 8 days = \$1,003.00
 Office supplies: postage, etc. = \$200.00

Total = \$2,883.00

### ANTICIPATED IMPACTS OF THE USE

The special birding events associated with this use have been occurring annually on the refuge, in some cases, since the refuge was established, with negligible impacts. Impacts are anticipated to remain negligible in the future. Given the nature of these events, participants strive to minimize disturbance in order to maximize bird identification opportunities. All events are conducted in ways, at times, and in locations to minimize disturbance to wildlife and other refuge resources while providing outstanding opportunities for wildlife observation and environmental education and interpretation. In the case of the WSB, the impact on waterfowl has been minimal since over 90 percent of the ducks which use the refuge in spring migrate north prior to the event. In 2011, vehicular access to roads in closed areas was permanently terminated which resulted in fewer teams participating in the event on the refuge. These changes have further lessened potential impacts. The CBC is conducted on foot by groups limited to no more than 10 participants. The BS is held in a refuge parking area with a solid gravel base which minimizes any physical disturbance associated with the event. Similarly, OPs are restricted to Pleasant Plains Road and refuge parking areas which are surfaced with gravel or asphalt. In total, these events occupy the refuge for no more than 12 days (some partial) per year. Disturbance to wildlife, including species of conservation concern, has been and is expected to remain negligible.

The presence of people on refuge trails and roads can lead to displacement of animals from trails, although disturbance usually is a negligible influence on large mammal distributions and movements (Purdy et al. 1987; Boyle and Samson 1985). The effects on other forms of wildlife appear to be short-term with the exception of breeding bird communities. A study by Miller, Knight, and Miller (1998) indicates that species composition and nest predation was altered adjacent to trails in both forested and grassland habitats. It appears that species composition changes are due to the presence of humans and not the trail or roadway itself. On the other hand, nest predation does appear to be a function of the trail which allows access to mammalian nest predators (Miller, Knight, and Miller 1998). With respect to Great Swamp, we anticipate that similar impacts will occur here as well, particularly in high visitor use areas. Negative influences may be amplified during breeding seasons, especially to ground nesting birds and amphibians that may be crossing trails. Martinez-Abrain et al. (2010) conducted a systematic review of the effects of recreational activities on nesting birds of prey. They detected an overall statistically significant impact on the displacement of nests from roads and concluded that the magnitude of the displacement was likely to be biologically relevant. Siemers and Schaub (2011) found that bat foraging efficiency decreased as traffic noise increased. Disturbance to forest birds at Great

Swamp is complex and involves many factors. Important factors include the height and density of vegetation; topography; behavioral differences in species for ground nesting birds, low nesting birds, or foraging birds; and species response to human behaviors. Vegetation density and topography can obscure line of sight for birds. Some birds are more tolerant than others with respect to human proximity, while some birds are more apt to flee than others, (e.g. wood ducks).

Direct impacts on wildlife in the form of disturbance can be expected wherever humans have access to an area, and the degree may vary depending on the habitat type. In general, human presence disturbs most wildlife, which typically results in a temporary displacement without long-term effects on individuals or populations. Rochelle, Pickering, and Castley (2011) examined studies of the impacts of nature-based recreation such as hiking, wildlife viewing, cycling, and horse riding on birds. Of the 69 studies they considered, 88 percent found negative impacts including changes in bird physiology, immediate behavior, abundance, and reproductive behavior. Some species, such as wood thrush, will avoid areas frequented by people, such as developed trails and buildings. Other species, particularly highly social species such as eastern tufted titmouse, Carolina chickadee, or Carolina wren, seem unaffected or even drawn to a human presence. When visitors approach too closely to nests, they may cause the adult bird to flush exposing the eggs to weather events or predators. Calling owls during OPs may cause a temporary impact to the individuals from which a response is elicited. Owl calling, however, is infrequent (1-3 nights per year) and non-invasive and is unlikely to cause any more that a shortterm impact in the immediate surrounding area. The extent of disturbance along trails depends on a number of factors including visibility, determined by the density of vegetation through which the trail is laid. Various studies have shown that edge effect is variable and conservation design recommendations related to public use areas vary from 50 meters (164 feet) (Paton 1994) to about 90 meters (300 feet) (Robbins et al 1989; Brittingham and Temple 1983, Jones et al. 2000). Since the trails do not occur in the highest quality habitat, we anticipate that impacts will be minimal.

OPs and the BS are confined to roadways and parking areas. WSB and CBC participants are free to roam on foot throughout the refuge. The use of trails and gravel roads could lead to soil compaction, exposure of tree roots, and the modification of plant species 1 to 2 meters on either side of the trail which is a function of soil compaction, invasive species, and direct trampling of plants (Kuss 1986). The refuge will continue to use boardwalks, woodchips, erosion control, and user education to protect plant species and habitats along trails and roadways. Providing trails concentrates use to areas that can be routinely maintained to ensure a quality visitor use experience while also minimizing impacts to vegetation. The implementation of boardwalks and use of woodchips along trails has reduced impacts to vegetation and reduced soil erosion along trails. Some trampling of vegetation by special birding event participants is unavoidable. Such damage, however, is transient and inconsequential. People and vehicles can, however, be vectors for invasive plants when seeds or other propagules are moved from one area to another. Once established, invasives can out-compete native plants, thereby altering habitats and indirectly

impacting wildlife. The threat of invasive plant establishment is an ongoing issue requiring continual monitoring and, when necessary, treatment. Staff will work with permittees to prevent the spread of invasives and eradicate new infestations following an Early Detection – Rapid Response strategy.

This use will have minimal impacts to water quality because special birding events are not physically disruptive to natural resources and are either held in developed areas (BS and OP) away from waterways and bodies of water or managed to limit and disperse human impacts (WSB and CBC). Where trails are involved, the majority are set back from water. In instances where trails are adjacent to water, pollutants and sediments are unlikely to be introduced to waterways given how lightly the trails will be used. Further, given the flat topography and rich vegetative cover characteristic of most of the refuge, sedimentation is unlikely to develop.

# PUBLIC REVIEW AND COMMENT

As part of the CCP process for Great Swamp NWR, this compatibility determination underwent extensive public review during a 47-day public review and comment period on the draft CCP/EA from May 14 to June 30, 2014. We announced the public review and comment period in the Federal Register and through local media announcements. During the comment and review periods, we did not receive any comments specific to special birding events (see appendix G).

# **DETERMINATION (CHECK ONE BELOW):**

	Use is not compatible
X	Use is compatible with the following stipulations

# STIPULATIONS NECESSARY TO ENSURE COMPATIBILITY

- Special birding events are administered through SUPs issued every year. Stipulations are listed as "Special Conditions" in the SUPs.
  - o Stipulations/special conditions for all permittees are as follows:
    - The permit is not transferrable.
    - All vehicles must be parked in designated refuge lots.
    - SUP must be prominently displayed on the dash of each permittee's vehicle and a copy must also be in the possession of each team or group while on the refuge. The permit must be presented to refuge officials upon request.
    - Permittees must obey all refuge rules and regulations, including the speed limit along Pleasant Plains Road (15 mph unless otherwise posted).
    - A report listing all birds identified must be submitted to the refuge manager within two weeks of the completion of the event.

- Access to the refuge during nighttime (i.e. before sunrise and after sunset) is permitted.
- The refuge reserves the right to postpone or cancel any activity that may interfere with public safety or refuge management activities. Access to the refuge will not be permitted during the annual refuge deer hunt.
- All other refuge rules and regulations remain in force.
- Any violation of permit conditions may result in the denial of future permits.
- o Additional stipulations/special conditions for the WSB are as follows:
  - Access to the Management (i.e. closed) and Wilderness Areas is by foot travel only.
  - Individuals must notify Refuge Headquarters before each visit into the Management Area and before night visits into the Wilderness Area.
  - Participants must stay out of the fields along Pleasant Plains Road, and away from the blinds at the Wildlife Observation Center, during daytime hours.
- o Additional stipulations/special conditions for the CBC are as follows:
  - Access to the Management and Wilderness Areas is by foot travel only.
  - Groups are limited to a maximum of 10 individuals. If more than 10 individuals are on a team, the team must split into smaller groups to minimize disturbance. Should the team split up, each group must have their own copy of the SUP.
- o Additional stipulations/special conditions for the BS are as follows:
  - Access to the Management Area is prohibited.
- Additional stipulations/special conditions for the OP are as follows:
  - Permittee will provide a brief educational overview of the refuge to program participants as outlined by refuge staff and provided in the Great Swamp NWR Fact Sheet.
  - Access to the Management Area is prohibited.

### **JUSTIFICATION**

The special birding events associated with this use are forms of wildlife observation and, as such, are priority wildlife-dependent public uses. Refuges have a proactive responsibility to provide such uses when appropriate and compatible. The abundance and diversity of bird species on the refuge makes it a popular site for birding events. Renowned birders have participated in these events generating recognition and support for the refuge and the Refuge System's conservation mission. Many others have simply enjoyed the opportunity to connect with nature through these unique events. Significant funding for wildlife conservation has been raised through these events which also supports the Refuge System's conservation mission. Through these events, the

# Great Swamp National Wildlife Refuge Final Comprehensive Conservation Plan

refuge has developed stronger relationships with conservation partners. In addition, the refuge gains valuable avian data at no additional cost from experienced bird watchers. Over time, the species lists submitted from the various events have provided information useful for monitoring bird populations and updating the refuge's bird list. To date, any impacts associated with these events have been transient and negligible.

Allowing special birding events at Great Swamp NWR will not materially interfere with or detract from the fulfillment of the migratory bird, habitat protection, or wetland purposes of the refuge because the use occurs either in already developed areas (parking lots, gravel and paved roads) or is tightly managed to limit participant density and resultant impacts. The use will not materially interfere with or detract from the wilderness purpose of the refuge because the impacts are similar to those resulting from normal pubic use, do not involve any actions generally prohibited in Wilderness, and are tightly managed to minimize disturbance. The use will not materially interfere with or detract from the mission of the National Wildlife Refuge System mission because special birding events will be carefully managed to avoid anything more than localized, transient impacts or disturbance.

### **SIGNATURE:**

Refuge Manager:	Stilm Jung (Signature)	(0/1/14/ (Date)
CONCURRENC	<u>Æ:</u>	
Regional Chief:	Signature)	(O) (14 (Date)
MANDATORY	10-YEAR REEVALUATION D	DATE: 10/1/2024

# **LITERATURE CITED**

- Martinez-Abrain, A., Oro, D., Jimenez, J., Stewart, G., and Pullin, A. A systematic review of the effects of recreational activities on nesting birds of prey. Basic and Applied Ecology 2010(11):4.
- Rochelle, S., Pickering, C., and Castley, G. A review of the impacts of nature based recreation on birds. Journal of Environmental Management 2011(92):10.
- Siemers, B.M. and Schaub, A. Hunting at the highway: traffic noise reduces foraging efficiency in acoustic predators. Proceedings of the Royal Society B-Biological Sciences 2011:278(1712).

Great Swamp National Wildlife Refuge Final Comprehensive Conservation Plan

#### FINDING OF APPROPRIATENESS OF A REFUGE USE

Refuge Name: Great Swamp National Wildlife Refuge		
Use: Alternate Forms of Transportation		
This form is not required for wildlife-dependent recreational uses, take regulated by the State, of described in a refuge CCP or step-down management plan approved after October 9, 1997.	r uses al	ready
Decision Criteria:	YES	NO
(a) Do we have jurisdiction over the use?	1	
(b) Does the use comply with applicable laws and regulations (Federal, State, tribal, and local)?	<b>√</b>	
(c) Is the use consistent with applicable Executive orders and Department and Service policies?	<b>√</b>	
(d) Is the use consistent with public safety?	<b>√</b>	
(e) Is the use consistent with goals and objectives in an approved management plan or other document?	<b>✓</b>	
(f) Has an earlier documented analysis not denied the use or is this the first time the use has been proposed?	<b>√</b>	
(g) Is the use manageable within available budget and staff?	<b>V</b>	
(h) Will this be manageable in the future within existing resources?	<b>V</b>	
(i) Does the use contribute to the public's understanding and appreciation of the refuge's natural or cultural resources, or is the use beneficial to the refuge's natural or cultural resources?	<b>✓</b>	
(j) Can the use be accommodated without impairing existing wildlife-dependent recreational uses or reducing the potential to provide quality (see section 1.6D, 603 FW 1, for description), compatible, wildlife-dependent recreation into the future?	<b>✓</b>	
Where we do not have jurisdiction over the use ("no" to (a)), there is no need to evaluate it furth control the use. Uses that are illegal, inconsistent with existing policy, or unsafe ("no" to (b), (c) found appropriate. If the answer is "no" to any of the other questions above, we will generally remainded to the control of the other questions.	or (d)) n	nay not be
If indicated, the refuge manager has consulted with State fish and wildlife agencies. Yes V	No	
When the refuge manager finds the use appropriate based on sound professional judgment, the must justify the use in writing on an attached sheet and obtain the refuge supervisor's concurred.		manager
Based on an overall assessment of these factors, my summary conclusion is that the proposed	use is:	
Not Appropriate Appropriate	<u> </u>	
Refuge Manager: Date: 10/1/19		
If found to be Not Appropriate, the refuge supervisor does not need to sign concurrence if the	use is a	new use.
If an existing use is found Not Appropriate outside the CCP process, the refuge supervisor mu	ist sign o	oncurrence
If found to be Appropriate, the refuge supervisor must sign concurrence.	1.	
Refuge Supervisor: Grada Waylor Date: 16/1	114	
A compatibility determination is required before the use may be allowed.		rm 3-2319 2/06

# JUSTIFICATION FOR A FINDING OF APPROPRIATENESS OF A REFUGE USE

Refuge Name: Great Swamp National Wildlife Refuge

**Use:** Alternate Forms of Transportation

#### **NARRATIVE:**

The proposed uses are biking and horseback riding. Although these uses are not priority public uses, they do support wildlife observation, which is a priority public use. These uses may provide opportunities for visitors to observe and learn about wildlife, habitats, and refuge lands firsthand and at their own pace in an unstructured environment. These uses may also enhance the public's appreciation for wildlife conservation and land protection. It is anticipated that participation in these uses will produce a more informed public, with an enhanced stewardship ethic and enhanced support and advocacy for the U.S. Fish and Wildlife Service (Service) and natural resources as a whole.

These uses are low impact and low cost. The area where these uses are allowed on the refuge is Pleasant Plains Road, which is used to access a number of public use areas, including the Helen C. Fenske Visitor Center, and the refuge administrative offices.

These uses are consistent with the goals and objectives in the comprehensive conservation plan, particularly goal four, which provides opportunities for visitors of all ages and abilities to enjoy wildlife-dependent recreation, appreciate the cultural and natural resources of Great Swamp National Wildlife Refuge, and increase understanding and support of the refuge's mission. The uses will provide wholesome, safe outdoor recreation in a scenic setting. In addition, these uses promote Let's Go Outside, Connecting People with Nature, and other health-related initiatives that the Service supports.

# **COMPATIBILITY DETERMINATION**

# Use:

Alternate forms of transportation on Pleasant Plains Road.

## **REFUGE NAME**

Great Swamp National Wildlife Refuge

### DATE ESTABLISHED

1960

# **ESTABLISHING AND ACQUISITION AUTHORITY**

Great Swamp National Wildlife Refuge (NWR, refuge) was established primarily under the authorities of the Migratory Bird Treaty Act of 1918 (16 U.S.C. 703-711, 40 Stat. 755) and the Migratory Bird Conservation Act of 1929 (16 U.S.C. 715-715r, 45 Stat. 1222), as amended, by transfer of approximately 2,900 acres of land donated to the Federal Government by the Great Swamp Committee of the North American Wildlife Foundation.

# **REFUGE PURPOSES**

Based upon land acquisition documents and authorities, refuge purposes were identified as follows:

- "...for use as an inviolate sanctuary, or for any other management purpose, for migratory birds." (Migratory Bird Conservation Act of 1929; 16 U.S.C. 715d)
- "...suitable for (1) incidental fish and wildlife-oriented recreational development, (2) the protection of natural resources, (3) the conservation of endangered species or threatened species ..." (Refuge Recreation Act; 16 U.S.C. 460k-1) "the Secretary...may accept and use...real...property. Such acceptance may be accomplished under the terms and conditions of restrictive covenants imposed by donors..." (Refuge Recreation Act; 16 U.S.C. 460k-2, as amended)
- "...for the conservation of the wetlands of the Nation in order to maintain the public benefits they provide and to help fulfill international obligations contained in various migratory bird treaties and conventions ..." (Emergency Wetlands Resources Act of 1986; 16 U.S.C. 3901(b)); and,
- "... to conserve (A) fish or wildlife which are listed as endangered species or threatened species ... or (B) plants ..." (Endangered Species Act of 1973; 16 U.S.C. 1534).

"...to secure for the American people of present and future generations the benefits of an enduring resource of wilderness... wilderness areas ... shall be administered for the use and enjoyment of the American people in such manner as will leave them unimpaired for future use and enjoyment as wilderness, and so as to provide for the protection of these areas, the preservation of their wilderness character, and for the gathering and dissemination of information regarding their use and enjoyment as wilderness: ..."

(Wilderness Act of 1964; Public Law 88-577; 16 U.S.C. 1131-1136)

## NATIONAL WILDLIFE REFUGE SYSTEM MISSION

The Mission of the National Wildlife Refuge System (Refuge System) is to administer a national network of lands and waters for the conservation, management, and where appropriate, restoration of the fish, wildlife, and plant resources and their habitats within the United States for the benefit of present and future generations of Americans (National Wildlife Refuge System Improvement Act; 16 U.S.C. 668dd(a)(2)).

# **Description of Use:**

### (a) What is the use? Is the use a priority public use?

The use is alternate forms of transportation to provide access to and facilitate priority uses on the Great Swamp NWR. Alternate forms of transportation is defined as horseback riding and bicycling. Alternate forms of travel is not a priority public use of Refuge System under the National Wildlife Refuge System Administration Act of 1966 (16 U.S.C. 668dd-668ee), as amended by the National Wildlife Refuge System Improvement Act of 1997 (Public Law 105-57). They facilitate priority public uses such as, wildlife observation and photography, environmental education and interpretation.

#### (b) Where would the use be conducted?

Horseback riding and bicycling are permitted only on the 2.5 mile section of Pleasant Plains Road that is owned and controlled by the refuge. This road is 1.7 miles of gravel with a .8 section of pavement, open to refuge visitors for wildlife observation and photography and has a regulated speed limit of 15 to 25 miles per hour. Other connecting roads in the area are not controlled by the refuge or covered by this Compatibility Determination. These uses are restricted to the road surface and are not allowed on any adjacent sensitive areas or management roads.

#### (c) When would the use be conducted?

Alternate forms of transportation would be allowed throughout the entire year, during the refuge's normal open hours. The refuge is open daily sunrise to sunset. Exceptions would occur during the refuge deer firearm hunt and under the auspices of Special Use Permits.

#### (d) How would the use be conducted?

Alternate forms of transportation are currently allowed on the refuge to facilitate priority public uses. Visitors using alternate modes of transportation typically would enter the refuge at public entry points and use refuge parking areas as needed.

To accommodate other users and promote a wildlife watching experience, pedestrian group size larger than 10 should coordinate with the refuge office and/or visitor services staff. Individuals biking will be

allowed to enter the refuge portion of Pleasant Plains Road from the south end of the road and the north end of the road. Bicycling on Pleasant Plains Road during daylight hours is restricted to the road surface only.

Horseback travel to facilitate wildlife observation involves observing natural landscape features from horseback. Horseback travel for such purposes is done at a walking gait. Riding commonly occurs in groups with an average group size of 2-4 riders but a single rider is not unusual. Travel is limited to the 2.5 mile section of Pleasant Plains Road with mostly gravel surfaces and where the road width can accommodate the safe passage of other users. Pleasant Plains Road is open to refuge visitors and considered as a wildlife tour route where other legitimate alternate modes of transportation i.e. auto, motorcycle, bicycle, foot, etc. are permitted without discrimination. Overall traffic volumes are low on this road. The road also has sufficient viewing distance from horseback riders to timely detect the approach of other users and maneuver to accommodate them. Riders will remain with horses at all times on the refuge. To promote safety with other users and encourage a nature viewing experience, group size would be limited to a maximum of 5 riders. Riders would enter the refuge at the public entry points at the north or south end of Pleasant Plains Road. Riders would share roads and travel single file to accommodate other users. Horseback travel on the refuge is currently minimal. A refuge officer will routinely monitor rider numbers seen during patrols, user interactions, and potential safety concerns. This use will be conducted in accordance with the stipulations necessary to ensure compatibility.

#### (e) Why is the use being proposed?

Alternate modes of travel are a fundamental method for the public to access the refuge. Pleasant Plains Road provides the public with an opportunity to view the diversity of habitats and wildlife that characterize the refuge and to access the refuge headquarters, visitor center, and public access areas without significant environmental consequences at current levels of use.

Bicycling on Pleasant Plains Road is permitted because this section of roads is open to the public and considered as a wildlife tour route. Overall traffic volumes are low on this section of road.

Horseback travel on the refuge would provide an increased opportunity for the public to participate in priority public uses. This has been a traditional use on Pleasant Plains Road. Current levels of use are minimal and with the prescriptions necessary to ensure compatibility, the sharing of designated roads with other users and alternate modes of transportation, is unlikely to be a safety risk. At current levels of use and riding restricted to Pleasant Plains Road which has a pavement, and a hard modified surface, horseback travel would cause minimal surface disturbance

# **Availability of Resources:**

Refuge roads and trails are routinely patrolled by refuge officers, regularly traveled by refuge personnel and volunteers, and several refuge employees also live in government quarters on the refuge. This presence will help monitor, administer and enforce these activities and restrictions on alternate modes of transportation.

Since these uses are occurring on Pleasant Plains Road, which is open to the public for access to the refuge headquarters, visitor center, and public use parking lots, there will be no additional costs associated with allowing these uses.

Based on existing refuge expenditures for managing visitor use, funding is adequate to ensure compatibility at the current level of use and to administer and manage the subject use.

# **Anticipated Impacts of Use:**

Natural resource management is a key purpose and responsibility for all refuges. Refuge staff must determine how to accommodate visitor use while protecting sensitive natural resources. Regional staff can promote alternate transportation as a means of reducing negative impacts on resources. They can also promote both the visitor experience and interpretation benefits that come from using alternative transportation. (Mast, 2012 RATE Report).

Benefits of alternate forms of transportation such as horseback riding and bicycling can include but are not limited to; reduce the Service's overall carbon footprint, reduce the use of carbon-based fuels, enhance accessibility, and reduce the volume of air pollutants emanated from vehicles.

Spatial and temporal restrictions will minimize recreational impacts on wildlife in wild lands (Knight & Cole 1991). Minimizing negative impacts is most effective when alternate travel is confined to trail corridors and select trails as well as time restrictions. More specifically, because Pleasant Plains Road and refuge parking areas are gravel or paved they have limited habitat value and the potential impacts to wildlife are minimized.

Horseback and bicycle forms of alternate transportation will have minimal negative impacts on the hydrology, plants, or soils due to the restricted nature of this use. Pleasant Plains Road is the only area that this use will be permitted. The number of horseback riders over the last 5 years has been minimal if any (verbal communication with Refuge Manager Koch). The road is devoid of vegetation and part has a hard packed graded surface while part is pavement. Based on current levels of use it is anticipated that no significant increase in invasive plant species introduced by manure will occur as a result of this use. This section of road is also routinely traveled by refuge staff that monitors and responds to invasive plants. Further, refuge staff in concert with volunteers has formed an "Early Detection-Rapid Response Team" to identify and control invasive(s). Impacts on wildlife will be minimal since the road is not close enough to wildlife concentration areas. Short-term disturbance may occur to wildlife directly adjacent to the road. It is anticipated that horse and bike use of these routes will not cause any direct or indirect impacts to threatened or endangered species. The road is not habitat for bog turtles nor is it adjacent to known bog turtle areas. The timing of the uses will be such that disturbance to bats, including Indiana bats, will be unlikely. Routes for both are on existing Pleasant Plains Road. No new habitat disturbance will occur outside of this route. User conflicts are unlikely to occur due to the low number of users in the area; however the use should be monitored to adjust management strategies to any significant increase in use. Continuing alternate forms of transportation on these routes is not likely to cause any significant impacts to plants or plant communities.

The refuge staff will closely monitor pedestrian and alternate modes of travel on the refuge for user conflicts, resource impacts, dramatic increase in visitation, and safety issues. It will be incumbent on the refuge management to adjust management strategies to ensure proper stewardship of refuge resources while providing quality and safe wildlife dependent experiences for its visitors.

# **Public Review and Comment:**

As part of the CCP process for Great Swamp NWR, this compatibility determination underwent extensive public review during a 47-day public review and comment period on the draft CCP/EA from May 14 to June 30, 2014. We announced the public review and comment period in the Federal Register and through local media announcements. During the comment and review periods, we received several comments on bicycling and horseback riding (see appendix I). None of these comments resulted in changes to this compatibility determination.

$\mathbf{D}$	<u>et</u>	<u>term</u>	<u>inat</u>	<u>ion</u>	(c	hec	K	one	be.	<u>low</u>	<u>):</u>

	Use is not compatible
X	Use is Compatible

# **Stipulations Necessary to Ensure Compatibility:**

- Restricted to 2.5 mile section of Pleasant Plains Road and only during daylight hours.
- Horseback riders limited to 5 riders maximum per group
- Horseback riders travel in single file, horses not tied to trees and must be accompanied by riders at all times.
- NO access to refuge during firearm deer hunt.

# **Justification:**

By allowing these uses in the manner described, physical impacts to vegetation, soils, hydrology, wetland communities, and ecological integrity of Great Swamp NWR will be minimized. Hydrologic and soil impacts were generally inherited with refuge lands and are being remediated through routine maintenance operations. These uses will not affect the refuge's ability to restore impacted lands nor will they materially increase sedimentation, erosion or hydrologic impacts on refuge lands.

These uses will be allowed adjacent to the most common habitat type, and disturbance will be limited and manageable. For this reason disturbance effects will not prevent the refuge from fulfilling the purposes of the Fish and Wildlife Act (1956) or the mission of the Refuge System for conserving, managing, restoring, and protecting wildlife resources. Through these measures the refuge still fulfills its obligations to ensure the biological integrity of the refuge's wildlife, plant and habitat resources.

Two Federal-listed species occur on the refuge, the endangered Indiana bat and the threatened bog turtle. These uses will not have an effect on threatened or endangered species. Neither Pleasant Plains Road nor adjacent habitat is habitat for bog turtles there are also no known bog turtles present in this area. There will be no impacts to the bog turtle with these uses. Indiana bats are known to forage and roost throughout the Wilderness and Management Areas during the summer maternity period (Kitchell 2008). Bats arrive in April and remain on the refuge into October, after which they migrate to winter hibernacula (USFWS 2007). Alternate forms of transportation will not have an impact on the Indiana Bat as it nocturnal and will be roosted during the day. The refuge is open sunrise to sunset when the bats are not active therefore these uses will not affect their foraging activities.

These uses will not be allowed in the Wilderness area, so the uses will not materially interfere with or detract from the Wilderness purpose.

For the reasons discussed above, these uses will not affect the refuge's ability to conserve wetlands or protect, manage, and restore the wildlife and plant resources, as mandated through the Emergency Wetlands Resources Act (1986) and the Fish and Wildlife Act (1956), or the mission of the Refuge System. Based on this information, we have determined that horseback riding and bicycling as alternative forms of transportation as described in this CD will not materially interfere with or detract from the mission of the Refuge System or the purposes for which the refuge was established. This use has been determined to be compatible provided the stipulations necessary to ensure compatibility are implemented. Under such conditions, the use is not expected to materially interfere with or detract from the mission of the Refuge System nor diminish the purpose for which the refuge was established, will not pose significant adverse effects on refuge resources, will not interfere with public use of the refuge, nor cause an undue administrative burden.

### **SIGNATURE:**

Refuge Manager:	Sturn Dany	10/1/14
CONCUDERNO	(Signature)	(Date)
CONCURRENCI		
Regional Chief:	(Signature)	10/1/14 (Date)
MANDATORY 1	5-VEAR REEVALUATION D	ATE: (8/1/2019

# **Literature Cited:**

Beal, C.M., and P. Monaghan. 2004. Human Disturbance: people as predation-free predators? Journal of Applied Ecology 41:335-343

Gabrielson, G.W. and E.N. Smith. 1995. Physiological responses of wildlife to disturbance. Pages 95-107 in R. L. Knight and K. J. Gutzwiller, ed. Wildlife and Recreationists: coexistence through management and research. Island Press, Washington, D.C. 372pp.

Keller, V. 1991. Effects of human disturbance on eider ducklings *Somateria mollissima* in an estuarine habitat in Scotland. Biological Conservation 58:213-228.

Kitchell, M. 2008. Roost Selection and landscape movements of females Indiana bats at the Great Swamp National Wildlife Refuge, New Jersey. Thesis. William Paterson University, Wayne, NJ.

USFWS, RATE Report Region 5 May 2012, Prepared by the US DOT John A. Volpe National Transportation Systems center, Anna Biton and Haley Peckett

USFWS. 2007. Indiana bat (*Myotis sodal*) draft recovery plan: First Revision. Department of the Interior, USFWS, Great Lakes-Big River Region – Region 3 Fort Snelling, MN

Yalden, P.E., and D. Yalden. 1990. Recreational disturbance of breeding golden plovers (*Pluvialis apricarius*). Biological Conservation 51:243-262.

Great Swamp National Wildlife Refuge Final Comprehensive Conservation Plan

#### FINDING OF APPROPRIATENESS OF A REFUGE USE

Refuge Name: Great Swamp National Wildlife Refuge

Use: Snowshoeing and Cross Country Skiing		
This form is not required for wildlife-dependent recreational uses, take regulated by the State, described in a refuge CCP or step-down management plan approved after October 9, 1997.	or uses ali	ready
Decision Criteria:	YES	NO
(a) Do we have jurisdiction over the use?	1	
(b) Does the use comply with applicable laws and regulations (Federal, State, tribal, and local)?	<b>✓</b>	
(c) Is the use consistent with applicable Executive orders and Department and Service policies?	<b>√</b>	
(d) Is the use consistent with public safety?	<b>√</b>	
(e) Is the use consistent with goals and objectives in an approved management plan or other document?	<b>✓</b>	
(f) Has an earlier documented analysis not denied the use or is this the first time the use has been proposed?	<b>√</b>	
(g) Is the use manageable within available budget and staff?	<b>√</b>	
(h) Will this be manageable in the future within existing resources?	<b>√</b>	
(i) Does the use contribute to the public's understanding and appreciation of the refuge's natural or cultural resources, or is the use beneficial to the refuge's natural or cultural resources?	<b>✓</b>	
(j) Can the use be accommodated without impairing existing wildlife-dependent recreational uses or reducing the potential to provide quality (see section 1.6D, 603 FW 1, for description), compatible, wildlife-dependent recreation into the future?	<b>√</b>	
Where we do not have jurisdiction over the use ("no" to (a)), there is no need to evaluate it furt control the use. Uses that are illegal, inconsistent with existing policy, or unsafe ("no" to (b), (c) found appropriate. If the answer is "no" to any of the other questions above, we will generally	, or (d)) m not allow t	nay not be
If indicated, the refuge manager has consulted with State fish and wildlife agencies. Yes <u>V</u>	No _	
When the refuge manager finds the use appropriate based on sound professional judgment, th must justify the use in writing on an attached sheet and obtain the refuge supervisor's concurre		manager
Based on an overall assessment of these factors, my summary conclusion is that the proposed	l use is:	
Not Appropriate Appropriate	<b>√</b>	
Refuge Manager: Date: 10/1	14	
If found to be Not Appropriate, the refuge supervisor does not need to sign concurrence if the	use is a	new use.
If an existing use is found Not Appropriate outside the CCP process, the refuge supervisor m	ust sign c	oncurrenc
If found to be Appropriate, the refuge supervisor must sign concurrence.	t i	
Refuge Supervisor: Yellan W Juffer Date: 10	1/14	-tall
A compatibility determination is required before the use may be allowed.		rm 3-231

# JUSTIFICATION FOR A FINDING OF APPROPRIATENESS OF A REFUGE USE

Refuge Name: Great Swamp National Wildlife Refuge

Use: Snowshoeing and Cross-country Skiing

#### **NARRATIVE:**

The proposed uses are snowshoeing and cross-country skiing. Although these uses are not priority public uses, they do support wildlife observation, which is a priority public use. These uses may provide opportunities for visitors to observe and learn about wildlife, habitats, and refuge lands firsthand and at their own pace in an unstructured environment. These uses may also enhance the public's appreciation for wildlife conservation and land protection. It is anticipated that participation in these uses will produce a more informed public, with an enhanced stewardship ethic and enhanced support and advocacy for the U.S. fish and Wildlife Service (Service) and natural resources as a whole.

These uses are low impact and low cost. The uses would be limited to those times when there is enough snow on the ground. There have been no documented complaints or conflicts between users of multiple activities.

These uses will not have an effect on threatened or endangered species. The bog turtle is in hibernation and not active during the winter months. It would be unlikely for a visitor to discover a hibernation turtle under snow and ground water-washed root systems of woody plants. The endangered Indiana bat is in hibernation and not present on the refuge during the winter mounts therefore these uses will not affect any of their activities.

These uses are consistent with the goals and objectives in the comprehensive conservation plan, particularly goal four, which is to provide opportunities for visitors of all ages and abilities to enjoy wildlife-dependent recreation, appreciate the cultural and natural resources of Great Swamp National Wildlife Refuge, and increase their understanding and support of the refuge's mission. The uses will provide wholesome, safe outdoor recreation in a scenic setting. The hope is that those who come strictly for recreational enjoyment will be enticed to participate in the more educational and wildlife dependent facets of public use programs on the refuge. In addition, these uses promote Let's Go Outside, Connecting People with Nature, and other health-related initiatives that the Service supports.

# **COMPATIBILITY DETERMINATION**

### Use:

Snowshoeing and Cross-country skiing

### **REFUGE NAME**

Great Swamp National Wildlife Refuge

### DATE ESTABLISHED

1960

# **ESTABLISHING AND ACQUISITION AUTHORITY**

Great Swamp National Wildlife Refuge (NWR, refuge) was established primarily under the authorities of the Migratory Bird Treaty Act of 1918 (16 U.S.C. 703-711, 40 Stat. 755) and the Migratory Bird Conservation Act of 1929 (16 U.S.C. 715-715r, 45 Stat. 1222), as amended, by transfer of approximately 2,900 acres of land donated to the Federal Government by the Great Swamp Committee of the North American Wildlife Foundation.

# **REFUGE PURPOSES**

### Based upon land acquisition documents and authorities, refuge purposes were identified as follows:

- "...for use as an inviolate sanctuary, or for any other management purpose, for migratory birds." (Migratory Bird Conservation Act of 1929; 16 U.S.C. 715d)
- "...suitable for (1) incidental fish and wildlife-oriented recreational development, (2) the protection of natural resources, (3) the conservation of endangered species or threatened species ..." (Refuge Recreation Act; 16 U.S.C. 460k-1) "the Secretary ...may accept and use ...real ...property. Such acceptance may be accomplished under the terms and conditions of restrictive covenants imposed by donors ..." (Refuge Recreation Act; 16 U.S.C. 460k-2, as amended)
- "...for the conservation of the wetlands of the Nation in order to maintain the public benefits they provide and to help fulfill international obligations contained in various migratory bird treaties and conventions ..." (Emergency Wetlands Resources Act of 1986; 16 U.S.C. 3901(b)); and,
- "... to conserve (A) fish or wildlife which are listed as endangered species or threatened species .... or (B) plants ..." (Endangered Species Act of 1973; 16 U.S.C. 1534)

"...to secure for the American people of present and future generations the benefits of an enduring resource of wilderness... wilderness areas ... shall be administered for the use and enjoyment of the American people in such manner as will leave them unimpaired for future use and enjoyment as wilderness, and so as to provide for the protection of these areas, the preservation of their wilderness character, and for the gathering and dissemination of information regarding their use and enjoyment as wilderness: ..."

(Wilderness Act of 1964; Public Law 88-577; 16 U.S.C. 1131-1136)

## NATIONAL WILDLIFE REFUGE SYSTEM MISSION

The Mission of the National Wildlife Refuge System (Refuge System) is to administer a national network of lands and waters for the conservation, management, and where appropriate, restoration of the fish, wildlife, and plant resources and their habitats within the United States for the benefit of present and future generations of Americans (National Wildlife Refuge System Improvement Act; 16 U.S.C. 668dd(a)(2)).

# **Description of Use:**

### (a) What is the use? Is the use a priority public use?

The uses are snowshoeing and cross country skiing in the Wilderness Area. Just as with other uses of the Wilderness Area, these uses will be allowed on and off designated trails. While these uses are not priority public uses of the Refuge System under the National Wildlife Refuge System Administration Act of 1966 (16 U.S.C. 668dd-668ee), as amended by the National Wildlife Refuge System Improvement Act of 1997 (Public Law 105-57), they facilitate visitor participation in priority public uses.

#### (b) Where would the use be conducted?

Throughout the 3,660-acre Wilderness Area hiking, cross country skiing and snowshoeing are permitted. There are designated trails in the wilderness area covering a total of 8.5 miles.

#### Wilderness area Trails

Ivory	0.8 miles
Yellow	0.9 miles
Blue	2.4 miles
Red	0.5 miles
Orange	1.6 miles
Silver	0.4 miles
Green	0.7 miles
Beige	0.5 miles
White	0.7 miles

### (c) When would the use be conducted?

These uses occur in the winter when there is sufficient snow to allow the activities and when the refuge is open to the public. Most cross-country skiing and snowshoeing occur December through February. Currently the refuge is open daily from one half-hour before sunrise until one half-hour after sunset.

#### (d) How would the use be conducted?

Visitors on cross-country skis and snowshoes depart from refuge roads or parking areas and are authorized to use the Wilderness Area. Parking lots and kiosks have been constructed at the trailheads of refuge trails to help orient visitors.

#### (e) Why is the use being proposed?

While cross-country skiing and snowshoeing are not priority public uses, they provide opportunities for visitors to observe and learn about the Refuge System, Great Swamp NWR, and wildlife and habitats firsthand. Often visitors skiing and snowshoeing on the refuge engage in priority public uses such as wildlife observation and photography. Although much of the bird life is gone for the season and many mammal species are dormant or active only at night, this activity does help provide opportunities for wildlife observation. Winter species such as chickadees, nuthatches, and tufted titmouse are commonly observed. Mammal tracks are used to interpret the area's wildlife populations during the winter months. This exposure may lead to a better understanding of, and interest in, natural ecosystems, the importance of national wildlife refuges, and the role of the Service in protecting and restoring natural resources.

### **Availability of Resources:**

Refuge roads and trails are routinely patrolled by refuge officers, regularly traveled by refuge personnel and volunteers, and several refuge employees also live in government quarters on the refuge. This presence will help monitor, administer and enforce these activities and restrictions on alternate modes of transportation.

With the administration of pedestrian /alternate travel on the refuge is estimated below:

Providing information to the public and administration needs

Resource impacts/monitoring, maintaining and updating of interp. Signs, and maint. of boundary signs.

Maintenance needs of Wilderness parking lots and trails.

Based on existing refuge expenditures for managing visitor use, funding is adequate to ensure compatibility at the current level of use and to administer and manage the subject use.

# **Anticipated Impacts of Use:**

In general, negative effects on habitat and wildlife associated with these activities are minimal. Most wildlife species are less active during winter months, sensitive migratory birds have largely left the refuge, and it is not breeding season for any of the wildlife that may be present. The refuge does not groom or maintain trails in the winter. Cross-country skiing and snowshoeing are limited to winter and require sufficient snow cover to allow access. Surface water and soil may be frozen for at least a portion of this time, most vegetation is dormant, and sensitive habitat will largely be protected by a surface layer of snow. In addition, skis and snowshoes are designed to distribute weight, decreasing potential for eroding soils near waterways. Skiing and snowshoeing are limited to established roads and trails, and no recreational snowmobiles are allowed. Following are more specific descriptions of potential impacts associated with cross-country skiing and snowshoeing.

**Effects on Hydrology and Water Quality:** Visitor use has minimal potential to contaminate the Passaic River and its tributaries through soil sedimentation into streams caused by skiing and snowshoeing. There may also be runoff of petroleum products from parking lots.

The refuge minimizes adverse effects on water resources in a variety of ways. Refuge staff routinely monitors roads and trails for damage and remediates problem areas as needed. The refuge also conducts public outreach efforts to notify visitors of proper precautions, including carrying out all trash. This helps minimize risks associated with visitor use on the refuge. Visitors are also encouraged to limit group size to less than 10 people, and groups of more than 10 are asked to check in at the refuge office. Because of these efforts, combined with the seasonal limitations, trail restrictions, and stipulations listed in this document, impacts to water resources are expected to be minimal.

Effects on Vegetation: Short-term effects consist of the deterioration of plant material, whereas long-term effects of trampling include direct and indirect effects on vegetation and soils like diminishing soil porosity, aeration, and nutrient availability through soil compaction (Kuss 1986, Roovers et al. 2004). Compaction of soils thus limits the ability of plants, particularly rare and sensitive species, to re-vegetate affected areas (Hammitt and Cole 1998). Kuss (1986) found plant species adapted to wet or moist habitats are the most sensitive and increased moisture content reduces the ability of the soil to support recreational traffic.

Overall effects on vegetation are expected to be minimal. As mentioned previously, skiing and snowshoeing are limited to winter and require sufficient snow cover to allow access. Vegetation is largely dormant during the winter and will largely be protected by a surface layer of snow. In addition, skis and snowshoes are designed to distribute weight, decreasing potential for compacting or eroding soils and trampling vegetation. The Wilderness Area and trails do not have any known occurrences of rare plant species on their surface that would be impacted by these uses.

Effects on Soils: Soils can be compacted and eroded as a result of continued use of roads and trails. Overall effects on soils are expected to be minimal. Skiing and snowshoeing are limited to winter and require sufficient snow cover to allow access. The soil surface will likely be frozen for some of the season, making it much less vulnerable to compaction or erosion. When these activities are occurring, soils also will largely be protected by a surface layer of snow. In addition, skis and snow shoes are designed to distribute weight, decreasing potential for compacting or eroding soils. Over the long-term, the risk of erosion and sedimentation problems that might affect soils in these habitats would increase with increased visitor use and trail use. However, given the time of year, locations, and methods used, increased levels of skiing and snowshoeing are not expected to significantly affect soils on the refuge.

**Effects on Wildlife:** Short-term and long-term adverse impacts would be expected for wildlife populations in relation to increasing trail miles and visitor use. Disturbances will vary by wildlife species involved and the type, level, frequency, duration and the time of year activities occur. Beale and Monaghan (2004) found that adverse effects to wildlife increase as number of users increase. The study found that an animal's response to one visitor walking down a trail is entirely different than its response to a group of users walking down a trail.

During winter months when the ground is frozen, erosive potential of soils are reduced and impacts of cross-country skiing snowshoeing on erosion and sedimentation of aquatic habitats would be minimal.

The use of trails in the winter for cross-country skiing and snowshoeing have similar wildlife disturbance effects as those which occur through pedestrian travel on these trails during the other seasons. One of the primary differences is that many migratory birds are not present and most resident species are not breeding or raising young during the time of year when cross-country skiing and snowshoeing occur. Additionally, many mammal species are less active during winter months. The most commonly-observed wildlife in the winter is chickadees, nuthatches, and ravens. Winter conditions cause increased stress through extreme weather conditions and food availability (Hammit and Cole 1998). Both bird and mammal species which are present and active this time of year can be even more negatively affected from the same level of disturbance because of the added environmental stressors of severe weather and food shortages.

We will take all necessary measures to mitigate any negative effects on wildlife associated with skiing and snowshoeing. We will evaluate the Wilderness Area periodically to assess potential negative effects. If evidence of unacceptable adverse effects is observed, we will curtail or discontinue activities as needed. We will post and enforce refuge regulations, and establish, post, and enforce closed areas as needed. However, negative effects on wildlife are expected to be minimal. As discussed previously, cross-country skiing and snowshoeing are limited to winter months and require sufficient snow levels to allow access.

The refuge also recognizes that large group sizes may amplify negative effects to wildlife. Therefore, groups larger than 10 are required to notify the refuge prior to visiting to determine if a Special Use Permit will be needed. Requiring large groups to contact the refuge prior to visiting will enable the refuge to understand which trails are preferred by large groups, and to monitor any potential excessive wildlife disturbance created by large groups. Having the ability to monitor these kinds of disturbances will enable the refuge to mitigate impacts associated with large groups, Examples of mitigation may include directing large groups to less sensitive habitats during breeding seasons or assigning refuge staff to lead or meet with the group while on refuge lands. Limiting group size will also increase the quality of the experience and decrease the potential of conflicting with other users' experience.

Effects on Threatened and Endangered Species: There are two federally listed species known to occur on the refuge the Indiana bat and bog turtle. Indiana bats (*Myotis sodalis*), listed as endangered, is known to use the refuge's forested areas for summer foraging and roosting. It is possible that they have a summer maternity colony on refuge lands as well, but this has not been documented. Disturbance to the Indiana bat is unlikely as the bat is not known to be present on the refuge during the winter month for hibernation. The refuge also provides habitat for the bog turtle. A small population occurs in a few acres of emergent wetland habitat that is closed to the public. Additionally, several wetlands associated with seeps that historically have supported bog turtles are scattered throughout the refuge; in the recent past, single occurrences of the species have been documented in two of these areas. In general, these activities should not affect the Bog Turtle as these activities take place during the winter when the Bog Turtle have entered their hibernacula (e.g., ground water-washed root systems of woody plants).

The refuge staff will closely monitor pedestrian and alternate modes of travel on the refuge for user conflicts, resource impacts, dramatic increase in visitation, and safety issues. It will be incumbent on the refuge management to adjust management strategies to ensure proper stewardship of refuge resources while providing quality and safe wildlife dependent experiences for its visitors.

# **Public Review and Comment:**

As part of the CCP process for Great Swamp NWR, this compatibility determination underwent extensive public review during a 47-day public review and comment period on the draft CCP/EA from May 14 to June 30, 2014. We announced the public review and comment period in the Federal Register and through local media announcements. During the comment and review periods, we did not receive any comments on cross country skiing or snowshoeing (see appendix G).

<b>Determination (check one below):</b>		
	Use is not compatible	
<u>X</u>	Use is Compatible	

# **Stipulations Necessary to Ensure Compatibility:**

These activities are allowed in the Wilderness Area.

Information about allowable uses and refuge regulations are available at Refuge Headquarters or the Visitor Center.

Minimum of 2 inches of snow.

Groups of 10 or larger must check in at Refuge Headquarters.

# **Justification:**

By allowing these uses in the manner described, physical impacts to vegetation, soils, hydrology, wetland communities and ecological integrity of Great Swamp will be minimized. Through proper trail maintenance these impacts will be further reduced. Hydrologic and soil impacts were generally inherited with refuge lands and are being remediated through routine maintenance operations. These uses will not affect the refuge's ability to restore impacted lands nor will they materially increase sedimentation, erosion or hydrologic impacts on refuge lands.

By limiting the uses to the Wilderness Area and within the most common habitat type, disturbance will be limited and manageable. For this reason disturbance effects will not prevent the refuge from fulfilling the purposes of the Fish and Wildlife Act (1956) or the mission of the Refuge System for conserving, managing, restoring, and protecting wildlife resources. Through these measures the refuge still fulfills its obligations to ensure the biological integrity of the refuge's wildlife, plant, and habitat resources.

These uses will not have an effect on threatened or endangered species. No public use trails are open on lands which are occupied by threatened bog turtle. The bog turtle is in hibernation and not active during the winter months. It would be unlikely for a visitor to discover a hibernation turtle under snow and

ground water-washed root systems of woody plants. The endangered Indiana bat is in hibernation and not present on the refuge during the winter mounts therefore these uses will not affect any of their activities.

For the reasons discussed above, these uses will not affect the refuge's ability to conserve wetlands or protect, manage, and restore the wildlife and plant resources, as mandated through the Emergency Wetlands Resources Act (1986) and the Fish and Wildlife Act (1956), or the mission of the Refuge System. Based on this information, we have determined that environmental education and interpretation and wildlife observation and photography will not materially interfere with or detract from the mission of the Refuge System or the purposes for which the refuge was established. This use has been determined to be compatible provided the stipulations necessary to ensure compatibility are implemented. Under such conditions, the use is not expected to materially interfere with or detract from the mission of the Refuge System nor diminish the purpose for which the refuge was established, will not pose significant adverse effects on refuge resources, will not interfere with public use of the refuge, nor cause an undue administrative burden.

### **SIGNATURE:**

Refuge Manager: _	Sten Juny (Signature)	10/1/1c( (Date)	
CONCURRENC	CE:		
Regional Chief:	Sca-B. Kalu	10/1/14	
-	(Signature)	(Date)	
		/ /	
MANDATORY	15-YEAR REEVALUATION	DATE: 10/1/2029	

# **Literature Cited:**

Beale, C.M. and P. Monaghan. 2004. Human disturbance: people as predation-free predators? Journal of Applied Ecology 41:335-343.

Gabrielson, G.W. and E.N. Smith. 1995. Physiological responses of wildlife to disturbance. Pages 95-107 in R.L. Knight and K.J. Gutzwiller, ed. Wildlife and Recreationists: coexistence through management and research. Island Press, Washington, D. C. 372pp.

Hammitt, W.E., and D.N. Cole. 1998. Wildlife Recreation: Ecology and Management (2nd edition). New York: John Wiley & Sons. 361p.

Keller, V. 1991. Effects of human disturbance on eider ducklings *Somateria mollissima* in an estuarine habitat in Scotland. Biological Conservation 58:213-228.

Kuss, F.R. 1986. A review of major factors influencing plant responses to recreation impacts. Environmental Management 10:638-650.

Roovers, P., K. Verheyen, M. Hermy, and H. Gulinck. 2004. Experimental trampling and vegetation recovery in some forest and heathland communities. Applied Vegetation Science 7:111-118.

USFWS, RATE Report, Region 5, May 2012, Prepared by the US DOT John A. Volpe National Transportation Systems center; Anna Biton and Haley Peckett

Yalden, P.E., and D. Yalden. 1990. Recreational disturbance of breeding golden plovers (*Pluvialis apricarius*). Biological Conservation 51:243-262.

#### FINDING OF APPROPRIATENESS OF A REFUGE USE

Refug	e Nam	e: Great	Swamp Nat	ional Wi	Idlife Re	efuge		
Use:	Dog	Walking	on Pleasant	Plains	Rd. and	Designated	Parking Aeras	3

This form is not required for wildlife-dependent recreational uses, take regulated by the State, or uses already described in a refuge CCP or step-down management plan approved after October 9, 1997.

Decision Criteria:	YES	NO
(a) Do we have jurisdiction over the use?	1	
(b) Does the use comply with applicable laws and regulations (Federal, State, tribal, and local)?	<b>√</b>	E
(c) Is the use consistent with applicable Executive orders and Department and Service policies?	<b>√</b>	
(d) Is the use consistent with public safety?	<b>√</b>	
(e) Is the use consistent with goals and objectives in an approved management plan or other document?	<b>√</b>	
(f) Has an earlier documented analysis not denied the use or is this the first time the use has been proposed?	<b>√</b>	
(g) Is the use manageable within available budget and staff?	<b>√</b>	
(h) Will this be manageable in the future within existing resources?	<b>√</b>	
Does the use contribute to the public's understanding and appreciation of the refuge's natural or cultural resources, or is the use beneficial to the refuge's natural or cultural resources?	<b>√</b>	
(j) Can the use be accommodated without impairing existing wildlife-dependent recreational uses or reducing the potential to provide quality (see section 1.6D, 603 FW 1, for description), compatible, wildlife-dependent recreation into the future?	<b>√</b>	

Where we do not have jurisdiction over the use ("no" to (a)), there is no need to evaluate it further as we cannot control the use. Uses that are illegal, inconsistent with existing policy, or unsafe ("no" to (b), (c), or (d)) may not be found appropriate. If the answer is "no" to any of the other questions above, we will generally not allow the use.

If indicated, the refuge manager has consulted with State fish and wildlife agencies. Yes

When the refuge manager finds the use appropriate based on sound professional judgment, the refuge manager must justify the use in writing on an attached sheet and obtain the refuge supervisor's concurrence.

Based on an overall assessment of these factors, my summary conclusion is the	at the proposed use is:
Not Appropriate	Appropriate
Refuge Manager:	Date: 10/1/14
f found to be Not Appropriate, the refuge supervisor does not need to sign cor	ncurrence if the use is a new use.
If an existing use is found Not Appropriate outside the CCP process, the refuge	supervisor must sign concurrence
found to be Appropriate, the refuge supervisor must sign concurrence.	/ /
Refuge Supervisor: Grata W Jany lar	Date: 10 (114
A compatibility determination is required before the use may be allowed.	FWS Form 3-231: 02/06

# JUSTIFICATION FOR A FINDING OF APPROPRIATENESS OF A REFUGE USE

Refuge Name: Great Swamp National Wildlife Refuge

Use: Dog Walking

#### **NARRATIVE:**

The proposed use is leashed dog walking on Pleasant Plains Road. This use is not a priority public use, however, it may provide opportunities for visitors to observe and learn about wildlife, habitats, and refuge lands firsthand and at their own pace in an unstructured environment. This use may also enhance the public's appreciation for wildlife conservation and land protection. It is anticipated that participation in this use will produce a more informed public, with an enhanced stewardship ethic and enhanced support and advocacy for the U.S. Fish and Wildlife Service and natural resources as a whole.

Dog walking is an existing use on the public roads at Great Swamp National Wildlife Refuge's (NWR) and has occurred without incident. Dog walking is a very popular activity which encourages public visitation, exposure to the refuge and the mission of the National Wildlife Refuge System. Dog walking is strictly enforced on the refuge, and regulations require dogs to be on a leash of 10 feet or less. Dog owners are also required to immediately pick up, and properly dispose of, dog waste. Dog walking is restricted to Pleasant Plains Road. These regulations minimize impact to wildlife and their habitats.

Great Swamp NWR is located in a highly suburban area. Pleasant Plains Road is used for a variety of activities and consists of a wide corridor. Most dog walkers are local residents who regularly visit the refuge and understand and comply with this regulation. Limiting the area for dog walking to Pleasant Plains Road and parking areas which are presently open to automobiles, motorcycles, bicycles, horseback riding, and walking would minimize potential disturbance to wildlife and other user groups. Impacts associated with dog walking given the setting of Pleasant Plains Road and parking areas, combined with the history of dog use on the lands, lead us to consider dog walking as an appropriate use of the refuge.

### **COMPATIBILITY DETERMINATION**

# <u>USE</u>

Dog walking on Pleasant Plains Road and in designated parking areas

# **REFUGE NAME**

Great Swamp National Wildlife Refuge

# DATE ESTABLISHED

1960

# ESTABLISHING AND ACQUISITION AUTHORITY

Great Swamp National Wildlife Refuge (NWR, refuge) was established primarily under the authorities of the Migratory Bird Treaty Act of 1918 (16 U.S.C. 703-711, 40 Stat. 755) and the Migratory Bird Conservation Act of 1929 (16 U.S.C. 715-715r, 45 Stat. 1222), as amended, by transfer of approximately 2,900 acres of land donated to the Federal Government by the Great Swamp Committee of the North American Wildlife Foundation.

# **REFUGE PURPOSES**

Based upon land acquisition documents and authorities, refuge purposes were identified as follows:

- "...for use as an inviolate sanctuary, or for any other management purpose, for migratory birds." (Migratory Bird Conservation Act of 1929; 16 U.S.C. 715d)
- "...suitable for (1) incidental fish and wildlife-oriented recreational development, (2) the protection of natural resources, (3) the conservation of endangered species or threatened species ..." (Refuge Recreation Act; 16 U.S.C. 460k-1) "the Secretary...may accept and use...real...property. Such acceptance may be accomplished under the terms and conditions of restrictive covenants imposed by donors..." (Refuge Recreation Act; 16 U.S.C. 460k-2, as amended)
- "...for the conservation of the wetlands of the Nation in order to maintain the public benefits they provide and to help fulfill international obligations contained in various migratory bird treaties and conventions ..." (Emergency Wetlands Resources Act of 1986; 16 U.S.C. 3901(b)); and,

"... to conserve (A) fish or wildlife which are listed as endangered species or threatened species .... or (B) plants ..." (Endangered Species Act of 1973; 16 U.S.C. 1534).

"...to secure for the American people of present and future generations the benefits of an enduring resource of wilderness... wilderness areas ... shall be administered for the use and enjoyment of the American people in such manner as will leave them unimpaired for future use and enjoyment as wilderness, and so as to provide for the protection of these areas, the preservation of their wilderness character, and for the gathering and dissemination of information regarding their use and enjoyment as wilderness: ..." (Wilderness Act of 1964; Public Law 88-577; 16 U.S.C. 1131-1136)

# NATIONAL WILDLIFE REFUGE SYSTEM MISSION

The Mission of the National Wildlife Refuge System (Refuge System) is to administer a national network of lands and waters for the conservation, management, and where appropriate, restoration of the fish, wildlife, and plant resources and their habitats within the United States for the benefit of present and future generations of Americans (National Wildlife Refuge System Improvement Act; 16 U.S.C. 668dd(a)(2)).

### **DESCRIPTION OF PROPOSED USE**

### (a) What is the use? Is the use a priority public use?

The use is walking a properly licensed dog on a leash on Pleasant Plains Road or in designated parking areas during daylight hours. Dog walking is not a priority public use of the Refuge System under the National Wildlife Refuge System Administration Act of 1966 (16 U.S.C. 668dd-668ee), as amended by the National Wildlife Refuge System Improvement Act of 1997 (Public Law 105-57).

#### (b) Where would the use be conducted?

Dog walking would be permitted only in designated parking areas and on the approximately 2.5 mile section of Pleasant Plains Road which is owned and controlled by the refuge. This road is mostly gravel, open to refuge visitors for wildlife observation and photography, and has a regulated speed limit of between 15 to 25 miles per hour. Other roads through and around the refuge are not controlled by the refuge or covered by this Compatibility Determination. With a 10-foot leash, dogs would be physically restricted from accessing sensitive areas and disturbing birds or other wildlife species except those immediately adjacent to the road where fewer interactions are likely to occur due to the lower quality of habitat found immediately along roadsides.

#### (c) When would the use be conducted?

Dog walking would be allowed throughout the year between sunrise and sunset when the refuge is open to the general public.

#### (d) How would the use be conducted?

Dog walkers would be allowed to walk their dogs only when the dog is attached to a leash 10 feet or less in length that the dog walker is in direct physical control of at all times. All dog walking would be restricted to Pleasant Plains Road and parking areas at all times. Dog owners would be required to pick up after their dogs using materials they supply.

#### (e) Why is this use being proposed?

Since dogs are not permitted elsewhere on the refuge, refuge visitors will be able to walk their dogs and also have an opportunity to enjoy non-consumptive wildlife-oriented recreation, a stated purpose of this refuge. Some visitors travel a great distance so allowing a leashed dog in parking areas and Pleasant Plains Road allows visitors to extend their visit and gain a greater understanding and appreciation of the refuge.

Dog walking provides the refuge with an excellent opportunity to educate dog walkers about the refuge and the Refuge System. We currently allow dog walking on the refuge and have not had significant negative impacts from this use during the many years it has been permitted. The section of Pleasant Plains Road where this use is permitted is very popular for wildlife observation, is the safest road in the Great Swamp area for pedestrians, and is heavily used by visitors, staff, and volunteers. The Refuge Headquarters, visitor center, and three government-owned houses rented by staff are spread along its length. Therefore, a high degree of monitoring and observations supplement the refuge law enforcement officer's routine patrols. Non-law enforcement staff and volunteers are periodically briefed on "how to be a good witness" to improve their effectiveness reporting observed infractions. This serves as a deterrent to dog walkers considering unleashing their dog and to other types of infractions. Dog walkers have been historically good about keeping their pets on leashes and cleaning up after them. Regulatory signs and printed information are used to reinforce refuge rules.

# **AVAILABILITY OF RESOURCES**

Except for maintaining and periodically updating regulatory signs and printed materials, minimal costs would be involved. Monitoring for compliance would continue but, would not require significantly more resources beyond those already provided to patrol the areas for compliance with current regulations. Permitting this use is within the resources available to administer our Visitor Services Program. There is no additional staff or material costs incurred to the refuge. Enforcing the leash regulation is within the regular duties of the refuge's Law Enforcement Officer. The financial and staff resources necessary to provide and administer this use at its current level are now available and we expect them to be available in the future. The annualized cost associated with the administration of dog walking on the refuge is estimated below:

Public information and program administration = \$1,000 Law Enforcement = \$1,000 Total = \$ 2,000 Based on existing refuge expenditures for managing visitor use, funding is adequate to manage the subject use.

# ANTICIPATED IMPACTS OF THE USE

Impacts to Birds: The presence of dogs and pedestrians on the refuge, on Pleasant Plains Road, is likely to cause temporary disturbance to birds. A study done in Colorado (Miller et al. 2001) found that robins, representing forest species, and western meadowlarks and vesper sparrows, representing grassland species, flushed when approached by dogs on and off leash. Dogs alone generally resulted in less disturbance than when pedestrians were present, either alone or holding a leashed dog. The authors surmised that because dogs resemble coyotes and foxes, which are not considered significant predators of songbirds (Leach and Frazier 1953, Andelt et al. 1987), they may not have been perceived as an important threat. Disturbance was generally greater off trails than on trails. Dogs alone are not likely to cause significant disturbance beyond that caused by foxes and coyotes. Any disturbance would be temporary and should not lead to loss of migratory birds or their habitats.

**Impacts to Wetlands:** It is unlikely that dogs will enter refuge wetlands due to trail location and refuge regulations. All dogs must be on leash and regulations state that visitors must remain on Pleasant Plains Road.

Impacts to Other Fish and Wildlife Resources: There can be an increase in wildlife disturbance from dog walking simply due to normal dog behavior (i.e., jumping, barking, running off a leash). At some level, domestic dogs maintain instincts to hunt and/or chase. Given the appropriate stimulus, those instincts can be triggered in many different settings. Even if the chase instinct is not triggered, dog presence in and of itself has been shown to disrupt many wildlife species (Sime 1999). Sime presents some effects of disturbance, harassment, and displacement on wildlife attributable to domestic dogs that accompany recreationists. Sime states that authors of many wildlife disturbance studies concluded that dogs with people, dogs on-leash, or loose dogs provoked the most pronounced disturbance reactions from their study animals. Dogs extend the zone of human influence when off-leash. Many ungulate species demonstrated more pronounced reactions to unanticipated disturbances, as a dog off-leash would be. In addition, dogs can force movement by ungulates (avoidance or evasion during pursuit), which is in direct conflict with overwinter survival strategies which promote energy conservation. Sime continues to highlight that dogs are noted predators for various wildlife species in all seasons. Domestic dogs can potentially introduce diseases (distemper, parvovirus, and rabies) and transport parasites into wildlife habitats. While dog impacts to wildlife likely occur at the individual scale, the results may still have important implications for wildlife populations. For most wildlife species, if a "red flag" is raised by pedestrian-based recreational disturbance, there could also be problems associated with the presence of domestic dogs. Recent extensive research

has shown that human walkers (without dogs) can induce anti-predator responses in birds including vigilance and early flight, which may lead to a cascade of related responses that negatively affect birds (Blumstein and Daniel 2005). In a study by Banks and Bryant (2007), results reveal that even dogs restrained on leads can disturb birds sufficiently to induce displacement. Responses to transient human disturbance are well known (Blumstein et al. 2005) and predicted to lead to population-level impacts on some birds species (Hill et al. 1997). One study found no net difference in bird diversity or abundance between areas with and without regular dog walking receiving the same treatment, suggesting that long-term impacts in that area may be small (Banks and Bryant 2007). The amplitude of this type of impact would be greater if ground nesting birds were disturbed to the extent that they would stop returning to their nest, or if nests, eggs, or young were to be trampled by foot traffic, especially since handlers or trainer are more likely to be focusing on their dogs, not the ground. Off-lead dog walking can also disturb some species of breeding shorebirds from their nests (Lord et al. 2001). To minimize these potential impacts, dogs are required to be on a leash of 6 feet or less at all times, and in control of the owner. In addition, Pleasant Plains Road is on the periphery of any wetlands or areas that support shorebird nesting. Lastly, dog waste can create sanitation issues and an unsightly environment to other refuge visitors. Therefore, dog owners are required to immediately pick up after their pets and pack out waste.

Studies on impacts of recreational dog walking in woodlands demonstrated a 35 percent reduction in bird diversity and 41 percent reduction in abundance, both in areas where dog walking is common and where dogs are prohibited (Banks and Bryant 2007). Free-ranging and uncontrolled dogs can chase and flush ground-nesting or foraging birds and other wildlife, and occasionally prey on reptiles. Potential impacts of domestic dogs could be broadly classified as harassment, injury, or death of wildlife. Harassment is the disruption of normal maintenance activities, such as feeding, bedding, or grooming. It can take the form of disrupting, alarming, or even chasing. If dogs chase or pursue wildlife, injuries could be sustained directly or indirectly as a result of accidents that occur during the chase itself rather than direct contact with the dog. Impacts of domestic dogs can also include modification of wildlife behavior.

The presence of dogs may flush incubating birds from nests (Yalden and Yalden 1990), disrupt breeding displays (Baydack 1986), and disturb roosting activity in ducks (Keller 1991). Many of these authors indicated that people with dogs on a leash and loose dogs provoked the most pronounced disturbance reactions from their study animals. The greatest stress reaction results from unanticipated disturbance. Animals show greater flight response to humans moving unpredictably than to humans following a distinct path (Gabrielsen and Smith 1995). Despite thousands of years of domestication, dogs still maintain instincts to hunt and chase. The appropriate stimulus can trigger those instincts. Dogs that are unleashed or not under the control of their owners may disturb or threaten the lives of some wildlife. In effect, off-leash dogs increase the radius of human recreational influence or disturbance beyond what it would be in the absence of a dog.

The role of dogs in wildlife diseases is poorly understood. However, dogs host endo- and ecto-parasites and can contract diseases from or transmit diseases to wild animals. In addition, dog waste is known to transmit diseases that may threaten the health of some wildlife and other domesticated animals. Domestic dogs potentially can introduce various diseases and transport parasites into wildlife habitats (Sime 1999). There would be no impacts to hydrology, plants, or soils due to the restricted nature of this use.

The use would be confined to Pleasant Plains Road and parking areas and no new construction or vegetation clearing is required. Because Pleasant Plains Road and parking areas are paved or gravel they have inherently limited habitat value to wildlife. Impacts on wildlife would be minimal since the road is distant from wildlife concentration areas and the dogs would be leashed. Short-term disturbance may occur to wildlife directly adjacent to the road. User conflicts are unlikely to occur since the areas authorized for dog walking are wide and can safely accommodate multiple simultaneous users. Dog waste can create an unsightly and unsanitary environment for other refuge visitors. Although these negative impacts exist, they are kept to a minimum by restricting dog walking to designated areas of the refuge and strictly enforcing the leash and waste removal requirements. It is anticipated that leashed dog walking on Pleasant Plains Road and in parking areas would not cause any direct or indirect impacts to federally listed, threatened or endangered species, because the areas that dog walking is allowed does not overlap with areas that threatened and endangered species are known to occur.

### PUBLIC REVIEW AND COMMENT

As part of the CCP process for Great Swamp NWR, this compatibility determination underwent extensive public review during a 47-day public review and comment period on the draft CCP/EA from May 14 to June 30, 2014. We announced the public review and comment period in the Federal Register and through local media announcements. During the comment and review periods, we did not receive any comments on dog walking (see appendix G).

# **DETERMINATION (CHECK ONE BELOW):**

	Use is not compatible
X	Use is compatible with the following stipulations

# STIPULATIONS NECESSARY TO ENSURE COMPATIBILITY

■ Only leashed and properly licensed dogs would be allowed on the refuge. The leash would be no more than 10 feet long. Dog walkers would be required to maintain direct physical control of

their animal while on the refuge, thereby reducing the potential and severity of impacts to wildlife.

- Dog walking is restricted to Pleasant Plains Road and parking areas only and is prohibited in all other areas of the refuge.
- Dog walkers must pick up after their dog(s) and remove pet waste.
- Refuge staff, especially Law Enforcement, and volunteers would monitor uses to ensure compatibility, refine user estimates, and evaluate compliance. Potential conflicts between user groups would also be evaluated.
- If a high number of reports of negative dog-wildlife interactions are reported, the refuge would reassess the use.
- If a high number of off-leash incidents are documented, we may consider eliminating dog walking from the refuge altogether.
- Restricting dog walking to Pleasant Plains Road and parking areas would minimize potential disturbance of wildlife.

# **JUSTIFICATION**

Dog walking provides visitors with a much sought-after opportunity for non-consumptive wildlife-oriented recreation, a stated purpose of this refuge. We currently allow dog walking on the refuge and have not detected significant negative impacts from this use.

Although dogs can increase disturbance to wildlife, the refuge enforces a 10-foot maximum leash regulation to keep the dog within close proximity and under the direct control of its owner. Most dog walkers are local residents who regularly visit the refuge and understand and comply with this regulation. Limiting the area for dog walking to Pleasant Plains Road and parking areas which are presently open to automobiles, motorcycles, bicycles, horseback riding, jogging, and walking would minimize potential disturbance to wildlife and other user groups.

The stipulations (listed above) would negate or minimize any significant dog-related wildlife impacts as discussed in the potential impacts section. Dogs would be under the direct control of their owners at all times while on the refuge. We would require all dogs to be on a leash 10 feet or less which would prevent dogs from directly interacting with wildlife off the road or outside parking areas. Pleasant Plains Road and parking areas are paved or graveled and thus of low wildlife habitat value. With a 10-foot leash limit, dogs would not be able to access any sensitive areas or disturb birds or other species except along roadsides where few are present.

Allowing leashed dog walking on Pleasant Plains Road within the Great Swamp NWR will not materially interfere with or detract from the mission of the Refuge System or the migratory bird, wildlife conservation, or wetland protection purposes for which the refuge was established, because the activity will be allowed on a very small percentage of refuge lands that are open to a variety of uses and will not take place in close proximity to core wildlife habitat or wetland

areas. Dog walking will also not materially interfere with or detract from the Wilderness purpose, because dog walking is not allowed in the Wilderness Area.

### **SIGNATURE:**

Refuge Manager: (Signature) (O/1/14 (Date)

**CONCURRENCE:** 

Regional Chief: Card Color (Signature) (Date)

MANDATORY 10-YEAR REEVALUATION DATE: 10/1/2024

# LITERATURE CITED

Baydack, R.K. 1986. Sharp-tailed grouse response to lek disturbance in the Carberry Sand Hills of Manitoba. Colorado State University, Fort Collins, Colorado.

Blumstein, D.T. and J.C. Daniel. 2005. The loss of anti-predator behaviour following isolation on islands. Proc. R. Soc. B 272: 1663–1668.

Blumstein, D.T., E. Fernandez-Juricic, P.A. Zollner, and S.C. Garity. 2005. Inter-specific variation in avian responses to human disturbance. Journal of Applied Ecology 42:943–953.

Gabrielson, G W. and E.N. Smith. 1995. Physiological responses of wildlife to disturbance. Pages 95-107 in R.L. Knight and K.J. Gutzwiller, ed. Wildlife and Recreationists: coexistence through management and research. Island Press, Washington, D.C. 372pp.

Hill, D., D. Hockin, D. Price, G. Tucker, R. Morris, and J. Treweek. 1997. Bird disturbance: improving the quality and utility of disturbance research. Journal of Applied Ecology 34: 275–288.

Keller, V. 1991. Effects of human disturbance on eider ducklings *Somateria mollissima* in an estuarine habitat in Scotland. Biological Conservation 58:213–228.

Leach, H.R. and W.H. Fraizer. 1953. A study of the possible extent of predation on heavy concentrations of valley quail with special reference to the bobcat. California Fish and Game 39:527-538.

Lord, A., J.R. Waas, J. Innes, and M.J. Whittingham. 2001. Effects of human approaches to nests of northern New Zealand dotterels. Biological Conservation 98:233–240.

Miller, S.G., R.L. Knight, and C.K. Miller. 2001. Wildlife responses to pedestrians and dogs. Wildlife Society Bulletin 29(1):124-132.

Sime, C.A. 1999. Domestic Dogs in Wildlife Habitats. Pp. 8.1-8.17 in G. Joslin and H. Youmans, coordinators. Effects of recreation on Rocky Mountain wildlife: A Review for Montana. Committee on Effects of Recreation on Wildlife, Montana Chapter of The Wildlife Society.

Yalden, P.E., and D. Yalden. 1990. Recreational disturbance of breeding golden plovers (*Pluvialis apricarius*). Biological Conservation 51:243–262.

Great Swamp National Wildlife Refuge Final Comprehensive Conservation Plan

#### FINDING OF APPROPRIATENESS OF A REFUGE USE

Refuge Name: Great Swamp National Wildlife Refuge

Use: Commercial Filming, Photography, and Audio Recording

This form is not required for wildlife-dependent recreational uses, take regulated by the State, or described in a refuge CCP or step-down management plan approved after October 9, 1997.	ır uses al	ready
Decision Criteria:	YES	NO
(a) Do we have jurisdiction over the use?	<b>√</b>	匡
(b) Does the use comply with applicable laws and regulations (Federal, State, tribal, and local)?	<b>✓</b>	
(c) Is the use consistent with applicable Executive orders and Department and Service policies?	<b>✓</b>	
(d) Is the use consistent with public safety?	<b>V</b>	
(e) Is the use consistent with goals and objectives in an approved management plan or other document?	<b>√</b>	
(f) Has an earlier documented analysis not denied the use or is this the first time the use has been proposed?	<b>✓</b>	
(g) Is the use manageable within available budget and staff?	<b>V</b>	
(h) Will this be manageable in the future within existing resources?	1	
(i) Does the use contribute to the public's understanding and appreciation of the refuge's natural or cultural resources, or is the use beneficial to the refuge's natural or cultural resources?	<b>✓</b>	
(j) Can the use be accommodated without impairing existing wildlife-dependent recreational uses or reducing the potential to provide quality (see section 1.6D, 603 FW 1, for description), compatible, wildlife-dependent recreation into the future?	<b>✓</b>	
Where we do not have jurisdiction over the use ("no" to (a)), there is no need to evaluate it furth control the use. Uses that are illegal, inconsistent with existing policy, or unsafe ("no" to (b), (c) bund appropriate. If the answer is "no" to any of the other questions above, we will generally r	or (d)) n	nay not l
f indicated, the refuge manager has consulted with State fish and wildlife agencies. Yes 🗸 🔻 No		
When the refuge manager finds the use appropriate based on sound professional judgment, thoust justify the use in writing on an attached sheet and obtain the refuge supervisor's concurre		manage
lased on an overall assessment of these factors, my summary conclusion is that the proposed	use is:	
Not Appropriate Appropriate	1	8
Refuge Manager: Date: 10/0	14	
found to be Not Appropriate, the refuge supervisor does not need to sign concurrence if the	use is a	new use
an existing use is found Not Appropriate outside the CCP process, the refuge supervisor mu	ıst sign c	oncurre
found to be Appropriate, the refuge supervisor must sign concurrence.	<i>r</i> i	
Refuge Supervisor: have Date: 10	1/14	7
A compatibility determination is required before the use may be allowed.	FWS Fo	rm 3-2 2/06

#### JUSTIFICATION FOR A FINDING OF APPROPRIATENESS OF A REFUGE USE

Refuge Name: Great Swamp National Wildlife Refuge

Use: Commercial Photography, Filming, or Audio Recording

### **NARRATIVE:**

The proposed use includes the production of educational films and conducting photography filming and audio recording on Great Swamp National Wildlife Refuge. The emphasis is placed on wildlife and scenic photography. Neither film production nor conducting photography workshops are priority public uses; however, they both support and enhance the priority public uses of environmental education, interpretation, and wildlife photography.

The production of, and involvement with photography, filming, and audio recording will provide participants with an opportunity to learn about wildlife, habitats, and natural resources, while providing similar experiences to the general populous through recorded images and sounds. This allows the refuge to educate the public with a low impact secondary activity.

By allowing these uses, the visiting public will have a better understanding and appreciation for wildlife, habitats, the cultural history of the refuge, and of the importance of the National Wildlife Refuge System.

These uses are low impact, low cost, and highly controllable. Relatively small areas of the refuge are impacted by these activities. The educational value of these filming productions is very high. Many are marketed through public broadcasting stations reaching a broad spectrum and large number of potential customers.

### **COMPATIBILITY DETERMINATION**

# <u>USE</u>

Commercial Photography, Filming, or Audio Recording

# **REFUGE NAME**

Great Swamp National Wildlife Refuge

# **DATE ESTABLISHED**

1960

# **ESTABLISHING AND ACQUISITION AUTHORITY**

Great Swamp National Wildlife Refuge (NWR, refuge) was established primarily under the authorities of the Migratory Bird Treaty Act of 1918 (16 U.S.C. 703-711, 40 Stat. 755) and the Migratory Bird Conservation Act of 1929 (16 U.S.C. 715-715r, 45 Stat. 1222), as amended, by transfer of approximately 2,900 acres of land donated to the Federal Government by the Great Swamp Committee of the North American Wildlife Foundation.

### **REFUGE PURPOSES**

Based upon land acquisition documents and authorities, refuge purposes were identified as follows:

- "...for use as an inviolate sanctuary, or for any other management purpose, for migratory birds." (Migratory Bird Conservation Act of 1929; 16 U.S.C. 715d)
- "...suitable for (1) incidental fish and wildlife-oriented recreational development, (2) the protection of natural resources, (3) the conservation of endangered species or threatened species ..." (Refuge Recreation Act; 16 U.S.C. 460k-1) "the Secretary...may accept and use...real...property. Such acceptance may be accomplished under the terms and conditions of restrictive covenants imposed by donors..." (Refuge Recreation Act; 16 U.S.C. 460k-2, as amended)
- "...for the conservation of the wetlands of the Nation in order to maintain the public benefits they provide and to help fulfill international obligations contained in various migratory bird treaties and conventions ..." (Emergency Wetlands Resources Act of 1986; 16 U.S.C. 3901(b)); and,
- "... to conserve (A) fish or wildlife which are listed as endangered species or threatened species .... or (B) plants ..." (Endangered Species Act of 1973; 16 U.S.C. 1534).

"...to secure for the American people of present and future generations the benefits of an enduring resource of wilderness... wilderness areas ... shall be administered for the use and enjoyment of the American people in such manner as will leave them unimpaired for future use and enjoyment as wilderness, and so as to provide for the protection of these areas, the preservation of their wilderness character, and for the gathering and dissemination of information regarding their use and enjoyment as wilderness: ... "(Wilderness Act of 1964; Public Law 88-577; 16 U.S.C. 1131-1136)

# NATIONAL WILDLIFE REFUGE SYSTEM MISSION

The mission of the National Wildlife Refuge System (Refige System) is to administer a national network of lands and waters for the conservation, management, and where appropriate, restoration of the fish, wildlife, and plant resources and their habitats within the United States for the benefit of present and future generations of Americans (National Wildlife Refuge System Improvement Act; 16 U.S.C. 668dd(a)(2)).

### **DESCRIPTION OF PROPOSED USE**

### (a) What is the use? Is the use a priority public use?

The use is commercial photography, filming (including videography), and audio recording (collectively called "recording" for the purposes of this compatibility determination). This use has occurred in the past (in recent years, 1-2 permits have been issued annually) and future requests are expected to remain steady or increase slightly. The use typically involves filming scenes for a movie, television show, or commercial, taking still photographs, or recording natural sounds for commercial purposes. The primary focus of the production may or may not be wildlife-related or educational in nature. In the latter instance, the refuge is used mainly as a natural background for the production. The final creation would be produced for sale as a commercial product. The refuge is a popular location for commercial recording because it is one of the largest and most pristine natural areas in close proximity to New York City, a major global media center. This use is regulated by Refuge Manual (RM) Part 8, Chapter 16 and the Code of Federal Regulations (CFR), Title 43, Subtitle A, Section 5.1. This is not a priority public use (National Wildlife Refuge System Improvement Act of 1997; Public Law 105-57); however, it may support and enhance the priority public use of wildlife photography. The recordings produced may also support the priority public uses of environmental education and interpretation.

Photography, video, filming, and audio recording of a noncommercial nature are addressed under a separate compatibility determination (CD; Wildlife Observation, Photography, Environmental Education, and Interpretation). Also, this CD does not apply to bona fide news media activities, which are regulated by 8 RM 16.

#### (b) Where would the use be conducted?

Commercial recording could be done anywhere on the refuge with the exception of the Wilderness Area where "commercial enterprise(s)" are prohibited (Wilderness Act of 1964; Public Law 88-577; 16 U.S.C. 1131-1136; Great Swamp Wilderness Act of 1968; PL 90-532). Locations are selected based on the needs of the permittee, the availability of suitable locations, and sufficient refuge resources to manage the use.

#### (c) When would the use be conducted?

Commercial recording could take place at any time of year. Timing will be based on the needs of the permittee, the availability of suitable production windows, and sufficient refuge resources to manage the use.

#### (d) How would the use be conducted?

The use could be conducted on foot, from vehicles, from the air, or from the water (using small boats, canoes, or kayaks) using commercial recording equipment. The use would be regulated by Special Use Permit (SUP) and specific conditions would be developed to minimize or avoid adverse impacts to refuge resources. See "Stipulations Necessary to Ensure Compatibility" in this CD for further information. Intensive productions that produced more than minimal short-term impacts over a small area would not be permitted. Locations would be scouted immediately prior to recording to ensure conditions are suitable for activity (i.e. no sensitive wildlife in the immediate vicinity). Refuge staff would closely monitor operations to ensure compliance with all permit conditions and stipulations. The permittee would be responsible for repairing or restoring any damage created during production.

#### (e) Why is this use being proposed?

Commercial recording provides an excellent opportunity to inform and educate the public about the refuge and the Refuge System. This opportunity is especially great given the potential for broadcast within and beyond the New York City media market, the nation's largest. Commercial recordings may also support and enhance the priority public uses of wildlife photography, environmental education, and interpretation. When done in an appropriate and compatible manner, it is consistent with the intent and purposes of the refuge and supports the Comprehensive Conservation Plan's (CCP) educational, interpretive, and recreational goals and objectives. This use was found compatible in a CD issued in 2004.

# **AVAILABILITY OF RESOURCES**

The resources necessary to provide and administer this use are available within the current and anticipated refuge budgets. Staff time associated with administration of this use is related to answering questions from potential users, preparing SUPs, reevaluating the appropriateness and compatibility of this use every 10 years, and monitoring for compliance with the conditions and

stipulations of the SUP and CD. The deputy refuge manager has primary responsibility for these duties which require approximately one work day per year. The refuge's law enforcement officer spends approximately one work day per year monitoring to ensure compliance.

GS-12 Deputy Refuge Manager: two days = \$694.00
 GL-09 Federal Wildlife Officer: two days = \$426.00

Total = \$1,120.00

# ANTICIPATED IMPACTS OF THE USE

The use under consideration has been occurring periodically on the refuge with little or no apparent impacts since the refuge was established. Since only small areas of the refuge would be impacted for short periods of time and since locations would be scouted in advance, any wildlife disturbance would be minimal during the brief production period. Commercial recording would not be permitted in areas or at times of particular sensitivity for wildlife such as near impoundments during migration or during nesting season. Any vegetation or soil disturbed incidental to recording would be immediately restored by the permittee. Disturbance associated with commercial recording is expected to be comparable to that created by wildlife photography, wildlife observation, or interpretive activities. Due to the infrequency of the use and stringent restrictions, disturbance is expected to remain minimal into the future.

The presence of people involved in commercial recording on refuge trails and roads can lead to displacement of animals from trails, although disturbance usually is a negligible influence on large mammal distributions and movements (Purdy et al. 1987; Boyle and Samson 1985). The effects on other forms of wildlife appear to be short-term with the exception of breeding bird communities. A study by Miller, Knight, and Miller (1998) indicates that species composition and nest predation was altered adjacent to trails in both forested and grassland habitats. It appears that species composition changes are due to the presence of humans and not the trail or roadway itself. On the other hand, nest predation does appear to be a function of the trail which allows access to mammalian nest predators (Miller, Knight, and Miller 1998). With respect to Great Swamp, we anticipate that similar impacts will occur here as well, particularly in high visitor use areas. Negative influences may be amplified during breeding seasons, especially to ground nesting birds and amphibians that may be crossing trails. Siemers and Schaub (2011) found that bat foraging efficiency decreased as traffic noise increased. Disturbance to forest birds at Great Swamp is complex and involves many factors. Important factors include the height and density of vegetation; topography; behavioral differences in species for ground nesting birds, low nesting birds, or foraging birds; and species response to human behaviors. Vegetation density and topography can obscure line of sight for birds. Some birds are more tolerant than others with respect to human proximity, while some birds are more apt to flee than others, (e.g. wood ducks). Direct impacts on wildlife in the form of disturbance can be expected wherever humans have access to an area, and the degree may vary depending on the habitat type. In general, human presence disturbs most wildlife, which typically results in a temporary displacement without long-term effects on individuals or populations. Some species, such as wood thrush, will avoid areas frequented by people, such as developed trails and buildings. Other species, particularly highly social species such as eastern tufted titmouse, Carolina chickadee, or Carolina wren, seem unaffected or even drawn to a human presence. When visitors approach too closely to nests, they may cause the adult bird to flush exposing the eggs to weather events or predators. The extent of disturbance along trails depends on a number of factors including visibility, determined by the density of vegetation through which the trail is laid. Various studies have shown that edge effect is variable and conservation design recommendations related to public use areas vary from 50 meters (164 feet) (Paton 1994) to about 90 meters (300 feet) (Robbins et al 1989; Brittingham and Temple 1983, Jones et al. 2000). Since the trails do not occur in the highest quality habitat, we anticipate that impacts will be minimal.

Bisson et al. (2009) found that white-eyed vireo quickly adapted to anthropogenic disturbance and showed no long-term increases in energy expenditure, activity rates, or parental behavior when repeatedly exposed to human-caused stressors. Brown et al. (2012) did not find a significant correlation between anthropogenic noise, human activity, and ungulate behavioral response. In fact, they found that ungulates were actually less responsive with increasing levels of vehicle traffic though responsiveness increased in the presence of pedestrians and motorcycles. Riffell, Gutzwiller, and Anderson (1996) found that repeated human intrusion of bird communities did not cause substantive cumulative declines in species richness or abundance.

Commercial recording could occur anywhere on the refuge except in the Wilderness Area. The use of trails and gravel roads during recording activities could lead to soil compaction, exposure of tree roots, and the modification of plant species 1 to 2 meters on either side of the trail which is a function of soil compaction, invasive species, and direct trampling of plants (Kuss 1986). The refuge will continue to use boardwalks, woodchips, erosion control, user education, and SUP conditions to protect plant species and habitats along trails and roadways. Providing trails concentrates use to areas that can be routinely maintained to minimize impacts to vegetation. The implementation of boardwalks and use of woodchips along trails has reduced impacts to vegetation and reduced soil erosion along trails. Some trampling of vegetation during commercial recording is unavoidable. Such damage, however, will be limited to transient and inconsequential impacts. People and vehicles can, however, be vectors for invasive plants when seeds or other propagules are moved from one area to another. Once established, invasives can out-compete native plants, thereby altering habitats and indirectly impacting wildlife. The threat of invasive plant establishment is an ongoing issue requiring continual monitoring and, when necessary, treatment. Staff will work with permittees to prevent the spread of invasives and eradicate new infestations following an Early Detection – Rapid Response strategy.

This use will have minimal impacts to water quality because commercial recording will be managed in a way that ensures minimal physical disruption to natural resources. Unless required by the production, commercial recording will be conducted in areas away from waterways and bodies of water. In instances where close proximity to water is required, stringent permit conditions and careful monitoring will limit impacts. Where trails are involved, the majority are set back from water. In instances where trails are adjacent to water, pollutants and sediments are unlikely to be introduced to waterways given how lightly the trails will be used. Further, given the flat topography and rich vegetative cover characteristic of most of the refuge, sedimentation is unlikely to develop.

### PUBLIC REVIEW AND COMMENT

As part of the CCP process for Great Swamp NWR, this compatibility determination underwent extensive public review during a 47-day public review and comment period on the draft CCP/EA from May 14 to June 30, 2014. We announced the public review and comment period in the Federal Register and through local media announcements. During the comment and review periods, we did not receive any comments on commercial photography, filming, or recording (see appendix I).

# **DETERMINATION (CHECK ONE BELOW):**

	Use is not compatible
X	Use is compatible with the following stipulations

# STIPULATIONS NECESSARY TO ENSURE COMPATIBILITY

- Commercial recording is administered through a SUP issued on a case-by-case basis. Stipulations are listed as "Special Conditions" in the SUP.
  - All activities must comply with 8 RM 16 and 43 CFR, Subtitle A, Section 5.1 and may require completion of a Commercial Audio-Visual Production Application and posting of a bond.
  - Prior to recording, the permittee will provide the refuge manager with a copy of their current liability insurance policy. The refuge must be named as an additional insured on the policy for the duration of the production.
  - Permittee must have the SUP in their possession at all times while on the refuge.
     A copy of the permit must also be prominently displayed on the dash of permittee's vehicle(s) at all times while on the refuge. The permit must be presented to refuge officials upon request.
  - The permit is not transferable.
  - Access to the refuge in areas and at times not permitted to the general public may be granted depending upon the needs of the production, the availability of suitable

- location(s), and refuge operations and resources. All areas and times not specifically permitted are off-limits for recording.
- Permittee may be required to provide public safety assets such as crowd or traffic control in coordination with the refuge manager.
- Permittee's vehicle(s) must remain on designated roads and be parked in designated refuge lots.
- If a prop firearm is used, it must be clearly identified as a prop and kept cased when not in use.
- Any damage created during production will be immediately repaired or restored to its original condition.
- All disturbances, including light and sound, should be minimized to the greatest extent possible.
- The refuge and Service will be explicitly recognized in the production's credits and not be identified as endorsing any products or services.
- The refuge reserves the right to postpone or cancel any activity that may interfere with public safety or refuge management activities.
- o All other refuge rules and regulations remain in force.
- Permittee will provide the refuge manager with a report of pertinent information (such as species or habitats recorded and description of such recordings) within 30 days of the permit's expiration.

# **JUSTIFICATION**

Compatible commercial recording in its various forms provides an excellent opportunity to inform and educate the public and promote the refuge and the Refuge System. This opportunity is especially great given the potential for broadcast within and beyond the New York City media market, the nation's largest. Since production activities would be greatly limited, any disturbances associated with recording would be minimal and readily controlled through the proper selection of locations, timing of production, and stringent SUP conditions and monitoring. While commercial recording is a secondary public use it may support and enhance the priority public uses of wildlife photography, environmental education, and interpretation. By allowing commercial recording, the public may gain a better understanding and appreciation for wildlife and the history of the refuge and the importance of the Refuge System. One of the secondary goals of the Refuge System is to provide opportunities for the public to develop an understanding and appreciation for wildlife wherever those opportunities are compatible. Furthermore, permitting appropriate and compatible commercial recording is consistent with the goals of the Refuge System, the intent and purposes of the refuge, and supports the CCP's educational, interpretive, and recreational goals and objectives.

Allowing the continuation of commercial photography, filming, or audio recording at Great Swamp NWR will not materially interfere with or detract from the fulfillment of the migratory bird, habitat protection, or wetland purposes of the refuge because the use is infrequent, small in scope, and carefully managed to limit impacts. The use will not materially interfere with or detract from the wilderness purpose of the refuge because commercial recording is not permitted in the Wilderness Area. The use will not materially interfere with or detract from the mission of the Refuge System because commercial recording is consistent with the goals of the Refuge System and will be carefully managed to avoid anything more than localized, transient impacts or disturbances.

# **SIGNATURE:**

Refuge Manager:

(Signature)

10/1/14 (Date)

**CONCURRENCE:** 

Regional Chief:

h 10/1/14

MANDATORY 10-YEAR REEVALUATION DATE: 10/1/2024

# LITERATURE CITED

Bisson, I.A., Butler L.K., Hayden T.J., Romero L.M., and Wikelski M.C. No energetic cost of anthropogenic disturbance in a songbird. Proceedings of the Royal Society B-Biological Sciences 2009:276(1658).

Boyle S.A. and Samson F.B. Effects of nonconsumptive recreation on wildlife: A review. Wildlife Society Bulletin 1985:13(110).

Brown C.L., Hardy A.R., Barber J.R., Fristrup K.M., Crooks K.R., and Angeloni L.M. The Effect of Human Activities and Their Associated Noise on Ungulate Behavior. Plos One 2012:7(7):9.

Kuss, F. A review of major factors influencing plant responses to recreation impacts. Environmental Management 1986:10(5):637.

- Miller S.G., Knight R.L., and Miller C.K. Influence of Recreational Trails on Breeding Bird Communities. Ecological Applications 1998:8(162).
- Purdy K.G., Goff, G.R., Decker D.J., Pomerantz G.A., and Connelly N.A. A Guide to Managing Human Activity on a National Wildlife Refuge. New York Cooperative Fish and Wildlife Research Unit 1987.
- Riffell S.K., Gutzwiller, K.L., and Anderson S.H. Does repeated human intrusion cause cumulative declines in avian richness and abundance? Ecological Applications 1996:6(2).
- Siemers B.M. and Schaub A. Hunting at the highway: traffic noise reduces foraging efficiency in acoustic predators. Proceedings of the Royal Society B-Biological Sciences 2011:278(1712).

Great Swamp National Wildlife Refuge Final Comprehensive Conservation Plan

#### FINDING OF APPROPRIATENESS OF A REFUGE USE

Refuge Name: Great Swamp National Wildlife Refuge

Jse: Wildlife Research		
This form is not required for wildlife-dependent recreational uses, take regulated by the State described in a refuge CCP or step-down management plan approved after October 9, 1997.	e, or uses al	eady
Decision Criteria:	YES	NO
(a) Do we have jurisdiction over the use?	<b>/</b>	
(b) Does the use comply with applicable laws and regulations (Federal, State, tribal, and local)?	<b>✓</b>	ER
(c) Is the use consistent with applicable Executive orders and Department and Service policies?	<b>✓</b>	
(d) Is the use consistent with public safety?	<b>√</b>	
(e) Is the use consistent with goals and objectives in an approved management plan or oth document?	er 🗸	
(f) Has an earlier documented analysis not denied the use or is this the first time the use habeen proposed?	as 🗸	
(g) Is the use manageable within available budget and staff?	<b>√</b>	
(h) Will this be manageable in the future within existing resources?	<b>√</b>	
(i) Does the use contribute to the public's understanding and appreciation of the refuge's natural or cultural resources, or is the use beneficial to the refuge's natural or cultural resources?	<b>✓</b>	
(j) Can the use be accommodated without impairing existing wildlife-dependent recreations uses or reducing the potential to provide quality (see section 1.6D, 603 FW 1, for description), compatible, wildlife-dependent recreation into the future?	al 🗸	
Where we do not have jurisdiction over the use ("no" to (a)), there is no need to evaluate it fu control the use. Uses that are illegal, inconsistent with existing policy, or unsafe ("no" to (b), ound appropriate. If the answer is "no" to any of the other questions above, we will generall	(c), or (d)) m	ay not be
f indicated, the refuge manager has consulted with State fish and wildlife agencies. Yes	_ No_	
When the refuge manager finds the use appropriate based on sound professional judgment, must justify the use in writing on an attached sheet and obtain the refuge supervisor's concu	the refuge i	nanager
Based on an overall assessment of these factors, my summary conclusion is that the propos	sed use is:	
Not Appropriate Appropria	nte	
Refuge Manager: Date: 10	1/14	
f found to be Not Appropriate, the refuge supervisor does not need to sign concurrence if t	he use is a	new use.
f an existing use is found Not Appropriate outside the CCP process, the refuge supervisor	must sign c	oncurrenc
found to be Appropriate. The refuge supervisor must sign concurrence.	11.	
Refuge Supervisor: Jahow J. W Date: 10	1/1/14	
A compatibility determination is required before the use may be allowed.	*	rm 3-231 2/06

#### JUSTIFICATION FOR A FINDING OF APPROPRIATENESS OF A REFUGE USE

Refuge Name: Great Swamp National Wildlife Refuge

Use: Wildlife Research

#### **NARRATIVE:**

Research is conducted by colleges; Federal, State, and local agencies; non-governmental organizations; and qualified members of the general public.

The purposes of research conducted on the refuge are to further the understanding of natural resources and to improve the management of such resources on the refuge or within the National Wildlife Refuge System (Refuge System). Wildlife research opportunities on the refuge can provide insights into such topics as landscape conservation, habitat fragmentation, climate change, and other emerging issues, as well as the more traditional types of wildlife research, including inventory and monitoring techniques, land management, and understanding ecological processes. Research that supports the overall Service mission, and evaluates the best methods for protecting natural resources throughout the Refuge System and other land management agencies will be a priority. Wildlife research has therefore been found appropriate because it is consistent with the goals and objectives of the Comprehensive Conservation Plan.

### **COMPATIBILITY DETERMINATION**

# **USE**

Wildlife Research

# **REFUGE NAME**

Great Swamp National Wildlife Refuge

# **DATE ESTABLISHED**

1960

# **ESTABLISHING AND ACQUISITION AUTHORITY**

Great Swamp National Wildlife Refuge (NWR, refuge) was established primarily under the authorities of the Migratory Bird Treaty Act of 1918 (16 U.S.C. 703-711, 40 Stat. 755) and the Migratory Bird Conservation Act of 1929 (16 U.S.C. 715-715r, 45 Stat. 1222), as amended, by transfer of approximately 2,900 acres of land donated to the Federal Government by the Great Swamp Committee of the North American Wildlife Foundation.

# **REFUGE PURPOSES**

Based upon land acquisition documents and legal authorities, refuge purposes were identified as follows:

- "...for use as an inviolate sanctuary, or for any other management purpose, for migratory birds." (Migratory Bird Conservation Act of 1929; 16 U.S.C. 715d)
- "...suitable for (1) incidental fish and wildlife-oriented recreational development, (2) the protection of natural resources, (3) the conservation of endangered species or threatened species ..." (Refuge Recreation Act; 16 U.S.C. 460k-1) "the Secretary...may accept and use...real...property. Such acceptance may be accomplished under the terms and conditions of restrictive covenants imposed by donors"...(Refuge Recreation Act; 16 U.S.C. 460k-2, as amended)
- "...for the conservation of the wetlands of the Nation in order to maintain the public benefits they provide and to help fulfill international obligations contained in various migratory bird treaties and conventions ..." (Emergency Wetlands Resources Act of 1986; 16 U.S.C. 3901(b)); and,

"... to conserve (A) fish or wildlife which are listed as endangered species or threatened species ... or (B) plants ..." (Endangered Species Act of 1973; 16 U.S.C. 1534).

"...to secure for the American people of present and future generations the benefits of an enduring resource of wilderness... wilderness areas ... shall be administered for the use and enjoyment of the American people in such manner as will leave them unimpaired for future use and enjoyment as wilderness, and so as to provide for the protection of these areas, the preservation of their wilderness character, and for the gathering and dissemination of information regarding their use and enjoyment as wilderness: ..."

(Wilderness Act of 1964; Public Law 88-577; 16 U.S.C. 1131-1136)

### NATIONAL WILDLIFE REFUGE SYSTEM MISSION

The mission of the National Wildlife Refuge System (Refuge System) is to administer a national network of lands and waters for the conservation, management, and where appropriate, restoration of the fish, wildlife, and plant resources and their habitats within the United States for the benefit of present and future generations of Americans (National Wildlife Refuge System Improvement Act; 16 U.S.C. 668dd(a)(2)).

### **DESCRIPTION OF PROPOSED USE**

# (a) What is the use? Is the use a priority public use?

The use is wildlife research conducted by non-U.S. Fish and Wildlife Service (Service) personnel. Research conducted by non-Service personnel is not a priority public use of the Refuge System under the National Wildlife Refuge system Administration Act of 1966 (16 U.S.C 668dd-668ee), as amended by the National Wildlife Refuge System Improvement Act of 1997 (Public Law 105-57).

### (b) Where the use would be conducted?

The location of the research will vary depending on the individual research project that is being conducted. The entire refuge may be made available for scientific refuge. An individual research project usually is limited to a particular habitat type, plant, or wildlife species. On occasion, research projects will encompass an assemblage of habitat types, plants, or wildlife, or may span more than one refuge or include lands outside the refuge. The research location will be limited to those areas of the refuge that are absolutely necessary to conduct the research project. The refuge may limit areas available to research as necessary to ensure the protection of trust resources or reduce conflict with other compatible refuge uses. Access to study locations will be identified by refuge staff.

#### (c) When would the use be conducted?

The timing of the research will depend entirely on the approved design of individual research

projects. Scientific research will be allowed to occur on the refuge throughout the year. An individual research project could be short term in design, requiring one or two visits over the course of a few days. Other research projects could be multiple year studies that require daily visits to the study site. The timing of each individual research project will be limited to the minimum required to complete the project. If a research project occurs during the refuge hunting season, special precautions will be required and enforced to ensure the researchers safety and so that conflicts with a priority public use (hunting) will be minimized or eliminated.

#### (d) How would the use be conducted?

The methods of the research will depend entirely on the individual research project that is conducted. The methods of each research project will be reviewed and scrutinized before it will be allowed to occur on the refuge. No research project will be allowed to occur if it does not have an approved scientific method, if it negatively impacts endangered species, migratory birds, other refuge trust resources, or it comprises public health and safety. A research proposal form will be distributed to parties interested in conducting research on the refuge.

#### (e) Why is this use being proposed?

Research by non-Service personnel is conducted by colleges, universities, Federal, State, and local agencies, non-governmental organizations, and qualified members of the general public to further the understanding of the natural environment and to improve the management of the refuge's natural resources. Much of the information generated by the research is applicable to management on and near the refuge. In many cases research by non-Service personnel ensures the perception of un-biased and objective information gathering which can be important when using the research to develop management recommendations for politically sensitive issues. Additionally, universities and other Federal partners can access equipment and facilities unavailable to refuge staff for analysis of data or biological samples.

The Service will encourage and support research and management studies on refuge lands that will improve and strengthen natural resource management decisions. The refuge manager will encourage and seek research relative to approved refuge objectives that clearly improves land management and promotes adaptive management. Priority research addresses information that will better manage the nation's biological resources and is generally considered important to: agencies of the Department of Interior; the Service; the Refuge System; and State fish and Game agencies, and that addresses important management issues or demonstrates techniques for management of species and/or habitats.

The refuge also will consider research for other purposes which may not be directly relate to refuge-specific objectives, but contribute to the broader enhancement, protection, use, preservation, and management of native populations of fish, wildlife and plants, and their natural diversity within the region of flyway.

The refuge will maintain a list of research needs that will be provided to prospective researchers or organizations upon request. Refuge support of research directly related to refuge objectives may take the form of funding, in-kind services such as housing or use of other facilities, direct staff assistance with the project in the form of data collection, provision of historical records, conducting management treatments, or other assistance as appropriate.

# **AVAILABILITY OF RESOURCES**

The bulk of the cost for research is incurrence in staff time to review research proposals, coordinate with the researchers and write special use permits (SUP). In other cases, a research project may take an accumulation of weeks, as the refuge biologist must coordinate with students and advisors and accompany researchers on site visits. Because research conducted on the refuge is not constant, there may be fiscal years when little if any time is spent on managing outside research projects by refuge staff. Support includes review of the proposal by the refuge manager, deputy refuge manager and senior staff, consultation and coordination with principal researcher and field staff, issuance of SUP, and review of progress reports and other daily operational communications.

Annual costs associated with the administration of permitting research by non-service personnel are estimated below:

■ Review of research proposals, administration work, and consultation with refuge staff

GS 13 Refuge Manager: 2 days = \$923GS 12 Deputy Refuge Manager: 3 days = \$1,041

■ Review of research proposals, administration work, coordination with principal researcher and field crew, and project monitoring and review

GS 12 Visitor Services Manager: 2 days = \$617GS 12 Contaminant Biologist: 2 days = \$617GS 11 Wildlife Biologist: 10 days = \$2,573GS 4 Administrative Assistant: 1 day = \$121

■ Maintenance of housing facilities and coordination with field crew

GS 12 Deputy Refuge Manager: 3 days = \$1,041 GS 7 Maintenance Worker: 3 days = \$505

After review of the refuge budget, there are sufficient staff and funds to sustain this activity.

# **ANTICIPATED IMPACTS OF THE USE**

The Service encourages approved research to further the understanding of natural resources. Research by other than Service personnel adds greatly to the information base for refuge managers to make proper decisions. Disturbance to wildlife and vegetation by researchers could occur through observation, mist-netting, banding, and accessing the study area by foot or vehicle.

Mist-netting or other wildlife capture techniques, for example, can cause direct mortality through the capture method or in trap predation, and indirectly through capture injury or stress caused to the organism. Plant collection also can cause direct mortality of the target plant and can cause indirect mortality through the collection process.

Disturbance to wildlife and vegetation by researchers could occur through observation, a variety of wildlife capture techniques, banding, collecting blood samples, flushing wildlife, and vegetation trampling from accessing the study area by foot or vehicle. It is possible that direct or indirect mortality could result as a by-product of research activities. Mist-netting or other wildlife capture techniques, for example, can cause mortality directly through the capture method or in-trap predation, and indirectly through capture injury or stress caused to the organism. Multiple, concurrent research projects could exacerbate impacts. Additional impacts could result from abandoned research apparatus left in the field. Overall, however, allowing well-designed and properly reviewed research is likely to have very little impact on refuge wildlife populations. If the research project is conducted with professionalism and integrity, potential adverse impacts are likely to be outweighed by the knowledge gained through allowing the research. The refuge maintains a database and geographic information system based maps of current research to prevent conflicts and imposes guidelines to prevent negative impacts, such as keeping vehicles on refuge roads, prohibiting intrusive marking of vegetation, or staggering the timing of research at same sites. Most research projects are conducted on small areas; few are refuge-wide.

Project-specific stipulations outlined in each SUP will act to minimize anticipated impacts of research projects. These stipulations will prevent impacts to wetlands, water quality, soils, and hydrology, or actions which would significantly affect fish, wildlife, or habitat that the refuge was established to protect. Projects which occur within the habitat of, or include direct monitoring of, threatened and endangered species will be subject to a Section 7 informal consultation with the Service's New Jersey Field Office under the Endangered Species Act (87 Stat. 854, as amended; 16 U.S.C. 1531 et. seq). Only with the approval of the Section 7 consultation will the refuge permit research to be conducted on habitats or individuals of threatened and endangered species. Research that could adversely affect critical habitat or threatened and endangered wildlife will not be permitted.

The potential for user conflicts is minimal with research projects conducted on the refuge. Generally, most research occurs within closed areas and away from public use trails and facilities. During hunting seasons, hunters may encounter monitoring plots or other research infrastructure in the field. These encounters, however, should be infrequent and researchers are encouraged to use low profile infrastructure to prevent disturbance or vandalism of study sites. In some cases, placing signs at study sites will be appropriate.

Overall, allowing well designed and properly reviewed research to be conducted by non-Service personnel is likely to have very little impact on refuge wildlife populations or plant communities simply by the nature of most proposed studies and the pre-screening of proposals by the refuge. If the research project is conducted with professionalism and integrity, potential adverse impacts are likely to be minimal and outweighed by the knowledge gained about a species, habitat or public use. Additionally, researchers are required to present information to the refuge in the form of status reports and a final report as a condition of the SUP.

### PUBLIC REVIEW AND COMMENT

As part of the CCP process for Great Swamp NWR, this compatibility determination underwent extensive public review during a 47-day public review and comment period on the draft CCP/EA from May 14 to June 30, 2014. We announced the public review and comment period in the Federal Register and through local media announcements. During the comment and review periods, we did not receive any comments on wildlife research (see appendix I).

# **DETERMINATION (CHECK ONE BELOW):**

	Use is not compatible
X	Use is compatible with the following stipulations

# STIPULATIONS NECESSARY TO ENSURE COMPATIBILITY

All researchers will be required to submit a detailed research proposal following Service policy (Service Refuge Manual Chapter 4 Section 6). The refuge must be given at least 45 days to review proposals before initiation of research. If collection of wildlife is involved, the refuge must be given 60 days to review and decide whether to approve the proposal. Proposals will be prioritized and approved based on need, benefit, compatibility, and funding required. The decision whether to approve any research proposal will be at the sole discretion of the refuge manager.

- SUPs will be issued for all research conducted by non-Service personnel. The SUP will list all conditions that are necessary to ensure compatibility. The SUP will also identify a schedule for annual progress reports and the submittal of a final report or scientific paper. The regional refuge biologists, other Service divisions, and State agencies may be asked to review and comment on proposals.
- All researchers will be required to obtain appropriate State and Federal permits.
- All research projects will be designed to avoid significant impacts to hydrology, water quality, and soils.

- All research related SUPs will contain a statement regarding the Service's policy regarding disposition of biotic specimens. The current Service policy language in this regard (USFWS 1999) is, "You may use specimens collected under this permit, any components of any specimens (including natural organisms, enzymes, genetic material or seeds), and research results derived from collected specimens for scientific or educational purposes only, and not for commercial purposes unless you have entered into a Cooperative Research and Development Agreement (CRADA) with us. We prohibit the sale of collected research specimens or other transfers to third parties. Breach of any of the terms of this permit will be grounds for revocation of this permit and denial of future permits. Furthermore, if you sell or otherwise transfer collected specimens, any components thereof, or any products or any research results developed from such specimens or their components without a CRADA, you will pay us a royalty rate of 20 percent of gross revenue from such sales. In addition to such royalty, we may seek other damages and injunctive relief against you."
- Any research project may be terminated at any time for non-compliance with the SUP conditions, or modified, redesigned, relocated or terminated upon determination by the refuge manager that the project is causing unanticipated adverse impacts to wildlife, wildlife habitat, approved priority public uses, or other refuge management activities.
- The following language is included in all wildlife research SUPs: In consideration of being permitted to engage in the activity authorized under a permit at Great Swamp NWR, Permittee, being of lawful age, for himself and his personal representative, heirs, and next of kin, hereby releases, waives, and forever discharges the United States of America, its agents and employees, all for the purposes herein referred to as, Releasees, from any and every claim, demand, action or right of action, of whatsoever kind or nature, either in law or in equity, arising from or by reason of any bodily injury or personal injuries known or unknown, death and/or property damage resulting or to result from any injury, which may occur while engaged in the permitted activity, and covenants not to sue the Releasees, for any loss or damages, and any claim or damage therefore, on account of injury to the person or property or resulting in death of the Permittee, whether caused by the negligence of Releasees or otherwise.

# **JUSTIFICATION**

The Service encourages approved research to further understanding of refuge natural resources. In fact, one of the goals that have guided management at the refuge is to encourage scientific study and research by colleges, universities, and qualified organizations and individuals that is directed toward fulfilling refuge objectives (USFWS 1987). Research by non-Service personnel adds greatly to the information base for refuge managers to make proper decisions. To protect habitat and wildlife, researchers are required to submit detailed research proposals. Proposals are reviewed and must be approved by refuge staff prior to implementation. In addition to the

stipulations above, project-specific stipulations outlined in each SUP will act to minimize anticipated impacts of research projects. Projects which occur within the habitat of, or include direct monitoring of threatened and endangered species will be subject to an Intra-Service Section 7 consultation. Only with the approval of the Section 7 consultation will the refuge permit research to be conducted on habitats or individuals of threatened and endangered species. With the restrictions and approval process required to permit research activities this use will not prevent the refuge from meeting its purposes established by the Fish and Wildlife Act (1956) and the Emergency Wetlands Resources Act (1986) of ensuring the protection, conservation, management and restoration of the wetlands of Great Swamp NWR, or for the management and conservation of wildlife or their habitats. Stipulations will be designed to prevent impacts to migratory birds to ensure the refuge meets its obligations under the Migratory Bird Conservation Act (1929). This use will not materially interfere with, or detract from, the Wilderness purpose of the refuge, because any manipulation of habitat (e.g., collecting, disturbing, or destroying plants, animals, or parts thereof) or use of any motorized equipment will be prohibited, and wilderness terrain, including trails, will be open to foot travel only. In most cases the research will help guide refuge management to meet its purposes more effectively. For these reasons, we have determined that research conducted by non-Service personnel will not materially interfere with or detract from the mission of the Refuge System or the purposes for which the refuge was established.

SIGNATURE:	00 01	
Refuge Manager:	(Signature)	(U) / ( / ( U) (Date)
	(Signature)	(2416)
CONCURRENCE		
Regional Chief:	Sim B. Kalum	10/1/14
	(Signature)	(Date)
	•	/ /
MANDATORY 10	-YEAR REEVALUATION	NDATE: 10/1/2024_

# **LITERATURE CITED**

- USFWS. 1987. Final Environmental Impact Statement. Master Plan. Great Swamp National Wildlife Refuge, Morris County, New Jersey. Department of the Interior, USFWS, Basking Ridge, NJ.
- USFWS. 1999. Director's Order No. 109: Use of specimens collected on Fish and Wildlife Lands. March 30, 1999.

Great Swamp National Wildlife Refuge Final Comprehensive Conservation Plan

#### FINDING OF APPROPRIATENESS OF A REFUGE USE

This form is not required for wildlife-dependent recreational uses, take regulated by the State, or uses already described in a refuge CCP or step-down management plan approved after October 9, 1997.

Refuge Name: Great Swamp National Wildlife Refuge

Use: Police and Fire Training

(a) Do we have jurisdiction over the use ?	V	
(b) Does the use comply with applicable laws and regulations (Federal, State, tribal, and local)?	<b>√</b>	
(c) Is the use consistent with applicable Executive orders and Department and Service policies?	<b>√</b>	
(d) Is the use consistent with public safety?	<b>√</b>	
(e) Is the use consistent with goals and objectives in an approved management plan or other document?	<b>√</b>	
(f) Has an earlier documented analysis not denied the use or is this the first time the use has been proposed?	<b>√</b>	
(g) Is the use manageable within available budget and staff?	<b>1</b>	
(h) Will this be manageable in the future within existing resources?	<b>/</b>	
(i) Does the use contribute to the public's understanding and appreciation of the refuge's natural or cultural resources, or is the use beneficial to the refuge's natural or cultural resources?	<b>√</b>	
(j) Can the use be accommodated without impairing existing wildlife-dependent recreational uses or reducing the potential to provide quality (see section 1.6D, 603 FW 1, for description), compatible, wildlife-dependent recreation into the future?	<b>✓</b>	
Where we do not have jurisdiction over the use ("no" to (a)), there is no need to evaluate it furth control the use. Uses that are illegal, inconsistent with existing policy, or unsafe ("no" to (b), (c), ound appropriate. If the answer is "no" to any of the other questions above, we will generally in the control of the other questions.	or (d)) n	nay not be
f indicated, the refuge manager has consulted with State fish and wildlife agencies. Yes 🔽	No	
Mhen the refuge manager finds the use appropriate based on sound professional judgment, the must justify the use in writing on an attached sheet and obtain the refuge supervisor's concurre		manager
Based on an overall assessment of these factors, my summary conclusion is that the proposed	use is:	
Not Appropriate Appropriate	1	
Refuge Manager. Date: 10/1	114	
found to be Not Appropriate, the refuge supervisor does not need to sign concurrence if the	use is a	new use.
f an existing use is found Not Appropriate outside the CCP process, the refuge supervisor mu	ist sign c	oncurrenc
f found to be Appropriate the refuge supervisor must sign concurrence.  Refuge Supervisor:   Date: 10/	dia	
Date.	1	
A compatibility determination is required before the use may be allowed.		orm 3-231 2/06

#### JUSTIFICATION FOR A FINDING OF APPROPRIATENESS OF A REFUGE USE

Refuge Name: Great Swamp National Wildlife Refuge

**Use:** Police and Fire Training

#### **NARRATIVE:**

The use is to allow local police and fire personnel to conduct training exercises on the refuge. Training would be conducted at various times of the year during both day and night depending upon the needs of the refuge, the availability of approved locations, and the schedule of local police and fire departments. Local police and fire personnel would use the refuge for various training exercises including, but not limited to, search and rescue, rapid intervention, hostage rescue, and high-risk warrant service. In buildings planned for disposal, increasingly aggressive tactics (such as breaking in doors or windows or venting roofs) would be allowed as the date for demolition approaches. Training exercises would need to be cleared with the refuge manager in advance and are administered through a Special Use Permit (SUP). Local police and fire personnel would then be responsible for conducting the exercises in the manner and at the location(s) previously agreed upon. Police and fire personnel are covered by their own liability insurance. The refuge is named as an additional insured.

The refuge occasionally works with local emergency responders and benefits directly from their services. In the densely suburbanized areas that surround the refuge, training locations are in short supply and high demand. The refuge, however, has numerous locations that are suitable for emergency responder training. Refuge buildings planned for disposals are especially well suited for this type of training since they are vacant, readily available, and can be used with force without fear of damage. The familiarity gained when using refuge lands and structures for training benefits the refuge in the event there were a real emergency involving such lands or structures. The highly visible presence of police and fire personnel in and around abandoned refuge buildings may serve as a deterrent to unauthorized activity which has been a problem in the past. Putting these otherwise useless structures to good use prior to their removal may also engender support for the refuge's ongoing land acquisition program. Refuge law enforcement staff have been invited to participate in training exercises and have benefitted from these additional opportunities. Finally, the goodwill generated by providing training opportunities to local emergency responders serves to strengthen the refuge's relationship with these important partners.

While this use does not directly contribute to the public's understanding and appreciation of resources, it does not detract from the refuge fulfilling their establishing purposes of supporting research, habitats and wildlife.

#### **COMPATIBILITY DETERMINATION**

#### **USE**

Police and Fire Training

## **REFUGE NAME**

Great Swamp National Wildlife Refuge

## DATE ESTABLISHED

1960

# **ESTABLISHING AND ACQUISITION AUTHORITY**

Great Swamp National Wildlife Refuge (NWR, refuge) was established primarily under the authorities of the Migratory Bird Treaty Act of 1918 (16 U.S.C. 703-711, 40 Stat. 755) and the Migratory Bird Conservation Act of 1929 (16 U.S.C. 715-715r, 45 Stat. 1222), as amended, by transfer of approximately 2,900 acres of land donated to the Federal Government by the Great Swamp Committee of the North American Wildlife Foundation.

# REFUGE PURPOSES

Based upon land acquisition documents and authorities, refuge purposes were identified as follows:

- "...for use as an inviolate sanctuary, or for any other management purpose, for migratory birds." (Migratory Bird Conservation Act of 1929; 16 U.S.C. 715d)
- "...suitable for (1) incidental fish and wildlife-oriented recreational development, (2) the protection of natural resources, (3) the conservation of endangered species or threatened species ..." (Refuge Recreation Act; 16 U.S.C. 460k-1) "the Secretary...may accept and use...real...property. Such acceptance may be accomplished under the terms and conditions of restrictive covenants imposed by donors"...(Refuge Recreation Act; 16 U.S.C. 460k-2, as amended)
- "...for the conservation of the wetlands of the Nation in order to maintain the public benefits they provide and to help fulfill international obligations contained in various migratory bird treaties and conventions ..." (Emergency Wetlands Resources Act of 1986; 16 U.S.C. 3901(b)); and,

"... to conserve (A) fish or wildlife which are listed as endangered species or threatened species .... or (B) plants ..." (Endangered Species Act of 1973; 16 U.S.C. 1534).

"...to secure for the American people of present and future generations the benefits of an enduring resource of wilderness ... wilderness areas ... shall be administered for the use and enjoyment of the American people in such manner as will leave them unimpaired for future use and enjoyment as wilderness, and so as to provide for the protection of these areas, the preservation of their wilderness character, and for the gathering and dissemination of information regarding their use and enjoyment as wilderness: ... " (Wilderness Act of 1964; Public Law 88-577; 16 U.S.C. 1131-1136)

# NATIONAL WILDLIFE REFUGE SYSTEM MISSION

The mission of the National Wildlife Refuge System (Refuge System) is to administer a national network of lands and waters for the conservation, management, and where appropriate, restoration of the fish, wildlife, and plant resources and their habitats within the United States for the benefit of present and future generations of Americans (National Wildlife Refuge System Improvement Act; 16 U.S.C. 668dd(a)(2)).

## **DESCRIPTION OF PROPOSED USE**

#### (a) What is the use? Is the use a priority public use?

The use is to allow local police and fire personnel to conduct training exercises on the refuge. This is not a priority public use (National Wildlife Refuge System Improvement Act of 1997; Public Law 105-57).

#### (b) Where would the use be conducted?

Training would be allowed only in pre-approved locations including, but not limited to, refuge buildings planned for disposal.

#### (c) When would the use be conducted?

Training would be conducted at various times of the year during both day and night depending upon the needs of the refuge, the availability of approved locations, and the schedule of local police and fire departments.

#### (d) How would the use be conducted?

Local police and fire personnel would use the refuge for various training exercises including, but not limited to, search and rescue, rapid intervention, hostage rescue, and high-risk warrant service. In buildings planned for disposal, increasingly aggressive tactics (such as breaking in doors or windows or venting roofs) would be allowed as the date for demolition approaches.

Training exercises would need to be cleared with the refuge manager in advance and are administered through a Special Use Permit (SUP). Local police and fire personnel would then be responsible for conducting the exercises in the manner and at the location(s) previously agreed upon. Police and fire personnel are covered by their own liability insurance. The municipality is required to include the refuge as an additional insured party to relieve the Federal Government of all tort liability.

#### (e) Why is this use being proposed?

Local police and fire personnel are constantly training to improve their skills in an effort to better protect themselves and the public when responding to emergencies. The refuge frequently works with local emergency responders and benefits directly from their services. In the densely suburbanized areas that surround the refuge, training locations are in short supply and high demand. The refuge, however, has numerous locations that are suitable for emergency responder training. Refuge buildings planned for disposals are especially well suited for this type of training since they are vacant, readily available, and can be used with force without fear of damage. The familiarity gained when using refuge lands and structures for training benefits the refuge in the event there were a real emergency involving such lands or structures. The highly visible presence of police and fire personnel in and around abandoned refuge buildings may serve as a deterrent to unauthorized activity which has been a problem in the past. Putting these otherwise useless structures to good use prior to their removal may also engender support for the refuge's ongoing land acquisition program. Refuge law enforcement staff have been invited to participate in training exercises and have benefitted from these additional opportunities. Finally, the goodwill generated by providing training opportunities to local emergency responders serves to strengthen the refuge's relationship with these important partners. This use was found compatible in a compatibility determination (CD) issued in 2004.

# **AVAILABILITY OF RESOURCES**

The resources necessary to provide and administer this use are available within the current and anticipated refuge budgets. Staff time associated with administration of this use is related to coordinating with local police and fire personnel, preparing SUPs for this use every year, reevaluating the appropriateness and compatibility of this use every 10 years, and monitoring to ensure that the conditions and stipulations of the SUPs and CD are followed. The deputy refuge manager has primary responsibility for these duties which require approximately one work day per year. The refuge's law enforcement officer occasionally participates in training exercises which occupy approximately one work day per year.

GS-12 Deputy Refuge Manager: 1 day = \$347
 GL-09 Federal Wildlife Officer: 1 day = \$213
 Total = \$560

# ANTICIPATED IMPACTS OF THE USE

The use under consideration has been occurring on the refuge with negligible impacts since 2003. Sites have been and will continue to be selected that minimize impacts to refuge operations and resources and to neighboring properties. Abandoned buildings are generally not considered wildlife habitat, however, all buildings will be checked for the presence of wildlife, especially owls and bats, before being approved for use.

# PUBLIC REVIEW AND COMMENT

As part of the CCP process for Great Swamp NWR, this compatibility determination underwent extensive public review during a 47-day public review and comment period on the draft CCP/EA from May 14 to June 30, 2014. We announced the public review and comment period in the Federal Register and through local media announcements. During the comment and review periods, we did not receive any comments on police and fire training (see appendix G).

# **DETERMINATION (CHECK ONE BELOW):**

	Use is not compatible
X	Use is compatible with the following stipulations

# STIPULATIONS NECESSARY TO ENSURE COMPATIBILITY

- This use is administered through SUPs issued to local police and fire departments every year. Stipulations are listed as "Special Conditions" in the SUP.
  - O Stipulations/special conditions for police training are as follows:
    - No ammunition will be allowed in firearms. Paintballs or other non-lethal training ammunition are allowed.
    - Local police will be responsible for alerting neighbors and other interested parties in advance of training.
    - The refuge will provide access to the building(s) and local police will be required to restore building(s) to previous locked/boarded/secured condition.
    - Local police must coordinate with refuge manager prior to scheduling activities to ensure facilities are available and that the nature of training and the equipment planned for use is appropriate.
    - Nighttime access to the refuge is permitted.
    - A brief report of the training program's purpose and the number of officers involved will be provided to the refuge manager within 2 weeks following each training session.

- On average, no more than one training exercise will be allowed per month.
   Exceptions may be allowed by the refuge manager.
- Training should be conducted so as to minimize damage to buildings and property and disturbance to wildlife and neighbors. This condition may be waived in advance by the refuge manager on a case-by-case basis.
   Windows and doors should not be broken without specific advance permission from the refuge manager.
- The refuge reserves the right to postpone or cancel any activity that may interfere with public safety or refuge management activities. Access to the refuge will not be permitted during the annual refuge deer hunt.
- All other refuge rules and regulations remain in force.
- o Stipulations/special conditions for fire training are as follows:
  - Local fire department must coordinate with refuge manager at least 14 days prior to scheduling activities to ensure facilities are available.
  - Permittee must have a copy of their SUP with them at all times and present it as requested.
  - Permittee must avoid damage to the grounds and exterior of building(s) (i.e. ruts from vehicles; exterior doors, windows, and roof must remain intact). Local fire department is responsible for ensuring that the site is restored to its previous condition as necessary.
  - The refuge manager may authorize more realistic training scenarios involving more destructive tactics (i.e. breaking in a door or window or venting a roof) in structures soon to be demolished.
  - Heavy equipment may be parked at the Wildlife Observation Center in a manner that will not block access for other vehicles. No parking is allowed in the Wilderness Area. Off-road driving is prohibited.
  - Local fire department is responsible for contacting surrounding police, fire, emergency services, neighbors, etc. as necessary in advance to alert them of their activities.
  - Smoke will only be generated by a U.S. Environmental Protection Agency approved device and without fire hazard to the building.
  - The refuge reserves the right to postpone or cancel any activity that may interfere with public safety or refuge management activities.

# **JUSTIFICATION**

Allowing local police and fire personnel to train on the refuge provides multiple tangible benefits. Most importantly, refuge lands, facilities, visitors, and resident staff benefit from the enhanced emergency response skills developed through such training. In addition to improved response capabilities, the refuge benefits from the greater familiarity of local emergency

# Great Swamp National Wildlife Refuge Final Comprehensive Conservation Plan

responders with its lands and facilities in the event of an actual emergency. Highly visible police and fire presence may provide a deterrent effect for vandal-prone abandoned refuge buildings. refuge law enforcement staff have benefitted from participating in training exercises. Also, the goodwill generated by allowing training opportunities serves to strengthen the refuge's close and ongoing relationship with these important partners. Since this use has been allowed, four to six training exercises have been held on the refuge each year with negligible impacts to refuge resources.

Allowing the continuation of police and fire training at Great Swamp NWR will not materially interfere with or detract from the fulfillment of the Refuge System mission or the purposes of the refuge.

# Refuge Manager: CONCURRENCE: Regional Chief: (Signature) (Signature) (Date) MANDATORY 10-YEAR REEVALUATION DATE: (10/1/2014

#### FINDING OF APPROPRIATENESS OF A REFUGE USE

This form is not required for wildlife-dependent recreational uses, take regulated by the State, or uses already described in a refuge CCP or step-down management plan approved after October 9, 1997.

Refuge Name: Great Swamp National Wildlife Refuge

Use: National Weather Service Sensor

**Decision Criteria:** 

(a) Do we have jurisdiction over the use?	Y	-	
(b) Does the use comply with applicable laws and regulations (Federal, State, tribal, and local)?	<b>√</b>		
(c) Is the use consistent with applicable Executive orders and Department and Service policies?	<b>√</b>		L)
(d) Is the use consistent with public safety?	<b>√</b>		
(e) Is the use consistent with goals and objectives in an approved management plan or other document?	<b>√</b>		
(f) Has an earlier documented analysis not denied the use or is this the first time the use has been proposed?	<b>√</b>		
(g) Is the use manageable within available budget and staff?	<b>√</b>		
(h) Will this be manageable in the future within existing resources?	<b>√</b>		
(i) Does the use contribute to the public's understanding and appreciation of the refuge's natural or cultural resources, or is the use beneficial to the refuge's natural or cultural resources?	<b>✓</b>		
(i) Can the use be accommodated without impairing existing wildlife-dependent recreational uses or reducing the potential to provide quality (see section 1.6D, 603 FW 1, for description), compatible, wildlife-dependent recreation into the future?	<b>√</b>		ď
Where we do not have jurisdiction over the use ("no" to (a)), there is no need to evaluate it furth control the use. Uses that are illegal, inconsistent with existing policy, or unsafe ("no" to (b), (c) found appropriate. If the answer is "no" to any of the other questions above, we will generally	, or (d)) m	nay not	be
If indicated, the refuge manager has consulted with State fish and wildlife agencies. Yes 🗸	No_		
When the refuge manager finds the use appropriate based on sound professional judgment, the must justify the use in writing on an attached sheet and obtain the refuge supervisor's concurre		nanage	эг
Based on an overall assessment of these factors, my summary conclusion is that the proposed	use is:		
Not Appropriate Appropriate	1		
Refuge Manager: Date: 10 (	114		
If found to be Not Appropriate, the refuge supervisor does not need to sign concurrence if the	use is a	new us	e.
If an existing use is found Not Appropriate outside the CCP process, the refuge supervisor mu	ust sign c	oncurre	nce
If found to be Appropriate, the refuge supervisor must sign concurrence.	/ /		
Refuge Supervisor: Jaka Say ka Date: 10	1/14		
A compatibility determination is required before the use may be allowed.	FWS Fo	rm 3-2 706	2319

#### JUSTIFICATION FOR A FINDING OF APPROPRIATENESS OF A REFUGE USE

Refuge Name: Great Swamp National Wildlife Refuge

**Use:** Operation and maintenance of National Weather Service Automated Precipitation Sensor

#### **NARRATIVE**

This use is an National Weather Service (NWS) precipitation sensor that is an unobtrusive brown cylinder approximately 12 inches in diameter and 10 feet tall with a 4-foot radio antenna projecting from the top. The sensor is powered by a small solar panel attached to the side of the cylinder. The unit automatically sends precipitation data to an automated flood warning system receiving station by radio uplink. The data is made available to the public for viewing and download in near real-time from an NWS website. The NWS Meteorologist-In-Charge currently stationed at the Weather Forecast Office, Philadelphia/Mount Holly, New Jersey is responsible for coordinating activities with the refuge manager.

This sensor is very small and provides valuable information for the refuge, NWS, and public.

#### **COMPATIBILITY DETERMINATION**

# <u>USE</u>

Operation and maintenance of National Weather Service Automated Precipitation Sensor

# **REFUGE NAME**

Great Swamp National Wildlife Refuge

# **DATE ESTABLISHED**

1960

# **ESTABLISHING AND ACQUISITION AUTHORITY**

Great Swamp National Wildlife Refuge (NWR, refuge) was established primarily under the authorities of the Migratory Bird Treaty Act of 1918 (16 U.S.C. 703-711, 40 Stat. 755) and the Migratory Bird Conservation Act of 1929 (16 U.S.C. 715-715r, 45 Stat. 1222), as amended, by transfer of approximately 2,900 acres of land donated to the Federal Government by the Great Swamp Committee of the North American Wildlife Foundation.

# **REFUGE PURPOSES**

Based upon land acquisition documents and authorities, refuge purposes were identified as follows:

- "...for use as an inviolate sanctuary, or for any other management purpose, for migratory birds." (Migratory Bird Conservation Act of 1929; 16 U.S.C. 715d)
- "...suitable for (1) incidental fish and wildlife-oriented recreational development, (2) the protection of natural resources, (3) the conservation of endangered species or threatened species ..." (Refuge Recreation Act; 16 U.S.C. 460k-1) "the Secretary...may accept and use...real...property. Such acceptance may be accomplished under the terms and conditions of restrictive covenants imposed by donors"...(Refuge Recreation Act; 16 U.S.C. 460k-2, as amended)
- "...for the conservation of the wetlands of the Nation in order to maintain the public benefits they provide and to help fulfill international obligations contained in various migratory bird treaties and conventions ..." (Emergency Wetlands Resources Act of 1986; 16 U.S.C. 3901(b)); and,
- "... to conserve (A) fish or wildlife which are listed as endangered species or threatened species .... or (B) plants ..." (Endangered Species Act of 1973; 16 U.S.C. 1534).

"...to secure for the American people of present and future generations the benefits of an enduring resource of wilderness... wilderness areas ... shall be administered for the use and enjoyment of the American people in such manner as will leave them unimpaired for future use and enjoyment as wilderness, and so as to provide for the protection of these areas, the preservation of their wilderness character, and for the gathering and dissemination of information regarding their use and enjoyment as wilderness: ... "(Wilderness Act of 1964; Public Law 88-577; 16 U.S.C. 1131-1136)

# NATIONAL WILDLIFE REFUGE SYSTEM MISSION

The mission of the National Wildlife Refuge System (Refuge System) is to administer a national network of lands and waters for the conservation, management, and where appropriate, restoration of the fish, wildlife, and plant resources and their habitats within the United States for the benefit of present and future generations of Americans (National Wildlife Refuge System Improvement Act; 16 U.S.C. 668dd(a)(2)).

# **DESCRIPTION OF PROPOSED USE**

#### (a) What is the use? Is the use a priority public use?

The use is the operation and maintenance of an automated radio-linked precipitation sensor on the grounds of Refuge Headquarters by the National Weather Service (NWS). The sensor is part of NWS' "Integrated Flood Observing and Warning System" (IFLOWS) and "Automated Flood Warning System" (AFWS). This is not a priority public use (National Wildlife Refuge System Improvement Act of 1997; Public Law 105-57).

#### (b) Where would the use be conducted?

The sensor is located on the lawn approximately 60 feet behind Refuge Headquarters.

#### (c) When would the use be conducted?

The sensor was installed in January of 1988 and has been in continuous use since then. Approximately once per year, NWS personnel or their contractors perform maintenance on the unit.

#### (d) How would the use be conducted?

The sensor apparatus itself is an unobtrusive brown cylinder approximately 12 inches in diameter and 10 feet tall with a 2-foot "top hat" type antenna projecting from the top. The sensor is powered by a small solar panel attached to the side of the cylinder. The unit automatically sends precipitation data to an AFWS receiving station by radio uplink. The data is made available to the public for viewing and download in near real-time from an NWS Web site. The NWS meteorologist-in-charge currently stationed at the Weather Forecast Office, Philadelphia/Mount Holly, New Jersey is responsible for coordinating activities with the refuge manager.

#### (e) Why is this use being proposed?

NWS requested placement of the sensor on the refuge in the late-1980s as part of the expansion of its IFLOWS system to better monitor precipitation and forecast flooding within the Passaic River Basin. The refuge allowed installation of the sensor primarily as a public service to facilitate the protection of life and property in downstream communities. The refuge also uses data from the sensor to monitor precipitation patterns and supplement management programs and decision-making. Headquarters was chosen as the location for the sensor given the security a regularly staffed facility provides such expensive equipment at no additional effort or expense. This use was found compatible in a compatibility determination (CD) issued in 2004.

## **AVAILABILITY OF RESOURCES**

The resources necessary to provide and administer this use are available within the current and anticipated refuge budgets. Staff time associated with administration of this use is related to coordinating with the NWS meteorologist-in-chief or their staff, preparing a Special Use Permit (SUP) for this use every 5 years, reevaluating the appropriateness and compatibility of this use every 10 years, and monitoring to ensure that the conditions and stipulations of the SUP and CD are followed. The deputy refuge manager has primary responsibility for these duties which require approximately one work day per year.

1 day = \$347

• GS-12 Deputy Refuge Manager:

# ANTICIPATED IMPACTS OF THE USE

The use under consideration has been occurring continuously on the refuge with no apparent impacts since 1988. The sensor apparatus is located in an area of mowed lawn behind Refuge Headquarters and has a footprint of less than one square foot. This location was specifically chosen to prevent conflicts with refuge operations, to avoid potential disturbances, aesthetic or otherwise, and to provide some measure of protection for the expensive equipment. The sensor is a short walk from designated parking areas and access for maintenance is done by foot with no impact to refuge resources.

# PUBLIC REVIEW AND COMMENT

As part of the CCP process for Great Swamp NWR, this compatibility determination underwent extensive public review during a 47-day public review and comment period on the draft CCP/EA from May 14 to June 30, 2014. We announced the public review and comment period in the Federal Register and through local media announcements. During the comment and review periods, we did not receive any comments on the weather sensor (see appendix I).

# **DETERMINATION (CHECK ONE BELOW):**

	Use is not compatible
X	Use is compatible with the following stipulations

# STIPULATIONS NECESSARY TO ENSURE COMPATIBILITY

- NWS' use of the sensor is administered through a SUP issued every 5 years. Stipulations are listed as "Special Conditions" in the SUP.
  - The refuge manager should be contacted in advance prior to any personnel visiting the sensor for any purpose (e.g., routine maintenance, emergency repairs, etc.).
  - o Routine maintenance should be performed during regular business hours.
  - The refuge manager should be notified within 60 days should operation of the sensor be discontinued. The sensor should be removed from the refuge within 60 days following such notification. NWS must restore the site to the refuge manager's satisfaction following removal.


#### **JUSTIFICATION**

Use and maintenance of NWS' precipitation sensor has resulted in no apparent impacts to refuge resources for nearly 25 years. Since no modifications to the sensor or its maintenance are anticipated, impacts and disturbance should remain negligible in the future. The sensor is an important node in NWS' IFLOWS system, providing data used to monitor precipitation and forecast flooding within the Passaic River Basin. IFLOWS serves a critical function in protecting public safety and property within the Basin, including the refuge. Data from the sensor has also been helpful to the refuge in monitoring precipitation patterns and supplementing management programs and decision-making. Such information may also prove valuable for monitoring potential climatic changes. Allowing this use also strengthens the partnership between the Service and NWS for the benefit of both bureaus and the general public.

Allowing the continued use of NWS' precipitation sensor at Great Swamp NWR will not materially interfere with or detract from the fulfillment of the Refuge System mission or the purposes of the refuge.

SIGNATURE:	04 - 01	
Refuge Manager:	Stuly James	10/1/14
	(Signature)	(Date)
CONCURRENC		
Regional Chief:	Dow B. Ken	10/1/14
	(Signature)	(Date)
MANDATORY 1	0-YEAR REEVALHATIC	ON DATE: 10/1/2024

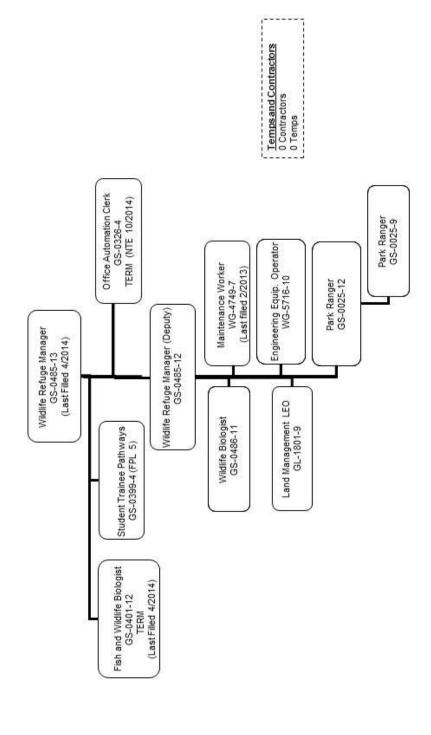
# Appendix D



USFWS Tree Swallow

# **Organizational Charts for Great Swamp National Wildlife** Refuge

U.S. Fish and Wildlife Service Great Swamp National Wildlife Refuge Current





Temps and Contractors
1 Contractor
2 Temps Facility Manager GS-1640-11 Park Ranger GS-0025-5 (0.5 FTE) Park Ranger GS-0025-7 (FPL 9) Administrative Assistant GS-0303-5/7 Great Swamp National Wildlife Refuge Proposed CCP Management Direction U.S. Fish and Wildlife Service Engineering Equip. Operator WG-5716-10 Maintenance Worker WG-4749-7 Park Ranger GS-0025-12 Wildlife Refuge Manager (Deputy) GS-0485-12 Wildlife Refuge Manager GS-0485-13 Land Management LEO GL-1801-9 Park Ranger GS-0025-5/7 Wildlife Biologist GS-0486-11 Fish and Wildlife Biologist GS-0401-12 Wildlife Biologist GS-0486-7/9



# Appendix E



**Finding of No Significant Impact** 

# **Finding of No Significant Impact**

In May 2014, the U.S. Fish and Wildlife Service (Service) published the Great Swamp National Wildlife Refuge (NWR) draft Comprehensive Conservation Plan and Environmental Assessment (CCP/EA), which is hereby incorporated by reference. Great Swamp NWR was established in 1960, by Secretarial Action, "...for use as an inviolate sanctuary, or for any other management purpose, for migratory birds." The first lands were donated in 1964. The Great Swamp Wilderness Act of 1968 added a Wilderness purpose; for the "use and enjoyment of the American people in a way that will leave those areas unimpaired to future use and enjoyment as wilderness;" to 3,660 acres of land east of Long Hill Road. Since 1964, the refuge has grown to 7,768 acres.

The Great Swamp NWR draft CCP/EA outlines four alternatives for managing the refuge over the next 15 years. It carefully considers their direct, indirect, and cumulative impacts on the environment and their potential contribution to the mission of the National Wildlife Refuge System (Refuge System). The draft CCP/EA restates the refuge's purposes, creates a vision for the next 15 years, and proposes five goals to be achieved through plan implementation. Alternative B is identified as the Service-preferred alternative. Chapter 3 in the draft CCP/EA details the respective goals, objectives, and strategies for each of the three alternatives, and chapter 4 of the draft CCP/EA describes the consequences of implementing those actions under each alternative. The draft plan's appendixes provide additional information supporting the assessment and specific proposals in alternative B. A brief overview of each alternative follows:

## Alternative A (Current Management)

This alternative satisfies the National Environmental Policy Act (NEPA) requirement of a "no action" alternative, which we define as "continuing current management." It describes our existing management priorities and activities, and serves as a baseline for comparing and contrasting alternatives B and C. It would maintain our present levels of approved refuge staffing and the biological and visitor programs now in place. We would continue to manage for and maintain a diversity of habitats, including forests, wetlands, grasslands, and scrub-shrub on the refuge. The refuge would continue to provide an active visitor use program that supports environmental education and interpretation, hunting, and wildlife observation and photography.

#### Alternative B (Enhance Biological Diversity and Public Use Opportunities)

This alternative is the Service-preferred alternative. It combines the actions we believe would most effectively achieve the refuge's purposes, vision, and goals, and respond to the issues raised during the scoping period. It emphasizes the management of specific refuge habitats to support species of conservation concern in the Great Swamp region. In particular, it emphasizes habitat for priority bird species and Federal trust species, including the bog turtle and Indiana bat. This includes the consolidation of small patches of managed grassland and scrub-shrub habitat to promote wildlife use, increase connectivity, decrease fragmentation, increase maintenance efficiency, and reduce associated costs. In addition, alternative B strives to promote wildlife-dependent public uses, including additional deer and turkey hunting opportunities; expands wildlife observation, and photography opportunities; initiates new opportunities to reach nearby

urban populations; and increases the number of interpretive program and environmental education opportunities.

#### Alternative C (Emphasis on Maximizing Natural Regeneration)

Alternative C would focus on allowing natural succession or regeneration to occur to maximum extent practical. This would require active management in areas known to support priority refuge species and consolidation of managed grassland and scrub-shrub habitats to areas along Pleasant Plains Road for wildlife viewing. Alternative C focuses on those wildlife-dependent public uses that are currently offered.

#### Alternative D (Focus on Expansion of Priority Public Uses)

Alternative D would focus on allowing additional public uses and focusing habitat management on maintaining wildlife viewing opportunities. We would emphasize managing for open habitats, maintaining open water habitat within impoundments, and aggressively expand partnerships for conservation initiatives. We would open specific areas of the refuge to fishing, expand deer and turkey hunting opportunities, expand the public use infrastructure, and increase outreach and publicity.

We distributed the draft CCP/EA for a 47-day period of public review and comment from May 14 to June 30, 2014. We received 88 letters, calls, or emails representing individuals, organizations, and State agencies, and had approximately 40 people attend two public meetings held on June 11 and 12, 2014. Appendix G in the final CCP includes a summary of those comments and our responses to them.

After reviewing the proposed management actions, and considering all substantive public comments and our responses to them, we have determined that the analysis in the EA is sufficient to support our findings. We are selecting alternative B, as presented in the draft CCP/EA with the following changes recommended by the planning team, to implement as the final CCP. Changes we made in the final CCP include the following:

- We determined that we will not move forward on the proposed parking area on White Bridge Road.
- We corrected all format and typographical errors that were brought to our attention.

We conclude that alternative B, with the above changes, in comparison to the other two alternatives will: (1) best fulfill the mission of the Refuge System; (2) best achieve the refuge's purpose, vision, and goals; (3) best maintain and, where appropriate, restore the refuge's ecological integrity; (4) best address the major issues identified during the planning process; and (5) be most consistent with the principles of sound fish and wildlife management. Specifically, in comparison to the other three alternatives, alternative B provides the biggest increase in the diversity, integrity, and health of high-quality habitats through enhanced habitat management. It also provides the most reasonable and effective improvements to existing public use programs that are in demand, with minimal impacts to wildlife and habitats. The plans to increase staffing and improve and expand infrastructure are reasonable, feasible, and will result in the most efficient management of the refuge and best serve the American public.

We have reviewed the predicted beneficial and adverse impacts with alternative B that are presented in chapter 4 of the draft CCP/EA, and compared them to the other alternatives. We specifically reviewed the context and intensity of those predicted impacts over the short- and long-term, and considered the cumulative effects. The review of each of the NEPA factors to assess whether there will be significant environmental effects is summarized here (40 C.F.R. 1508.27).

- (1) Beneficial and adverse effects: We expect the final CCP (alternative B) management actions to benefit both the wildlife and habitats at Great Swamp NWR. Important examples include efforts to reduce forest fragmentation, and management of a variety of other habitats on the refuge to benefit breeding and migrating songbirds, waterfowl, and raptors, as well as amphibians, reptiles, and mammals of conservation concern. Except for restoring some habitat to a natural state and consolidation of smaller managed parcels into larger contiguous patches, benefits will not result from any major change in management strategy; rather, they will be incremental to the effects of current management. As stated in the draft CCP/EA, we will complete any additional compliance with applicable laws before implementing any restoration of the impoundments. Therefore, we do not anticipate any significant beneficial or adverse effect on the human environment.
- (2) Public health and safety: We expect the good safety record of the refuge to continue based on the protective actions provided in the stipulations of the compatibility determination for each of the authorized public uses on the refuge. There should be no significant impact on public health and safety from the implementation of the CCP.
- (3) Unique characteristics of the area: The primary, unique characteristic of Great Swamp NWR is its large forest tracts in the highly urbanized and suburban nature of New Jersey as well as in proximity to New York City. The environmental interpretation and education opportunities in this location provide unique opportunities to reach urban populations with a wildlife conservation message. As in (1), the benefits will be incremental to the effects of the ongoing management measures originally instituted to protect these resources. Thus, we do not expect these incremental benefits to result in a significant impact on the human environment.
- (4) Highly controversial effects: The management actions in the final CCP such as invasive species control, habitat restoration, deer control, and wildlife-dependent recreational uses are time-tested measures. Their effects on the refuge are widely known from past management and monitoring. There is no scientific controversy over what these effects will be; thus, there is little risk of any unexpectedly significant effects on the environment.
- (5) Highly uncertain effects or unknown risks: The management actions in the final CCP are evolutionary. They are mostly refinements of the existing management measures that we have used for many years. We will implement a comprehensive monitoring program to reassess the effectiveness of each planned improvement. With the data available on the current management results and the system in place to adjust for any unplanned effect, we do not find a high degree of uncertainty or unknown risk that the CCP will cause any significant impact on the environment.

- (6) Precedent for future actions with significant effects: The purpose of the CCP is to establish the precedent for managing the refuge for up to 15 years. The effects of that management are designed as gradual improvements over the existing conditions, not global changes. For example, strategies such as expanding environmental education and forest will be completed over several years. Therefore, we do not expect this precedent to cause any significant impact on the environment.
- (7) Cumulatively significant impacts: The CCP provides the programmatic, long-term management plan for the refuge. We plan to coordinate with surrounding land managers to promote common goals such as managing wildlife, habitat, and public use to minimize potential conflicts. Our management jurisdiction is limited, however, to the refuge lands, and we do not foresee any of the coordinated activities rising to the level of a significant effect on the environment. Within the term of the CCP, we intend to pursue additional projects such as constructing a boardwalk, wildlife observation tower, additional trails, and expanding the refuge administrative offices. We will examine the cumulative effects of all projects under the CCP before they are approved, and we will conduct whatever level of additional NEPA review is warranted.
- (8) Effects on scientific, cultural, or historical resources: Evaluation of archaeological resources presented in the draft CCP/EA showed no significant impacts on these resources from the planned management activities. Service archaeologists in the Northeast Regional Office keep an inventory of known sites and structures, and ensure that we consider them in planning new ground-disturbing or structure-altering changes to the refuge. Throughout the implementation of the CCP, we will continue to consult with the New Jersey Historic Preservation Office on any ground-disturbing activities (e.g., expanding administrative offices) and other projects that might affect cultural resources.
- (9) Effects on Endangered Species Act (ESA)-listed species and habitats: We have contacted the Service's New Jersey Ecological Services Field Office under Section 7 of the ESA. The ESA-listed, bog turtle and Indiana bat have been documented to occur on the refuge. Our management actions are designed to preserve and improve the existing habitat for these species. Therefore, we anticipate that CCP actions are not likely to effect ESA resources.
- (10) Threat of violating any environmental law: Our habitat management actions are designed to benefit the environment. They will comply with all applicable protections such as the Clean Water Act and the Clean Air Act. Pursuant to the National Wildlife Refuge System Administration Act (16 U.S.C. 668dd(e)(3), 668dd(m)), our public hunting and fishing programs under the CCP requires all participants to comply with State regulations. We do not anticipate a threat that the CCP will violate any environmental law or cause any significant impact on the environment.

Based on this review, we find that implementing alternative B will not have a significant impact on the quality of the human environment, in accordance with Section 102(2)(c) of NEPA. Therefore, we have concluded that an Environmental Impact Statement is not required, and this FONSI is appropriate and warranted.

Deborah Rocque
Acting Regional Director U.S. Fish and Wildlife Service

Hadley, Massachusetts

6 007 2014

# Appendix F



**Endangered Species Act, Section 7 Consultation** 

#### INTRA-SERVICE SECTION 7 BIOLOGICAL EVALUATION FORM

## **Originating Person:**

Steven Henry, Acting Refuge Manager Great Swamp National Wildlife Refuge 241 Pleasant Plains Road Basking Ridge, NJ 07920

**Telephone Number:** (413) 253-8688

Date:

- I. Region: R5
- II. Service Activity (Program): Management direction from the Great Swamp National Wildlife Refuge Comprehensive Conservation Plan (CCP)
- III. Pertinent Species and Habitat:
  - A. Listed species and/or their critical habitat within the action area:

Bog Turtle (*Clemmys* [*Glyptemys*] *muhlenbergii*) Indiana Bat (*Myotis sodalis*)

B. Proposed species and/or proposed critical habitat within the action area:

Northern long-eared bat (Myotissepentrionalis)

C. Candidate species within the action area:

None

D. Include species/habitat occurrences on a map.

The New Jersey Field Office has these maps.

- IV. Geographic area or station name and action: Great Swamp National Wildlife Refuge, Basking Ridge, New Jersey
- V. Location: See attached map
  - A. Ecoregion Number and Name: Hudson River/New York Bight
  - B. County and State: Morris County, New Jersey
  - C. Section, township, and range (or latitude and longitude):
  - **D.** Distance (miles) and direction to nearest town: 7 miles south of Morristown, NJ
  - E. Species/habitat occurrence:

A variety of habitats, including tussock sedge wet meadows, old fields, emergent marsh, upland forest, impoundments, red maple-tussock sedge wooded marsh, and shrub-swamp are found throughout the refuge. The refuge currently contains approximately 5,000 acres of forested bottomlands, 300 acres of upland forest, 700 acres of non-forested uplands, 500 acres of open water impoundments, 800 acres of managed and natural grasslands, 60 acres of scrub-shrub, and 315 acres of managed brushlands.

More than 240 species of birds have been recorded during various times of the year at Great Swamp NWR. The refuge provides significant migratory, wintering and nesting habitat for numerous waterfowl, waterbirds, and landbird species, particularly within the regional context of the urbanized New York City Metropolitan Area. Approximately 109 bird species have been recorded nesting within or near the refuge. Waterfowl species that utilize the refuge for foraging or resting during migration include mallard (*Anas platyrhynchos*), American black duck (*Anas rupripes*), green-winged teal (*Anas carolinensis*), American wigeon (*Anas americana*), Northern pintail (*Anas acuta*), gadwall (*Anas strepera*), Northern shoveler (*Anas clypeata*), blue-winged teal (*Anas discors*), Canada goose (*Branta Canadensis*), Ring-necked ducks (*Aythya collaris*), and bufflehead (*Bucephala albeola*). The most common waterfowl nesting on the refuge are wood duck (*Aix sponsa*), mallard, Canada goose, and an occasional hooded merganser (*Lophodytes cucullatus*), a State-listed Special Concern species. Approximately 87 species of land birds with varying levels of regional priority have been identified on the refuge.

Approximately 39 mammalian species have been identified at Great Swamp NWR. Common species include white-tailed deer (*Odocoileus virginianus*), raccoon (*Procyon lotor*), Virginia opossum (*Didelphis virginiana*), striped skunk (*Mephitis mephitis*), masked shrew (*Sorex cinereus*), smoky shrew (*Sorex fumeus*), and starnose mole (*Condylura christata*). Eight bat species, including the federally listed endangered Indiana bat, have been identified at the refuge. Other species of concern identified include Eastern red bat (*Lasiurus borealis*), Eastern small-footed bat, and hoary bat (*Lasiurus cinereus*). In addition to Indiana bat, certain bat species documented at the refuge including Northern long-eared bat, tri-colored bat and the little brown bat have been threatened by White-Nose Syndrome (WNS).

Great Swamp NWR hosts populations of the federal listed threatened bog turtle and state listed threatened wood turtle and the stateendangered blue spotted salamander (*Ambystoma laterale*). Management efforts to monitor, sustain and expand refuge populations are ongoing for both of these species. Two State-listed Special Concern species, including the box turtle (*Terrapene carolina*) and spotted turtle, remain common at the refuge. Additional species include the snapping turtle (*Chelydra serpentina*), Eastern painted turtle (*Chrysemys picta*), musk turtle (*Sternotherus odoratus*), and Eastern mud turtle (*Kinosternon subrubrum*).

#### VI. Description of proposed action

The draft CCP/EA evaluated four alternative scenarios for managing the refuge over the next 15 years. The CCP Planning Team and the NWRS Senior Leadership Team have identified alternative B as the future management scenario.

Alternative B proposes consolidated management of habitat types to benefit migratory waterbirds, waterfowl, forest interior dwelling birds, Indiana bats, grassland birds, and rare reptiles.

Below are specific descriptions of the listed species that could potentially be affected by the management direction in this CCP. We are seeking informal consultation on our proposed management direction.

#### Bog Turtle (Glyptemys [Glyptemys] muhlenbergii)

In the early 1960s, Rutgers University researchers were the first to raise awareness about bog turtles being located in the newly established refuge. The refuge is one of three NWRs in the Northeast in which populations of the bog turtle are known to occur. Several sites on the refuge have either had recent or historic bog turtle activity (USFWS

2012b). In May 2004, active monitoring of the refuge's bog turtle populations began using methods such as radio-telemetry, mark recapture, and nest protection (Schmuck 2012). These studies provide important information on bog turtle habitat use, home-range size, and population density, as well as identifying new subpopulations on the refuge (USFWS 2012b).

Since May 2004, a total of 31 bog turtles have been captured at three sites on the refuge. Of these, 17 were captured during visual surveys, three in live catch box traps, two captured while copulating with a radio-tracked turtle, four captured in nest tubs as hatchlings, and five captured as hatchlings in nest cages after the nest was located by thread spooling, a technique used to locate nests of known gravid females. Of the bog turtles captured, two males and eight females were classified as breeding age, which is over the age of eight (Schmuck 2012).

Beginning in 2009, the refuge began monitoring nest sites to measure clutch size and nesting success at the refuge. In 2009, the refuge monitored two nests containing three eggs each, which had 33 percent and 100 percent nest success rates. Of the eggs that did not hatch, one egg was determined to be infertile and the second contained a developing embryo, which appeared to have drowned due the egg being located at the bottom of the nest. No nests were monitored in 2010. In 2011, the refuge monitored one nest containing five eggs; however, the nest failed due to flooding associated with Hurricane Irene. In 2012, the refuge monitored two nests, which contained three and five eggs each. The nest success rate was determined to be 100 percent and 40 percent, respectively, resulting in a total of five new hatchlings. The unhatched eggs were found to be infertile. All hatchlings were marked, measured, and released on site for future monitoring (Schmuck 2012).

In addition to active monitoring, habitat management and restoration efforts also began in 2004. Informal habitat assessments indicated a considerable portion of historic bog turtle habitat has degraded in quality due to encroachment of invasive plants and natural succession of tussock sedge-dominated wetlands to red maple swamps. Limited habitat restoration activities were conducted in select areas to open the canopy by girdling trees, cutting pole-sized trees and applying glyphosate to the stump to prevent re-growth, or injecting imazapyr into trunks of larger diameter trees. Habitat management activities also included the control of invasive plant species, such as Japanese stilt grass and common reed grass (USFWS 2012b).

The refuge will continue to conduct habitat restoration activities while also documenting the effects of habitat restoration practices, including herbicide application, on the refuge's bog turtle population and its habitat (USFWS 2012b).

One of the greatest threats to bog turtles is the loss of long-lived, wild, adult animals to a lucrative, illegal wildlife trade (USFWS 2001). Another serious threat is the continued loss, alteration or fragmentation of the highly specialized species' wetland habitat.

The overall objective in the recovery plan is to protect and maintain existing populations of this species and its habitat, enabling its eventual removal from the federal list of endangered and threatened wildlife and plants (USFWS 2001). The plan identifies five bog turtle recovery units and their subunits. The refuge lies in the Hudson River/Housatonic Unit, Wallkill River Watershed Subunit. Strategies in the draft CCP/EA follow the recovery plan's recommendations of tasks that, eventually, will lead to the delisting of this species. Those recommendations include the following strategies found on pp. 3-55 through 3-57 of the draft CCP/EA that are either already being implemented on the refuge or proposed.

- Continue to conduct invasive species management, when and where necessary. Some examples of
  management include the release of Galercucella spp. beetles to control purple loosestrife and application of
  herbicides to control common reedgrass.
- Continue to maintain and restore, when necessary, bog turtle and wood turtle habitats.
- Continue to conduct vegetation and wildlife surveys, such as waterfowl banding data collection and bog turtle and wood turtle surveys to monitor trends, especially for species of conservation concern.
- Continue to cooperate with partners, students, and volunteers to conduct vegetation and wildlife surveys and research.

- Increase management and restoration of open, spring-fed wetlands for the purpose of benefitting the federally threatened bog turtle. Continue or increase, if necessary, monitoring of the bog turtle population.
- Where feasible, suppress woody plant succession to maintain emergent areas or restore emergent habitat to improve habitat diversity and wildlife visibility.
- Increase monitoring, early detection/rapid response (EDRR), and control of invasive species, especially in
  areas where change in management or land use occurs or emergent infestations develop and along dispersal
  corridors (roads, ditches, trails, etc.).
- Research the feasibility and risk of low density grazing for control of select woody and invasive vegetation.
- Increase use of biological control, where possible and practical.
- Evaluate feasibility of future reintroduction of bog turtle hatchlings to increase population and genetic variability on the refuge.

#### Indiana Bat and northern long-eared bat

The Indiana bat, a State and federally listed endangered species, and the northern long-eared bat utilize riparian corridors at Great Swamp NWR for foraging and warm season roosting.

The refuge has accumulated six summers of intensive bat population and roosting ecology data. Mist-netting and banding of captured bats occurred from May 15 through August 15 from 2006 to 2010 and from June to August 2012. While previous years' netting targeted flight corridors expected to yield Indiana bats, netting in 2012 aimed to comprise foraging habitat of all native, cave-dwelling bats on the refuge and assess the impacts of WNS on species populations. These combined datasets may represent the richest pre- and post-WNS population monitoring database of any refuge in the Region (USFWS 2012a).

Prior to the discovery of WNS in New Jersey, research was conducted at the refuge during the summers of 2006 and 2007 to determine roost selection and landscape movements of Indiana bats (USFWS 2012a; M. Kitchell 2008). The primary goal of the study was to identify and characterize roosts selected by reproductively active female Indiana bats, although all bats captured during mist netting efforts were identified to species, examined to assess general health, and fitted with numbered aluminum bands. Research was continued for another three field seasons (from 2008 to 2010), collecting similar information (USFWS 2012a; L. White, In Prep.). Thus, three years of data were collected on bats at the refuge prior to detection of WNS in the State.

During the first two years of the study (2006 to 2007), a total of 520 bats representing six species were captured, including Indiana bat, little brown bat, big brown bat, Northern long-eared bat, red bat, and tri-colored bat (Bohrman and Fecske 2013). Twenty four female Indiana bats were radio-tracked to 74 roost sites, representing three colonies, and peak emergence counts of Indiana bats at four primary trees were 252, 164, 52, and 55 bats (M. Kitchell 2008). During the following three summers (2008 to 2010), a total of 680 bats representing seven species were captured, including the aforementioned species as well as hoary bat (Lasiurus cinereus) (Bohrman and Fecske 2013; L. White, In Prep). However, the number of bats captured among the three years differed (P< 0.05). For example, in 2008, 276 bats (representing 40.6 percent of all captures from 2008 to 2010) were captured; in 2009, the number was 231 (34.0 percent of all captures); and in 2010, 173 bats (25.4 percent of all captures) were captured. Decreasing numbers of captures over the three-year period were attributed to the emergence of WNS in New Jersey (Bohrman and Fecske 2013; L. White, In Prep.).

No research was conducted in 2011. However, the 2012 bat inventory and monitoring effort at the refuge comprised mist netting at a level of effort comparable to previous years (2006 to 2010), radio-telemetry, and both mobile and stationary acoustic surveys. Nine mist net sites were sampled across the refuge, seven of which were netted historically. Demographic and morphometric data were gathered for all captured bats. A combination of swab sample collection and wing score indexing was used to detect evidence of WNS, and individuals were fitted with numbered aluminum bands. Select bats were radio-tagged and tracked to roosts daily for the lifespan of the transmitters.

During the summer 2012, a total of 215 bats representing five species were captured. Proportions of little brown, Indiana, and big brown bats continued the trend from 2008-2010, with little brown bat captures dropping by an additional 3.8 percent and Indiana bat captures by 5.9 percent from 2010 to 2012, while big brown bat captures increased from 68.2 percent in 2010 to 82.8 percent in 2012. Relative proportions of Northern long-eared bats and tri-colored bats also declined, with Northern long-eared bat captures decreasing by 4.5 percent and tri-colored bat captures by 5.2 percent. Additionally, the proportion of Eastern red bats captured in mist-nets increased by 5.5 percent (USFWS 2012a). Wing Damage Index scores collected in 2012 were low across species but means scores were higher than those recorded in 2009 and 2011. An ectodermic swab sample taken from one of 30 bats sampled tested positive for P. destructans (USFWS 2012a).

The complete data from 2006 to 2012 demonstrate total declines of 39.9 percent in little brown bat captures, 16.6 percent in Indiana bat captures, 6.6 percent in Northern long-eared bat captures, 3.4 percent in tri-colored bat captures, and total increases of 57.7 percent in big brown bat captures and 9.2 percent in Eastern red bat captures since 2006 (USFWS 2012a). These trends suggest that WNS has caused a marked reduction in the number of Myotis species on the refuge, particularly little brown bats. Recent increases in the proportion of big brown bat and Eastern red bat captures suggest that these species are resistant or resilient to the fungus and may be experiencing population increases or range expansions, potentially resulting from recent niche vacancies or reduced roosting and foraging competition by Myotis.

The strategies related to Indiana bats can be found on page 3-75 through 3-82 of the draft CCP/EA. They include habitat improvements along riparian corridors, vernal pools, bottomland forest, and mature upland forest types.

	Continue to conduct invasive species management, as necessary.
	Continue to allow dead trees and snags to persist (i.e., no cutting or removal), which would provide additional microhabitats (e.g., natural cavities), for various wildlife species, including bats, woodpeckers, owls, and other wildlife species.
	Continue selective cutting using chainsaws or other techniques.
□ Mo	nitoring Elements:
	Continue to conduct vegetation and wildlife surveys, such as Indiana bat surveys, to monitor trends, especially for species of conservation concern.
	Continue to cooperate with partners, students, and volunteers to conduct vegetation and wildlife surveys, such as bat emergence counts

### VII. Determination of effects:

A. Explanation of effects of the action on species and critical habitats in items III. A, B, and C (attach additional pages as needed):

#### **Bog Turtles**

We predict no adverse impacts on bog turtles from implementing the management direction for the following reasons.

- When conducting habitat management techniques, such as girdling red maple stems and grazing, we would adhere to guidelines in the most current Biological Opinion.
- The biological agents we would use to control invasive plants in bog turtle habitat would be species-specific and therefore would affect only the targeted, unwanted vegetation. They would have no effect on desired plant species at bog turtle sites, such as tussock sedge.

- The foot traffic of refuge staff monitoring bog turtles and their habitat and managing vegetation would not cause adverse effects at those sites because we would keep foot traffic and equipment hauling to a minimum to protect the seep vegetation. We would not drive vehicles, ORVs, or heavy equipment on turtle sites.
- Based on radio-telemetry tracking the refuge provides foraging, nesting, and hibernation habitat for the bog turtle. The bog turtles will continue to be tracked and trapping will continue in areas that have historically had bog turtles to find all areas this species occurs on the refuge. All known and historical bog turtle sites are closed to the public and not located near trails. We anticipate that these uses are not likely to adversely affect bog turtles.

#### Indiana bat

Based on the research done on the refuge using radio-telemetry tracking and bat acoustic surveys, the refuge provides foraging and roosting habitat for Indiana and northern long-eared bats. We are planning to continue acoustic surveys and periodic mist net surveys to assess the status of Indiana bats within the refuge. Currently roost sites are in closed areas of the refuge or off trails. Indiana bats will continue to be monitored with cooperation of many of our partners and with New Jersey USFWS Ecological Field Office throughout the State and if roost sites are found in public areas or trail corridors on the refuge public use in those areas will be re-evaluated. Bats are likely using the area around the boardwalk trail as a flight corridor or for feeding. This activity happens at dusk when visitors are not present. We anticipate that these uses are not likely to adversely affect Indiana bats because these activities do not coincide with the area where this species is known to occur. If Indiana or northern long-eared bats are found to have established maternity colonies in public use areas or near hiking trails, we would institute seasonal closures as necessary.

Disturbance by deer hunting to Indiana bats is unlikely because bats are gone from the refuge during the time of the hunt. The refuge also provides foraging, nesting, and hibernation habitat for the bog turtle. A small population occurs in a few acres of emergent wetland habitat in a refuge Safety Zone area. Additionally, several wetlands associated with seeps that historically have supported bog turtles are scattered throughout the refuge; in the recent past, single occurrences of the species have been documented in two of these areas. In general, activity of bog turtles during fall is limited as the animals reduce their movements and enter hibernacula (e.g., ground water-washed root systems of woody plants). Also, it is very unlikely that a hunter will encounter a bog turtle, as the primary population falls within a Safety Zone and much of the area is protected by fencing.

Disturbance by turkey hunting to Indiana bats is unlikely because bats are rare, they roost during the day under the exfoliating bark of trees or in structures, and are they most active at night. Also, it is very unlikely that a hunter will encounter a bog turtle, as the primary population falls within a Safety Zone and much of the area is protected by fencing. Additionally, because turkeys are an upland species, hunters are less likely to enter or remain in wetland habitats, where turtles are found. In fact, the type of habitat that bog turtles use (characterized by shallow water and deep "mucky" soils, USFWS 2012b) likely will be avoided by hunters as they travel to their desired turkey hunting areas.

B. Explanation of actions to be implemented to reduce adverse effects: N/A

VIII.	Effect determination and response requested:		[* = optional]	
	A.	Listed species/designated critical habitat	:	
	<b>Determination</b>			Response requested
	no ef	fect/no adverse modification		N/A

may affect, but is not likely to adversely affect species/adversely modify critical habitat

(species: Bog Turtle (Clemmys [Glyptemys] muhlenbergii) and Indiana Bat (Myotis sodalis)	Concurrence
may affect, and is likely to duredby	
affect species/adversely modify critical habitat (species:)	N/A
	N/A
B. Proposed species/proposed critical habitat:	
<u>Determination</u>	Response requested
no effect on proposed species/no adverse	
modification of proposed critical habitat	<b>v</b>
(species: Northern long-eared bat (Myotis septentrionalis)	X *Concurrence
ie likaly to impositive	
is likely to reopartize proposed species/ adversely modify proposed critical habitat	
(species:	Conference
C. Candidate species:	
<b>Determination</b>	Response requested
	Acceptaince requested
no effect (species:	*0
	*Concurrence
is likely to jeopardize candidate species (species:	Contract
0 1	Conference
	1 1
Stun Henry	8/14/2014
Acting Refuge Manager (Requestor)	Date
V	
IX. Reviewing ESFO Evaluation:	
A. Concurrence X Nonconcurre	200
C. Conference required	
D. Informal conference required	
E. Remarks (attach additional pages as nee	ded):
1 11	
Jeremy Markuson	9-9-7-111
Endangered Species Biologist (Reviewer)	9-9-2014 Date
New Jersey/Field Office	

Assistant Supervisor, New Jersey Field Office

9 Sept 14 Date

#### Literature Cited

Bohrman, J. and D. Feeske. 2013. White-nose syndrome surveillance and summer monitoring of bats at Great Swamp National Wildlife Refuge. Final Report. U.S. Fish and Wildlife Service, Great Swamp National Wildlife Refuge, Basking Ridge, New Jersey. 115 pp.

Kitchell, Marilyn. 2008. Roost selection and landscape movements of female Indiana bats at the Great Swamp National Wildlife Refuge, New Jersey. Master's of Science Thesis, William Paterson University, Wayne, NJ.

Schmuck, Evie. 2012. Summary of data collected on bog turtles (*Glyptemys muhlenbergii*) captured at Great Swamp National Wildlife Refuge.

U. S. Fish and Wildlife Service. 2001. Bog turtle (*Clemmys muhlenbergii*), Northern Population, Recovery plan. Hadley, Massachusetts, 103 pp.

---. 2012a. Summary of bat research at Great Swamp National Wildlife Refuge, Morris County, New Jersey during 2006-2012. U.S. Department of the Interior, U.S. Fish and Wildlife Service, Great Swamp National Wildlife Refuge, 2012.

---. 2012b. Assessing effectiveness of habitat restoration activities at restoring historic bog turtle habitat at Great Swamp National Wildlife Refuge. U.S. Fish and Wildlife Service, Great Swamp National Wildlife Refuge, Basking Ridge, New Jersey. Information by Dorothy Fecske, Refuge Biologist, 2012.

White, Lindsay. 2009. Roost selection of Indiana bats (Myotis sodalis) in northern New Jersey, at local and landscape levels. M.S. Thesis research proposal: William Paterson University, Wayne, NJ. 20 pp.

# Appendix G



Photo credit: Kathy Reutlinger

**Response to Comments** 

## Introduction

In May 2014, the U.S. Fish and Wildlife Service (Service, we, our) completed the draft Comprehensive Conservation Plan and Environmental Assessment (CCP/EA) for Great Swamp National Wildlife Refuge (NWR, the refuge). The draft CCP/EA outlines four alternatives for managing the refuge. Alternative B is identified as the "Service-preferred alternative."

We released the draft CCP/EA for 48 days of public review and comment from May 14 to June 30, 2014. We held two public open house meetings to present the alternatives evaluated in the draft CCP/EA. We received 88 letters, calls, or emails representing individuals, organizations, and State agencies, and had approximately 40 people attend two public meetings held on June 11 and 12, 2014. We evaluated all the letters and emails sent to us during that comment period, along with comments recorded at our public meeting. This document summarizes all of the substantive comments we received and provides our responses to them.

Based on our analysis in the draft CCP/EA and our evaluation of comments received on that document, we determined that no significant modifications to the Service-preferred alternative (alternative B) as originally presented in the draft CCP/EA were necessary, and it was recommended to our Regional Director for implementation as the final CCP. We have determined that publishing a revised or amended draft CCP/EA is not warranted.

Changes we made in the final CCP include:

- Removal of the proposed wildlife viewing point and parking lot along White Bridge Road
- Minor formatting and typographical errors that were brought to our attention.

We submitted the final CCP to our Regional Director for approval in September 2014. The Regional Director determined that a Finding of No Significant Impact (FONSI) was warranted (see appendix E), and that our analysis was sufficient to simultaneously issue a decision adopting this CCP for the refuge. We announced the final decision by publishing a Notice of Availability in the *Federal Register* of the final CCP.

# **Summary of Comments Received**

After the comment period ended on June 30, 2014, we compiled all of the comments we received, including all letters, emails, and comments recorded at public meetings.

In the discussions below, we address and respond to the substantive comments we received. Substantive comments are those that suggest our analysis is flawed in a specific way. Generally substantive comments:

- Challenge the accuracy of information presented.
- Challenge the adequacy, methodology, or assumptions of the environmental or social analysis and supporting rationale.

- Present new information relevant to the analysis.
- Present reasonable alternatives, including mitigation, other than those presented in the document.

Our discussion does not include responses to any comments we determined to be non-substantive. For example, there were people who wrote us to request copies of the draft CCP/EA.

In order to facilitate our responses, we group similar comments together and organize them by subject heading. Table G-1 at the end of this appendix lists the names of the individual, agency, or organization that submitted comments. Responses to multiple, but similar or related comments, are consolidated to reduce duplication.

In several instances, we refer to the draft CCP/EA and indicate how the final CCP was changed in response to comments. The full versions of both the draft CCP/EA and the final CCP are available online at: <a href="http://www.fws.gov/refuge/Great\_Swamp/what\_we\_do/conservation.html">http://www.fws.gov/refuge/Great\_Swamp/what\_we\_do/conservation.html</a>. For a CD-ROM of either plan, please contact:

Bill Perry, Natural Resource Planner U.S. Fish and Wildlife Service 300 Westgate Center Drive Hadley, MA 01035

Phone: (413) 253-8688

Email: northeastplanning@fws.gov (put "Great Swamp CCP" in the subject line)

## Service Responses to Comments by Subject

## **Planning Process**

**Comment:** One individual questioned the applicability of an environmental assessment as opposed to an environmental impact statement for National Environmental Policy Act compliance.

**Response:** Under the provisions of NEPA, the purpose of the EA is to determine if an EIS is necessary or if a FONSI is appropriate. Based upon the analysis that was presented in the draft CCP/EA, the Regional Director has determined that the actions presented in the CCP will not lead to any significant impacts and, therefore, an EIS is not necessary.

**Comment:** The staff at the Great Swamp, the Fish and Wildlife Service and the volunteers and other resources are all to be commended for a thorough well presented document.

**Response:** The CCP represents a great deal of effort from refuge staff, Friends group members, partners, and regional staff. We appreciate the sentiment.

#### **Public Involvement**

**Comment:** A few individuals raised concerns about the availability of refuge management and the planning process for all users of the refuge. In particular, one commenter asked about selection of participants in our experts' workshops from 2012.

Response: Over the course of the planning process, we sent four newsletters out to our mailing list which consists of nearly 500 individuals and organizations and posted them on our website at key points in the process. In an effort to make the CCP process more open refuge staff posted information on the CCP process at the refuge headquarters, visitor center, local libraries, refuge website, and kiosks throughout the refuge. With regard to the experts workshop, we invited a cross section of individuals that provided a diverse range of perspectives and possess a high amount of knowledge specific to the Great Swamp. Throughout the process, we tried to make it clear that input would be accepted throughout the process and provided contact information for the planner and refuge management. Very few individuals contacted us during the process.

**Comment:** Three individuals stated that they were not aware of the plan until a few days before the public meeting and were concerned that other members of the interested public were not aware of the plan and comment period.

**Response:** We attempted to reach as many people as possible when the draft was released to the public on May 14. We sent an emails and hard copy newsletters to our mailing list. In an effort to make the CCP process more open refuge staff posted information on the CCP process at the refuge headquarters, visitor center, local libraries, refuge website, and kiosks throughout the refuge. We sent a press release about the availability of the CCP including the meeting dates and it was covered by local papers. We are glad that the individuals in question found out about the meeting in time to attend.

## **Refuge Purposes and Establishment**

**Comment:** On page 1-24, the CCP states: "Great Swamp NWR was established by an act of Congress on November 3, 1960 and formally dedicated in 1964 ..."

To my knowledge, the formal establishment of the Refuge is still undocumented. Most of the historical research that I've seen states that the Refuge was established "administratively". Until there is documentation and an accompanying citation, I do not agree with including this statement in the CCP.

The Plan will be used in the future as an authoritative source and this statement misrepresents the facts as we know (or don't) know them. I would revise the sentence to read: "Great Swamp NWR was established in 1960 and formally dedicated in 1964 ..."

**Response:** Thank you. We have been researching the refuge's establishment and have corrected the language in the CCP.

## <u>Alternatives – General</u>

**Comment:** A variety of individuals provided support for or opposition to each of the alternatives that were presented in the draft CCP/EA. Many of the comments received included this support or opposition without providing any additional information.

**Response:** These comments were noted.

**Comment:** An individual expressed disappointment in the choices of alternatives "since all place emphasis on managing the property using unnatural methods with limited regard for the protection of all wildlife or the interests of passive recreationalists like myself."

**Response:** We disagree. The emphasis on two of the alternatives was on reducing the amount of intense management. While there is some level of active management in each of the alternatives, the amount of management proposed in alternatives B and C in particular include a reduction in the number of acres that would be actively managed. In addition, most of the public use opportunities are "passive" in the form of wildlife observation, photography, environmental education, or environmental interpretation.

## Alternative B

**Comment:** Some individuals provided suggested modifications to alternative B, including opposition to hunting, support for fishing, fewer or additional parking, trail, and facility enhancements, among others.

**Response:** We will be responding to suggested revisions in the appropriate comment topic. For example, if an individual supported alternative B, except for hunting provisions, we address that comment under "Hunting."

## **Friends Groups and Volunteers**

**Comment:** The Refuge currently engages volunteers and visitors in very meaningful research related to eastern bluebirds and wood ducks. Visitors easily connect with these birds, and the webcam in the VC is a big support. It creates intimacy for visitors.

These programs are maintained almost entirely by dedicated volunteers. It would be a shame to stop these exciting ventures which consistently draw visitors when there are programs about this work. And also support research at Cornell.

Another commenter stated that "The bluebird trail is a tremendous success story and public relations opportunity for the Refuge. The volunteers who support this effort, as well as maintain the wood duck nest boxes, are trained, inspired, and motivated, and the data associated with these efforts has proved to be very useful for staff. Reassigning existing volunteers, as noted, is not necessarily a viable alternative. We suggest you remove the sentence "The maintenance of 160 bluebird boxes, however, is time consuming and the volunteer hours dedicated to their management may be more effectively utilized for management of priority species." (p3-66) The sentence is not necessary and just doesn't 'sit right'."

**Response:** The bluebird and wood duck nest box programs have been important conservation and monitoring efforts on the refuge. These programs were started at a time when these species were in greater peril and populations of both species have increased over time. In fact, the eastern bluebird is no longer listed as a species of concern in any regional plan. Volunteers have played an integral role in the successful recovery of these species. The refuge will continue to evaluate the utility of these programs, as we do all of our programs. As conditions change and other species and habitats require assistance, existing programs may be scaled back or eliminated and other programs may be started or expanded. New

volunteer opportunities will present themselves and volunteers will continue to play an important role in supporting refuge conservation and monitoring efforts. The refuge's management priorities, however, are driven primarily by science and regional and national FWS priorities, not by their ability to provide volunteer opportunities. We recognize the popularity of both bluebird and wood duck boxes for wildlife observation and intend to leave some boxes in place in high-visibility areas for the public's enjoyment.

## **Facilities**

**Comment:** Some individuals objected to adding more trails, observation towers, parking lots, and facilities. These commenters stated that the existing facilities are adequate and new facilities or infrastructure would only serve to degrade habitat quality in the vicinity of these new facilities.

**Response:** The CCP provides direction for public use and habitat management for the next 15 years. With a growing population and ever changing refuge user group, the management direction presented in the CCP strives to balance public use with wildlife conservation to support the National Wildlife Refuge System mission. We may allow public uses that are found to be appropriate and compatible and do not materially interfere with or detract from the purposes of the refuge.

With 80% of US citizens living in urban areas, Great Swamp National Wildlife Refuge is uniquely positioned to increase opportunities for the American public to enjoy their public lands and gain a better understanding of conservation and USFWS. The proposed management direction provides a balance between allowing those uses and protecting and enhancing the important habitat that the refuge provides for priority species of concern.

**Comment:** The proposed parking area on White Bridge Road has led to concern about safety and security at the Raptor Trust and other adjacent residences. In addition, questions were raised about nesting activity in that area for Barred owl, Red-shouldered hawks, and ravens.

Response: We have decided not to move forward with opening this parking area to the public. Safety and the security of visitors and the surrounding community are priorities for the refuge. We have a full-time Law Enforcement Officer who patrols the refuge and responds to incidents. Also, Great Swamp NWR has a great partnership with the Long Hill Township Police Department who patrol local roads including White Bridge Road after hours to ensure the safety and security of the public. Despite these safety and security measures, the parking lot in question would have provided limited wildlife observation opportunities. Increasing use at this location would likely have larger maintenance costs than originally considered. Taking all considerations into account, we have decided that the potential negative impacts of opening this parking area to the public outweigh the positives and have removed this strategy from the final plan.

**Comment:** A number of individuals and the Great Swamp Watershed Association expressed support for expansion of trails at the Visitor Center and Wildlife Observation Center. In addition, one individual expressed that the proposed observation tower would facilitate wildlife

observation at the site of the Friends' Blind because of the large distance between the blind and the location of waterfowl activity.

**Response:** We have presented what we consider a balanced approach that provides for additional opportunities. In our proposed management direction, we are concentrating efforts to expand visitor opportunities at specific existing contact stations, including the Visitor Center and Wildlife Observation Center. We have also proposed a viewing tower to overlook the impoundments. This will give a better opportunity for wildlife viewing and photography over open water. The exact location of this tower will be determined in the Visitor Services step-down plan that will be developed following completion of the CCP.

**Comment:** The Great Swamp Watershed Association expressed support for kayak and canoe access on Great Brook.

Response: Kayaking and canoeing in the Passaic River north of White Bridge Road and along Great Brook south of the bridge on Pleasant Plains Road is permitted, since that portion is considered navigable and there are access points off refuge property. The Refuge does not have an area that has been found safe and adequate from which to launch kayaks or canoes. Visitors are encouraged to access the Passaic River from the Fisherman's Parking lot on the grounds of the Environmental Education Center at Lord Stirling Park adjacent to the refuge. Boating access to refuge impoundments is not allowed because of concerns about excessive wildlife disturbance. Peak flows preferred by boaters often correspond with times of high waterfowl concentrations. The remaining four waterways that flow through the refuge are small, shallow, and overgrown in places and do not provide opportunities for reasonable canoe and kayak access and use.

## **Habitat Management**

**Comment:** All vegetation clearing should be done outside of the breeding season for birds and active season for bats (trees only): April 1 – August 31.

**Response:** : All large-scale habitat management such as the mowing of grasslands and the cutting of brushlands is done between October – March. Small-scale vegetation management such as the mowing of lawns around facilities, along service roads, and for invasive plant control is done from spring through fall. Lawns, road shoulders, and invasive plant infestations provide minimal habitat value and such work has negligible impacts on wildlife.

Trees are only felled when necessary to achieve habitat management objectives or when they pose a hazard to facilities or public safety. Since the refuge provides habitat for Indiana bats, trees greater than 5 inches dbh are not felled for habitat management purposes between April 1 – September 30 per New Jersey Field Office Best Management Practices. Hazard trees may be removed during the seasonal restriction period if deemed a significant threat. In such rare instances, an emergence count will be conducted the night prior to felling and trees will only be removed if no bats are seen emerging from them.

## **Prescribed Burning**

**Comment:** One individual expressed concern that the "danger of unplanned circumstances resulting in wildfires in this densely populated area greatly exceeds the benefits of its use as a habitat management tool".

Response: All use of prescribed fire on National Wildlife Refuges must conform to Service and DOI policy (621 FW 1, Interagency Standards for Fire and Fire Aviation Operations, and Interagency Prescribed Fire and Implementation Guide), which requires the preparation of a Fire Management Plan (FMP). The refuge currently operates under an FMP approved in 2003 that is being updated. Every prescribed fire also requires the development and approval of a Prescribed Fire Plan (PFP). Such plans are highly detailed and focus on the environmental conditions under which a prescribed burn can be successfully completed while minimizing the risk for unintended consequences, including uncontrolled fire. Any conditions outside of the PFP would result in postponement of the prescribed burn. PFPs specifically address the potential for a fire escape and identify contingency plans in the unlikely event of an escape. The refuge will work closely with the NJ Forest Fire Service and local fire departments as we develop our FMP and PFP to ensure that adequate resources are available to safely conduct prescribed burns and respond in the unlikely event of an escape.

The majority of fields proposed for prescribed burning are located in the interior of the refuge surrounded by refuge lands. Most fields are bordered by roads and/or wetlands that make excellent barriers for containment. They are also easily accessed for the cutting of preburn containment lines and for post-burn mop up. The prescribed fire season typically runs from February 15 through April 30, with the preferred burn window being March1 through April 15. Other windows may be available mostly from mid-August through November depending on the purpose/objectives of the burn.

Adjacent to the refuge, the Environmental Education Center at Lord Stirling Park has successfully burned five fields totaling approximately 20 acres on a bi-annual rotation for the past decade. Two of the fields are directly across the road from a housing development and a third field is in close proximity to their main building. We believe we can do the same with the expertise of the Service's fire staff, proper planning, and close coordination with state and local fire resources. The Service has successfully conducted prescribed burning in such "urban interface" areas throughout the country for many years and will bring its considerable expertise to bear in developing a safe burn program for Great Swamp NWR.

**Comment**: A few individuals and the Long Hill Township wrote in opposition to the prescribed burning proposal. They raised concerns about unplanned outbreaks, air quality during the burns, and levels of greenhouse gasses. Long Hill Township submitted information about emissions of methane and nitrous oxide from burning.

**Response**: The goals for smoke management on the refuge will follow those developed by the National Wildfire Coordinating Group (1985): reduce fire emissions, enhance the dispersal of smoke plumes, steer smoke plumes away from smoke-sensitive areas, and

coordinate the ignitions of prescribed burns. Smoke management practices will include maximizing combustion efficiency to reduce particulate emissions (unburned ash).

Our prescribed burns are designed such that smoke impacts to neighborhoods are minimized. We only burn on days when smoke dispersion is good (smoke goes high and moves out of the area quickly) and when the grasses and brush are in satisfactory condition (not so dry to be a hazard and not so moist that they burn cool and produce excess smoke). We have very specific guidelines for these conditions, including wind direction, speed, humidity, etc. which are called prescriptions (hence the term "prescribed burn") and documented in a PFP. If any conditions are not in prescription, we simply do not conduct the burn. Further, we only burn with the approval of the state air quality agency, the New Jersey Department of Environmental Protection. We are proposing to burn small, manageable fields, where our methods can be easily modified should weather conditions change during a burn. A portable air quality monitor may be set up in the vicinity of a burn to record information about emissions. We would also be available to meet with concerned neighbors to discuss any safety or emissions concerns.

The effects of fire on air quality vary depending on time of year, fuel loading, and location of the unit being burned. Adverse air quality associated with prescribed burning usually is minimal since burn units are small and only ignited under environmental conditions that yield adequate smoke dispersal and total consumption of fuels less than 2.5 cm (1.0 in.) diameter. Larger fuels, such as stumps, snags, and logs are usually either unavailable (higher moisture content) or easily extinguished during mop-up operations.

It is true that greenhouse gases are released as a result of prescribed burning. Such emissions, however, are typically on the order of what is sequestered back into the soil through post-burn plant regrowth (McGuire et al. 2011; The Prairie Ecologist, 2011; Ball 2010; Boerner et al. 2008; Johnson 1992). Due to the small size of fields to be burned (<1 to 41 acres) and our modest annual burn goal (<200 acres), emissions of greenhouse gases will be very low (for example, roughly 0.46 lbs of nitrous oxide per ton of fuels burned; EPA 1996). USDA has determined that the type of low intensity prescribed burning we propose would release inconsequential amounts of gases (USDA 1989).

**Comment:** The Great Swamp Watershed Association commented in favor of prescribed burning.

**Response:** We agree and have included the use of prescribed fire as a habitat management tool in our final CCP. Such use would be carefully planned and controlled through the development of Fire Management and Prescribed Fire Plans as described in the response above.

## **Refuge Habitats**

**Comment:** One individual expressed concern about the "desirability of grasslands, scrub lands and wooded areas, without a clear, discernible direction. Of particular concern to me is the recommendation for larger swaths of grasslands that would require elimination of many mature hedgerows and, if the map is accurate, the removal of a large section of the Atlantic white cedar restoration, which has been successful and soon self-sustaining. That restoration was highly

touted by FWS and vigorously supported by volunteer effort. To remove hedgerows, with all the known wildlife benefits, and maturing restoration plantings for questionable outcomes must be examined very carefully."

**Response:** The CCP provides general goals and strategies that direct management activities for the next 15 years. Once completed, more specific and detailed "step-down" plans will be prepared that are site specific and take into account particular vegetation types and patterns and any unique circumstances within each Management Unit. In light of this, there are no plans to remove any Atlantic white cedar trees on the refuge. This was a significant restoration effort and maintenance of these trees continues through the refuge's volunteer program. Also, we agree that hedgerows do offer benefits to wildlife. For example, hedgerows that are wide enough provide important travel and feeding habitat for some species of carnivores, such as the red fox, coyote, and black bear, and perch trees for raptors, including Great horned owls, barred owls, screech owls, Cooper's hawks, and red-shouldered hawks. All of these species are found on the refuge. In fact, the refuge serves as an important release site for raptors rehabilitated at the nearby Raptor Trust and many raptor species are considered refuge Resources of Concern. Conversely, presence of hedgerows is known to reduce the availability of suitable nesting areas for grassland birds and increase songbird mortality by providing avian predator perches. Under the Preferred Alternative, where feasible, hedgerows less than 25 feet wide would be removed to create larger grassland patch sizes. Currently, the Refuge has partnered with Frostburg State University via Dr. Frank Ammer to conduct a 2-year comprehensive evaluation of bird communities using refuge brushland and grassland Management Units. The study will link presence/absence data from bird surveys with habitat features and management activities. Findings from the effort will, among other things, identify which tracts of land provide the most benefit to grassland birds, including Focal Species. This information will be included in step-down plans and help guide the decisions in discussions considering the costs and benefits of maintaining or removing specific hedgerow tracts.

#### **Impoundments**

**Comment:** We received support for "research and the collection and analysis of scientific data in order to evaluate the productivity of the impoundments and the feasibility and economics of maintaining them in the future. We understand that, ultimately, the extent and nature of the impoundments may change as the habitat needs of focal species are taken into consideration. During the three year (p. 3-55) or five year (p. 3-58) study, we would like to see the Refuge actively maintain the impoundments, at a minimum Pools 1 and 2, in order that they not become too overgrown to restore or to reconfigure as habitat for focal species."

Other individuals expressed that the impoundments should be maintained while data collection and decisions are being made with regard to them.

We also heard from GSWA that the impoundments should be maintained for migratory bird and open water habitat. They do not believe the impoundments should be allowed to succeed to woody vegetation because early successional open water habitats are both important and rare in the watershed. Maintenance of migratory bird population is CCP biological goal #1.

## **Response:**

Great Swamp NWR was established primarily to provide migrating, nesting, brood rearing, and feeding habitat for waterfowl and other migrating birds. From 1969 to the early 1980s, five impoundments with low level dikes and water control structures were constructed in the Management Area to provide habitat for waterfowl. Management of the impoundments is an ongoing process and in recent years has been influenced by a number of factors; including discussions at the regional level on the future direction of impoundment management on all refuges, turnover of multiple staff members at Great Swamp NWR, and reductions in staff at the refuge due to federal budget cuts. Management activities related to the refuge's impoundments will continue, and the 5-year review process does not preclude conducting additional management actions on the impoundments as information becomes available, need dictates, and time and resources allow.

Beginning in 1991, attempts were made to implement moist soil management for the refuge's impoundments. By 2004, this effort was recognized as extremely challenging within the Great Swamp. The Biologist who implemented the moist soil management practices noted that it should not be attempted unless the impoundments could be treated every few years to set back natural plant succession and that heavy equipment cannot function in well in the wet soils of the Great Swamp. Recommendations at that time were to maintain the impoundments with minimal manipulation, except to conduct drawdowns every seven years to mimic a natural drought cycle.

Over the past decade, through natural succession, woody vegetation has continued to encroach into the impoundments, and while open water still exists in each impoundment, the percentage of open water available to migrating and breeding waterbirds currently is unknown.

Recently, as part of the CCP process, refuge staff identified a need to evaluate each impoundment to determine the best management strategies that would benefit the refuge's priority species. According to the Service's chosen management direction, the refuge will, "within five years, evaluate each impoundment's ecological contribution to waterfowl and other priority species (i.e. benefits, maintenance, seasonal use, and food availability)...". The current biologist identified four primary goals of such an analysis. Goal 1: Evaluate the seasonal condition of the Refuge's five impoundments for waterbird populations; Goal 2: Develop recommendations for water-level management activities for each impoundment to maintain or enhance habitat for waterbirds based on research findings, including criteria to evaluate effects of such activities and for long-term monitoring; Goal 3: Document factors impacting survival of breeding waterfowl by monitoring a sample of radio-marked female wood ducks during the breeding season, and conducting meso-carnivore population surveys and food habit studies; and Goal 4: Implement water level manipulations and/or moist soil management activities and evaluate their effects.

Steps already have been taken to begin the analysis process by partnering with Frostburg State University (FSU), Dr. Tom Serfass and Dr. Frank Ammer, and the Friends of Great Swamp NWR to conduct a study to address Goal 3 through two graduate research projects: 1) Evaluating factors impacting nesting success and survival and habitat use of wood ducks at Great Swamp NWR and 2) Documenting occurrence and distribution of mammalian

predators, and their impacts on breeding waterfowl at Great Swamp NWR. In addition to addressing Goal 3, FSU also has collected information to assist with addressing Goal 1. For example, in 2013, point count bird surveys were conducted along the impoundments to document all species, but with special emphasis on Refuge Species of Concern and Focal Species. Fifty-five species were identified; of those 25 were Species of Concern and 9 were Focal Species. Habitat information collected at each of the survey points as well as data collected for wetland obligate species will be analyzed to determine if specific habitat features were associated with species presence.

Another component of the ecological analysis pertaining to Goal 1 involves examining the ratio of open water to emergent vegetation available to waterbirds. Wetlands with a water-to-vegetation ratio of 50:50 may support the greatest diversity of bird species (Weller and Spatcher 1965). As part of the evaluation process, we will take steps to document the seasonal changes in the amount of open water and vegetative cover within the impoundments at Great Swamp NWR. Products of such an analysis could include detailed maps for use in planning management activities (e.g., vegetative clearing, invasive plant control efforts, water level manipulations) to maintain or create more favorable patterns of vegetation and water, if needed. Ultimately, plans are to revisit the need and feasibility of conducting moist soil management activities on refuge impoundments based on current conditions and lessons learned from past management actions.

The following are specific management actions that the Refuge has taken in recent years to assess the current condition of the impoundments and maintain and improve habitat for waterfowl.

- 1) We continue to mow the impoundment dikes multiple times per year to control woody vegetation, which can compromise their integrity. The dikes are continually evaluated for breaches. Plans are underway to repair a small breach that was identified in Pool 3b.
- 2) In 2010, we replaced 2 of the 4 water control structures flowing from Pool 1 to Pool 2, in collaboration with Ducks Unlimited. Last year, we began the process of evaluating the condition of all of our water control structures. A number of the smaller water control structures that were installed in the 1970s and 1980s, including those in front of the Sportsman's and Garden Club Blinds, are failing due to age and degradation. We are in the process of obtaining the appropriate wetland permits that are required before any of the structures can be repaired. The process has been delayed by the retirement of our Contaminant Biologist this past spring. This position is currently in the process of being refilled.
- 3) Currently, we are building new boards for the concrete water control structures at Pool 2 and Pools 3a and 3b. Additionally, we have started to clear the dense, invasive woody vegetation that is growing up and reducing access around many of the water control structures.
- 4) Over the past two years, we have begun to clear the feeder ditch that connects Pool 2 to Pool 3a as the flow of water is being hindered from vegetation and sediment build-up.

Brushy vegetation was cut from the sides of the ditch (using a skid steer with a cutter head on front), and this coming year, plans are to remove the larger trees that are compromising the integrity of the ditch. We are considering a number of different means of clearing the vegetation and sediment along the bottom of the ditch (i.e., using a Marsh Master to mow remaining vegetation, and/or a Bottom Feeder, to clear the sediment) including any necessary permits.

5) Last spring, we put a 6 inch riser on existing PVC drain pipe in the 5 acre demonstration pond, just north of Headquarters driveway, to increase the water levels over time naturally through precipitation events. The purpose was to provide more open water to migrating waterbirds and to kill some of the upland vegetation that had encroached into the wetland. Over the past year, water levels increased (2 to 3 feet in deepest areas) and upland vegetation was replaced by wetland species. Formal surveys were not conducted, but based on incidental observations by staff this past spring, wildlife responded to the greater abundance of water. There was a noticeable increase in the number of great egrets and waterfowl using the wetland. We also observed a tundra swan, multiple green herons, and a number of Canada Geese. Recently, we drained the demonstration pond to expose mudflats for shore birds and to experiment with moist soil management on this pond for both shorebirds and waterfowl. We characterized the cegetation and water levels prior to draining the wetland. Refuge staff and interns also cleared sections of Burreed (Sparganium americanum) to increase the size of the mudflats and facilitate growth of Pennsylvania smartweed, which is an important native food resource for waterfowl. Plans are to raise water levels (mechanically fill from Middle Brook) prior to the fall migration this year. We plan on mowing a portion of this field on an annual basis to increase wildlife viewing opportunities.

Comment: An individual questioned how the USFWS can and would manage the water control structures. This individual is concerned with ability of brush/shrub habitat to foster many obligate plant species and there is only one native tree (Atlantic White Cedar) in NJ that is an obligate species. They are concerned that many plant species in the Great Swamp would have flood tolerance issues. In addition, they stated that, based on the statement: "Since the primary purpose of the refuge is to provide foraging, resting and staging habitat for migratory waterfowl, maintaining a mixture of open water and open marsh will continue to benefit several waterfowl species listed as priorities;" maintenance dredging may be a better suited management effort than continuing to adjust open water levels to meet the Great Swamp NWR goals. Therefore, careful study of what may be impacted by raising water levels must be considered.

**Response:** We will consider all reasonable alternatives as we develop and implement an impoundment management plan; we have not committed to a final management direction. The five wetland impoundments are connected through a series of low-level dikes and water control structures. Currently, we manage the impoundments with minimal manipulation, except drawdowns that have been recommended for every seven years to mimic a natural drought cycle. As part of the 5-year review process, one of the goals is to develop recommendations for water-level management activities for each impoundment to maintain or enhance habitat for waterbirds based on research findings, including criteria to evaluate the effects of such activities and for long-term monitoring. Plans are to revisit the need and

feasibility of conducting moist soil management activities on refuge impoundments based on current conditions and lessons learned from past management actions.

**Comment:** A few commenters expressed questions about the study of impoundment management that is proposed and asked that the results be shared with the public.

**Response:** The final results of impoundment studies will be made available to the pubic upon request. We will incorporate the results of this research into our Habitat Management Plan as we refine our impoundment management program.

## **Water Resource Management**

**Comment:** One individual commented that none of the alternatives will work if the damage the Army Corp of Engineers did isn't corrected. When they changed the flow of water the swamp started quickly to become a marsh. No flushing mechanism and the swamp became not much more than a few types of plants and tons more mosquitos.

In addition the individual stated that "If you look in some of the pools of water after a rain you see the colors red green and blue, no doubt courtesy of the government dropping tons of chemicals on us via The Weather Modification act of 2005. There used to be insects, amphibians and many types birds. Not anymore!"

**Response:** We agree that early efforts to drain the swamp changed the natural hydrology of the area and altered the vegetation communities. Since the establishment of the refuge in 1960, refuge management has worked to restore the hydrology of the area to as close to natural as possible, especially east of Long Hill Road. As a result, hydrology of the swamp has improved greatly and has been brought back closer to a natural state over the course of the past 50 years.

Great Swamp NWR is recognized as a biodiversity hotspot in the region. As evidenced in appendix A, the list species that occur on the refuge is very extensive. The BioBlitzes that were conducted on the refuge in 2009 and 2011 documented the great diversity of species that use the refuge.

## **Water Quality**

**Comment:** One individual asked: "What can be done to improve water quality of the streams influencing GSNWR now that problems have been identified?"

**Response:** The streams outside of the Great Swamp National Wildlife Refuge influence the water quality both within and downstream of the swamp. The Great Swamp staff have been active in the surrounding communities for decades, including in efforts by the Ten Towns Watershed Management Committee to improve water quality throughout the watershed. Great strides have been made since the establishment of the refuge by agencies upstream from the refuge. We will continue to provide information about water quality issues and work with surrounding landowners, communities, and partners to build upon the improvements that have been made.

## **Reptiles and Amphibians**

**Comment:** One individual raised concerns about impacts to reptiles and amphibians and stated that "your prescribed burn plan will burn up the bog turtle. How many snakes will you burn up? How many snakes will your mowers cut up?"

**Response:** We are aware of the potential impacts of prescribed burning and mowing on reptiles, amphibians, and other wildlife. We carefully address fire-related concerns in our Fire Management and Prescribed Fire Plans. We have adjusted the schedule for mowing to fall and winter to minimize conflicts with wildflowers, butterflies, birds, turtles, and other species that could be impacted by mowing during more active times of the year. We also try to mitigate the impacts of burning and mowing by scouting treatment areas ahead of time when practical.

## **Public Use**

**Comment:** On several pages I noticed statements saying that wildlife viewing trails would remain open during the expanded hunting. This bolstered the claim that it was a compatible use. There are other pages stating that wildlife viewing areas would be closed during the hunting periods for safety considerations. There is no way that the expanded hunting programs can fulfill both the compatibility use and safety objectives at the same time.

**Response:** The Service's policy is to provide expanded opportunities for recreational, public hunting when it is compatible with the Refuge System mission and specific refuge purposes, and consistent with sound wildlife management and public safety. You correctly pointed out an inconsistency in the document that will be corrected. The deer bow hunt will be conducted during the fall season over a 5-day period in October. Weapons will include long bow, recurve bow, compound bow, and crossbow. The turkey hunt will occur during the spring season, in April and May. The hunt will consist of a 1-day youth hunt at the end of April, followed by a regular hunt during a 1-week period in late May. Weapons will include shotgun using non-toxic shot or bow. During both seasons, the refuge will remain open to the public.

The refuge takes extra safety precautions during the current, annual 5-day deer firearm season. Much of the land adjacent to the refuge is residential and some area residents have expressed concern over the use of firearms to hunt deer. To address these concerns, the refuge is closed to all other public uses on the scheduled days of the regular hunt, and the western half of the refuge is closed during the youth hunt. Additionally, "Safety Zones" are delineated, within which hunting is not permitted. Safety Zones (1,329 acres) include refuge lands within about 450 feet of all residences, buildings, parking areas, and equipment storage facilities.

The additional proposed hunting opportunities do not pose the same risk to public safety as the current firearm deer hunt for a number of reasons. First, bows are a limited range weapon, requiring hunters to be relatively close to their targets. The nature of turkey hunting, which entails calling the birds in, also requires that hunters be in close proximity to their target. In both cases, the highly selective nature of these hunts significantly reduces the chances of bodily injury. For example, for turkey hunting, based on New Jersey Division of

Fish and Wildlife (NJDFW) records, from 2000 to 2014, there were only 3 turkey hunting related accidents in the state; no fatalities occurred and no non-participants were injured. Additionally, compared to the annual firearm season for deer, for which the entire refuge is open for hunting, during the fall bow and spring turkey seasons, hunting would only be allowed on approximately 5,000 acres of the refuge (about 65 percent of the total area), which includes the Wilderness Area east of Long Hill and New Vernon Roads and the Management Area south of White Bridge Road. The Management Area south of White Bridge Road is closed to public use throughout the year, except during the 5 days of the current deer firearm season or with special permission. Further, there will be significantly fewer hunters on the Refuge during these hunts based on the number of allotted permits, and for the turkey hunt, hunters are required to stop hunting at noon. Finally, the refuge is managing the expanded hunts similar to deer and turkey hunts administered by NJDFW. During all NJDFW hunting seasons the general public is never prohibited from using state game lands or state forests open to hunting. The Refuge will post signs at the Wilderness trailheads during the days of the hunts informing the public that the hunts are underway. Additionally, similar to the firearm deer hunt, hunting will not be permitted in "Safety Zones", and following state regulations, carrying a loaded firearm within 450 feet of a building and carrying a bow with an arrow in place within 150 feet of a building (whether or not occupied) will be prohibited.

## **Hunting (General)**

**Comment:** The preparation, deer hunt, and period after have proven in the past to be very disruptive to wildlife viewing. For weeks on end following the hunt there has not been a creature in sight. Hurting the spring viewing season that so many people look forward to is reprehensible.

**Response:** By definition, there will be some wildlife disturbance associated with the existing and planned hunting opportunities. We have not documented or observed the same level of disturbance that is described in this comment. With regard to the spring hunt, the timing coincides with the end of peak bird migration to minimize disturbance to species migrating through the area. To further reduce the level of disturbance to wildlife, we have proposed limiting the number of hunters on the refuge to a density of no more than two hunters per square mile. The sedentary nature of turkey hunting, as described above, will also keep disturbance to a minimal level. Turkey hunters will also be required to stop hunting at noon and promptly leave the field.

**Comment:** A number of commenters expressed concern about allowing any hunting at Great Swamp NWR or increasing the amount of hunting.

**Response:** The National Wildlife Refuge System Improvement Act of 1997 (Refuge Improvement Act) lists hunting as one of six priority, wildlife-dependent public uses to receive enhanced and preferential consideration in refuge planning and management. In addition to hunting, other priority uses include fishing, wildlife observation and photography, environmental education and interpretation. Our mandate is to provide high-quality opportunities for these priority uses where they are compatible with respective refuge purposes, goals, and other management priorities.

Regardless of individual opinions about the appropriateness of hunting on refuges, the Refuge Improvement Act requires that we give preferential consideration to the six priority, wildlife-dependent uses.

**Comment:** Due to the reduced populations – hunters have been more aggressive in attempting to find prey. This has resulted in a more dangerous environment during allowed hunting times for those who visit the Great Swamp and stroll through the limited areas that are not swamp.

**Response:** The data that we collect annually during the 5-day firearm deer hunt (1-day youth and 4-day regular deer hunt), and the actions that the Refuge takes to ensure a safe outdoor experience suggest otherwise. Most importantly, during the shotgun season for deer that you reference, the refuge is closed to all other users, so no other users are legally "visiting" any areas of the refuge.

In September 2011, deer on Great Swamp NWR and across west-central New Jersey experienced a severe outbreak of epizootic hemorrhagic disease (EHD). In response to the low deer numbers, in 2012, the bag limit was reduced to one deer of either sex for all hunters. In response to a number of factors, during the 2012 and 2013 seasons the total deer taken and percentage of hunters who were successful at harvesting a deer were significantly lower than the years prior to the 2011 EHD outbreak. Low harvest and reduced hunter success were due, in part, to the fact that fewer hunters purchased permits these two years. For example, about half as many Great Swamp NWR deer hunting permits were purchased by hunters in 2012 (98 permits) compared to 2011 (194 permits), probably a response by hunters to the 2011 EHD outbreak and/or the regulation changes of 2012. Thus, maximum hunter density in the Management Area was 1 hunter per 42 acres and maximum hunter density in the Wilderness Area was 1 hunter per 105 acres. Further, in 2012, the first two days of the 4-day regular season were cancelled due to safety concerns over storm damage from Hurricane Sandy and so no hunters were even on the refuge these days. For the remaining two days of the hunt, based on the low number of vehicles observed in the refuge's 31 hunter parking lots, many hunters did not even make it to the refuge to hunt in 2012, as residents were still dealing with the aftermath (i.e., power outages, downed trees, long lines for gasoline, etc.) of the hurricane.

In 2013, a total of 107 hunters purchased Great Swamp NWR deer hunting permits. Maximum hunter density in the Management Area was 1 hunter per 39 acres, and maximum hunter density in the Wilderness Area was 1 hunter per 92 acres. Thus, compared to hunter density in 2011 (Maximum hunter density was 1 hunter per 21 acres and 1 hunter per 31 acres for the Management and Wilderness Areas, respectively), the density of hunters on the refuge was actually lower during the two years following the EHD outbreak, reducing the chances of accidents or bodily injury.

The regulation changes of 2012, which were maintained in 2013, appear to be effective at reducing overall hunting pressure and creating conditions for population recovery, by limiting harvest of adult does. In addition to information obtained from the annual pre-hunt spotlight survey, based on conversations with hunters at the Deer Check Station, many hunters in 2013 actually reported seeing deer and were passing up does to get a buck; the

previous two years many hunters reported seeing no deer. The fact that hunters were actively passing up opportunities to harvest an animal does not support the notion that "hunters have been more aggressive in attempting to find prey". Additionally, Great Swamp NWR takes multiple actions to ensure a safe outdoor experience for hunters during the 5-day period of the annual deer hunt. Among these, the entire refuge is closed to all other public use activities on the designated days of the deer hunt with the exception of the one-day youth hunt that takes place in the Management Area; at this time the Wilderness Area remains open to the general public. No bodily injuries or accidents occurred during the hunts following the 2011 EHD outbreak.

**Comment:** The plan states that efforts will be made to educate the public about hunting. From reading the CCP in detail, it appears that proposed expansions to include archery and turkey hunting are purely for recreational purposes. It would be wrong to give the impression to the public that there are sound conservation principles for it. I hope any attempts at education will be a balanced approach, not just providing a pro-hunting stance.

Response: Under law and policy governing refuges, hunting is an acceptable and traditional form of recreation, particularly in areas where it historically has been practiced. One of the refuge strategic goals as well as a Visitor Services goal is to provide quality wildlife dependent recreational opportunities, which include hunting. Hunter harvest data is also collected and analyzed by our Wildlife Biologist. Information gathered each year is used to adjust regulations to ensure that the biological objectives of the hunt are realized. Close monitoring will be conducted to document factors impacting refuge turkeys and deer to ensure a viable population and sustainable harvest. The hunters participating in the hunt will receive information regarding the rules and regulations regarding hunting on the refuge as well as a hunt map showing areas of the refuge that may be hunted.

Comment: One individual objected "to the proposal to increase hunting in the Great Swamp of Gillette NJ and attached are 2 excerpts from many, one of which is the U.S Fish & Wildlife fact sheet, sighting that hunting can be detrimental to many forms of wildlife. As stated below by the Wildlife Center of Virginia: In 1991, the public became very concerned that nearly four million waterfowl were dying each year from lead poisoning in North America. Ducks and geese were ingesting bits of lead they found while filter feeding on the bottoms of wetlands, marshes, shallow estuaries, or other bodies of water. The lead fragments the birds ingested were mainly shotgun pellets that had missed their primary target and rained down over the water."

**Response:** Lead in the environment is certainly a serious issue and one that we are concerned with as well. As mentioned in your comment, lead pellets can be a threat to waterfowl and raptors. The refuge has never allowed waterfowl hunting and is not proposing to do so. The increased hunting opportunities that we are proposing will not increase the amount of lead on the refuge. Archery hunting is not a source of lead in the environment, since arrows are made of steel. For our spring turkey hunt, we will require the use non-toxic ammunition.

**Comment:** Currently, during the deer hunt, the refuge is closed for safety reasons, I presume. For the proposed turkey hunts (obviously firearm) as I understand it the refuge will not be closed as the area involved would be "...approximately 5000 acres...which includes the Wilderness area

east of Long Hill Road and Management area south of White Bridge Road, with the exception of land designated as "Safety Zone" or "No Entry"." If I understand that correctly, that means that the area where the WOC is located (west of Long Hill Road and the Wilderness area) is just on the other side of a narrow road from the area where firearms may be discharged. I have a safety concern regarding that. I see that as a little close to the road where you may have people driving, walking or biking. I share a little of that concern for the proposed archery season as well.

**Response:** Visitor safety is a major consideration that directly influences the management of hunting on the refuge. "Safety Zones" are delineated, within which hunting will not be permitted. Hunters are also prohibited from discharging a firearm or bow on or across highways or roads. Hunters are responsible for properly identifying their target and what is beyond it. Occupied dwellings also maintain a safety zone of 450 feet for firearm hunters and 150 feet for archery hunters. Hunting within a safety zone of 450 feet around school playgrounds is also prohibited. Regulations will be enforced by a Federal Wildlife Officer. In addition, as mentioned earlier, the additional proposed hunting opportunities do not pose the same risk to public safety as the current firearm deer hunt for a number of reasons. First, bows are a limited range weapon, requiring hunters to be relatively close to their targets. The nature of turkey hunting, which entails calling the birds in, also requires that hunters be in close proximity to their target. In both cases, the highly selective nature of these hunts significantly reduces the chances of bodily injury. For example, for turkey hunting, based on New Jersey Division of Fish and Wildlife (NJDFW) records, from 2000 to 2014, there were only 3 turkey hunting related accidents in the state; no fatalities occurred and no nonparticipants were injured. Additionally, compared to the annual firearm season for deer, for which the entire refuge is open for hunting, during the fall bow and spring turkey seasons, hunting would only be allowed on approximately 5,000 acres of the refuge (about 65 percent of the total area), which includes the Wilderness Area east of Long Hill and New Vernon Roads and in the Management Area south of White Bridge Road. The Management Area south of White Bridge Road is closed to the public throughout the year, except during the 5 days of the current deer firearm season or with special permission. Further, there will be significantly fewer hunters on the Refuge during these hunts based on the number of allotted permits, and for the turkey hunt, hunters are required to stop hunting at noon. Finally, the refuge is managing the expanded hunts similar to deer and turkey hunts administered by NJDFW. During all NJDFW hunting seasons the general public is never prohibited from using state game lands or state forests open to hunting. The Refuge will post signs at Wilderness trailheads during the days of the hunts informing the public that the hunts are underway.

**Comment:** We support your goal to expand the hunt program by permitting archery for deer and opening the refuge to turkey hunting. These activities have nominal environmental impact and greatly benefit the constituents who directly support the refuge system through their license fees.

**Response:** Hunting is a priority wildlife-related public use on National Wildlife Refuges per the National Wildlife Refuge System Improvement Act of 1997. Refuges have a proactive responsibility to provide priority uses when such uses are appropriate and compatible with the refuge's purpose. We have determined that deer archery hunting and spring turkey hunting are compatible with the purposes of Great Swamp NWR and have documented such

in Compatibility Determinations included in Appendix C. Both uses are included in our final CCP.

**Comment:** I urge you to limit hunting to animals whose populations have grown to the point where they are harmful to the Great Swamp ecosystem. Deer are an obvious example. Raccoons seem to be another. The CCP lists raccoons as a "nuisance animal," and if they have indeed overpopulated the Great Swamp, their predation of bird nests and amphibians could be undermining some of the very species we are trying to encourage. If the refuge wishes to expand hunting opportunities, please explore the possibility of a raccoon hunt, designed specifically to control the population for ecological reasons. Hunting should be allowed in the Refuge only where the target creates a problem, not for the pleasure of killing an animal.

**Response:** The raccoon is a species that periodically is problematic at the refuge at specific sites, and current management includes provisions to control this species when necessary. For example, in past years, raccoons that interfered with duck banding were trapped and relocated to other parts of the refuge. This year, a small number of raccoons have been removed from a site where the refuge is attempting to restore a rare turtle population following several predation-related turtle mortalities.

**Comment:** The Refuge staff has yet to consider humane methods of animal population management methods, if this must be considered at all, or to perhaps ever acknowledge that hunting and fishing may in fact not be what most visitors would like to see permitted within a refuge environment. So long as we continue the trend of attempting to alter the balance in nature, by hunting, developing, and changing the landscape, there will always be the perception that nature cannot simply be left to its own devices

Response: Hunting is one of six wildlife-dependent public uses as defined by the National Wildlife Refuge System Improvement Act. Our mandate is to provide high-quality opportunities for these priority uses where they are compatible with respective refuge purposes, goals, and other management priorities. Hunting at Great Swamp National Wildlife Refuge is both a management tool and recreational opportunity. Deer populations, for example, can cause problems for habitat management, including a reduction of understory plants and the spread of invasive species when deer numbers exceed the carrying capacity of their environment. Such was the case when deer hunting was started at the refuge in the 1970's. Through years of careful management, however, the size of the population was reduced to the refuge's management objective of 18-20 deer/mi2, which scientific literature indicates is appropriate for habitats like those found on the refuge. Hunting is also a traditional recreational activity enjoyed by millions of users across the country, including at Great Swamp NWR. We understand that there is a wide variety of visitor opinions about what should be allowed on the refuge. The CCP is an attempt to balance the needs of the visiting public, the needs of refuge management, and our legal and policy mandates.

### **Deer Hunting**

**Comment:** A number of individuals and the GSWA commented in favor of bowhunting for deer. They mentioned that it was safe and consistent with prudent wildlife management. In addition individuals commented on the positive aspect of expanding hunting opportunities

**Response:** These comments were noted. We agree.

**Comment:** I oppose permitting archery for deer. We are not a hunting ground. We are a wildlife REFUGE. The deer are more subject to suffering from bow & arrow.

**Response:** As stated above, in the National Wildlife Refuge System Improvement Act of 1997, Congress declared that hunting is an appropriate use of a national wildlife refuge and that hunting should be facilitated when it is found to be compatible with the purpose of a refuge. The compatibility determination for hunting is included in appendix C. Improvements in bow technology and the use of broadhead arrows has reduced the number of deer that are injured and not immediately killed.

## **Turkey Hunting**

**Comment:** To add another game species, turkey, to that roster of abuse is outrageous in my opinion. And how long will it be before the Refuge decides it must kill animals that prey on deer and turkeys, so that those animal predators don't rob human predators of their hunting enjoyment? I can't believe that there are not sufficient natural predators in the Refuge to control a turkey population not inflated to create hunting opportunities. If lack of animal predators is more than a temporary problem, OvoControl G works on turkeys as well as on geese. In addition, the Board of the Friends of Great Swamp NWR commented in opposition to the spring turkey hunt. Although we understand that hunting is an FWS supported initiative, we feel that this additional proposed hunt would have more negative than positive benefits. Turkeys do not have negative impacts on habitat or other wildlife. This is a wildlife refuge, with a wildlife first mission. Allowing the hunting of a charismatic species for purely recreational purposes will appear to many as inconsistent with other Refuge programs to preserve and protect wildlife. We do not support closing the Refuge for any additional hunts. However, we do feel there are safety issues, real or perceived, with allowing hunters and other visitors in the same areas. We are also concerned about the effect of hunting on ground-nesting species, especially in the spring. We feel the benefit of offering additional recreational experiences for a few individuals is outweighed by the potential safety issues and the negative public response to hunting a muchadmired and photographed species.

Response: Under current policy, hunting is recognized as an appropriate use of the refuge that should be facilitated as a wildlife dependent recreational opportunity when it is found to be compatible with the purposes of the refuge (see Compatibility Determination in Appendix C). The intent of the proposed turkey hunt is not for turkey population control. The visitor services program goals include providing quality wildlife-dependent recreational opportunities and hunting is an integral part of the visitor services program. Based on hunter density, hunter success ratios, the length of the hunt, and anticipated harvest, allowing a spring turkey hunt will not negatively impact the local or regional turkey population. With regard to other users and hunters in the same proximity, we understand the concern about safety. The area south of White Bridge Road and west of New Vernon Road is closed throughout the year to public use except during the deer hunt or by special permission. Therefore, the Wilderness Area would be the only area that could potentially have non-

hunters present while the area is being hunted. Turkey hunting is very different from other types of hunting. By law, turkeys may only be hunted by calling with non-electronic devices. In addition, turkey hunting will occur from sunrise until noon, which will leave the remainder of the day for those users that are not comfortable using the area while hunting is occurring. Therefore, risk to non-hunters is low. Similarly, most archery hunters hunt from removable treestands that offer clear views of the target deer at close ranges. We will take additional safety measures such as posting signs at wilderness trailheads to advise the public when the hunt is underway. We will also publish notice in local newspapers and post alerts in refuge kiosks and on our website.

**Comment:** Opening a significant area of the Refuge to Turkey hunters in the Spring has the potential of disturbing other nesting birds. I see no justification for a Turkey hunt. Turkeys do not do any significant damage to the refuge. There are other animals, such as Raccoons that can cause damage and could be hunted if the GSNWR feels that they must have a hunt for "sport".

**Response:** The number of turkey hunters that will be permitted to hunt will be low. A total of 16 hunters would be allowed on the refuge during the one week hunt which equates to a density of 2 hunters per square mile (see the Compatibility Determination in Appendix C). We anticipate that impacts to nesting birds will be minimal. The combination of the low numbers of hunters and the sedentary nature of turkey hunting will help ensure that there will be minimal amounts of disturbance. We considered other hunting seasons, including raccoon. We agree that raccoon can impact turtle and waterfowl in particular, but we decided against proposing raccoon hunting for a number of reasons, including the timing of hunting (night). The refuge also has an adequate management program for dealing with nuisance animals.

Comment: Hunters and anglers provided funding for the restoration of wild turkey populations in New Jersey and throughout the United States. Wild turkeys were re-introduced to the refuge in the 1980's and the flocks on the refuge have been available for viewing and photography for many years. Alternative B allows for establishment of limited wild turkey hunting on the Great Swamp National Wildlife Refuge. Limited access hunting under the regulations established for turkey hunting by the New Jersey Division of Fish and Wildlife will in no way threaten the future of wild turkeys on the refuge. As turkey hunting is primarily a sedentary experience for hunters requiring camouflage clothing and the use of calling devices, few other visitors will be aware that it is taking place. The potential for disturbance of migrating birds is minimal because of limited hunter numbers. Turkey hunting is a safe sport with relatively low success rates and few shots fired. I strongly support this action within Alternative B.

**Response:** We agree and the points you make were factors in our decision to include turkey hunting in the final CCP.

## **Waterfowl Hunting**

**Comment:** One individual wrote in support of limited waterfowl hunting.

**Response:** Great Swamp NWR was established in 1960 primarily for the protection of migratory birds, including migratory waterfowl. Periodically over the years the refuge has

received requests to open to waterfowl hunting. Hunting is a priority wildlife-dependent public use on refuge lands. The refuge has denied such requests, however, primarily over concerns that the disturbance associated with hunting the relatively small areas where waterfowl congregate would cause birds to abandon the refuge. Great Swamp NWR is one of the few places in the area that provides suitable, protected habitat for large numbers of waterfowl. Birds driven off the refuge would be forced to travel considerable distances to find other suitable locations. In addition, the refuge could not support large numbers of waterfowl hunters given the small area available to hunt. Providing waterfowl hunting opportunities for a relatively small number of users would negatively impact a much larger user group whose enjoyment of the priority public uses of wildlife observation and photography would likely be reduced significantly through hunt-related disturbance.

## **Fishing**

**Comment:** Eight commenters wrote in opposition to including fishing access in future management at the refuge. They cite concerns about discarded fishing line and impacts of lead on waterfowl.

**Response:** We share these concerns and took them into consideration in our decision not to authorize fishing on the refuge in the final CCP.

**Comment:** Two individuals and the Great Swamp Watershed association commented in support of allowing fishing on the refuge. They indicated that fishing would be a gateway activity for engaging youth and that there would be minimal disturbance to other wildlife.

**Response:** Fishing is identified in the National Wildlife Refuge System Improvement Act as a priority public use on refuges and we agree that, under the right circumstances, fishing could serve to engage youth and others. Fishing at Great Swamp NWR, however, faces numerous resource, access, and safety constraints that greatly limit opportunities. Demand for fishing at the refuge is low. A 2010-2011 USGS survey indicated that 75% of visitors did not consider fishing "somewhat important" or "very important". The largest proportion of visitors surveyed (45%) considered fishing "very unimportant" (Sexton et al. 2012). In the recent past, the refuge hosted an annual fishing derby at a local municipal park. The derby was cancelled in 2009 as interest and participation declined.

The Passaic River flows along the refuge's western boundary and supports a warmwater fishery. It is also stocked with trout by the State when water temperatures are cooler. Fishing is allowed in the Passaic both from the water and from the west bank across the river from the refuge. In addition to the Passaic River, fishing opportunities are readily available at a number of other local sites. Partners such as the Environmental Education Center at Lord Stirling Park provide quality local alternatives to fishing on the refuge.

Opportunities for fishing on the refuge are limited primarily by site conditions. Some areas that might have fishing potential, as evidenced by unauthorized fishing activity, lack parking facilities and are potentially hazardous due to their proximity to busy roads. Fishing access in the Wilderness Area was also dismissed due to safety and access issues. A few small ponds may have fish but access to the ponds is limited. Opening these areas to fishing would

require new trails and parking areas at considerable expense and environmental impact. Alternative D proposes potentially opening the borrow pond behind Refuge Headquarters to fishing. This option is problematic, however, since the site is closed after hours and on weekends when the building is vacant for security reasons. The pond is also quite small and shallow and would require significant enhancement in order to provide a very modest fishing opportunity. The potential also exists for discarded fishing line, lead weights, hooks, and released bait fish to negatively impact wildlife. These issues aside, fish surveys (see chapter 3, section 3.6.6) demonstrate that overall, refuge waters do not support large numbers of popular game fish. Enhancements necessary to improve the fishery are limited by resources and permitting requirements that are likely to be complex.

## Wildlife Observation, Photography, and Public Access

**Comment:** Improve the habitat and viewing opportunities for the numbered stops on the Wildlife Tour Route and/or evaluate relocating some of the stops for better visitor experiences. Reexamine the numbered stops in light of the change to Pleasant Plains Road at Marsden's Corner. Consider including a stop on the Refuge Access Road, north of the Visitor Center, at one of the two ponds. Providing additional pull-offs or parking opportunities along the Wildlife Tour Route would also be beneficial.

**Response:** We are currently looking at updating the Wildlife Tour Route and extending it north to the Helen C. Fenske Visitor Center. We are also looking into the use of new technology to improve the quality of the tour and engage new audiences.

**Comment:** We support the elimination of dead-end trails in the Wilderness Area. These are hard to maintain and not very enjoyable. We support the connectivity of existing Wilderness Area trails, but did not see this indicated on the Alternative B map (p. 3-62) only Alternative D map.

**Response:** Under our final management direction, we would continue to maintain dead-end trails. We agree that they can be difficult to maintain and visitors sometimes get lost at the end of the trails. They do, however, provide access to other features of the Wilderness Area and are preferred by some users. Connecting the two systems of Wilderness trails would be extremely challenging. The topography and wet areas between them would require extensive boardwalks which are generally prohibited in Wilderness Areas. We do not propose connecting them as a part of our final management direction.

**Comment:** Page 3-109: Move the following paragraph, in its entirety, from Alternative D to Alternative B, with the related Strategies.

"In addition, this objective includes the evaluation of a Visitor Center pond that would provide a unique opportunity for teaching aquatic ecology through instructor or volunteer guided observation in an accessible and controlled setting." Strategy: "Construct a pond near the Visitor Center for additional wildlife observation and educational opportunities."

This is a project that the Friends have supported for several years. We feel it would provide a meaningful educational experience for visitors. It would also provide a resource for school groups who come to the refuge. There are opportunities for interpretation of invertebrates, native wetland plant species, and close up observation opportunities for visitors. If associated with the Nature Detective Trail, a pond would significantly expand and enhance learning opportunities

for children, school groups, and adult visitors. The pond would be located in an area already designated for visitor information and orientation.

**Response:** With the current environment conditions surrounding the Visitor Center, there are wetland habitats within close proximity that offer opportunities for visitors to observe aquatic invertebrates and wetland plant species. Also with the development of other trails near the Visitor Center there are possibilities to use or enhance existing open waters for interpretation along the trails. We have concerns over potential permitting issues associated with constructing a pond in a wetland area as well as the long-term maintenance needs of such a pond. Taking all of these factors into consideration, we do not agree that construction of a new pond is necessary at this time.

**Comment:** A viewing tower along Pleasant Plains Road is a good idea, especially if the Wildlife Tour Route is revitalized. I do not support opening new trails in the Management Area, except near the Visitor Center. More trails in the management area continue to whittle away at closed parcels of land. These valuable tracts should remain closed for our wildlife. I support the previously discussed trail, which would connect the Somerset County Education Center and its trail system with the Helen C. Fenske Visitor Center. This would be a good opportunity to partner and look at the landscape level, rather than create new trails.

**Response:** The refuge is trying to expand other recreational opportunities for the public by creating quality wildlife viewing and photography opportunities. We try to strive for a balance of ecological integrity and recreation opportunities. We have explored the possibility of connecting refuge trails to the trail network of the Environmental Education Center at Lord Stirling Park but efforts so far have been unsuccessful. We support the idea in principle but realize that there could be many barriers to connecting our trail systems such as cost and permitting issues associated with bridging of the Passaic River. The refuge will continue to evaluate the potential for connecting our trail systems in the future and will address the matter further in our Visitor Services step-down plan.

**Comment:** A pressing need I see and hear from many visitors is for the elimination or reduction of the invasion of aquatic plants in the open water pools in the refuge. This is needed to present a more favorable visiting site for migrating water fowl as well as for viewing wildlife in these pools by the general public. Also a need is seen by many, with whom I interact, for more rigorous trimming of tall grasses at the edges of various pools along the roads within the refuge to enable motorists, cyclists and walkers to better view wildlife in these ponds.

**Response:** The refuge is currently studying the aquatic environments to develop and evaluate management practices. The refuge will develop a plan that balances the environmental needs of wildlife while also providing opportunities for quality wildlife observation.

Vegetation along roads within the refuge, including Pleasant Plans Road, is cut back two to three times each year. This is an ongoing maintenance need and is limited by staff and workload. We will attempt to cut vegetation in high visibility areas, such as the Overlook or in front of ponds along Pleasant Plains Road, more frequently as resources allow to maintain openings for improved wildlife viewing opportunities.

## **Environmental Interpretation**

Comment: There is no indication under this objective that these strategies are "In addition to Alternative A" (stated directly for many other of the objectives). Alternative A (p. 3-48) states: "Continue to maintain and expand as resources allow, kiosks, interpretive displays and signs at the Visitor Center, WOC, wilderness trailheads, parking lots, and headquarters." We would like to see a specific strategy in Alternative B to "maintain, upgrade, and expand as resources allow, interpretive displays and signs at the Visitor Center and other public areas." This CCP includes many objectives and strategies which will increase visitation and generate more use of the Visitor Center. New technologies and initiatives will make the existing displays look and feel outdated. In order to support the visitor services initiatives, it will be important to update the displays and incorporate new technologies in order to engage visitors, especially young people.

**Response:** We agree. We have added to following language to page 3-88 under strategies: continue to maintain and expand, as resources allow, kiosks, interpretive displays and signs at the Visitor Center, WOC, wilderness trail-heads, parking lots, and refuge headquarters. An annual review will be conducted by visitor services staff to consider new technologies for updating displays and signs. New methods to engage visitors, especially young people will be explored and considered for implementation.

## Horseback Riding

**Comment:** The equestrian community appreciates the opportunity to submit this petition to Great Swamp National Wildlife Refuge in support of allowing horse access to the New Vernon/Green Village, NJ trail system by opening up a handful of swamp trials for equestrian use; one specifically is located at the dead end of White Bridge Road in Gillette, New Jersey.

**Response:** Great Swamp NWR was established in 1960 primarily for the protection of migratory birds. Subsequent legal authorities used to acquire land expanded the refuge's purposes to include the conservation of wetlands, the conservation of threatened and endangered species, natural resource protection, and wildlife-oriented recreation.

The National Wildlife Refuge System Administration Act of 1966, as amended by the National Wildlife Refuge System Improvement Act of 1997, established that wildlife conservation is the primary purpose of the Refuge System. The Act also established a process for determining the appropriateness and compatibility of uses on refuges and defined six priority wildlife-dependent public recreational uses of the Refuge System: hunting, fishing, wildlife observation and photography, and environmental education and interpretation. Horseback riding is not a priority public use though it may facilitate priority uses such as wildlife observation. Horseback riding did occur on some refuge lands prior to their acquisition. Once such lands were acquired, however, they became part of the National Wildlife Refuge System and must be managed in accordance with Service legal and policy mandates.

In 1968, 3,660 acres of refuge land east of Long Hill and New Vernon Roads was designated a Wilderness Area by Congress. A portion of Meyersville Road and homes and buildings along this stretch were removed in the late-1960's and 1970's to restore the area to

wilderness conditions per Congress' mandate. At about this time, horseback riding was prohibited from the area including what became the "Orange" trail at the eastern end of White Bridge Road. Horse use was prohibited primarily to prevent natural resource damage and to protect public safety.

The Wilderness Area currently provides a system of primitive dirt hiking trails approximately 8.5 miles in total length. Natural resource damage concerns associated with horse use include soil disturbance, erosion, and the spread of invasive plant species. Soils throughout this area are predominantly wet and poorly drained. The impacts from horse use would likely lead to major disturbances along the trail system as hooves churn up the muddy soil. Such damage would be slow to heal, lead to erosion, and expose disturbed areas to invasion by invasive plants (Pickering et al. 2010; Torn et al. 2009; Newsome et al. 2008; Davenport 2003). Given the fragile nature of the soils, even a modest amount of horse use is likely to create a disproportionately negative impact (Torn et al. 2009). Horses are non-ruminants and their manure has the potential to spread invasive plant seeds (Torn et al. 2010; Campbell, JE and DJ Gibson 2001). Large amounts of manure and urine could also foul refuge waters. Horse waste would also diminish the experience of non-horse users who must step around such waste to avoid it on the trail.

The refuge's wilderness trail system was not designed, and is not maintained, for horse use which contributes to public safety concerns. In many locations the trail is grown in and less than 10 feet wide. Under these conditions, it would be difficult for hikers and horses to safely pass one another. Combined bridal/hiking trails, especially when so narrow, are unsafe and not a recommended practice. Exposed roots and fallen timber make footing treacherous in numerous locations. Seven wooden bridges and several sections of boardwalk have been installed along the trails as the minimum required to protect public safety at potentially dangerous water crossings. These structures were not designed to accommodate the size or weight of a horse and rider and raise additional safety concerns. Wilderness trailheads were also not designed with horse use in mind. Two of the four trailheads are small (Long Hilland Woodland Roads) and could not accommodate more than 1-2 trucks and trailers before the parking area was full.

Pleasant Plains Road, on the other hand, has long been open to horseback riding. In fact, in the late-2000's the refuge opened an additional 1 mile of this road to horse use following the acquisition of 0.75 miles of road north of Great Brook Bridge and the construction of a new 0.25 mile access road connecting to Lee's Hill Road. The surface of Pleasant Plains Road is smooth and covered with either asphalt or hard-packed gravel. The road is 18-20 feet wide in all places and road shoulders are regularly mowed to push back vegetation. There are no structures along the length of the road that could not support the weight of a horse and rider. Ample parking for a truck and trailer is available at Headquarters and the Visitor Center. Given the conditions that prevail along Pleasant Plains Road, we have determined that horseback riding is an appropriate and compatible public use in this location. A copy of the Finding of Appropriateness and Compatibility Determination are included in Appendix C of the CCP.

Several respondents requested that trails be opened to horseback riding for local residents only. Such a request cannot be accommodated however as, by law, National Wildlife Refuge System lands are owned and managed for all Americans equally. There are numerous horse owners and boarding operations in the Great Swamp area and even more throughout the region. Since access cannot be restricted, the potential exists for use to exceed local levels with correspondingly larger impacts. Several public and private horse riding facilities can be found in close proximity to the refuge including the Somerset County Park Commission's 450 acre Lord Stirling Stable less than 1 mile to the west.

We project that visitation will increase 2% per year over the 15 year life of the CCP. Should horseback riding be permitted on refuge trails, conflicts between horse use and other public uses are quite likely to develop (Newsome et al. 2008). Allowing a non-priority public use like horseback riding on refuge trails would benefit a small segment of the refuge's user base while potentially creating a disproportionate impact on other users pursuing priority public uses. The resources required to manage horse use would reduce our ability to provide for priority high-quality wildlife-dependent public uses. Given valid concerns over resource damage, public safety, staff and budgetary limitations, and the availability of alternative equestrian options in the vicinity, we must unfortunately deny requests to open refuge trails to horse use.

**Comment:** I am completing this comment form to request horse access on a limited amount of trails through the Great Swamp be considered for the CCP. Especially being able to access the trails from the dead end section of White Bridge road toward Green Village for the purpose of observing wild life from horseback.

**Response:** We understand the desire to use the refuge's wilderness trail system for horseback riding. However, after a careful analysis of likely impacts to natural resources and public safety, staff and budgetary limitations, and equestrian alternatives in the vicinity of the refuge, we must deny this request. See the above response for additional information.

Comment: I am concerned about the lack of horse access at the end of White Bridge Road. The main trail, previously a paved road, allows access to the horse trails in Green Village. When the paving was removed from the road and the trail closed to horses, it was not due to any problem with the horses or the riders, it was to increase the wildlife and wilderness lands, preventing the establishment of a nearby airport. The victory was the prevention of the airport, but the riders lost in the process. This makes no sense to me. Now, not only can I not observe and enjoy the wildlife area by horseback, but I lost access to the horse trails on the other side. Instead, I now have to trailer my horse to the trails on the other side of the swamp. The disadvantages of and problems with the current situation are:

- 1) Riders must trailer to the other side of the swamp. This increases traffic (trailers pulled by large vehicles small cars do not pull horse trailers, large SUVS or trucks do) in wildlife areas and increases air pollution in the same areas.
- 2) Riders cannot enjoy wildlife by horseback. Horses are prey animals and are naturally quiet. When I ride on a trail, my horse is actually quieter than I am when I am walking.

**Response:** Response: We understand the desire to use the refuge's wilderness trail system for horseback riding and realize that the area was open to riding many years ago. However, after a careful analysis of likely impacts to natural resources and public safety, staff and budgetary limitations, and equestrian alternatives in the vicinity of the refuge, we must deny this request. See the above response for additional information.

Regarding the need to trailer horses to the eastern side of the refuge, equestrian facilities are available on the western side in close proximity to the refuge including the large Lord Stirling Stable complex and several smaller private horse boarding operations. We agree that riders can enjoy wildlife by horseback and, while not a priority public use, horseback riding can facilitate priority uses such as wildlife observation. For that reason, the stretch of Pleasant Plains Road controlled by the refuge (recently extended from South Gate to Lee's Hill Road) has long been open to horseback riding and will remain so in the final CCP.

## Bicycling

**Comment:** I would like to see the Great Swamp National Wildlife Refuge become more bicycle friendly. Some roads through the Refuge do not allow for safe travel for motorized vehicles and bicycle riders together. Designated bicycle lanes alongside roadways may improve safety and pleasure. Reducing speed limits and/or speed bumps may also help. Pleasant Plains Auto tour route could include a paved multi use path to accommodate bicyclists, pedestrians etc..

**Response:** Many of the popular bicycling routes through and around the refuge are on municipal and county roads over with the refuge has no jurisdiction. Such roads include Long Hill, New Vernon, Lee's Hill, Pleasantville, and White Bridge Roads. We agree that these roads would benefit from designated bicycle lanes as they are narrow and heavily travelled by motor vehicles. The refuge has and will continue to support local and county efforts to develop bicycle lanes in ways that ensure public safety and do not degrade refuge resources.

Pleasant Plains Road from the cul-de-sac north of the Visitor Center to South Gate, including the Visitor Center access road, is a refuge road that is open to bicycling. Slightly more than half of this length is gravel while the remainder is asphalt. Speed limits are enforced at 15 mph for the gravel section and 25 mph on the asphalt. Two speed bumps are placed along the gravel section to further reduce speeding. Constructing a paved multi-use path along or adjacent to the road was considered and rejected. Pleasant Plains Road is narrow (18-20 feet wide), flanked by deep ditches in many locations, and heavily travelled by pedestrians, bicyclists, and motor vehicles. A paved path along its edge would further narrow the roadway making it difficult for vehicles to pass and potentially increasing safety risks. A paved path paralleling the road would traverse numerous wetlands and other sensitive habitats and disturb wildlife in areas currently closed to public use. In either instance, permitting would likely be complex and lengthy and funding is not available to either construct or maintain such a path.

**Comment:** Paving and making access easier through the Great Swamp would encourage more bicycle riders (to include motorcycles) to inevitably use the "shortcut" once it becomes better

known. The biking roads are well known to local bicycle stores, groups and clubs and the increase traffic may create conflicts and accidents. The existing road is already narrow (barely two cars width) and paving a section of the gravel road (either side or both sides?) would not only increase the number of bikes but bike speeds. If the paved areas are not wide enough, some riders may go too fast on the paved areas and then fall when the thin tires slide on the gravel accidently. Currently, the gravel surface deters many two wheeled vehicles to ride slowly over the gravel when they traverse this route. Should the existing gravel road width be expanded to accommodate a paved area dedicated for biking, this would result in impacts to wetland habitats, requiring a Section 404 permit, and possibly wetland mitigation based on the linear length and width of the proposed paved area.

**Response:** Great Swamp NWR currently allows bicycling along Pleasant Plans Road but the paving of additional areas along Pleasant Plains Road would have a detrimental impact on wildlife and adjacent habitat and would prevent the accomplishment of refuge purposes.

**Comment:** We are pleased to note that adding a bike trail to Pleasant Plains Road is in Alternative D. We do not support this non-wildlife recreational use and feel that a bike trail would be disruptive to wildlife and interfere with visitors engaged in wildlife recreation. The focus of the majority of these bikers is on the biking experience, not wildlife observation and would result, we feel, in significantly higher bicycling traffic, especially large organized groups. We would also anticipate a degradation to the habitat from more litter along the road.

**Response:** We have considered and rejected the construction of a paved bicycling path along Pleasant Plains Road in our final CCP for the reasons articulated above.

### Other recreational activities

**Comment:** Additionally, GSWA would like the refuge to consider expanding passive recreation to include geocaching, a popular activity among people of all ages.

**Response:** Great Swamp NWR currently allows virtual geocaching on the refuge. This offers a geocaching experience without the need to leave any physical caches on the refuge. 50 CFR 27.93 includes a prohibition on leaving personal property in any national wildlife refuge, therefore no physical cache can be left on the refuge.

## **Volunteers and Partnerships**

**Comment:** We would offer our assistance in the form of funding for habitat management work on the refuge at some future date. Our chapters raise funds for conservation and outreach projects within the state. We are currently working with staff on the Wallkill Refuge to provide hunting opportunities for youngsters and disabled individuals.

**Response:** The refuge welcomes new partnership opportunities and strives to maintain existing ones. Visitor services strategies include expanding wildlife-dependent recreational opportunities and partner assistance in the areas of habitat improvement, outreach, and hunting opportunities.

Comment: I am a board member of the Friends of Great Swamp NWR and an active volunteer. The Friends are a strategic partner and I would like to see that relationship grow and expand during the next 15 years. In order to accomplish many of the objectives and strategies detail in the CCP, the Refuge will need help from all of its partners. However, the Friends are the only partner dedicated entirely to the Refuge and the National Wildlife Refuge System. We do not have competing demands for time, money, or resources as other non-profits have. All partners are important, but I think the Refuge would benefit from an explicitly stated additional investment in the Friends of Great Swamp NWR.

Consider moving the following paragraph from Alternative D (p. 3-112) to the appropriate section in Alternative B.

"By partnering with the Friends of Great Swamp NWR to expand the organization, we can both provide new volunteer opportunities to existing members and expand the variety of management and public use opportunities proposed under this alternative without incurring prohibitive costs or drains on resources. Additional volunteer effort will specifically allow Great Swamp NWR to increase Visitor Center hours, provide more interpretation at the WOC, and increase the number of interpretive tours hosted at the refuge."

**Response:** We agree. The refuge would like to see the relationship with the Friends of Great Swamp continue to grow and expand during the next 15 years within the framework of Service policy and guidance. The following language will be added to the Goal 5 strategies under volunteers and partners: "The refuge will continue to foster its relationship with the Friends of Great Swamp NWR to help expand their organization, further the purposes of the refuge, and provide new opportunities for volunteers and public use".

## **Public Outreach**

**Comment:** We need to learn about ways to reach across cultures within our own country and regions as we attempt to attract new audiences. Having attended one of the national Refuge/Friends Conferences in Washington, I know that work has been done to understand the needs of a diverse community.....new messages, materials in different languages, etc.

Response: Great Swamp NWR is committed to public outreach through the Service's urban outreach initiative. Given the refuge's close proximity to ethnically and culturally diverse, heavily urbanized areas, we have a unique opportunity to share the Service's conservation mission. To that end, our final CCP proposes increasing the number of off-site programs targeting these populations in nearby communities such as Morristown and Newark. We also plan to expand and deepen relationships with urban schools and diverse members of partner organizations such as the Boy/Girl Scouts and The Nature Conservancy. We will continue translating our brochures and website into Spanish. We will also use the results from the 2010-2011 USGS National Wildlife Refuge Visitor Survey to tailor programs and messages to better reach diverse audiences. Our ability to do these things is currently limited mainly by insufficient staffing. To address that shortfall, we propose increasing our Visitor Service staff from two to four full-time employees.

**Comment:** With the new emphasis on attracting an urban population, I believe even more emphasis needs to be placed on outreach, and any additional ways we can reach our audiences should be pursued. Steve Henry mentioned another refuge's truck or interactive display that can

be carted to local fairs, schools, etc. It is really important for our refuge as well. This does not have to be an expensive proposition. The more the Refuge can draw upon talents found in university Arts programs, the better the possibility for creative ideas at low cost.

**Response:** We propose developing a "Watershed Wagon" or mobile visitor center as a strategy to support public outreach in our final CCP. Such a unit would function similarly to Silvio O. Conte NWR's highly successful "Watershed on Wheels". Such a unit would make an excellent tool for reaching out to communities and schools throughout the area with the Service's conservation message. These units can be quite expensive, however, and emphasize the need for partnerships and collaborative grant writing. In the meantime, less expensive alternatives, including tools already in use such as tabletop displays, will continue to be used and new low-cost alternatives explored.

**Comment:** GSWA agrees that an emphasis on urban population opportunities would be a valuable priority, but not at the expense of a local community focus as well.

**Response:** While the refuge will be expanding its outreach to urban audiences, local audiences will not be neglected. On- and off-site programs in neighboring communities will continue to be offered. In fact, most on-site programs are open to the general public. Such opportunities are limited mainly by Visitor Services staffing which we propose to increase from two to four full-time employees. We will continue to partner with local conservation organizations such as the Great Swamp Watershed Association, The Raptor Trust, and county environmental education centers to leverage resources and maximize our collective public offerings.

### **Climate Change**

**Comment:** GSWA believes the climate change initiative in Alternative D should be included in the management direction. Great Swamp National Wildlife Refuge is a true living laboratory and offers unparalleled research opportunities not available elsewhere.

**Response:** We agree and have included the climate change strategies found under draft Alternative D in our final CCP.

**Comment:** Now transitioning into climate change and extreme weather patterns in future years, the Great Swamp NWR staff may want to implement a contingency plan along with the existing adaptive management plan. As one may know, adaptive management is a systematic approach for improving resource management by learning from management outcomes (good and bad). Contingency planning is different and procedures should be in-place to be implemented following an unplanned disaster. The plan should address standing policies to mitigate a disaster's potential impact and/or explore/prepare for any consequence of climate change and changing conditions.

**Response:** We agree and will include contingency planning for likely climate change-related impacts in our post-CCP step-down planning efforts. Contingency considerations will be guided by the Service's 2010 "Rising to the Urgent Challenges of a Changing Climate: A

Strategic Plan for Responding to Accelerating Climate Change in the 21st Century" and 2012 "National Fish, Wildlife, and Plants Climate Adaption Strategy."

## Wilderness Area

**Comment:** Wilderness Watch supports this recommendation for the two identified WSAs and encourages the Great Swamp NWR to complete the wilderness study expeditiously and to formally recommend their designation as Wilderness to the U.S. Congress.

**Response:** We concur and in the final CCP recommend two WSA's totaling 160.6 acres to be designated by Congress as wilderness as defined by the Wilderness Act of 1964 and added to the existing Great Swamp NWR Wilderness Area.

Table G-1 List of Commenters

Letter ID	First Name	Last Name	Organization Affiliation
1, 2, 17, 18	Jean	Public	
3, 4	Susan Garretson	Friedman	Friends of Great Swamp NWR
5	Guy	Roshto	Long Hill Township Planning Board
6	Joan	McCloskey	
7	David W.	Grossmueller, Ph.D.	PSE&G
8	Alexandra	Hennessy	
9	John J.	Walsh	Long Hill Environmental Commission
10	Manuel J.	Almeida, Jr.	
11	Michael E.	Harris	
12	Luke	Asbury	
13	Anonymous		
14	Greg	Borsinger	
15	Peter	Soares	
16	Douglas	Pitney	
19	Anne	Bungo	
20	Pam	Mavraganis	
21	Marnie	Vyff	ecoLOGIC-design, LLC
22	Anonymous		
23	Jennifer	Books	
24	Judy	Books	
25	Edward	Zohn	

26	Roberta	Shields	
27	Steve	Burdick	
28	Terry	Burdick	
29	Jane	Kendall	various
30	Kevin	Proescholdt	Wilderness Watch
31, 32, 89	Lin	Salerno	
33	Rich	Dufort	
34	Jane	Books	
35	Joe	Williams	
36	Diane	Nelson	
37	Louis	Gambale	various
38	Nick	Weiss	
39	Thomas	Chew	various
40	Steve	Parre	
41	Matthew	Scott	
42	Kathy	Haines	
43	Kristina	Folkart	
44	Joan	McCloskey	
45	Louis E.	Bacon	
46	Peter	Adams	
47	Paul	Zitelli	
48	Barbara	Franko	
49	Linda	Lutes	
50	Barbara	Hires	
51	Ellen C.	Greenhorn	
52	Dave	Majors	
53	Chris	Soucy	The Raptor Trust
54	Laurel	Gould	On behalf of the Friends of Great Swamp NWR
55	Jane	Fetter	
56	Kathy	Woodward	
57	Vicky	Sroka	Harding Township/Green Village Bridle Path Association

58	Joanna	Askey	
59	Bob	Eriksen	National Wild Turkey Federation
60	Jerry	McCusker	Spruce Run Local Chapter of the National Wild Turkey Federation
61	Richard	Kinney	Kittatinny Gobblers Local Chapter of the National Wildlife Turkey Federation
62	Judy	Schmidt	
63	James D.	Grabow, Sr.	
64	George E.	Helmke	
65	Tim	Blum	New Jersey Chapter of the National Wild Turkey Federation
66	Mary Beth	Hansbury	Friends of the Great Swamp
67	Petition Receive	ed	
68	Laura	Graham	
69	Robert S. W.	Lin, PWS	
70	Louise	Rubbo	
71	Geno	Moscetti	
72	Navot	Singh	
73	Judi	DiMaio	
74	Garry	Annibal	
75	Evie	Kramer	Deer, Ecology, Environment and Resources (D.E.E.R.)
76	John J.	Walsh	Township of Long Hill – Environmental Commission
77		Gould	Environmental Commission
78	Laurel Anita A.	Shotwell	
79	Patrick C.	Carr	NJ Division of Fish and Wildlife
80	Dorothy	Smullen	Friends of Great Swamp NWR
81	Brian	Weingart	Thends of Ofeat Swamp IVWK
82	Mary	Walter	
83	Melanie	Sabio	
84	Evelyn	McNally	
85	Joseph	Balwierczak	
	•		Safari Club International
86	Spencer	Shaw	Safari Club International

87	Anonymous		
88	Sally	Rubin	Great Swamp Watershed Association

