#### U.S. Fish & Wildlife Service

## Brazilian Waterweed (Egeria densa)

**Ecological Risk Screening Summary** 

U.S. Fish & Wildlife Service, May 2015 Revised, March 2018 Web Version, 6/26/2018



Photo: Ernst Schütte. Licensed under Creative Commons BY-SA 3.0 Unported. Available: https://commons.wikimedia.org/wiki/File:Wasserpest.jpg. (March 14, 2018).

## **1** Native Range and Status in the United States

#### **Native Range**

From Pfingsten et al. (2018):

"South America (central Minas Gerais region of Brazil, coast of Argentina, and coast of Uruguay) (Cook and Urmi-König 1984)"

From Yarrow et al. (2009):

"The original distribution of *Egeria densa* ranges from the central Minas Gerais region of Brazil to the coastal areas of Uruguay and Argentina. It is common in the Paraná basin of Argentina."

### **Status in the United States**

According to USDA, NRCS (2018) *Egeria densa* is a class C noxious weed in Alabama, a potentially invasive and banned species in Connecticut, an invasive aquatic plant in Maine, prohibited in Massachusetts, a "B" designated weed and quarantine species in Oregon, an invasive aquatic plant and plant pest in South Carolina, a class A noxious weed in Vermont, and a class B noxious weed, wetland and aquatic weed quarantine species in Washington.

GISD (2018) lists *Egeria densa* as alien, invasive, and established in Puerto Rico, Alabama, Arizona, Arkansas, California, Connecticut, Delaware, Florida, Georgia, Hawaii, Illinois, Kansas, Kentucky, Louisiana, Maryland, Massachusetts, Mississippi, Nebraska, New Hampshire, New Hersey, New Mexico, New York, North Carolina, Oklahoma, Oregon, Pennsylvania, South Carolina, Tennessee, Texas, Utah, Vermont, Virginia, and Washington.

From Pfingsten et al. (2018):

"The first report of *E. densa* in the United States was 1893 in Millneck, Long Island, New York (Weatherby 1932; Cook and Urmi-König 1984).

Alabama - Alabama, Chattahoochee, Choctawhatchee (Anderson 2009), Black Warrior-Tombigbee, Mobile Bay-Tombigbee (Haynes 1980), and Middle Tennessee-Elk (University of Alabama Biodiversity and Systematics 2007) drainages

**Arizona** - Little Colorado, Salt (Arizona State University 2003), San Pedro-Wilcox, and Santa Cruz (University of Arizona Herbarium 2008) drainages

**Arkansas** - Lower Arkansas-Fourche La Fave, Lower Ouachita, and Upper Ouachita drainages (Smith 1988)

**California** - Central California Coastal, Laguna-San Diego Coastal, Lower Sacramento, Mono-Owens Lakes, San Joaquin, Upper Sacramento (Regents of the University of California 2015), Northern California Coastal, San Francisco Bay, Santa Ana, and Tulare-Buena Vista Lakes (Consortium of California Herbaria 2014) drainages

**Colorado** - eastern Colorado (Flora of North America Editorial Committee 1993)

**Connecticut** - Lower Connecticut, Saugatuck, Shetucket (IPANE 2001), Quinnipiac (Gibbons 2011), and Thames (University of Connecticut 2011) drainages

**Delaware** - Brandywine-Christina (Hong-Wa 2000), Broadkill-Smyrna, and Nanticoke (Aquatic Resources Education Center 1995) drainages

**Florida** - Apalachicola, Southern Florida, St. Johns, Tampa Bay (University of Florida Herbarium 2016), Aucilla-Waccasassa, Kissimmee, St. Marys-Satilla, Suwannee (Robert Kipker, FL DEP, pers. comm.), Florida Panhandle Coastal, Ochlockonee (Anderson 2009), and Peace (Central Michigan University 2007) drainages

**Georgia** - Altamaha, Savannah (Thomaston 1984), Flint, and Middle Tennessee-Hiwassee (Anderson 2009) drainages

**Hawaii** - Islands of Hawaii (Cook and Urmi-König 1984), Kauai, Maui, and Oahu (Bernice Pauahi Bishop Museum 2015)

**Idaho** - small pond in the University of Idaho Arboretum of Palouse drainage (Warnick 2008) and a private pond in Boise of Lower Boise drainage (Center for Invasive Species and Ecosystem Health 2015)

**Illinois** - Lower Ohio, Wabash (Illinois Natural History Survey 2008), Upper Illinois (Michigan State University 2015), and Upper Mississippi-Meramec (Illinois Natural History Survey 2003) drainages

Indiana - Lower Ohio-Salt (Taylor 2009), and Patoka-White (Aquatic Control, Inc. 2007) drainages

**Kansas** - private pond in Lawrence of Lower Kansas drainage (University of Kansas Biodiversity Institute 2008)

**Kentucky** - Lower Levisa (Center for Invasive Species and Ecosystem Health 2015), North Fork Kentucky (Jeff Herod, USFWS, pers. comm.), Lower Ohio-Salt (Beal and Thieret 1986), and Upper Cumberland (David Taylor, Daniel Boone National Forest, pers. comm.) drainages **Louisiana** - Lake Pontchartrain (Thomas and Allen 1993), Atchafalaya-Vermillion (Anderson 2009), Calcasieu-Mermentau, Lower Ouachita, Lower Red (University of Connecticut 2011), Central Louisiana Coastal (Montz 1980), and Red-Saline (Sanders and Mangrum 1973) drainages

**Maryland** - Lower Chesapeake (Hong-Wa 2000), Potomac, and Upper Chesapeake (Smithsonian Institution 2014) drainages

**Massachusetts** - pond by the Memorial Park in Abington of Massachusetts-Rhode Island Coastal drainage (Countryman 1970), and Groton of Merrimack drainage (University of Connecticut 2011)

**Minnesota** - Powderhorn Lake in south Minneapolis of Upper Mississippi-Crow-Rum drainage (Minnesota Department of Natural Resources 2007)

**Mississippi** - retention pond in D'Iberville of the Mississippi Coastal drainage (Mike Pursley, MS DMR, pers. comm.), and private pond in Carriere of the Lower Pearl drainage (Madsen 2010)

**Missouri** - Chariton (Missouri Botanical Garden 2007), Osage, Upper White, and Upper **Mississippi**-Meramec (Padgett 2001) drainages

Nebraska - Hall County (McGregor et al. 1977)

**New Hampshire** - Nutt Pond in Manchester of Merrimack drainage (New Hampshire Department of Environmental Services 2015)

**New Jersey** - Twin Rivers in Hightstown of Lower Hudson drainage (Charles Gilbery, Allied Biological, Inc., pers. comm.)

**New Mexico** - Wall Lake in Gila National Forest of Upper Gila drainage (Center for Environmental Studies 2015)

**New York** - Long Island (iMapInvasives 2015), Lower Hudson (New York Botanical Garden 2015), Upper Delaware (Scott Kishbaugh, NY DEC, pers. comm.), and Upper Hudson (Weldy and Werier 2005) drainages

**North Carolina** - Albemarle-Chowan (Angela Poovey, NC DWNR, pers. comm.), Cape Fear (Anderson 2009), Neuse, Onslow Bay, Pamlico, Roanoke, and Santee (Radford et al. 1968) drainages

**Oklahoma** - Cache (Anderson 2009), and West Cache (Cook and Urmi-König 1984) drainages, and Carter, Choctaw, Hughes, and Murray Counties (Nelson and Couch 1985)

**Oregon** - Lower Columbia, Northern Oregon Coastal, Southern Oregon Coastal, Willamette (Oregon State University 2016), and Middle Columbia (ODA 2007) drainages

**Pennsylvania** - Crosswicks-Neshaminy, Lower Delaware, and Schuylkill drainages (Pennsylvania Flora Database 2011)

**Rhode Island** - Arnold Pond of Quinebaug drainage (University of Connecticut 2011), and Arnolds Pond, Hundred Acre Pond of the Pawcatuck-Wood drainage (DeGoosh 2009)

**South Carolina** - Edisto-South Carolina Coastal (University of Florida Herbarium 2016), Santee (Getsinger and Dillon 1984), Lower Pee Dee, and Savannah (University of Alabama Biodiversity and Systematics 2007) drainages

**Tennessee** - Hatchie-Obion (Robinson and Shanks 1959), French Broad-Holston, Lower Cumberland, Lower Tennessee, Middle Tennessee-Hiwassee, Upper Cumberland (Austin Peay State University Center for Field Biology 1997), and Upper Tennessee (Anderson 2009) drainages

**Texas** - Big Cypress-Sulphur, Neches, Sabine (Helton and Hartmann 1996), Guadalupe (Lemke 1989), and Upper Trinity (Chetta Owens, USACE, pers. comm.) drainages

Utah - [non-specific] (Cook and Urmi-König 1984)

**Vermont** – private pond in Vernon of Middle Connecticut drainage (University of Connecticut 2011), and Townshend of West drainage (Countryman 1970)

**Virginia** - Albemarle-Chowan, French Broad-Holston, James, Kanawha, Lower Chesapeake, Middle New (Harvill et al. 1977), Potomac (Smithsonian Institution 2014), and Roanoke (Dodd-Williams et al. 2008) drainages

**Washington** - Lower Columbia (Parsons 2005), Puget Sound (University of Washington 2007), and Washington Coastal (Parsons 1996) drainages

**West Virginia** - private pond near Buckhannon of Tygart Valley drainage (Robynn Shannon, Fairmont State Univ., pers. comm.)"

"Established in all states listed above."

From Morgan et al. (2018):

"The sale and transport of *E. densa* is prohibited in Illinois, Indiana, Michigan, Minnesota, and Wisconsin (Great Lakes Panel [on] Aquatic Nuisance Species 2012); but there are no regulations on the sale or transport of *E. densa* in New York, Ohio, Ontario, Pennsylvania, or Quebec. A survey performed from 2002 to 2003 on aquarium and pet stores near Lakes Erie and Ontario found that 35% of stores surveyed sold *E. densa* (Rixon et al. 2005)."

From GISD (2018):

"*E. densa* until 1996 was commonly sold in Washington pet stores under the name 'anacharis' as an aquarium species. *E. densa* was firts [sic] offered for sale in the United States in 1915, where it was recommended as a good \"oxygenator\" plant (The Washington State Department of Ecology, 2003)."

### Means of Introductions in the United States

From Swearingen and Bargeron (2016):

"This plant was first introduced into the United States in the late 1800s as an aquarium plant."

#### Remarks

From Pfingsten et al. (2018):

"*Egeria densa* can be detected using digital imagery, though this ability is highly specialized and pertains to populations near the water surface (Mandvikar and Liu 2004; Jenifer Parsons, WA Dept. of Ecology, pers. comm.). It is often sold in the name "Anachris" and is advertised to aquarium customers as an oxygenator. It is on Oregon's and Washington's quarantine lists as Class B noxious weeds, thus illegal to sell or ship to those states (Hamel and Parsons 2001; ODA 2015; W[S]DA 2015)."

"Nonindigenous *E. densa* populations in Río Cruces, Chile have similar genotypes as populations in Western Oregon, suggesting that the two populations experienced similar bottlenecking events at introduction, or there is a lack of genetic diversity in the native population (Carter and Sytsma 2001)."

# 2 Biology and Ecology

## **Taxonomic Hierarchy and Taxonomic Standing**

From ITIS (2018):

"Taxonomic Status: Current Standing: accepted"

"Kingdom Plantae Subkingdom Viridiplantae Infrakingdom Streptophyta Superdivision Embryophyta Division Tracheophyta Subdivision Spermatophytina Class Magnoliopsida Superorder Lilianae Order Alismatales Family Hydrocharitaceae Genus Egeria Species Egeria densa Planch."

From Pfingsten et al. (2018):

"Synonyms and Other Names: *Anacharis densa* (Planch.) Victorin, *Elodea densa* (Planch.) Caspary, *Philotria densa* (Planch.) Small & St. John, leafy elodea, dense waterweed, Brazilian elodea" From CABI (2018):

"The classification of this species as *Egeria densa* was established by Planchon in 1849 when he created the genus. Later, it was moved to the genus *Elodea* where it remained for a long time, and even today this binomial, *Elodea densa*, can be found in some publications. It is generally accepted at present that the original classification as part of the genus *Egeria*, shall be maintained."

### Size, Weight, and Age Range

From Pfingsten et al. (2018):

"3-5 m long, up to 8 cm diameter (Cook and Urmi-König 1984)."

#### Environment

From Morgan et al. (2018):

"Egeria densa can inhabit waters with a wide range of temperatures, low CO2 levels, and low light levels. [...] The plant can overwinter as seeds, dormant shoots, or semi-dormant shoots until temperatures rise above 15°C (Parsons and Cuthbertson 2001). Egeria densa exhibits the C4 pathway and utilizes HCO3-; thus it is able to photosynthesize in waters with low CO2 levels (Casati et al. 2000). Egeria densa can tolerate high phosphorous levels, but is susceptible to iron deficiency (Parsons and Cuthbertson 2001). This species has a low light requirement and can thrive in turbid environments (Parsons and Cuthbertson 2001). Optimal light intensity is about 100 lux. Egeria densa cannot tolerate high light intensities or high levels of ultra-violet and blue light, as it experiences chlorophyll damage to light levels of 1250 lux. Egeria densa cannot tolerate high UV-B radiation, as it can damage the enzymes involved in photosynthesis and can reduce photosynthetic capacity (Casati et al. 2002)."

From Yarrow et al. (2009):

"For *E. densa*, it appears that growth is relatively constant in the range between 16 °C and 28 °C [water temperature] (Barko & Smart 1981). Although gross photosynthesis increases over this range, respiration also increases, notably above 16 °C, limiting biomass production. At 32 °C, this species showed morphological changes such as reduced shoot number and length and displayed a net photosynthetic rate significantly lower than that observed at 16 °C. This would indicate that the species reaches an upper temperature bound for optimal growth above 32 °C. However, Haramoto & Ikusima (1988) indicate that when this species demonstrates summertype growth, it can thrive at 35 °C. Most species of macrophyte die or become dormant at temperatures below 3 °C (Lacoul & Freedman 2006). *E. densa* appears to have some degree of tolerance for cold waters: it can survive winter in a ditch under a cap of ice (Haramoto & Ikusima 1988). However, freezing is lethal (Leslie, 1992)."

### Climate/Range

From Yarrow et al. (2009):

"Currently, this species is naturalized in [...] subtropical and temperate regions (Fig. 2 [in source material])."

From GISD (2018):

"Pierini and Thomaz (2004) state that, [...] "*E. densa* is primarily invasive in temperate environments.[...]""

### **Distribution Outside the United States**

Native From Pfingsten et al. (2018):

"South America (central Minas Gerais region of Brazil, coast of Argentina, and coast of Uruguay) (Cook and Urmi-König 1984)"

From Yarrow et al. (2009):

"The original distribution of *Egeria densa* ranges from the central Minas Gerais region of Brazil to the coastal areas of Uruguay and Argentina. It is common in the Paraná basin of Argentina."

#### Introduced

GISD (2018) lists *Egeria densa* as alien, invasive, and established in Australia, Chile, Denmark, France, Tahiti Island (French Polynesia), Germany, Japan, New Zealand, South Africa, and Swaziland.

CABI (2018) lists *Egeria densa* as present with no status in the Republic of Georgia, Indonesia, Nepal, Turkey, Chile, Paraguay, Belgium, Hungary, Russian Federation, and Spain. *E. densa* is listed as introduced in Mexico, Costa Rica, Nicaragua, Bolivia, Colombia, and Australia. *E. densa* is listed as introduced and invasive in Cuba, France, Germany, Italy, Netherlands, Switzerland, UK, Cook Islands, French Polynesia, and New Zealand.

DAISIE (2018) lists *Egeria densa* as alien and established in Austria, Azores, Belgium, the European part of Russia, France, Germany, Great Britain, Italy, Spain, Switzerland, and Turkey. *E. densa* is listed as alien and not established in Hungary. *E. densa* is listed as alien and status unknown in England, Ireland, and Wales.

NOBANIS (2018) lists *Egeria densa* as established and invasive in Belgium and the European part of Russia; as established and potentially invasive in Iceland and the Netherlands.

Pagad et al. (2018) lists *Egeria densa* as alien in Australia, Austria, Belgium, Bolivia, Canada, Chile, Colombia, Cook Islands, Costa Rica, Cuba, Czech Republic, France, Germany, Iceland, Ireland, Japan, Mexico, New Zealand, Nicaragua, Portugal, Russian Federation, Slovakia, South

Africa, Spain, Sri Lanka, Swaziland, Switzerland, Taiwan, Turkey, United Kingdom, Zimbabwe, Kenya, and Uganda.

From Pfingsten et al. (2018):

"*Egeria densa* has invaded New Zealand (Coffey and Clayton 1986), Japan (Haramoto and Ikusima 1988; Hamabata and Kobayashi 2002), Chile (Cook and Urmi-König 1984) and Australia (Roberts et al. 1999) and numerous areas across Europe (Dutartre et al. 1999). *Egeria densa* is declared a weed in Argentina (Walsh et al. 2013) and in Tasmania, Australia (Parsons and Cuthbertson 2001). *Egeria densa* has been reported in Bogakain Lake, Bangladesh in 2010 (Alfasane et al. 2010)."

From Wasowivz et al. (2014):

"Here we report the spread of two invasive, aquatic plants, *Vallisneria spiralis* L. and *Egeria densa* Planch., to the subarctic and arctic areas of Iceland, facilitated by the occurrence of a novel habitat: geothermally heated water bodies."

From GISD (2018):

"Growns et al. (2003) report that, more than 70% of the biomass of aquatic macrophytes in the Hawkesbury-Nepean River system comprised an alien macrophyte, *Egeria densa*."

"Dutartre et al. 1999 report that, *E. densa* was first observed in France in 1960. Feuillade reported it in a reservoir in the Manche in Western Normandy."

"*Egeria densa* was probably introduced to some rivers of Tahiti with dumped aquarium water, is now invasive in Tahiti's only freshwater lake, Lake Vaihiria (Meyer, pers. comm., 2007). The species has been declared a Species that threatens biodiversity (CM 65 Order of 23 January 2006)."

"Decree No. 65 CM of January 23, 2006 [French Polynesia] presents a list of 35 invasive plants declared to be Species that threaten biodiversity, one of which is *Egeria densa*. These plants are subject to a ban on new imports, propagation and planting, and prohibition of transfer from one island to another of any whole plant, fragment of plant, cutting, fruit or seed."

"Hamabata and Kobayashi (2002) state that, Another [*sic*] water weed, *Egeria densa*, appeared in Lake Biwa [Japan] in 1969 (Miura 1980), and its distribution peaked during the 1970s when the submerged plant zone in the southern basin was covered exclusively by this species (Tanimizu & Miura 1976)."

"*E. densa* has been designated as a Total Control and Surveillance Pest by the Auckland Regional Pest Management Pest Management Strategy 2002-2007."

"*E. densa* is designated as an Unwanted Organism by Environment Canterbury. Please see the Pest management strategy Part II 3.1 for definitions [*sic*] of classification of pests."

"*E. densa* has been designated as a Total control pest by the the [*sic*] Tasman-Nelson Regional Pest Management Strategy. The strategy has its effect over the combined area that lies within the administrative boundaries of the Tasman District Council and Nelson City Council. The objective of the strategy is to eradicate known infestations of *E. densa* in the Tasman-Nelson region by 2006."

"*E. densa* is classified as a "Potential Plant Pest" by Environment Waikato, which means it is recognised as a potentially invasive weed in the Waikato Region."

"*E. densa* is designated as an aquatic pest plant by the West Coast Pest Plants Management Strategy."

From NIES (2018):

"Keeping of this species in Saga Pref. [Japan] are controled [sic] by a prefectural ordinance."

### Means of Introduction Outside the United States

From GISD (2018)

*"Egeria densa* was probably introduced to some rivers of Tahiti with dumped aquarium water, [...]."

From Pfingsten et al. (2018):

"Introduced world-wide through the aquarium trade - sold widely as good "oxygenator" plant and dispersed secondarily by boat trailers and vegetative dispersal downstream. This species may be transported by hitchhiking on recreational gear; *E. densa* grows in thick mats that can become entangled on boat propellers and trailer wheels, or can be captured in bilge water (Washington State Department of Ecology 2013). Attached fragments can be transported between water bodies. *Egeria densa* is not known to be taken up in ballast water. As a popular ornamental plant, *E. densa* is planted in water gardens (Indiana Department of Natural Resources 2013), however, there is not enough information available to determine the frequency of *E. densa* plantings."

From CABI (2018):

"*E. densa* is spread by moving waters which carry whole plants or stem fragments to new locations. It is also possible that animals may also unintentionally carry stem fragments. [...] The principal cause of new introductions is, however, from the careless disposal of aquarium contents, including *E. densa*, into local watercourses."

### **Short Description**

From Swearingen and Bargeron (2016):

"Appearance

*Egeria densa* is a submersed aquatic plant that invades freshwater systems throughout much of the United States. Often confused with hydrilla, *Egeria densa* has a smooth midrib on the underside of the leaf, whereas hydrilla has small teeth.

Foliage

The finely serrated leaves are usually less than 1 in. (2.5 cm) long and occur in whorls of 3-6.  $[\ldots]$ 

Fruit

Outside of its native habitat, *Egeria densa* only reproduces vegetatively. Special double nodal regions can produce lateral buds, branches and roots. Only a double node can produce a new plant when it breaks off from the parent plant."

From Pfingsten et al. (2018):

"Leaves and stems are generally bright green (often dark green when below the surface), and the short internodes give it a very leafy appearance. Leaves which are minutely serrated (needing magnification) and linear, are 1-3 cm long, up to 5mm broad, and found in whorls of four to eight. The lowest leaves may be opposite or in whorls of 3; middle and upper leaves are in whorls of 4 to 8. Stems are erect, cylindrical, simple or branched, and grow until they reach the surface of the water where they form dense mats. Flowers (18-25 mm diameter) have three petals which are white and float on or rise just above the water's surface on a slender peduncle. Slender roots are unbranched and typically a white to pale color. Adventitious roots are freely produced from double nodes on the stem (Washington State Department of Ecology 2003). It can be distinguished from *Hydrilla verticillata* (L.f.) Royle by the absence of turions (dormant buds from above ground stems) and tubers (dormant buds from below ground stems), and by the presence of showy white flowers that are produced above the water surface (Hoshovsky and Anderson 2001). It is usually rooted in the bottom mud, but can be found as a free-floating mat or as fragments with stems near the surface of the water."

From CABI (2018):

"Leaves sessile, lanceolate, [...], apex rounded or acute, [...], intensely green when receiving natural light, more pale in aquaria. [...] From the axils of some leaves arise spathes and from their interior emerge floral peduncles 2-6 cm long, that expose solitary flowers ca. 2 cm above the water surface. Male flowers are in groups of 2-4, from one spathe, the perianth formed by a calyx of 3 green sepals, corolas with 3 white petals, 10-15 mm long, stamens 9. Female flowers one per spathe, perianth like that of males, ovary unilocular formed by 3 carpels, androecium only residual with 3 yellow staminodes. Fruits are berry-like, ovate, 7-8 mm long and 3 mm wide with membranaceous and transparent pericarp. Seeds numerous, fusiform, 7-8 mm long, with a 2 mm filament present at the end."

### Biology

From Pfingsten et al. (2018):

*"Egeria densa* is an aquatic plant in the waterweed family that inhabits mild to warm freshwaters, such as slow flowing streams of warm, temperate, and tropical regions (Parsons and Cuthbertson 2001). It occurs at depths as deep as 7 m. It grows in thick mats of intertwining stems (Parsons and Cuthbertson 2001), which alter the light and nutrients available to the biota where it occurs (Yarrow et al. 2009), acting as an ecosystem engineer (Jones et al. 1994). *Egeria densa* can inhabit waters with a wide range of temperatures, low CO2 levels, and low light levels. This species can survive in waters with temperatures of 3-35°C (Yarrow et al. 2009). The plant can overwinter as seeds (although female plants are not found in the U.S.), dormant shoots, or semi-dormant shoots until temperatures rise above 15°C (Parsons and Cuthbertson 2001). *Egeria densa* exhibits the C4 pathway and utilizes HCO3-; thus it is able to photosynthesize in waters with low CO2 levels (Casati et al. 2000). *Egeria densa* can tolerate high phosphorous levels, but is susceptible to iron deficiency (Parsons and Cuthbertson 2001)."

"This species has a low light requirement and can thrive in turbid environments (Parsons and Cuthbertson 2001). Optimal light intensity is about 100 lux. *Egeria densa* cannot tolerate high light intensities or high levels of ultra-violet and blue light, as it experiences chlorophyll damage to light levels of 1250 lux. *Egeria densa* cannot tolerate high UV-B radiation, as it can damage the enzymes involved in photosynthesis and can reduce photosynthetic capacity (Casati et al. 2002)."

"Flowers float above the water surface and are pollinated by insects (Parsons and Cuthbertson 2001). It reproduces asexually in Australia (Parsons and Cuthbertson 2001) and in the U.S. (Hoshovsky and Anderson 2001), where only the male plant has established. *Egeria densa* is capable of vegetative fragmentation; stems of at least two nodes can break off from the parent colony and disperse by stream flow (Parsons and Cuthberson 2001). Stem fragments that break off can take root in bottom mud or grow as free-floating mats (Hoshovsky and Anderson 2001). Fragmentation can occur as a result of the mechanical shearing of water flows, wave action, waterfowl activity, and boating."

From CABI (2018):

"Physiology and Phenology

*E. densa* is a plant with a great capacity of photosynthesizing when illuminated and releases great quantities of oxygen, which can be observed by small bubbles forming on the leaves."

From Yarrow et al. (2009):

"Haramoto & Ikusima (1988) calculated a relative growth rate (RGR) of 0.049 day-1 at 20.7° C. At a high altitude reservoir in Colombia, Carrillo et al. (2006) reported an average in situ RGR of 0.017 day-1 (range 0.003-0.035) at an average temperature of 15-17 °C. Pistori et al. (2004) found that RGR ranged from 0.009-0.063 day-1 over a period of 44 days and that *E. densa* showed a logistic growth curve under laboratory conditions."

From GISD (2018):

"In North America the Washington State Department of Ecology (2003) states that, [...] "[...] Getsinger describes the life cycle of *Egeria densa* in Lake Marion, South Carolina as follows: Two major growth flushes occur in spring and fall. Each of these flushes are followed by periods of senescence, with a loss of biomass through sloughing and decay of tips and branches. Flowers are produced in late spring and again in the fall. The intensity of flowering varies from year to year. During the summer, profuse branching forms a canopy. The branches form dense, tangled mats on the water's surface. [...]" In Japan the following Life cycle stages were noted in a scientific study by Haramoto and Ikusima (1998): [...] "The seasonal activity of photosynthesis and respiration was measured in March, August and December. The optimum temperature of net photosynthesis of the summer-type plants reached a high 35°C similar to that of the C4 plant. The compensation for light intensity at 35°C was 340 lux. Each photosynthesis-temperature in the natural habitat. The maximum starch concentrations reached 25.4% in the leaf and 22.6% in the stem in December. The shortage in the balance of organic matter for over-wintering was found to be maintained by stored starch in the leaf and the stem. [...]""

"The Washington State Department of Ecology (2003) states that, [...] "[...] Specialized nodal regions described as double nodes occur at intervals of 6 to 12 nodes along a shoot. A double node consists of 2 single nodes separated by a greatly shortened internode. Double nodes produce lateral buds, branches, and adventitious roots. Only shoot fragments of *E. densa*, which contain double node regions, can develop into new plants. The plant fragments readily and each fragment containing a double node has the potential to develop into a new plant. Plant root crowns also develop from double nodes along an old shoot. When a shoot sinks to the bottom during fall and winter senescence, a new root crown may develop at one or several double nodes along the new shoot. *Egeria densa* lacks specialized storage organs such as rhizomes or tubers and stores carbohydrates in stem tissues. [...]""

#### **Human Uses**

From GISD (2018):

"*E. densa* has been introduced worldwide through the aquarium trade. *E. densa* until 1996 was commonly sold in Washington pet stores under the name 'anacharis' as an aquarium species. *E. densa* was firts [sic] offered for sale in the United States in 1915, where it was recommended as a good [...]"oxygenator[...]" plant (The Washington State Department of Ecology, 2003). Lara et al. (2002) states that, [...]"Among the higher aquatic plants, *E. densa* has been the preferred material for a number of different studies in plant physiology. [...] These properties, together with the leaf polarity displayed by *E. densa*, represent an advantage for different kinds of research and make this species one of the model organisms of the plant kingdom for experiments, such as electro-physiology.[...]""

From Morgan et al. (2018):

*"Egeria densa* is also utilized in plant biology classes for students to study photosynthesis (Berkel[e]y 2014)."

#### Diseases

No information on parasites or pathogens of Egeria densa was available.

#### **Threat to Humans**

From CABI (2018):

"*E. densa* is an environmental weed not affecting cultivated crops to any extent, though may impact on agriculture by the blockage of irrigation channels."

From Morgan et al. (2018):

*"Egeria densa* may pose a risk to human safety. In 2006, police reports indicate that *E. densa* may have contributed to the death of a physician in San Joaquin County, who drowned after becoming entangled in the "tentacle-like Delta weeds trap" in attempts to save his nephew (Breitler 2006, Victorian DPI 2013)."

## **3** Impacts of Introductions

From Wasowivz et al. (2014):

"*E. densa* has already started to displace the natural vegetation and is now the dominant aquatic plant there [Iceland], reproducing by fragmentation and often forming dense monotypic stands, especially during the winter when other aquatic plants are domant (Þórðarson, 2010).

From Santos et al. (2011):

"*E. densa* has been observed to cause this type of sequential replacement [invasion meltdown (Simberloff and Holle 1999)] of aquatic species in New Zealand lakes (Wells et al. 1997), in the River Erft (Germany) (Hussner and Losch 2005), and in France (Thiebaut 2007). In each case, in shallow water *E. densa* displaced other submersed aquatic plant species after it became established."

From Yarrow et al. (2009):

"As an invasive species, *E. densa* can negatively affect ecosystem functions and services. For example, large quantities of *E. densa* biomass frequently cause problems with irrigation systems and hydroelectric generation infrastructure (Thomaz & Bini 1998, Roberts et al. 1999). The dense canopies of *E. densa* favor mono-specific stands which can lower biodiversity through competition and exclusion (Roberts et al. 1999). The presence of invasive submerged macrophytes in New Zealand led to significant decrease in size and diversity of the sediment

seed bank. This in turn can decrease the resilience of aquatic system to disturbances that could remove the one or few dominant species (Winton & Clayton 1996)."

"Interestingly, much of the research on the genus *Egeria* in Brazil deals with its expansion into reservoirs and problems with blockage of hydroelectric equipment (Thomaz & Bini 1998, Barreto et al. 2000). As an example, there are now over 130 dams with a height over 10 m in the upper Paraná River basin (Thomaz & Bini 1998). *E. densa* and *E. najas* have expanded into many of the reservoirs created by these dams (Pelicice & Agostinho 2006)."

"*E. densa* removed from plots in the shallows of a Brazilian reservoir regained its original biomass in about three months, even when removal was repeated five times consecutively (Oliveira et al. 2005)."

From Pfingsten et al. (2018):

"Dense stands of *E. densa* may restrict water movement, trap sediment, and cause fluctuations in water quality (Hoshovsky and Anderson 2001; Parsons and Cuthbertson 2001). Severe infestations may impair recreational uses of a water body including navigation, fishing, swimming, and water skiing. In Brazil, *E. densa* (as well as *E. najas*, *Ceratophyllum demersum*, and *Eichhornia crassipes*) have severely infested hydropower reservoirs. It was estimated that 48,000 cubic meters of aquatic weeds were removed from water intake structures in Jupia Reservoir (Marcondes et al. 2000)."

From Morgan et al. (2018):

"*Egeria densa* acts as an ecosystem engineer by preventing the resuspension of sediments and controlling light and nutrient availability (Yarrow et al. 2009). The dense growth of *E. densa* can retard water flow and reduce turbidity (Parsons and Cuthbertson 2001). This species can reduce the abundance and diversity of native plant seeds in lake bottoms due to increased sediment accumulation under its weed beds (Hoshovsky and Anderson 2001). *Egeria densa* removes nutrients from the water column, thereby decreasing the standing stock of phytoplankton (Yarrow et al. 2009)."

*"Egeria densa* can outcompete native species. In Duck Lake, Washington, *E. densa* displaced native stonewart, elodea, and pondweed in a period of 3 years (Washington State Department of Ecology 2013). In Hawkesbury-Negean River, Australia, evidence suggests that *E. densa* outcompeted native vallisneria (*Vallisneria americana*) for light (Roberts et al. 1999) [...]."

"In New Zealand, there was an infestation of *E. densa* in the Wikato River that clogged the water intake pipes resulting in the shut-down of an electrical plant (Washington State Department of Ecology 2013)."

*"Egeria densa* can inhibit recreational activities as a nuisance for navigation, fishing, swimming, and water skiing (Washington State Department of Ecology 2013). The removal of *E. densa* is costly; Washington local and state governments spend thousands of dollars each year to control the species. *Egeria densa* may pose a risk to human safety. In 2006, police reports indicate that

*E. densa* may have contributed to the death of a physician in San Joaquin County, who drowned after becoming entangled in the "tentacle-like Delta weeds trap" in attempts to save his nephew (Breitler 2006, Victorian DPI 2013)."

From CABI (2018):

"Removal of *E. densa* from lakes and reservoirs in the USA costs some states several million dollars per annum."

From GISD (2018):

"Barreto et al. (2000) state that, [...]"In southeast Brazil *E. densa*, together with *E. najas*, causes great annual losses to the hydroelectric companies. Interruptions of electricity generation and damage to grids and equipment are common in reservoirs belonging to CESP in São Paulo.[...]""

## **4** Global Distribution



Figure 1. Known global distribution of *Egeria densa*. Map from GBIF Secretariat (2018).

The location in Canada was not used as a source point for the climate match. The record indicates that it is the result of a specimen cultivated in a greenhouse and the location given is the herbarium where the specimen is stored (GBIF Secretariat 2018).

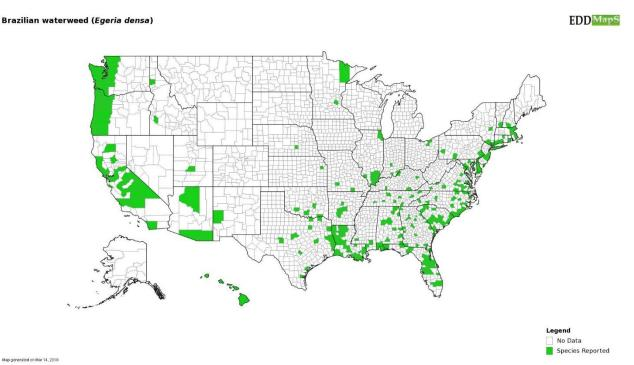
The location in Ghana was not used as a source point for the climate match. The record contained an image of the herbarium specimen which was originally identified as *Lagarosiphon hydrilloides* (GBIF Secretariat 2018) which is a species native to Africa.

The location in Thailand was not used as a source point for the climate match. The basis of the record is unknown (GBIF Secretariat 2018) and no other sources indicate the presence of *Egeria densa* in Thailand.

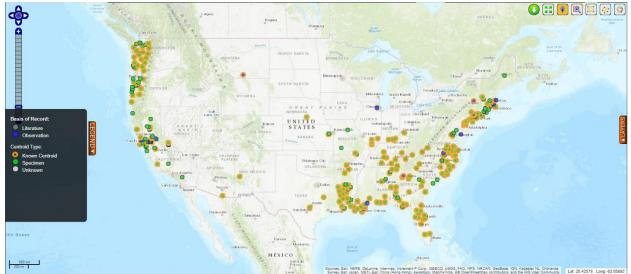
The location in northern Taiwan was not used as a source point for the climate match. The location of the record is given as the herbarium where the specimen in housed and not where it was collected (GBIF Secretariat 2018).

The locations in Iceland were not used as source points for the climate match. The records are the result of wild populations but according to Wasowivz et al. (2014), *Egeria densa* can only persist in geothermally heated water in Iceland. Those conditions are not reflected in the climate match program therefore the inclusion of these points would produce an erroneous climate match.

## **5** Distribution Within the United States



**Figure 2**. Known distribution of *Egeria densa* by county in the United States. Map from EDDMapS (2018).



**Figure 3**. Known distribution of *Egeria densa* in the contiguous United States. Map from BISON (2018).

The location in Montana was used as a source point for the climate match. The record from the National Park Service (accessed through BISON 2018) indicated that it was the first record for *Egeria densa* in Montana.



**Figure 4**. Additional known distribution of *Egeria densa* in the contiguous United States. Map from Pfingsten et al. (2018).

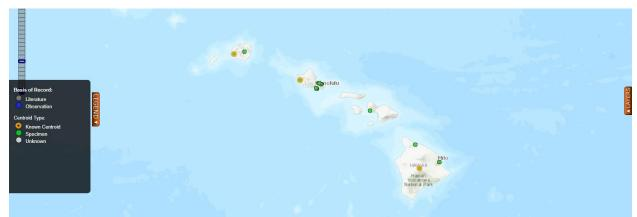


Figure 5. Known distribution of *Egeria densa* in Hawaii. Map from BISON (2018).

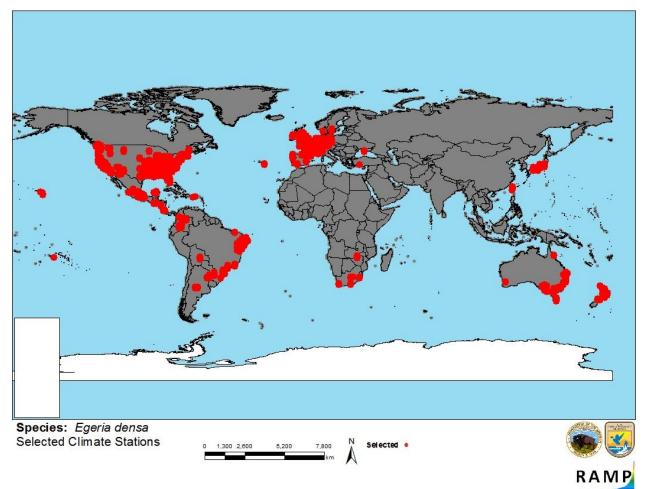


Figure 6. Known distribution of *Egeria densa* in Puerto Rico. Map from Pfingsten et al. (2018).

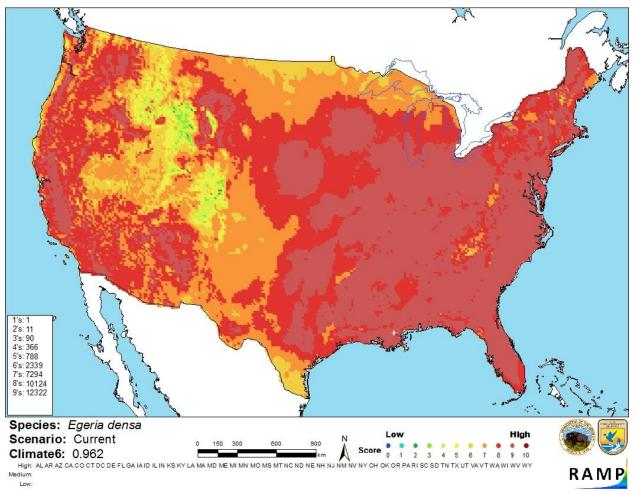
# 6 Climate Matching

## **Summary of Climate Matching Analysis**

The climate match for *Egeria densa* was high across most of the contiguous United States. There were small pockets of medium and low match in the Great Plains, southern Texas, and along the Canadian border in the Midwest. Established populations of *E. densa* already occur in many states. The Climate 6 score (Sanders et al. 2014; 16 climate variables; Euclidean distance) for the contiguous United States was 0.962, high. All states had individually high climate scores.



**Figure 7**. RAMP (Sanders et al. 2014) source map showing weather stations selected as source locations (red) and non-source locations (gray) for *Egeria densa* climate matching. Source locations from Wasowivz et al. (2014), BISON (2018), EDDMapS (2018), GBIF Secretariat (2018), and Pfingsten et al. (2018).



**Figure 8**. Map of RAMP (Sanders et al. 2014) climate matches for *Egeria densa* in the contiguous United States based on source locations reported by Wasowivz et al. (2014), BISON (2018), EDDMapS (2018), GBIF Secretariat (2018), and Pfingsten et al. (2018). 0 = Lowest match, 10 = Highest match. Counts of climate match scores are tabulated on the left.

The High, Medium, and Low Climate match Categories are based on the following table:

Climate 6: Proportion of	Climate
(Sum of Climate Scores 6-10) / (Sum of total	Match
Climate Scores)	Category
0.000≤X≤0.005	Low
0.005 <x<0.103< td=""><td>Medium</td></x<0.103<>	Medium
≥0.103	High

## 7 Certainty of Assessment

The certainty of assessment for *Egeria densa* is high. Information on the biology, invasion history, and impacts of this species is available from scientific databases and peer reviewed literature. There is enough information available to describe the risks posed by this species. There are no concerns with the distribution of the species used for the climate match.

## 8 Risk Assessment

## Summary of Risk to the Contiguous United States

*Egeria densa* is an aquatic macrophyte that has spread from its native range in Brazil, Argentina and Uruguay through the aquarium trade. Like other invasive plants, this species is prolific with broad physiological tolerances. A number of U.S. states have restricted the species as a noxious weed. The history of invasiveness is high. It is now established in countries around the world. Invasive populations have had negative impacts on biodiversity, hydro energy infrastructure, and have even been implicated as contributing to a human death. Climate matching indicated the contiguous United States has a high climate match. There are established *E. densa* populations across most of the country but primarily concentrated along the coasts. The certainty of assessment is high. The overall risk assessment category is high.

#### **Assessment Elements**

- History of Invasiveness (Sec. 3): High
- Climate Match (Sec. 6): High
- Certainty of Assessment (Sec. 7): High
- **Remarks/Important additional information:** There are already established populations in many states.
- Overall Risk Assessment Category: High

## **9** References

Note: The following references were accessed for this ERSS. References cited within quoted text but not accessed are included below in Section 10.

- BISON. 2018. Biodiversity Information Serving Our Nation (BISON). U.S. Geological Survey. Available: https://bison.usgs.gov. (March 2018).
- CABI. 2018. *Egeria densa* (leafy elodea). *In* Invasive Species Compendium. CAB International, Wallingford, U.K. Available: https://www.cabi.org/isc/datasheet/20491. (March 2018).
- DAISIE European Invasive Alien Species Gateway. 2018. *Egeria densa*. Available: http://www.europe-aliens.org/speciesFactsheet.do?speciesId=1031. (March 2018).
- EDDMapS. 2018. Early Detection & Distribution Mapping System. University of Georgia, Center for Invasive Species and Ecosystem Health, Tifton, Georgia. Available: http://www.eddmaps.org/. (March 2018).
- GBIF Secretariat. 2018. GBIF backbone taxonomy: *Egeria densa* Planch. Global Biodiversity Information Facility, Copenhagen. Available: https://www.gbif.org/species/5329260. (March 2018).

- GISD (Global Invasive Species Database). 2018. Species profile: *Egeria densa*. Invasive Species Specialist Group, Gland, Switzerland. Available: http://www.iucngisd.org/gisd/speciesname/Egeria+densa. (March 2018).
- ITIS (Integrated Taxonomic Information System). 2018. Egeria densa Planch. Integrated Taxonomic Information System, Reston, Virginia. Available: http://www.itis.gov/servlet/SingleRpt/SingleRpt?search\_topic=TSN&search\_value=3897 2. (March 2018).
- Morgan, V. H., E. Baker, C. Stottlemyer, and J. Li. 2018. *Egeria densa* Planch. U.S. Geological Survey, Nonindigenous Aquatic Species Database, Gainesville, Florida, and NOAA Great Lakes Aquatic Nonindigenous Species Information System, Ann Arbor, Michigan. Available: https://nas.er.usgs.gov/queries/greatLakes/FactSheet.aspx?SpeciesID=10&Potential=Y& Type=2&HUCNumber=DGreatLakes. (March 2018).
- NIES (National Institute for Environmental Studies). 2018. Egeria densa. In Invasive species of Japan. National Research and Development Agency, National Institute for Environmental Studies, Tsukuba, Japan. Available: http://www.nies.go.jp/biodiversity/invasive/DB/detail/80670e.html. (March 2018).
- NOBANIS. 2018. Egeria densa. Available: https://www.nobanis.org/species-info/?taxaId=6724. (March 2018).
- Pagad, S., P. Genovesi, L. Carnevali, D. Schigel, and M. A. McGeoch. 2018. Introducing the Global Register of Introduced and Invasive Species. Scientific Data 5:170202.
- Pfingsten, I. A., D. D. Thayer, V. H. Morgan, and J. Li. 2018. *Egeria densa* Planch. U.S. Geological Survey, Nonindigenous Aquatic Species Database, Gainesville, Florida. Available: https://nas.er.usgs.gov/queries/FactSheet.aspx?SpeciesID=1107. (March 2018).
- Sanders, S., C. Castiglione, and M. Hoff. 2014. Risk assessment mapping program: RAMP. U.S. Fish and Wildlife Service.
- Santos, M. J., L. W. Anderson, and S. L. Ustin. 2011. Effects of invasive species on plant communities: an example using submersed aquatic plants at the regional scale. Biological Invasions 13(2):443–457.
- Swearingen, J., and C. Bargeron. 2016. Invasive Plant Atlas of the United States. University of Georgia Center for Invasive Species and Ecosystem Health. Available: http://www.invasiveplantatlas.org/. (March 2018).
- USDA, NRCS. 2018. *Egeria densa* Planch. The PLANTS database. National Plant Data Team, Greensboro, North Carolina. Available: https://plants.usda.gov/core/profile?symbol=EGDE. (March 2018).

- Wasowicz, P., E. M. Przedpelska-Wasowicz, L. Guðmundsdóttir, and M. Tamayo. 2014. Vallisneria spiralis and Egeria densa (Hydrocharitaceae) in arctic and subarctic Iceland. New Journal of Botany 4(2):85–89.
- Yarrow, M., V. H. Marin, M. Finlayson, A. Tironi, L. E. Delgado, and F. Fischer. 2009. The ecology of *Egeria densa* Planchon (Liliopsida: Alismatales): A wetland ecosystem engineer? Revista Chilena de Historia Natural 82:299–313.

## **10 References Quoted But Not Accessed**

Note: The following references are cited within quoted text within this ERSS, but were not accessed for its preparation. They are included here to provide the reader with more information.

- Alfasane, M. D. A., M. Khondker, M. D. S. Islam, and M. A. H. Bhuiyan. 2010. *Egeria densa* Planchon (Hydrocharitaceae): a new angiospermic record for Bangladesh. Bangladesh Journal of Plant Taxonomy 17(2):209–213.
- Anderson, L. C., curator. 2009. Herbarium specimen voucher data. Florida State University Herbarium. Florida State University, Tallahassee.
- Aquatic Control, Inc. 2007. Griffy Lake aquatic vegetation management plan update. Indiana Department of Natural Resources, Indianapolis.
- Aquatic Resources Education Center. 1995. List of aquatic plants found in Delaware Ponds 1973-1995. Division of Fish and Wildlife, Department of Natural Resources and Environmental Control, Smyrna, Delaware.
- Arizona State University. 2003. Herbarium specimen voucher. Arizona State University Vascular Plant Herbarium. Collections Database. Available: http://seinetasuedu/collections/selectionjsp?cat=plantae.
- Austin Peay State University Center for Field Biology. 1997. Atlas of Tennessee vascular plants. Available: http://tenn.bio.utk.edu/vascular/vascular.shtml. (February 2016).
- Barko, J., and R. M. Smart. 1981. Comparative influences of light and temperature on the growth and metabolism of selected submersed freshwater macrophytes. Ecological Monographs 51:219–235.
- Barreto, R., R. Charudattan, A. Pomella, and R. Hanada. 2000. Biological control of neotropical aquatic weeds with fungi. Crop Protection 19:697–703.
- Beal, E. O., and J. W. Thieret. 1986. Aquatic and wetland plants of Kentucky. Kentucky State Nature Preserves Commission, Frankfort.

- Berkeley, C. 2014. Using aquatic plants to demonstrate photosynthesis. Carolina Biological Supply Company, Burlington, North Carolina.
- Bernice Pauahi Bishop Museum. 2015. Bernice Pauahi Bishop Museum natural history data. Bernice Pauahi Bishop Museum, Honolulu, Hawaii.
- Breitler, A. 2006. Death from the deep, September 2, 2006. Recordnet.com News. Available: http://www.recordnet.com/apps/pbcs.dll/article?AID=/20060902/NEWS01/609020335/-1/RSS01. (August 2014).
- Carrillo, Y., A. Guarín, and G. Guillot. 2006. Biomass distribution, growth and decay of *Egeria densa* in a tropical high-mountain reservoir (NEUSA, Colombia). Aquatic Botany 85:7–15.
- Carter and Sytsma. 2001. [Source material did not give full citation for this reference.]
- Casati, P., M. Lara, and C. Andreo. 2000. Induction of a C4-like mechanism of CO2 fixation in *Egeria densa*, a submersed aquatic species. Plant Physiology 123:1611–1621.
- Casati, P., M. Lara, and C. Andreo. 2002. Regulation of enzymes involved in C4 photosynthesis and the antioxidant metabolism by UV-B radiation in *Egeria densa*, a submerged aquatic species. Photosynthesis Research 71:251–264.
- Center for Invasive Species and Ecosystem Health. 2015. EDDMapS: early detection and distribution mapping system. The University of Georgia, Tifton.
- Central Michigan University. 2007. Central Michigan University Herbarium. Central Michigan University, Mt. Pleasant.
- CM 65 Order of 23 January 2006
- Coffey, B. T., and J. S. Clayton. 1986. Submerged macrophytes of Lake Pupuke, Takapuna, New Zealand. New Zealand Journal of Marine and Freshwater Research 21:193–198.
- Consortium of California Herbaria. 2014. Consortium of California Herbaria. Consortium of California Herbaria, Berkeley. Available: http://www.gbif.org/dataset/4fa894f4-b6c6-4ec0-b816-9bb03b3ca106. (November 2015).
- Cook, C. D. K., and K. Urmi-König. 1984. A revision of the genus *Egeria* (Hydrocharitaceae). Aquatic Botany 19(1-2):73–96.
- Countryman, W. D. 1970. The history, spread and present distribution of some immigrant aquatic weeds in New England. Hyacinth Control Journal 8(2):50–52.
- DeGoosh, K. 2009. Nor'Easter state updates for Rhode Island. Northeast Aquatic Plant Management Society, Kingston, Rhode Island. Fall 2009:12.

- Dodd-Williams, L., G. O. Dick, R. M. Smart, and C. S. Owens. 2008. Point intercept and surface observation GPS (SOG): a comparison of survey methods — Lake Gaston, NC/VA. US Army Engineer Research and Development Center, Aquatic Plant Control Research Program.
- Dutartre, A., J. Haury, and A. Jigorel. 1999. Succession of *Egeria densa* in a drinking water reservoir in Morbihan (France). Hydrobiologia 415:243–247.
- Flora of North America Editorial Committee, editors. 1993. Flora of North America north of Mexico. New York and Oxford.
- Getsinger, K. D., and C. R. Dillon. 1984. Quiescence, growth and senescence of *Egeria densa* in Lake Marion. Aquatic Botany 20(3-4):329–338.
- Gibbons, J. 2011. The Connecticut Agricultural Extension Station Aquatic Plant Survey Program. Available: http://ct.gov/caes/cwp/view.asp?a=2799&q=376972&caesNav=|.
- Great Lakes Panel on Aquatic Nuisance Species. 2012. Prohibited species in the Great Lakes region. Available: http://www.michigan.gov/documents/deq/wrd-ais-regulated-species\_390473\_7.pdf. (August 2014).

Growns et al. 2003. [Source material did not give full citation for this reference.]

- Hamabata, E., and Y. Kobayashi. 2002. Present status of submerged macrophyte growth in Lake Biwa: recent recovery following a summer decline in the water level. Lakes & Reservoirs: Research and Management 7:331–338.
- Hamel, K. S., and J. K. Parsons. 2001. Washington's aquatic plant quarantine. Journal of Aquatic Plant Management 39(1):72–75.
- Haramoto, T., and I. Ikusima. 1988. Life cycle of *E. densa* Planch., an aquatic plant naturalized in Japan. Aquatic Botany 30:389–403.
- Haramoto and Ikusima. 1998. [Source material did not give full citation for this reference.]
- Harvill, A. M., C. E. Stevens, and D. M. E. Ware. 1977. Atlas of the Virginia flora, part I. Pteridophytes through monocotyledons. Virginia Botanical Associates, Farmville.
- Haynes, R. R. 1980. Aquatic and marsh plants of Alabama. I. Alismatidae. Castanea 45(1):31– 51.
- Helton, R. J., and L. H. Hartmann. 1996. Statewide aquatic vegetation survey summary, 1995 report. Inland Fisheries Division, District 3-E, Jasper, Texas.

- Hong-Wa, C., curator. 2000. Herbarium specimen voucher data, Claude E. Phillips Herbarium (DOV). Delaware State University, Dover.
- Hoshovsky, M. C., and L. Anderson. 2001. *Egeria densa* Planchon. *In* C. C. Bossard, J. M. Randall, and M. C. Hoshovsky, editors. Invasive plants of California's wildlands, 1st edition. Pickleweek Press, Santa Rosa, California.
- Hussner, A., and R. Losch. 2005. Alien aquatic plants in a thermally abnormal river and their assembly to neophyte-dominated macrophyte stands (River Erft, Northrhine-Westphalia). Limnologica Eco Manag Inland Waters 35:18–30.
- Illinois Natural History Survey. 2003. INHS herbarium database. Available: www.inhs.uiuc.edu/cbd/main/collections/plants.html.
- Illinois Natural History Survey. 2008. Exotic, invasive plants in Illinois habitats aquatic areas: wetlands, lakes, streams, rivers, marshes.
- iMapInvasives. 2015. iMapInvasives New York. iMapInvasives. Available: www.nyimapinvasives.org. (July 2015).
- Indiana Department of Natural Resources. 2013. Aquatic invasive species: Brazilian elodea. Available: http://www.in.gov/dnr/files/BRAZILIAN\_ELODEA.pdf. (August 2014).
- IPANE. 2001. Invasive plant atlas of New England. University of Connecticut. Available: http://invasives.eeb.uconn.edu/ipane/.
- Jones, C., J. Lawton, and M. Shachak. 1994. Organisms as ecosystem engineers. Oikos 69:373–386.
- Lacoul, P., and B. Freedman. 2006. Environmental influences on aquatic plants in freshwater ecosystems. Environmental Review 14: 89–136.
- Lara et al. 2002. [Source did not give full citation for this reference.]
- Lemke, D. E. 1989. Aquatic macrophytes of the Upper San Marcos River, Hays Co., Texas. Southwestern Naturalist 34(2):289–291.
- Leslie, A. 1992. Copper herbicide use-patterns in Florida waters. Florida Department of Natural Resources, Tallahassee.
- Madsen, J. D. 2010. Invasive plant atlas of the MidSouth. Geosystems Research Institute, Mississippi State University, Starkville.
- Mandvikar, A., and H. Liu. 2004. Class-specific ensembles for active learning in digital imagery, Pages 412–421 *in* M. W. Berry, editor. Proceedings of the Fourth SIAM International Conference on Data Mining, Society for Industrial and Applied Mathematics.

- Marcondes, D. A. S., A. L. Mustafa, R. H. Tanaka, D. Martins, E. D. Velini, and R. A. Pitelli. 2000. Studies for aquatic plant management in hydro electrical lakes in Brazil. Annual Meeting of the Aquatic Plant Management Society, San Diego, California.
- McGregor, R. L. 1977. Atlas of the flora of the Great Plains. Iowa State University Press, Ames.
- Michigan State University. 2015. Midwest Invasive Species Information Network. Michigan State University, East Lansing. Available: http://www.misin.msu.edu/browse/. (December 2015).
- Minnesota Department of Natural Resources. 2007. New invasive aquatic plant discovered in Minneapolis lake. Minnesota Department of Natural Resources, St. Paul.
- Missouri Botanical Garden. 2007. Missouri Botanical Garden. Missouri Botanical Garden, St. Louis. Available: http://www.gbif.org/dataset/7bd65a7a-f762-11e1-a439-00145eb45e9a. (November 2015).
- Miura. 1980. [Source material did not give full citation for this reference.]
- Montz, G. N. 1980. Distribution of selected aquatic plant species in Louisiana. Proceedings of the Louisiana Academy of Sciences 43:119–138.
- Nelson, E. N., and R. W. Couch. 1985. Aquatic plants of Oklahoma I: submersed, floatingleaved, and selected emergent macrophytes. Oral Roberts University, Tulsa, Oklahoma.
- New Hampshire Department of Environmental Services. 2015. Exotic aquatic plant infestations in New Hampshire.
- New York Botanical Garden. 2015. The New York Botanical Garden herbarium vascular plant collection. The New York Botanical Garden, New York. Available: http://www.gbif.org/dataset/d415c253-4d61-4459-9d25-4015b9084fb0. (November 2015).
- Oliveira, N., E. Sampaio, S. Pereira, and A. Moura, Jr. 2005. Regeneration capacity of *Egeria densa* in reservoirs in Paulo Afonso, Bahia. Planta Daninha 23:363–369.
- Oregon Department of Agriculture (ODA), Plant Division. 2007. Map of South American waterweed (*Egeria densa*) distribution in Oregon. Available: http://www.weedmapper.org/egde\_state.html. (March 2008).
- Oregon Department of Agriculture (ODA), Plant Division. 2015. Summaries of exterior quarantines. Oregon Department of Agriculture, Salem, Oregon.

Oregon State University. 2016. Oregon flora project. Oregon State University, Corvallis.

- Padgett, D. J. 2001. Noteworthy collections and spread of exotic aquatics in missouri. Castanea 66(3):303–306.
- Parsons, J. 1996. Aquatic plant technical assistance program: 1995 activity report. Washington State Department of Ecology, Environmental Investigations and Laboratory Services Program, Olympia.
- Parsons, J. 2005. Annual Washington state aquatic plant survey database. Washington Department of Ecology. Available: http://www.ecy.wa.gov/programs/eap/lakes/aquaticplants/index.html#annualsurvey.
- Parsons, W. T., and E. G. Cuthbertson. 2001. Noxious weeds of Australia, 2nd edition. CSIRO Publishing, Collingwood VIC, Australia.
- Pelicice, F., and A. Agostinho. 2006. Feeding ecology of fishes associated with *Egeria* spp. patches in a tropical reservoir, Brazil. Ecology of Freshwater Fish 15:10–19.
- Pennsylvania Flora Database. 2011. Pennsylvania flora project. Morris Arboretum, University of Pennsylvania, Philadelphia.
- Pierini and Thomaz. 2004. [Source material did not give the full citation for this reference.]
- Pistori, R., A. Camargo, and G. Henry-Silva. 2004. Relative growth rate and doubling time of the submerged aquatic macrophyte *Egeria densa* Planch. Acta Limnológica Brasileira 16:77–84.
- Radford, A. E., H. E. Ahles, and C. R. Bell. 1968. Manual of the vascular flora of the Carolinas. University North Carolina Press, Chapel Hill.
- Regents of the University of California. 2015. Jepsen online interchange for California floristics. University and Jepson Herbaria, University of California, Berkeley.
- Rixon, C. A. M., I. C. Duggan, N. M. N. Bergeron, A. Ricciardi, and H. J. MacIsaac. 2005. Invasion risks posed by the aquarium trade and live fish markets on the Laurentian Great Lakes. Biodiversity and Conservation 14:1365–1381.
- Roberts, D. E., A. G. Church, and S. P. Cummins. 1999. Invasion of *E. densa* into the Hawkesbury-Nepean River, Australia. Journal of Aquatic Plant Management 37:31–34.
- Robinson, F. D., and R. E. Shanks. 1959. Checklist of vascular aquatic plants of Tennessee. Journal of the Tennessee Academy of Science 34(1):58–65.
- Sanders, D. R., and M. O. Mangrum. 1973. Competition between *Cabomba* and *Anacharis* in Black Lake, Louisiana. Proceedings of the Southern Weed Science Society 26:361–366.

- Simberloff, D., and B. V. Holle. 1999. Positive interactions of nonindigenous species: invasional meltdown? Biological Invasions 1:21–32.
- Smith, E. B. 1988. An atlas and annotated list of the vascular plants of Arkansas, 2nd edition. University of Arkansas, Fayetteville.
- Smithsonian Institution. 2014. National Museum of Natural History specimen collections. Smithsonian Institution, Washington, DC. Available: http://www.gbif.org/dataset/5df38344-b821-49c2-8174-cf0f29f4df0d. (May 2014).
- Tanimizu and Miura. 1976. [Source material did not give full citation for this reference.]
- Taylor, D.W., curator. 2009. Indiana University Southeast's Herbarium. Indiana University Southeast, New Albany, Indiana. Available: https://www.ius.edu/herbarium/.
- Thiebaut, G. 2007. Invasion success of non-indigenous aquatic and semi-aquatic plants in their native and introduced ranges. A comparison between their invasiveness in North America and France. Biological Invasions 9:1–12.
- Thomas, R. D., and C. M. Allen. 1993. Atlas of the vascular flora of Louisiana. Volume 1: ferns and fern allies, conifers, and monocotyledons. Moran Colorgraphic Printing, Baton Rouge, Louisiana.
- Thomaston, W. W. 1984. The status of undesirable aquatic weeds in Georgia during 1983. Aquatics 6(1):9–10.
- Thomaz, S., and L. Bini. 1998. Ecologia e manejo de macrófitas em reservatórios. Acta Limnologica Brasileira 10:103–116.
- University of Alabama Biodiversity and Systematics. 2007. Herbarium. University of Alabama, Tuscaloosa. Available: http://www.gbif.org/dataset/84f9770e-f762-11e1-a439-00145eb45e9a. (November 2015).
- University of Arizona Herbarium. 2008. UA herbarium. University of Arizona, Tucson. Available: http://www.gbif.org/dataset/95b97882-f762-11e1-a439-00145eb45e9a. (November 2015).
- University of Connecticut. 2011. CONN. University of Connecticut, Storrs. Available: http://www.gbif.org/dataset/5288946d-5fcf-4b53-8fd3-74f4cc6b53fc. (November 2015).
- University of Florida Herbarium. 2016. Florida Museum of Natural History. University of Florida, Gainesville.
- University of Kansas Biodiversity Institute. 2008. R. L. McGregor herbarium vascular plants collection. University of Kansas, Lawrence. Available: http://www.gbif.org/dataset/95c938a8-f762-11e1-a439-00145eb45e9a. (November 2015).

University of Washington. 2007. Burke Museum of Natural History and Culture: herbarium.

- Victorian DPI. 2013. Impact assessment dense waterweed (*Egeria densa*) in Victoria. Available: http://vro.dpi.vic.gov.au/dpi/vro/vrosite.nsf/pages/impact\_dense\_waterweed. (August 2014).
- Walsh et al. 2013. [Source material did not give the full citation for this reference.]
- Warnick, P. 2008. Brazilian elodea (*Egeria densa*) in the University of Idaho Arboretum upper pond. Idaho Native Plant Society, Boise. Sago Notes 30(4):9–10.
- Washington State Department of Ecology. 2003. [Source material did not give the full citation for this reference.]
- Washington State Department of Ecology. 2013. Non-native, invasive, freshwater plants *Egeria densa*. Available: http://www.ecy.wa.gov/programs/wq/plants/weeds/aqua002.html. (May 2013).
- Weatherby, C. A. 1932. Anacharis densa on Long Island. Rhodora 34(403):151–152.
- Weldy, T., and D. Werier. 2005. New York flora atlas. New York Flora Association, Albany.
- Wells, R. D. S., M. D. de Winton, and J. S. Clayton. 1997. Successive macrophyte invasions within the submerged flora of Lake Tarawera, Central North Island, New Zealand. New Zealand Journal of Marine and Freshwater Research 31:449–459.
- Winton, M., and J. Clayton. 1996. The impact of invasive submerged weed species on seed banks in lake sediment. Aquatic Botany 53:31–45.
- WSDA (Washington State Department of Agriculture). 2015. Summaries of exterior quarantines. Washington Department of Agriculture, Olympia.

Þórðarson, T. 2010. Forekomst av Egeria densa pa° Island. Blyttia, 68:231-244.