Windom WMD Grazing Invitation News Release – April 10, 2024

The Windom Wetland Management District in Windom, Minnesota, is accepting bids for five new grazing opportunities in Freeborn and Martin counties of southern Minnesota. The five new sites range in size from 63.5 to 132 acres. Producers must follow all federal and state regulations.

Applicants must submit a completed bid sheet from the bid packet by 4 p.m. on April 25, 2024. A Special Use Permit will also be required for each successful bidder.

Bid packets are available on the district website Windom Wetland Management District | U.S. Fish & Wildlife Service (fws.gov) or by contacting assistant manager Todd Hauge at (507) 831-2220 ext. 12 or todd hauge@fws.gov. Packets include maps and all details for each activity and unit.

Bids may be mailed to: Windom WMD, Attn: Grazing Bid, 49663 County Road 17, Windom 56101, or faxed to 507-831-5524, or emailed to todd_hauge@fws.gov.

Units will be allocated using a competitive bidding process. The winning bidders will be notified by April 26, 2024. Any additional questions, please contact Assistant Manager Todd Hauge.

FWS Form 3-1384 (Rev. 05/2022) U.S. Department of the Interior

OMB Control. No. 1018-0102 Expiration Date 05/31/2025



BID SHEET National Wildlife Refuge System

Windom Wetland Management District 49663 County Road 17, Windom, MN 56101



Partner Name (if applicable):			
Name of Busin	ess or Farm:			
Mailing Addres	s:			
Tax ID #: Pho		one Number:		☐ Work ☐ Cell
-mail Address	:			
vill occur appro ncludes installa pace(s) provid	TION: Grazer will be selected based on receipoximately May 1 to June 30. Each unit will be gation and removal of temporary fencing. Write ded below. If you are not bidding on a particula E IS 4:00 pm April 25, 2024. Unit Name	grazed for a three-ye e your bid amount fo	ear period, bid price in the corresponding l	is per year. The b Unit(s) in the A. Bid Amount
	Pierce Lake WPA (Grazing dates may be		per year	\$ per AUM
Martin	delayed in 2024 due to Burn/Graze program)	127	127	
Freeborn	Foster Creek WPA	117	117	
Freeborn	Pickerel Lake WPA	132	132	
Freeborn	Turtle Creek WPA	65	65	
Freeborn	Twin Lakes WPA	63.5	63.5	
Bull = 1.5 AU, No. 1.0 AU. One control to understand to	J): Mature Cow = 1 AU, Cow-calf Pair = 1.2 A Mature Sheep/Goat = 0.2 AU, Ewe w/lamb or ow on the range for one month = AUM. hat a signed Commercial Activities Special razing activities can begin.	Nanny w/kid = 0.30 /	AU, Horse/Mule = 1.2	2 AU, and Bison =
DDITIONAL I	NFORMATION: The 2024 Windom WMD Gr	azing Regulations	and maps are attac	hed.
	lauge if there are any questions at 507-822-0 524. Please ask questions before you bid.	326 (cell) or email at	todd_hauge@fws.g	ov or
ackage. The oformation sub	I hereby certify that I have read and, if selected U.S. Fish and Wildlife Service reserves the rigornitted in this bid sheet is complete and accurate the may subject me to the criminal per	ght to reject any or al rate to the best of my	I bids. I further certif knowledge and beli	y that the
Signature:			Date:	

NOTICES

All information you provide will be considered in reviewing this application. False, fictitious, or fraudulent statements or representations made in the application may be grounds for revocation of the permit and may be punishable by fine or imprisonment (18 U.S.C. 1001).

PRIVACY ACT STATEMENT

Authority: The information requested is authorized by the National Wildlife Refuge System Administration Act (16 U.S.C. 668dd-ee) and the Refuge Recreation Act (16 U.S.C. 460k-460k-4).

Purpose: To collect the applicant's information to process permits allowing for commercial activities such as: guiding hunters, anglers or other outdoor users; commercial filming; agriculture; rental of cabins and trapping while on the National Wildlife Refuge System.

Routine Uses: The information will be used by the refuge's administrative office for processing Commercial Activity Special Use permits. More information about the routine uses maybe found in the Systems of Records Notice, FWS-5 National Wildlife Refuge Special Use Permits.

Disclosure: Providing the information is voluntary. However, submission of information is required to process and approve commercial activity usage on the National Wildlife Refuge System.

PAPERWORK REDUCTION ACT STATEMENT

We are collecting this information subject to the Paperwork Reduction Act (44 U.S.C. 3501) to evaluate the qualifications, determine eligibility, and document permit applicants and to respond to requests made under the Freedom of Information Act and the Privacy Act of 1974. The information that you provide is required to obtain or retain a benefit; however, failure to provide all required information is sufficient cause for the U.S. Fish and Wildlife Service to deny a permit. False, fictitious, or fraudulent statements or representations made in the application may be grounds for revocation of the Special Use Permit and may be punishable by fine or imprisonment (18 U.S.C. 1001). According to the Paperwork Reduction Act of 1995, an agency may not conduct or sponsor and a person is not required to respond to a collection of information unless it displays a currently valid OMB control number. OMB has approved this information collection and assigned control number 1018-0102.

ESTIMATED BURDEN STATEMENT

The public reporting burden for this information collection varies based on the requested specific refuge use. We estimate the relevant public reporting burden for the Commercial Activity Special Use Permit Application form to average 1 hour per response, including the time for reviewing instructions, searching existing data sources, gathering and maintaining the data needed, and completing and reviewing the collection of information. Send comments regarding this burden estimate or any other aspect of this collection of information, including suggestions for reducing this burden, to the Service Information Clearance Officer, U.S. Fish and Wildlife Service, 5275 Leesburg Pike, MS: AMAD-ARM-PPM, Falls Church, VA 22041-3803, or via email to Info Coll@fws.gov. Please do not send your completed form to this address.

OMB Control. No. 1018-0102

Expiration Date 05/31/2025

2024 WINDOM WMD GRAZING REGULATIONS

- 1. The U.S. Fish and Wildlife Service reserves the right to modify or terminate the SUP if habitat conditions warrant.
- 2. Use of minerals (salt or protein) will be allowed. Permittee must provide product labeling to the Refuge Manager for approval prior to use. Minerals must be in a container that minimizes spillage and are easily moved and placed as required by the Refuge Manager.
- 3. Supplemental feeding will not be permitted, all supplements need prior Refuge Manager Approval.
- 4. All liability relating to livestock and livestock management to include all persons working for the permittee, whether related, hired or as a partner is strictly that of the permittee as listed on the SUP.
- 5. The permittee must have/acquire liability insurance that covers the livestock being grazed on Service Lands. A copy of the liability insurance must be provided to the Refuge Manager.
- 6. The permittee must be in compliance with the respective state and local livestock health regulations.
- 7. All equipment for grazing, including ATVs and UTVs, must be clean and free of invasive species plant material including seeds before entering any Refuge, Waterfowl Production Area (WPA), or Service easement. The Refuge Manager reserves the right to inspect and deny the use of any equipment/vehicle/horse etc. that appears to contain invasive species plant material or seeds.
- 8. The use of pesticides requires advance U.S. Fish and Wildlife Service approval. The permittee shall provide the Refuge Manager with product labeling and/or the Material Safety Data Sheet 30 days prior to use to provide adequate time to determine approval or disapproval of the product. Permittee is required to report pesticide use if approved by [September 1].
- 9. Any livestock management action including branding or dehorning on Service land must be approved in advance by the Refuge Manager.
- 10. Subletting is not allowed. As approved by the Refuge Manager, partnering with another rancher will be allowed should the number of livestock needed to achieve the desired outcome not be obtainable by a single rancher. If partnering is allowed, the initial permittee will be solely responsible for the total payment, management, liability, and all special conditions of the permit.
- 11. Fence maintenance is the responsibility of the permittee. All temporary fence needs to be removed at the end of the grazing plan. Any repairs to or permanent fence constructed on National Wildlife Refuge System lands will become property of the Service.
- 12. Water will be available using area wetlands on Waterfowl Production Area. Methods of supplemental watering must be approved by the Refuge Manager.
- 13. The permittee must notify the Refuge Manager of deceased livestock. Deceased livestock must be removed from Service lands within 48 hours of discovery unless other arrangements have been approved by the Refuge Manager.
- 14. Following the completion of the final year of the permitted grazing season, removal of all temporary fencing and other equipment provided by the permittee is required. Failure to remove materials within 1 month after the completion of the final grazing season will result in a monetary fine and potential loss of consideration for future grazing permits.

- 15. The Permittee must provide the Refuge Manager, within 5 working days, the date, type, and number of cattle at the start and end of grazing each year or anytime cattle are added or moved off a unit.
- 16. The permittee shall not prohibit the public from entering Service lands or harass/interfere the public in any way that would distract from their enjoyment of the Service lands whether their livestock are currently grazing in the unit or not.
- 17. Permittee must provide a tax identification number or SS# for billing purposes.


I have read the above grazing regulations and understand privileges.	failure to comply could result in revocation of grazing
Permittee Signature	_ Date





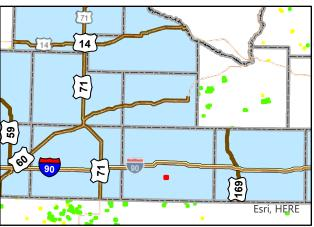
U.S. Fish & Wildlife ServiceWindom Wetland Management DistrictPierce Lake WPA Total Acres: 263.0









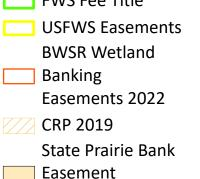




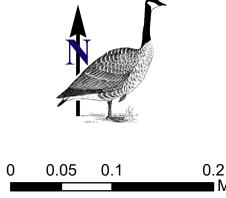


U.S. Fish & Wildlife ServiceWindom Wetland Management DistrictFoster Creek WPA Total Acres: 239.56

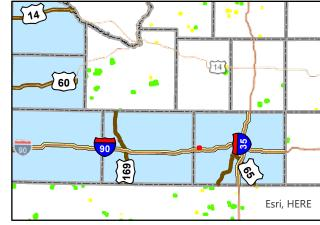




Boundaries



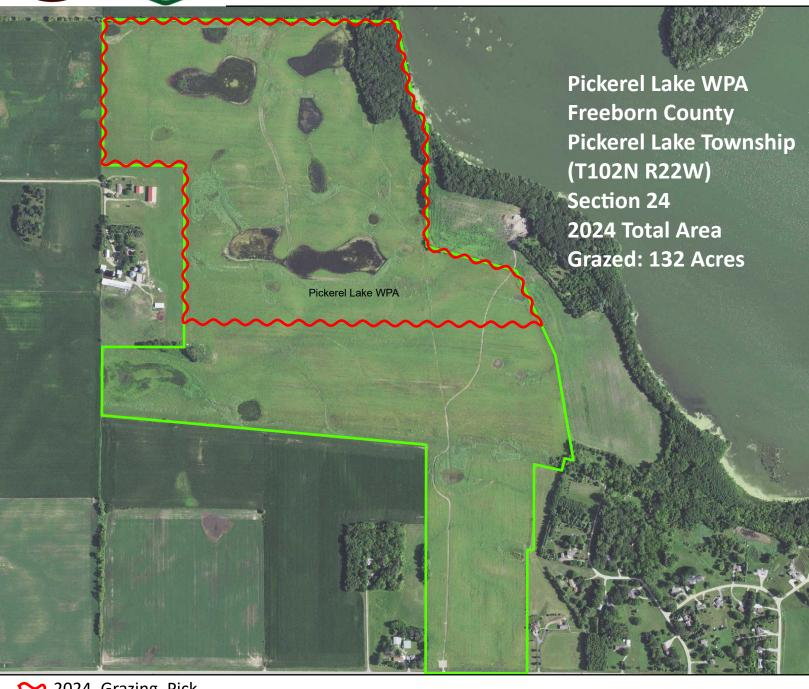
■ Miles

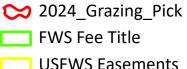






U.S. Fish & Wildlife ServiceWindom Wetland Management DistrictPickerel Lake WPA Total Acres: 245.0






USFWS Easements
BWSR Wetland

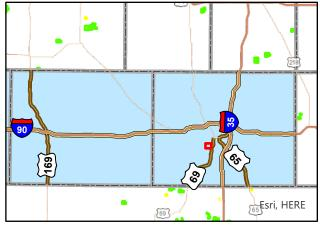
Banking
Easements 2022

CRP 2019
State Prairie Bank

Easement
Boundaries










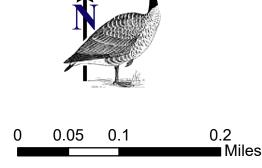


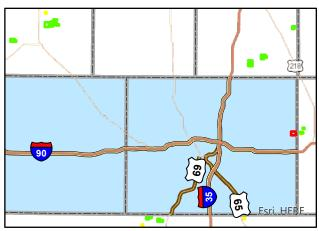
U.S. Fish & Wildlife Service Windom Wetland Management District Turtle Creek WPA Total Acres: 155.0





Easement Boundaries









U.S. Fish & Wildlife ServiceWindom Wetland Management DistrictTwin Lakes WPA Total Acres: 305.7

