

GNSS Receiver (cm level accuracy).

Assessing superimposition of listed tule fall Chinook salmon redds aerial and ground surveys on the White Salmon River, WA

Justin Baker¹, Rikeem Sholes¹, Benjamen Kennedy², David Hand¹

¹ U.S. Fish & Wildlife Service, Columbia River Fish and Wildlife Conservation Office, 1211 SE Cardinal Court, Suite 100, Vancouver, WA 98683 ²U.S. Fish & Wildlife Service, Abernathy Fish Technology Center, 1440 Abernathy Creek Road, Longview, WA 98632

Aerial survey imagery

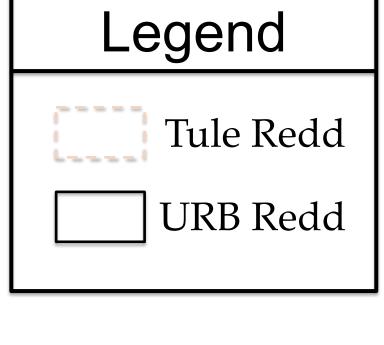
Figure 3. Aerial imagery of study area on the White Salmon River with a portion of the most upstream section magnified for four survey dates to show the location of ESA-listed tule fall Chinook salmon redds (dashed) and upriver bright (URB) fall Chinook salmon redds (solid).

Acknowledgments

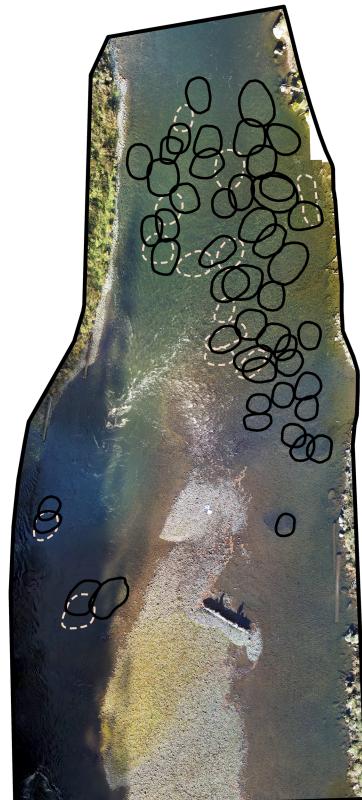
Thank you to Scott Bishaw (USFWS) for drone training and support. Brian Davis, Brandee Keuer, Steve Lazzini, Juan Jose Mora Flores, Brook Silver, and Ywi Pheej Yang assisted with fieldwork. The U.S. Army Corps of Engineers provided funding for this project as part of the John Day/The Dalles Dam Mitigation program.

10/31/2023





11/20/2023



Please see https://www.fws.gov/office/columbiariver-fish-and-wildlife-conservation for more information about what we do. Reach out to justin_baker@fws.gov if you have a question or comment.

Lessons Learned

• A surprisingly high incidence of tule redds monitored were superimposed by URBs in 2022 and 2023.

Counts of redds superimposed from aerial surveys can be especially valuable for highdensity spawning areas.

Efficient processing of aerial imagery requires high performance computing environment.

• Aerial drone surveys can provide highresolution georeferenced imagery of a more expansive area of spawning grounds.




Figure 4. A Parrot Anafi quadcopter was used for aerial missions with a 4K HDR 21 MP camera

Next steps

Compare count estimates of redds superimposed from ground surveys with aerial surveys.

• Estimate aerial observer error among four independent observers.

• Prepare for 2024 aerial surveys using a Skydio X10 drone with onboard AI for obstacle avoidance.

Further information