

April 9, 2014

UNITED STATES DEPARTMENT OF COMMERCE National Oceanic and Atmospheric Administration MATICNAL MARINE FIS-ERES SERVICE Siver Spring, MD 20910

David Bernhart Assistant Regional Administrator for Protected Resources NOAA Fisheries Service, Southeast Regional Office 263 13th Avenue South Saint Petersburg, Florida 33701

Re: DWH-ERP-Request for section 7 Endangered Species Act Formal Consultation for Deepwater Horizon Oil Spill Phase III Early Restoration Plan project City of Parker Oak Shore Drive Pier

Dear David,

The National Oceanic and Atmospheric Administration (NOAA) Restoration Center requests formal consultation with your office, under section 7 of the Endangered Species Act (ESA), for impacts from the City of Parker Oak Shore Drive Pier Project. This project may affect, but is not likely to adversely affect the following federally listed species administered by NOAA Fisheries:

Sea Turtles (Green-T, Hawksbill-E, Leatherback-E, Loggerhead-T, Kemp's Ridley-E)

Gulf sturgeon-T and Critical Habitat

Smalltooth Sawfish - E

The NOAA Restoration Center, a Lead Federal Agency, is requesting consultation on behalf of the Natural Resource Trustees for *Deepwater Horizon* Oil Spill. Enclosed please find a Biological Assessment and a NMFS ESA Checklist for this Phase III Early Restoration Project.

For further questions about the project, please contact Jamie Schubert of our staff at 409-621-1248.

Thank you for your assistance.

Sincerely,

see flan

Leslie Craig

Supervisor, Southeast Region, NOAA Restoration Center NOAA Fisheries Office of Habitat Conservation



# **City of Parker - Oakshore Drive Pier Final Biological Assessment**

Draft: March 20, 2014

Action Agencies: NOAA Restoration Center

Activity: Construct a 500-foot fishing pier extending into St. Andrew Bay.

**Consulting Agency:** National Oceanic and Atmospheric Administration, National Marine Fisheries Service, Southeast Regional Office, Protected Resources

# Contents

| Executive Summary                           |
|---|
| List of Project Sponsors and Partners       |
| Project Summary4                            |
| Species Considered in Biological Assessment |
| Consultation History4                       |
| Project Description                         |
| Proposed Actions                            |
| Description of Species and Habitats         |
| Gulf Sturgeon                               |
| Sea Turtles                                 |
| Green Sea Turtle11                          |
| Loggerhead Sea Turtle                       |
| Hawksbill Sea Turtle                        |
| Leatherback Sea Turtle                      |
| Kemp's Ridley Sea Turtle                    |
| Smalltooth Sawfish                          |
| Environmental Baseline                      |
| Other Consultations in Action Area to Date  |
| Effect of the Proposed Action               |
| Gulf Sturgcon                               |
| Sea Turtles                                 |
| Smalltooth Sawfish                          |
| Conservation Measures                       |
| Determination of Effect                     |
| References                                  |
| Appendix A                                  |
| Appendix B41                                |
| Appendix C                                  |
| Appendix D43                                |

# **Executive Summary**

The proposed City of Parker Oak Shore Drive Pier project would construct a 500 foot long fishing pier at Oak Shore Drive in the City of Parker, Bay County Florida. The total estimated cost of the project is \$993,649.

## **Gulf Sturgeon**

The proposed project action area is likely used by the endangered Gulf sturgeon but does not occur within critical habitat for the Gulf sturgeon. Gulf sturgeon mortality may occur from certain in-water activities including boat traffic. However, Gulf sturgeon are mobile and will likely avoid the area due to project activity and noise. Potential impacts from construction activities will be mitigated by imposing work restrictions during sensitive time periods (i.e., spawning, migration, staging, feeding) when sturgeon are most vulnerable to mortalities from in-water construction activity and following other protective guidelines for in-water construction activity such as the *Sea turtle and Smalltooth Sawfish Construction Conditions* (NOAA, 2006 – See Appendix B) and *Standard Manatee Conditions for In-water Work* (FWC, 2011 – See Appendix C). As a result, operations associated with this project are not likely to be detectable or measurable so will be insignificant for Gulf sturgeon and the project may affect, but is not likely to adversely affect and will not jeopardize the continued existence of the species.

## Sea Turtles

The proposed action was evaluated for impacts to 5 threatened or endangered sea turtles (Green, Loggerhead, Hawksbill, Leatherback, and Kemp's Ridley). The proposed project action area does not contain designated critical habitat or suitable nesting habitat for sea turtles and therefore no effects to critical habitat are anticipated. However, in-water impacts to sea turtles using the proposed action area could occur. Sea turtle mortality may occur from certain in-water activities including boat traffic. However, sea turtles are mobile and will likely avoid the area due to project activity and noise. Potential impacts may be avoided by requiring compliance during all in-water activities with the *Sea turtle and Smalltooth Sawfish Construction Conditions* (NOAA, 2006 – See Appendix B) and *Standard Manatee Conditions for In-water Work* (FWC, 2011 – See Appendix C). Additionally, project components would be constructed close to the shoreline in St. Andrews Bay as opposed to directly in Gulf waters and are therefore not expected to impede sea turtle migratory routes. Therefore, restoration operations associated with this project are not likely to be detectable or measurable so will be insignificant for sea turtles and the project may affect, but is not likely to adversely affect and will not jeopardize the continued existence of these sea turtle species.

## **Smalltooth Sawfish**

The 2009 recovery plan for Smalltooth sawfish (NMFS, 2009a) notes "Currently, smalltooth sawfish can only be found with any regularity in south Florida between the Caloosahatchee River and the Florida Keys". However, there have been infrequent (i.e., less than one per year) reported sightings of Smalltooth sawfish in Florida Panhandle with the most reports coming from Apalachicola Bay (6 from 2001-2008). As a result, of the low probability of exposure during construction of the fishing pier, the mobility of Smalltooth sawfish and the unlikely nature of any subsequent impacts combined with the project's adherence to the with *Sea turtle and Smalltooth Sawfish Construction Conditions* (NOAA, 2006 – See Appendix B) we conclude impacts to Smalltooth sawfish are likely to be insignificant and not likely to adversely affect or jeopardize the continued existence of Smalltooth sawfish.

# **List of Project Sponsors and Partners**

Florida Department of Environmental Protection (FDEP)

# **Project Summary**

The Trustees propose to construct a 500-foot long fishing pier in the City of Parker in Bay County to enhance and/or increase the public's use and/or enjoyment of the natural resources. The proposed pier is intended to serve the City of Parker and Tyndall Air Force Base; neither location currently has publically accessible fishing facilities. The total estimated cost of the project is \$993,649.

# **Species Considered in Biological Assessment**

Gulf Sturgeon, Acipenser oxyrinchus desotoi, Threatened Green Sea Turtle, Chelonia mydas, Endangered Loggerhead Sea Turtle, Caretta caretta, Threatened Hawksbill Sea Turtle, Eretmochelys imbricate, Endangered Leatherback Sea Turtle, Dermochelys coriacea, Endangered Kemp's Ridley Sea Turtle, Lepidochelys kempii, Endangered Smalltooth Sawfish, Pristis pectinata, Endangered

# **Consultation History**

- September 10, 2013: FDEP developed and submitted an initial project description for early coordination with PRD.
- September 25, 2013: FDEP prepared and submitted the initial "NMFS Endangered Species Act Section 7 Checklist for Federal Action Agencies" to the PRD. A preliminary evaluation of "Not Likely to Adversely Affect" was made for five species of turtle and Gulf sturgeon. The PRD requires that a Biological Assessment (BA) is prepared for any determination other than "no effect" for major construction activities; therefore, a request for a BA was confirmed in discussions on October 28, 2013.
- October 1, 2013: FDEP prepared an initial version of the "Southeast Region Intra-Service Section 7 Biological Evaluation Form" and submitted the form to U.S. Fish and Wildlife Service for review.

# **Project Description**

The proposed project would include constructing a new public fishing pier to provide fishing and recreational access to East Bay for the City of Parker and Tyndall Air Force Base residents as neither group currently has public access to fishing facilities.

The total estimated cost for the project is approximately \$993,649.

#### Location

The proposed Oak Shore Drive Pier project is located at the end of Oak Shore Drive in the City of Parker, Florida (see Figure 1). The City of Parker is located in the Florida "panhandle" on East Bay, which is a connecting embayment to St. Andrews Bay within Bay County. The City of Parker is located to the southeast of Panama City and is approximately 170 miles east of Mobile, Alabama, 95 miles east of Pensacola, Florida, and 100 miles southwest of Tallahassee, Florida. Tyndall Air Force Base is located to

the south across East Bay. The approximate center of activity for this project is located at Latitude 30.10493 N and Longitude 85.60347 W, highlighted by the green dot in Figure 1.

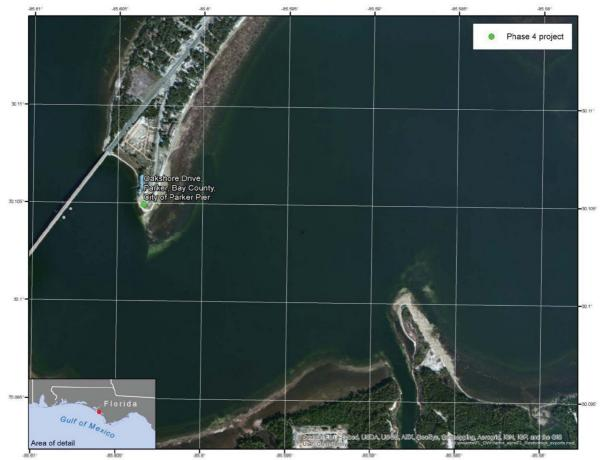


Figure 1. Map illustrating the proposed project location for the Oakshore Drive Fishing Pier.

# **Proposed Actions**

Final plans the proposed fishing pier have not been completed. However, a limited set of conceptual drawings is available (see Figure 2) that provides approximate dimensions and a proposed orientation of the pier on the project site. Based on this drawing, the proposed fishing pier would be approximately 500 feet long and 16 feet wide extending southwest from end of Oak Shore Drive adjacent to and on the south side of the existing boat ramp. At the end of the pier a small section would be oriented perpendicular to the rest of the pier and have dimensions of approximately 60 feet long by 16 feet wide. Based on these dimensions the pier would have an overall total area of 8,960 square feet.




Figure 2. Conceptual design and initial proposed location for the proposed Oak Shore Drive Pier.

However, the exact dimensions of the pier will be ultimately determined during the final design for the project.

The orientation of the pier will also be evaluated as part of the effort to develop final plans. As part of this engineering and orientation assessment, a survey of submerged aquatic vegetation (SAV) in the area would be completed. Existing information suggests SAV is in the area around the point where the pier will be constructed (see Figure 2 above and Figure 8 in *Environmental Baseline* section). Should the site assessment for the project identify SAV in the proposed project area, the conditions in the *Construction Guidelines in Florida for Minor Piling-Supported Structures Constructed in or over Submerged Aquatic Vegetation (SAV), Marsh or Mangrove Habitat* (U.S. Army Corps of Engineers/National Marine Fisheries Service, 2001 – See Appendix A) would be implemented. Among other elements this would require placing pilings for the dock expansion a minimum of 10 feet apart. Orientation options for the fishing pier

6

will also consider site specific features such as the generation of the shallow sand bars off the point (see Figure 2) and the Intracoastal Waterway which runs offshore of the point in Figure 2. As Figure 2 shows, the SAV coverage at the point is not complete as the combination of current and other conditions leave an area off of the South of the point going out into deeper water where there is effectively a "path" that is free of SAV.

As presented in Figure 2, the current plan is to construct the pier in this path to avoid impacts to SAV habitat at the site. Because of this SAV free path at the site, there is confidence the pier can be built without affecting the SAV habitat.

Based on conceptual plans for similar fishing piers it is assumed that the pier will be constructed using 8" diameter fiberglass pilings that are pre-filled with concrete. Based on the length and shape of the pier up to 150 pilings may be required. These pilings will be placed using a combination of water-jetting to initially set the piles to within 5 feet of their desired final depth. For the remaining five feet, the pilings will be set using a vibratory hammer. Final construction plans will also consider and account for options would minimize disruption to the aquatic environment including available BMPs (e.g., use of bubble curtains). All decking, cross members and railings for the pier will be made of timber. Following placement of the pilings the timber cross members will be placed from the water and then the rest of the pier will be built out from shore. In total, the in-water work associated with this project is expected to last no more than 6 months.

During all in-water construction activity, the conditions and guidelines of the *Sea Turtle and Smalltooth Sawfish Construction Conditions* (NOAA, 2006 – see Attachment B) would be implemented and adhered to. Among the significant aspects of these provisions is the requirement to stop operation of any equipment if sea turtles or smalltooth sawfish come within 50 feet of the equipment until the time when animals leave the project area of their own volition.

During construction BMPs for erosion control would also be implemented and maintained at all times during upland activity to prevent siltation and turbid discharges into surface waters. Methods could include, but are not limited to, the use of staked hay bales, staked filter cloth, sodding, seeding, and mulching; staged construction; and installation of turbidity screens around the immediate project site. The direct goal of these actions is to limit sediment discharges into the water that would adversely affect turbidity. Staging of most construction materials would occur in the parking area. With the potential that some materials may be delivered by barge for installation (the Intracoastal Waterway is offshore at the project site).

Finally, prior to the opening of the pier to the public, fixed signs that are consistent with National Oceanic and Atmospheric Administration (NOAA) and State of Florida guidelines with instructions on what to do in the event of hooking a listed species (e.g., sea turtle) would be placed at the entrance to the fishing pier and strategically at fixed intervals along its length. Additionally, a kiosk/booth would be placed at the entrance to the pier with additional information for best practices on catch and release and other fishing practices (e.g., placing cut line and hooks for disposal in trash cans, not feeding dolphins) designed to limit potential adverse impacts to species. The signage in this kiosk would include the NMFS "Dolphin Friendly Fishing and Viewing Tips" sign with NMFS" "Protect Dolphin" signs along the pier. Monofilament recycling bins will be installed at regular intervals along the pier. These would be emptied regularly by city/county staff as part of the project maintenance activities, and fishing line recycled. Further, any lighting installed on the pier or addressed as part of the project will be wildlife friendly and comply with the guidance provided in the current edition of the FWC's *Lighting Technical Manual*. Finally, no fish cleaning stations will be included in the design and construction of these piers to help mitigate/avoid issues of species attraction to the pier. Total construction time is estimated to take approximately 12 months. The Florida Fish and Wildlife Commission (FWC) and Department of Environmental Protection (DEP) recognize that conducting the in-water construction elements of this project from May to September could reduce risk of adverse impacts to Gulf sturgeon as they are generally in freshwater riverine habitats during this period. However, the FWC and DEP currently face considerable uncertainty regarding project implementation timing as a result of multiple sequential factors including: the need to finalize the draft ERP/PEIS, reach agreements on project stipulations with BP, receive initial funding from BP, develop bid and procurement documents and select contractors. As a result of these and other factors, such as the additional cost that would be associated with shutting down projects and timing issues with other species, FWC and DEP are unable to commit to conducting in-water activities during the period from May to September. However, as previously noted, in order to mitigate any increased risk arising from conducting in-water work outside of the May to September period, FWC and DEP will ensure the conditions included in NOAA's *Sea Turtle and Smalltooth Sawfish Construction Conditions* (NOAA, 2006) and *Vessel Strike Avoidance Measures and Reporting for Mariners* (NOAA, 2008 – See Appendix D) are implemented and adhered to during periods of in-water project-related activity.

# **Description of Species and Habitats**

# **Gulf Sturgeon**

### Status of the Species and Critical Habitat

Historically, the Gulf sturgeon occurred from the Mississippi River east to Tampa Bay. Its present range extends from Lake Pontchartrain and the Pearl River system of Louisiana and Mississippi, east to the Suwannee River in Florida (Wooley and Crateau 1985), with infrequent sightings occurring west of the Mississippi River. In the late 19th century and early 20th century, the Gulf sturgeon supported an important commercial fishery, providing eggs for caviar, flesh for smoked fish, and swim bladders for isinglass, a gelatin used in food products and glues (Huff 1975; Carr 1983). Gulf sturgeon numbers declined due to over fishing throughout most of the 20th century. After 1950, the decline was exacerbated by habitat loss associated with the construction of water control structures, such as dams and sills (submerged ridges or vertical walls of relatively shallow depth separating two bodies of water). In several rivers throughout the species' range, dams have severely restricted sturgeon access to historic migration routes and spawning areas (Boschung 1976; Wooley and Crateau 1985). Gulf sturgeon exhibit a high degree of fidelity, with over 99 percent returning to spawn in the same river system in which they were hatched (USACE 2006).

Continuing and new or potential threats to the Gulf sturgeon include: construction of dams, modifications to habitat associated with dredging, dredged material disposal, de-snagging (removal of trees and their roots) and other navigation maintenance activities; incidental take by commercial fishermen; poor water quality associated with contamination by pesticides, heavy metals, and industrial contaminants; hurricanes, red tides, boat collisions, climate change, aquaculture and incidental or accidental introductions of non-native species; and the Gulf sturgeon's long maturation and limited ability to recolonize areas from which it is extirpated (USFWS 1991; USFWS and NMFS 2009).

These threats persist to varying degrees in different portions of the species range. In recent years, dredging for channel maintenance and beach nourishment has resulted in death and injury of a few Gulf sturgeon in the marine environment. Trawling has also resulted in the capture of several Gulf sturgeon. Collisions with boats traveling at high speeds have occurred on numerous occasions in the Suwannee and Choctawhatchee rivers. A sturgeon colliding with a boat can occur when the fish leaps out of the water towards the boat or when the sturgeon is physically struck by the boat propellers. Shallow waters will

increase the likelihood of a ship strike due to the lack of buffer space between boat and fish (USFWS and NMFS 2009).

U.S. FWS and NMFS designated critical habitat essential to the conservation of the Gulf sturgeon. In accordance with regulations, critical habitat determinations were based on the best scientific data available for those physical and biological features (Primary Constituent Elements) essential to the conservation of the species. Nearshore waters within one nautical mile of the mainland from Pensacola Pass to Apalachicola Bay and the Perdido Key area and the area north of Santa Rosa Island were designated as critical habitat, as they are believed to be important migratory pathways between Pensacola Bay and the Gulf of Mexico for winter feeding and genetic exchange (DOI and DOC 2003). The proposed project area is not located in critical habitat.

# Life History

The Gulf sturgeon is an anadromous fish; adults spawn in freshwater then migrate to feed and grow in estuarine/marine habitats (Table 1). After spawning in the upper river reaches, both adult and subadult Gulf sturgeon migrate from the estuaries, bays, and the Gulf of Mexico to the coastal rivers in early spring (i.e., March through May) when river water temperatures range from 16 to 23°C (Huff 1975, Carr 1983, Wooley and Crateau 1985, Odenkirk 1989, Clugston et al. 1995, Foster and Clugston 1997, Sulak and Clugston, 1999, Fox et al. 2000). Downstream migration from the river into the estuary/Gulf of Mexico begins in September (at water temperatures around 23°C) and continues through November (Huff 1975, Wooley and Crateau 1985, Foster and Clugston 1997). Most subadult and adult Gulf sturgeon spend cool months (October or November through March or April) in estuarine areas, bays, or in the Gulf of Mexico (Odenkirk 1989, Foster 1993, Clugston et al. 1995, and Fox et al. 2002).

Research indicates that in the estuary/marine environment both subadult and adult Gulf sturgeon show a preference for sandy shoreline habitats with water depths less than 3.5 meters (m) (approximately 12 feet) and salinity less than 6.3 parts per thousand (Fox and Hightower 2002). The majority of tagged fish have been located in areas lacking seagrass (Fox et al. 2002), in shallow shoals 1.5 to 2.1m and deep holes near passes (Craft et al. 2001), and in unvegetated, fine to medium-grain sand habitats, such as sandbars, and intertidal and subtidal energy zones (Abele and Kim 1986). These shifting, predominantly sandy, areas support a variety of potential prey items including estuarine crustaceans, small bivalve mollusks, ghost shrimp, small crabs, various polychaete worms, and lancelets (Abele and Kim 1986).

Generally, Gulf sturgeon prey are burrowing species (e.g., annelids: polychaetes and oligochaetes, amphipods, isopods, and lancelets) that feed on detritus and/or suspended particles, and inhabit sandy substrate. Their guts generally contain benthic marine invertebrates including amphipods, lancelets, polychaetes, gastropods, shrimp, isopods, mollusks, and crustaceans (Huff 1975, Mason and Clugston 1993, Carr et al. 1996, Fox et al. 2000, Fox et al. 2002). During the early fall and winter, immediately following downstream migration, Gulf sturgeon are most often located and presumed to be foraging in marine or estuarine areas that have depths less than 20 feet and contain sandy substrates that support burrowing macroinvertebrates (Craft et al. 2001, Ross et al. 2001, Fox et al. 2002, Parauka et al. 2001, Ross et al. 2009).

Gulf sturgeon are long-lived, with some individuals reaching at least 42 years in age (Huff 1975). Age at sexual maturity for females ranges from 8 to 17 years, and for males from 7 to 21 years (Huff 1975). Chapman et al. (1993) estimated that mature female Gulf sturgeon weighing between 29 and 51 kg produce an average of 400,000 eggs. Based on the fact that male Gulf sturgeon are capable of annual spawning, and females require more than one year between spawning events (Huff 1975, Fox et al. 2000), it is assumed that the Gulf sturgeon are similar to Atlantic sturgeon (*A. o. oxyrhinchus*); that is, they exhibit a long inter-spawning period, with females spawning at intervals ranging from every 3 to 5 years, and males every 1 to 5 years (DOI and DOC 2003). Spawning occurs in the upper river reaches in the

spring when water temperature is around  $15^{\circ}$  to  $20^{\circ}$ Celcius (approximately  $60^{\circ}$  to  $70^{\circ}$  Fahrenheit). Fertilization is external; females deposit their eggs on the river bottom and males fertilize them. Gulf sturgeon eggs are demersal (they sink to the bottom), adhesive, and vary in color from gray to brown to black (Huff 1975, Parauka et al. 1991).

Genetic studies conclude that Gulf sturgeon exhibit river-specific fidelity. Five regional or river-specific stocks (from west to east) have been identified: (1) Lake Pontchartrain and Pearl River, (2) Pascagoula River, (3) Escambia and Yellow Rivers, (4) Choctawhatchee River, and (5) Apalachicola, Ochlockonee, and Suwannee Rivers (Stabile et al. 1996).

| Life Stage              | Where                    | When             |
|-------------------------|--------------------------|------------------|
| All ages except YOY     | Lower, middle, upper     | Spring-Fall      |
|                         | reaches of main part of  |                  |
|                         | rivers                   |                  |
| Spawning adults         | Upper river reaches      | March-April      |
| Eggs and larvae         | Upper river reaches      | March-April      |
| Juveniles 1-6 yrs       | Close to river mouth,    | Winter           |
|                         | nearshore, or within     |                  |
|                         | estuary                  |                  |
| Large juveniles >6 yrs  | Gulf of Mexico both      | Winter           |
|                         | near and offshore of     |                  |
|                         | bays and estuaries       |                  |
| Spring stage (migrating | Lower, tidally           | Early March      |
| upstream)               | influenced river reaches |                  |
| Fall stage (migrating   | Transitioning from       | October-November |
| downstream)             | marine to freshwater     |                  |
| ,<br>,                  | conditions               |                  |

Table 1: General Life Stage Movements of Gulf sturgeon

## **Population Dynamics**

There is limited information about the abundance of Gulf sturgeon, especially in Pensacola Bay. The FWS Panama City Field Office has annually monitored one or more of the four Florida Panhandle rivers (Escambia, Yellow, Choctawhatchee, and Apalachicola) since 2003 (fiscal year annual reports USFWS 2003-2008). USGS researchers completed the first assessment of the Yellow River population in 2007 (Berg 2004, Berg et al. 2007).

Most subadult and adult Gulf sturgeon spend cool months (October or November through March or April) in estuarine areas, bays, or in the Gulf of Mexico near unvegetated sandy shorelines, shallow shoals, and other areas containing mostly sand with benthic prey items (such as barrier islands) at depths ranging from 1.5 m to 6 m deep (Odenkirk 1989; Foster 1993; Clugston et al. 1995; Parauka et al. 2001; Ross et al. 2001a; Fox et al. 2002; Harris et al. 2005; Craft et al. 2001; Rogillio et al. 2001). Gulf sturgeon will migrate along barrier islands and are often found in passes between islands or in deep holes near the passes (Ross et al. 2001a; Rogillio et al. 2001). Studies of subadult Gulf sturgeon (ages 4 to 7) in Choctawhatchee Bay found that 78 percent of tagged fish remained in the bay the entire winter, while 13 percent ventured into a connecting bay. Possibly the remaining 9 percent overwintered in the Gulf of Mexico; while, adult Gulf sturgeon were more likely to overwinter or spend extended periods of time in the Gulf of Mexico (DOI and DOC 2003, Fox and Hightower 1998; Fox et al. 2002). Subadults from the Suwannee River subpopulation remain in the mouth of the Suwannee River over winter while adults are known to migrate into the nearshore waters, where they remain for up to two months and then depart to

unknown feeding locations in the open Gulf of Mexico (Carr et al. 1996; Edwards et al. 2003). Sonictracking evidence suggests that Gulf sturgeon target and share certain wintering grounds. A summary of Gulf sturgeon wintering habitat is presented in Table 3.

|                |        | Estimated Subpopulation Size* |                            |
|----------------|--------|-------------------------------|----------------------------|
| River System   | States | (95% Confidence Interval)     | Source                     |
| Pascagoula     | MS     | 216 (124-429)                 | Ross et al. 2001b          |
| Pearl          | LA,    | 430 (323-605)                 | Rogillio et al. 2001       |
|                | MS     |                               |                            |
| Escambia       | AL, FL | 451 (338-656)                 | USFWS 2007                 |
| Yellow         | AL, FL | 1,036 (724-1348)              | Herrington and Kaeser 2013 |
| Choctawhatchee | AL, FL | 3,314**                       | Herrington and Kaeser 2013 |
| Apalachicola   | FL     | 1,292 (525-1,968)             | Herrington and Kaeser 2013 |
| Suwannee       | FL     | 14,000**                      | Sulak et al. 2009          |

 Table 2. Estimated size of known reproducing subpopulations of Gulf sturgeon

Estimates refer to numbers of individuals greater than a certain size, which varies between sources depending on sampling gear, and in some cases, to numbers of individuals that use a particular portion of the river (e.g., a summer holding area or one migratory pathway among several). Estimates are not necessarily comparable between researchers due to key differences in methods and assumptions. \*\* Confidence interval not reported.

| Subpopulation  | Wintering sites  | Source                 |
|----------------|--|------------------------|
| Pascagoula     | Barrier Islands, Mississippi Sound, Pascagoula Estuary | Ross et al. (2009)     |
| Pearl          | The Rigolets, Barrier Islands, Mississippi Sound       | Ross et al. (2009)     |
| Choctawhatchee | Choctawhatchee Bay, Escambia Bay, nearshore Gulf of    | Fox et al. (2002);     |
|                | Mexico, Santa Rosa Sound, Pensacola Bay                | Duncan et al. (2011)   |
| Escambia       | Pensacola Bay, Santa Rosa Sound, nearshore Gulf of     | Parauka et al. (2011); |
|                | Mexico   | Duncan et al. (2011)   |
| Yellow         | Pensacola Bay, Santa Rosa Sound, nearshore Gulf of     | Parauka et al. (2011); |
|                | Mexico   | Duncan et al. (2011)   |
| Apalachicola   | Apalachicola Bay, nearshore Gulf of Mexico, Saint      | Parauka et al. (2011); |
|                | Vincent Sound  | Sulak et al. (2009)    |
| Suwannee       | Suwannee Sound, nearshore Gulf of Mexico               | Sulak et al. (2009)    |

#### Table 3. Summary of known Gulf sturgeon wintering areas

# **Species Occurrence in Action Area**

While Gulf Sturgeon may occasionally be in the action area the project is not located in a Gulf sturgeon critical habitat unit.

### **Sea Turtles**

There are five species of sea turtles that are found within the Gulf of Mexico: green sea turtle, hawksbill sea turtle, loggerhead sea turtle, Kemp's ridley sea turtle, and leatherback sea turtle. All five species of sea turtles found in the Gulf of Mexico are listed under the ESA. The Gulf populations of green (breeding populations in Florida), hawksbill, Kemp's ridley, and leatherback sea turtles are listed as endangered. Loggerhead (northwest Atlantic distinct population segment) and green (except the Florida breeding population) sea turtles are listed as threatened.

**Green Sea Turtle** 

### Status of the Species and Critical Habitat

The green sea turtle was federally listed on July 28, 1978 (43 FR 32800). Breeding populations of the green turtle in Florida and along the Pacific Coast of Mexico are listed as endangered and all other populations are listed as threatened. The green sea turtle has a worldwide distribution in tropical and subtropical waters. Within the U.S., green turtles nest in small numbers in the U.S. Virgin Islands and Puerto Rico, and in larger numbers along the east coast of Florida, particularly in Brevard, Indian River, St. Lucie, Martin, Palm Beach, and Broward Counties (NMFS and USFWS 1991). Nesting has also been documented by the Florida Sea Turtle Nesting Beach Monitoring Program in Lec, Charlotte, Sarasota, Manatee, Franklin, Walton, and Escambia counties on Florida's west coast (FWC 2013a).

Critical habitat for the green sea turtle has been designated for the waters surrounding Culebra Island, Puerto Rico, and its outlying keys.

#### Life History

The green sea turtle grows to a maximum size of about three feet and a weight of 350 pounds. It has a heart-shaped shell, small head, and single-clawed flippers. The carapace is smooth and colored gray, green, brown and black. Hatchlings are black on top and white on the bottom (NMFS and FWS 1991). Hatchling green turtles eat a variety of plants and animals, but adults feed almost exclusively on seagrasses and marine algae. Green sea turtles are generally found in fairly shallow waters inside reefs, bays, and inlets except when they are migrating. The green turtle is attracted to lagoons and shoals with an abundance of marine grass and algae. Open beaches with a sloping platform and minimal disturbance are required for nesting. Green turtle nesting in Florida occurs from June through late September. Every two or three years, a female will return to the same nesting. Green sea turtles deposit from one to nine clutches within a nesting scason, but the overall average is about 3.3 nests. The interval between nesting events within a season varies around a mean of about 13 days (Hirth 1997). Mean clutch size varies widely among populations. Only occasionally do females produce clutches in successive years. Usually two or more years intervene between breeding seasons (NMFS and FWS 1991). Age at sexual maturity is believed to be 20 to 50 years (Hirth 1997).

#### **Population Dynamics**

The green sea turtle is a circum-global species found in tropical and sub-tropical waters. The worldwide distribution of green turtles has been described by Groombridge (1982). In the U.S., green turtles are found around the U.S. Virgin Islands and Puerto Rico, and in the continental U.S. from Texas to Massachusetts. Adult females migrate from foraging areas to mainland or island nesting beaches and may travel hundreds or thousands of kilometers each way. After emerging from the nest, hatchlings swim to offshore areas, where they are believed to live for several years, feeding close to the surface on a variety of pelagic plants and animals. Once the juveniles reach a certain age/size range, they leave the pelagic habitat and travel to nearshore foraging grounds. Once they move to these nearshore benthic habitats, adult green turtles are almost exclusively herbivores, feeding on sea grasses and algae. Areas that are known as important feeding areas for green turtles in Florida include: Indian River Lagoon, the Florida Keys, Florida Bay, Homosassa River, Crystal River and Cedar Key.

#### **Species Occurrence in Action Area**

Although nesting activity has been recorded in almost every coastal county in Florida, most green turtle nesting is concentrated along the southeast coast of Florida. Florida nest counts show that Green turtle nests have increased approximately one hundredfold since counts began in 1989, with 2013 counts more than twice the count from the next highest year. However, no green sea turtle nests have been observed in Bay County (2008-2012; FWC 2013b; FWC 2013d; Figure 3). Nesting near St. Andrew Bay occurs on beaches facing the Gulf as opposed to on shoreside areas in the inner bay similar to where the project is located.

Adult Green sea turtles are herbivorous, feeing primarily on seagrasses and algae (NMFS and FWS 1991). Preferred foraging habitat and food availability in the action area of St. Andrew Bay is limited and green sea turtles are not expected to use the area regularly.

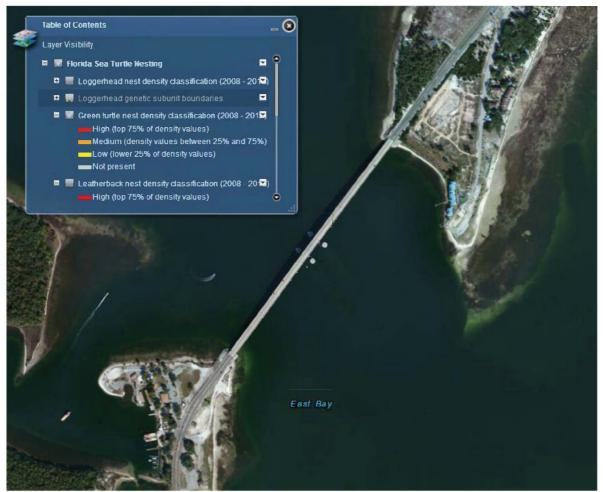


Figure 3. Map illustrating the observed nest density for Green sea turtles in the project area. No nesting has been observed (FWC 2013d).

## Loggerhead Sea Turtle

## Status of the Species and Critical Habitat

The loggerhead sea turtle was federally listed as a threatened species on July 28, 1978 (43 Federal Register [FR] 32800). On September 22, 2011, the listing was revised from a single global threatened species to a listing of nine Distinct Population Segments (DPS); four listed as threatened (Northwest Atlantic Ocean, South Atlantic Ocean, Southwest Indian Ocean, Southeast Indo-Pacific Ocean, and South Atlantic Ocean, South Pacific Ocean, and North Indian Ocean DPSs). Five recovery units have been identified in the Northwest Atlantic Ocean DPS based on genetic differences and a combination of geographic distribution of nesting densities, geographic separation, and geopolitical boundaries. Recovery units are individually necessary to conserve genetic robustness, demographic robustness, important life history stages, or some other feature necessary for long-term sustainability of the species.

13

The proposed project area is within the Northern Gulf of Mexico Recovery Unit, defined as loggerheads originating from nesting beaches from Franklin County on the northwest Gulf coast of Florida through Texas. Annual nest totals for this recovery unit averaged 906 nests from 1995-2007. Evaluation of long-term nesting trends for the Northern Gulf of Mexico Recovery Unit is difficult because of changed and expanded beach coverage in survey efforts. However, there are 12 years of Florida index nesting beach survey data for the Northern Gulf of Mexico Recovery Unit. A log-linear regression showed a significant declining trend of 4.7% annually (NMFS and USFWS 2008).

Estuarine waters such as large open sounds and the numerous embayments fringing the Gulf of Mexico comprise important inshore habitat (NMFS 2008). In addition to providing critically important habitat for juveniles, the neritic zone provides crucial foraging habitat, inter-nesting habitat, and migratory habitat for adult loggerheads in the western North Atlantic. However, habitat preferences of non-nesting adult loggerheads in the neritic zone differ from the juvenile stage during which they less frequently use enclosed, shallow water estuarine habitats with limited ocean access (NMFS 2013a).

In July 2013, the NMFS proposed (78 FR 43005) designation of 36 marine areas within the Northwest Atlantic Ocean DPS as critical habitat. Public comments on the proposed critical habitat areas are requested through November 2013. In addition, the U.S. Fish and Wildlife Service (USFWS) proposed terrestrial critical habitat (nesting beaches) in a separate rulemaking on March 25, 2013 (78 FR 18000). The Northern Gulf Recovery Unit in Florida includes proposed critical habitat units on Perdido Key in Escambia County and several areas in Gulf and Franklin Counties.

### Life History

The loggerhead occurs throughout the temperate and tropical regions of the Atlantic, Pacific, and Indian Oceans. The loggerhead sea turtle grows to an average weight of about 200 pounds and is characterized by a large head with blunt jaws. Adults and subadults have a reddish-brown carapace. Scales on the top of the head and top of the flippers are also reddish-brown with yellow on the borders. Hatchlings are brown to dark gray in color. The loggerhead feeds on mollusks, crustaceans, fish, and other marine animals. The loggerhead may be found hundreds of miles out to sea, as well as in inshore areas such as bays, lagoons, salt marshes, creeks, ship channels, and the mouths of large rivers. Coral reefs, rocky places, and ship wrecks are often used as feeding areas (NMFS 2013a).

Females nest during the night and normally lay approximately 110 eggs per nest. Eggs take approximately 50 to 65 days to hatch depending on the incubation temperature in the nest. The gender of hatchlings is determined by the incubation temperature in the nest. Hatchlings emerge, proceed to the surf, and continue swimming away from land for approximately 20 to 30 hours. As post-hatchlings, loggerheads are pelagic and are best known from neritic waters along the continental shelf. This neritic posthatchling stage is weeks or months long (Witherington 2002) and may be a transition to the oceanic stage that loggerheads enter as they grow and are carried within ocean currents (Bolten 2003). During pelagic existence, loggerhead turtles are often associated with floating sargassum rafts or debris, which collect in areas where surface waters converge (Magnuson et al. 1990).

Somewhere between 7-12 years old, oceanic juveniles migrate to nearshore coastal areas (neritic zone) and continue maturing until adulthood. Growth rates vary widely, and age to maturity in the wild has been estimated to vary from 12 to 30 years. During spring, adults migrate from foraging to breeding and nesting areas where mating often occurs. Females mate and then nest multiple times (one to seven times per season; average approximately four nests per season) at approximately 14-day intervals (Magnuson et al. 1990, Ernst et al. 1994). Typically, females will nest every other, or every third year. Within the Northwest Atlantic, the majority of nesting activity occurs from April through September, with a peak in June and July (Williams-Walls et al. 1983, Dodd 1988, Weishampel et al. 2006). Nesting occurs within

14

the Northwest Atlantic along the coasts of North America, Central America, northern South America, the Antilles, Bahamas, and Bermuda, but is concentrated in the southeastern U.S. and the Yucatán Peninsula in Mexico on open beaches or along narrow bays having suitable sand (Sternberg 1981, Ehrhart 1989, Ehrhart et al. 2003, NMFS and FWS 2008).

#### **Population Dynamics**

The loggerhead is commonly found throughout the North Atlantic including the Gulf of Mexico, the northern Caribbean, the Bahamas archipelago, and castward to West Africa, the western Mediterranean, and the west coast of Europe. Florida beaches are of worldwide importance to loggerhead sea turtles. Approximately 80 percent of the global loggerhead population nests either on Florida beaches or in Oman, a country on the Arabian Peninsula.

Florida accounts for more than 90 percent of U.S. loggerhead nesting. However, loggerheads nest from Texas to Virginia, with total estimated nesting in the U.S. fluctuating between 47,000 and 90,000 nests per year over the past decade (NMFS and FWS 2008). About 80 percent of loggerhead nesting in the southeast U.S. occurs in six Florida counties (Brevard, Indian River, St. Lucie, Martin, Palm Beach, and Broward Counties) ((NMFS and FWS 2008)). Adult loggerheads are known to make considerable migrations between foraging areas and nesting beaches (Schroeder et al. 2003, Foley et al. 2009). During non-nesting years, adult females from U.S. beaches are distributed in waters off the eastern U.S. and throughout the Gulf of Mexico, Bahamas, Greater Antilles, and Yucatán (NMFS and FWS 2008).

## **Species Occurrence in Action Area**

Nesting near St. Andrew Bay occurs on beaches facing the Gulf of Mexico. The number of loggerhead turtle nests surveyed from 2008 to 2012 in Bay County Florida ranged from a low of 76 nests in 2011 to a high of 143 nests in 2012 (FWC 2013c). Loggerhead turtle nesting habitat is not present in the project action area. Loggerhead sea turtle nests have not been observed in the project area (Figure 4; FWC 2013d).

The proposed project action area is within an inshore bay adjacent to small bayous (Pearl Bayou, Fred Bayou) that may provide foraging habitat for the loggerhead sea turtle. However, the area's reduced habitat productivity for common forage species due to impaired water quality and relatively frequent boat traffic (recreational and commercial) likely discourages its use by the Loggerhead sea turtle.

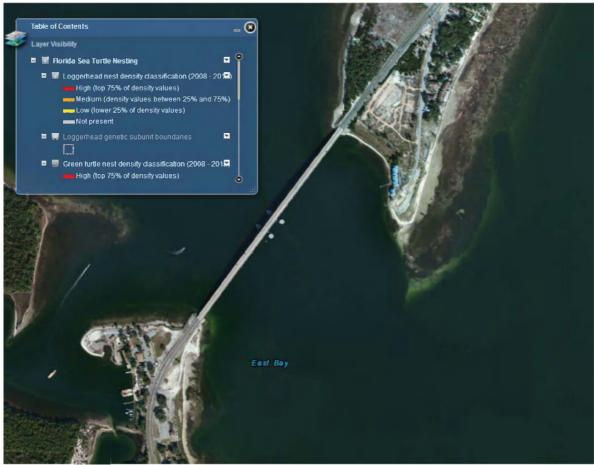


Figure 4. Map illustrating the observed nest density of loggerhead sea turtles in the project area. No nests have been observed at the project location.

# Hawksbill Sea Turtle

# Status of the Species and Critical Habitat

The hawksbill sea turtle was federally listed as an endangered species on June 2, 1970 (35 FR 8491). The hawksbill is found in tropical and subtropical seas of the Atlantic, Pacific, and Indian Oceans. The species is widely distributed in the Caribbean Sea and western Atlantic Ocean. On average, adult Hawksbill turtles weigh 100-150 pounds, but can grow as large as 200 pounds, and are between 25-35 inches in length The top scutes are often patterned with streaks of orange, red, or black. The head is elongated and tapers sharply to a point with a beak-like mouth (NMFS 2013b).

Within the continental U.S., hawksbill sea turtle nesting is rare and is restricted to the southeastern coast of Florida (Volusia through Miami-Dade Counties) and the Florida Keys (Monroe County) (Meylan 1992, Meylan et al. 1995); however, in sand, hawksbill tracks are difficult to differentiate from those of loggerheads and may not be recognized by surveyors. Therefore, surveys in Florida likely underestimate actual hawksbill nesting numbers (Meylan et al. 1995). In the U.S. Caribbean, hawksbill nesting occurs on beaches throughout Puerto Rico and the U.S. Virgin Islands (NMFS and FWS 1993). In Florida waters, hawksbills are observed on the reefs off Palm Beach, Broward, Miami-Dade, and Monroe

Counties. Most sightings involve post-hatchlings and juveniles. These small turtles are believed to originate from nesting beaches in Mexico.

Critical habitat for the hawksbill sea turtle has been designated for selected beaches and/or waters of Mona, Monito, Culebrita, and Culebra Islands, Puerto Rico.

## Life History

Hawksbills generally inhabit coastal reefs, bays, rocky areas, passes, estuaries and lagoons, in water depths of less than 70 feet. Similar to green sea turtles, hatchlings are believed to occupy the pelagic environment, taking shelter in Sargassum, floating algal mats, and drift lines of flotsam and jetsam. When they reach a carapace length of approximately 20 to 25 centimeters, hawksbill juveniles reenter coastal waters (NMFS 2013b). Coral reefs are widely recognized as the resident foraging habitat of juveniles, sub-adults, and adults. This habitat association is likely related to their diet of sponges, which need solid substrate for attachment. Hawksbills are omnivorous and prefer invertebrates, especially encrusting organisms, and will feed on plant material such as algae, seagrasses and mangroves (Carr 1952; Rebel 1974; Pritchard 1977; Musick 1979; Mortimer 1982). Hawksbills also occur around rocky outcrops and high energy shoals, which are also optimum sites for sponge growth (NMFS and USFWS 1993).

Hawksbills nest on average about 4.5 times per season at intervals of approximately 14 days (Corliss et al. 1989). In Florida and the U.S. Caribbean, clutch size is approximately 140 eggs, although several records exist of over 200 eggs per nest (NMFS and FWS 1993). On the basis of limited information, nesting migration intervals of two to three years appear to predominate. Hawksbills are recruited into the reef environment at about 14 inches in length and are believed to begin breeding about 30 years later. However, the time required to reach 14 inches in length is unknown and growth rates vary geographically. As a result, actual age at sexual maturity is unknown.

## **Population Dynamics**

There has been a global population decline of over 80% during the last three generations (105 years) (Meylan and Donnelly 1999). In the Western Atlantic, the largest hawksbill nesting population occurs in the Yucatan Peninsula of Mexico, where several thousand nests are recorded annually in the states of Campeche, Yucatan, and Quintana Roo (Garduño-Andrade et al. 1999). Important, but significantly smaller nesting aggregations, are documented elsewhere in the region in Puerto Rico, the U.S. Virgin Islands, Antigua, Barbados, Costa Rica, Cuba, and Jamaica (Meylan 1999). Estimates of the annual number of nests for each of these areas are on the order of hundreds to a few thousand. Nesting within the southeastern U.S. and U.S. Caribbean is restricted to Puerto Rico, the U.S. Virgin Islands, and, rarely, Florida (Eckert 1995, Meylan 1999). At the two principal nesting beaches in the U.S. Caribbean where long-term monitoring has been carried out, populations appear to be increasing (Mona Island, Puerto Rico) or stable (Buck Island Reef National Monument, St. Croix, USVI) (Meylan 1999).

### **Species Occurrence in Action Area**

From 2008 to 2012, the Florida Sea Turtle Nesting Beach Monitoring Program did not find Hawksbill turtles present at surveyed beach sites in the Florida panhandle (FWC 2013d; Figure 5). Given that Hawksbill sea turtles are primarily associated with reef environments, they are not likely to occur in the waters of northwest Florida and therefore the project action area.

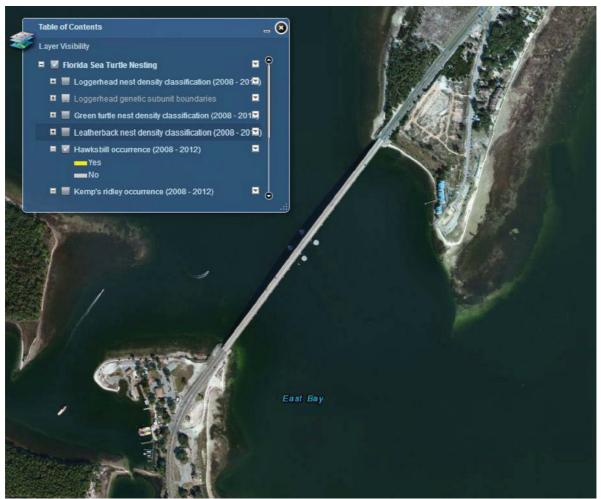


Figure 5. Map illustrating the occurrence of hawksbill nests in the project area, no nests have been observed.

# Leatherback Sea Turtle

## Status of the Species and Critical Habitat

The leatherback sea turtle was federally listed as an endangered species on June 2, 1970 (35 FR 8491). Leatherbacks have the widest distribution of the sea turtles with nonbreeding animals having been recorded as far north as the British Isles and the Maritime Provinces of Canada and as far south as Argentina and the Cape of Good Hope (Pritchard 1992). Excursions of foraging leatherbacks have been documented into higher-latitude, subpolar waters. They have evolved physiological and anatomical adaptations (Frair et al. 1972, Greer et al. 1973) that allow them to exploit waters far colder than any other sea turtle species.

Leatherbacks are the largest and deepest diving of all sea turtle species. Most adult leatherbacks average 6 feet in length and weigh from 500 to 1,500 pounds, but can reach up to 2,000 pounds. The carapace is distinguished by a leathery, oil-saturated connective tissue overlaying interlocking dermal bones. Hatchlings are dorsally mostly black and are covered with tiny scales. Jellyfish are the main staple of the leatherback diet, but they are also known to feed on other soft-bodied animals (NMFS 2013c).

18

18

Critical habitat has been designated for the Leatherback sea turtle in the U.S. Virgin Islands, Puerto Rico, and the U.S. West Coast (NMFS 2013c).

### Life History

Leatherbacks nest an average of five to seven times within a nesting season, with an observed maximum of 11 nests (NMFS and FWS 1992). The interval between nesting events within a season is about nine to 10 days. Clutch size averages 80 to 85 yolked eggs, with the addition of usually a few dozen smaller, yolkless eggs, mostly laid toward the end of the clutch (Pritchard 1992). Nesting migration intervals of two to three years were observed in leatherbacks nesting on the Sandy Point National Wildlife Refuge, St. Croix, U.S. Virgin Islands (McDonald et al. 1991). Leatherbacks are believed to reach sexual maturity in six to 10 years (Zug and Parham 1996).

Adult females require sandy nesting beaches backed with vegetation and sloped sufficiently so the distance to dry sand is limited. Their preferred beaches have proximity to deep water and generally rough seas. Leatherback turtle nesting grounds are distributed worldwide in the Atlantic, Pacific, and Indian Oceans on beaches in the tropics and sub-tropics. The Pacific Coast of Mexico historically supported the world's largest known concentration of nesting leatherbacks. The leatherback turtle regularly nests in the U.S. Caribbean in Puerto Rico and the U.S. Virgin Islands. With the exception of a few nests on the west coast, leatherbacks nest almost exclusively on the east coast of Florida. In fact, about 50 percent of leatherback nesting occurs in Palm Beach County. Leatherback nesting in Florida occurs from April through July (FWC 2013e).

### **Population Dynamics**

Leatherbacks have the widest range of any sea turtle, and possibly any reptile (Ernst et al. 1994). They can be found worldwide in tropical and temperate waters of the Atlantic, Pacific, and Indian Oceans. They appear to be one of the most migratory sea turtles and are well adapted for open ocean existence. Small numbers of leatherbacks travel as far north as British Columbia and Newfoundland, and as far south as the Cape of Good Hope, Tasmania, and Argentina. Leatherbacks can also be found along the Atlantic and Pacific Coasts of the continental U.S., and occur throughout the Gulf of Mexico. The most recent population size estimate for the North Atlantic alone is a range of 34,000 to 94,000 adult leatherbacks (TEWG 2007).

# **Species Occurrence in Action Area**

From 2008 to 2012, the Florida Sea Turtle Nesting Beach Monitoring Program did find 2 Leatherback sea turtle nests at surveyed beach sites in Bay County (FWC 2013e). However, no leatherback sea turtle nests have been observed at the project location (Figure 6; FWC 2013d) Given their preference for pelagic waters and migratory corridors in waters adjacent to nesting beaches, leatherback sea turtles are not likely to occur in the project action area.

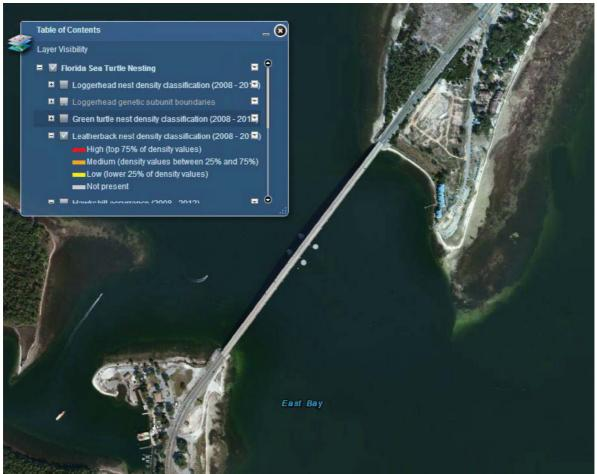


Figure 6. Map illustrating the observed nest density for leatherback sea turtles in the project area, no nests have been observed.

# Kemp's Ridley Sea Turtle

## Status of the Species and Critical Habitat

The Kemp's ridley sea turtle was federally listed as endangered on December 2, 1970 (35 FR 18320). The Kemp's ridley has the most geographically restricted distribution of any sea turtle species. The range of the Kemp's ridley includes the Gulf coasts of Mexico and the U.S. and the Atlantic coast of North America as far north as Nova Scotia and Newfoundland. Adult Kemp's ridleys, considered the smallest sea turtle in the world, weigh an average of 100 pounds with a carapace measuring between 24-28 inches in length. The almost circular carapace has a grayish green color while the plastron is pale yellowish to cream in color. The carapace is often as wide as it is long. Their diet consists mainly of swimming crabs, but may also include fish, jellyfish, and an array of mollusks.

The majority of nesting for the entire species occurs on the primary nesting beach at Rancho Nuevo, Mexico (Marquez-Millan 1994). Hatchlings, after leaving the nesting beach, are believed to become entrained in eddies within the Gulf of Mexico, where they are dispersed within the Gulf and Atlantic by oceanic surface currents until they reach about 7.9 inches in length, at which size they enter coastal shallow water habitats (Ogren 1989). Adult Kemp's ridleys are believed to spend most of their time in the

20

20

Gulf of Mexico, while juveniles and subadults also regularly occur along the eastern seaboard of the U.S. (USFWS and NMFS 1992). There have been rare instances when immature ridleys have been documented making transatlantic movements (USFWS and NMFS 1992).

No critical habitat has been designated for the Kemp's ridley sea turtle.

### Life History

Nesting occurs from April into July during which time the turtles appear off the Tamaulipas and Veracruz coasts of Mexico. Precipitated by strong winds, the females swarm to mass nesting emergences, known as "arribadas or arribazones," to nest during daylight hours. The period between Kemp's ridley arribadas averages approximately 25 days (Rostal et al. 1997), but the precise timing of the arribadas is highly variable and unpredictable (Bernardo and Plotkin 2007. Some females breed annually and nest an average of one to four times in a season at intervals of 10 to 28 days. Analysis by Rostal (2007) suggested that ridley females lay approximately 3.1 nests per nesting season. Interannual remigration rate for female ridleys is estimated to be approximately 1.8 (Rostal 2007) to 2.0 years (Marquez-Millan et al. 1989). Age at sexual maturity is believed to be between 10 to 17 years (Snover et al. 2007).

Adult Kemp's primarily occupy "neritic" habitats. Neritic zones typically contain muddy or sandy bottoms where prey can be found. Their diet consists mainly of swimming crabs, but may also include fish, jellyfish, and an array of mollusks. Depending on their breeding strategy, male Kemp's ridleys appear to occupy many different areas within the Gulf of Mexico. Some males migrate annually between feeding and breeding grounds, yet others may not migrate at all, mating with females opportunistically encountered. Female Kemp's have been tracked migrating to and from nesting beaches in Mexico. Females leave breeding and nesting areas and continue on to foraging zones ranging from the Yucatán Peninsula to southern Florida. Some females take up residence in specific foraging grounds for months at a time (NMFS 2013d).

### **Population Dynamics**

Most Kemp's ridleys nest on the coastal beaches of the Mexican states of Tamaulipas and Veracruz, although a small number of Kemp's ridleys nest consistently along the Texas coast (TEWG 1998). In addition, rare nesting events have been reported in Alabama, Florida, Georgia, South Carolina, and North Carolina. Historical information indicates that tens of thousands of ridleys nested near Rancho Nuevo, Mexico, during the late 1940s. The Kemp's ridley population experienced a devastating decline between the late 1940s and the mid-1980s.

The total number of nests per nesting season at Rancho Nuevo remained below 1,000 throughout the 1980s, but gradually began to increase in the 1990s. In 2009, 16,273 nests were documented along the 18.6 miles of coastline patrolled at Rancho Nuevo, and the total number of nests documented for all the monitored beaches in Mexico was 21,144 (USFWS 2009). In 2010, a total of 13,302 nests were documented in Mexico (USFWS 2010). In addition, 207 and 153 nests were recorded during 2009 and 2010, respectively, in the U.S., primarily in Texas.

### **Species Occurrence in Action Area**

Kemp's ridley nests were not found to be present along surveyed beaches near the proposed project areas from 2008 to 2012 by the Florida Sea Turtle Nesting Beach Monitoring Program (Figure 7; FWC 2013d). Because adult Kemp ridley sea turtles primarily occupy neritic zones, their use of shallow bay waters of the proposed project area is not anticipated. Additionally, the species has been found predominately in southern Florida.

21

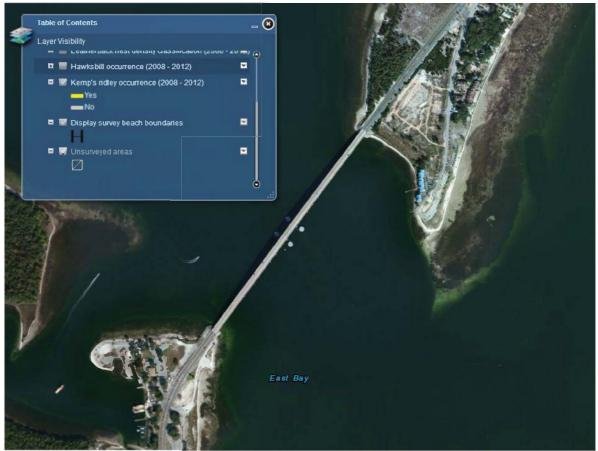


Figure 7. Map illustrating the observed occurrence of Kemp's ridley sea turtle nests in the project area, no nests have been observed.

# **Smalltooth Sawfish**

## Status of the Species and Critical Habitat

NMFS listed the U.S. distinct population segment (DPS) of Smalltooth sawfish as endangered on April 1, 2003 (68 FR 15674). Although once abundant, their world-wide decline resulted in the World Conservation Union (IUCN) adding all sawfish species as "Critically Endangered" on the IUCN Red List criteria and the U.S. government, in 1997, to propose protecting all sawfish species under the Convention on the International Trade in Endangered Species (CITES). The serious depletion of the U.S. population of Smalltooth sawfish was the basis for The Ocean Conservancy's 1999 petition to list the species as endangered under the ESA, and NMFS' decision to do so on April 1, 2003 (NMFS 2009b). In addition, the Smalltooth sawfish has been protected from harvest in Florida since 1992 (FWC 2014). The National Sawfish Encounter Database (NSED) was created during the listing process of the Smalltooth sawfish and since then has been collecting public sawfish encounter reports.

NMFS designated approximately 840,472 acres in two units of critical habitat occupied by the U.S. Distinct Population Segment (DPS) of Smalltooth sawfish at the time of its listing. The two units determined for critical habitat designations are: the Charlotte Harbor Estuary Unit, which comprises approximately 221,459 acres of habitat; and the Ten Thousand Islands/Everglades Unit, which comprises approximately 619,013 acres of habitat. The two units are located along the southwestern coast of Florida

between Charlotte Harbor and Florida Bay. The units encompass portions of Charlotte, Lee, Collier, Monroe, and Miami-Dade Counties. These specific areas contain red mangroves and shallow euryhaline habitats characterized by water depths between the Mean High Water line and 3 ft (0.9 m) measured at Mean Lower Low Water line. These physical and biological features were found to be essential to the conservation of this species and may require special management considerations or protection (NMFS 2009b). No unoccupied areas are included in the final designation of critical habitat (NMFS 2009b).

Section 4(f) of the ESA directs NMFS and FWS to develop and implement recovery plans that promote conservation for species under their jurisdiction. NMFS determined that a recovery plan would promote conservation of the Smalltooth sawfish and assembled the Smalltooth Sawfish Recovery Team, consisting of scientists and management experts, to develop a recovery plan. The final recovery plan was published in 2009 (NMFS, 2009a) and designated fourteen recovery regions throughout the historic range to ensure that conservation efforts would be geographically dispersed. The recovery regions took into account biogeographic boundaries and information about the historic and current distribution of Smalltooth sawfish. Both the east and west coast of peninsular Florida have been historic cores of abundance and contained the most important juvenile habitat for the Smalltooth sawfish; therefore, there are eight of the 14 recovery regions, along the Gulf and Atlantic coasts of Florida.

## Life History

The Smalltooth sawfish is one of seven sawfish species. Adult sawfish are encountered in various habitat types (mangrove, reef, seagrass, and coral), in varying salinity regimes and temperatures, and at various water depths. Adults are believed to feed on a variety of fish species and crustaceans (NMFS 2009a). Reports of sawfish feeding habits suggest they subsist chiefly on small schooling fish, such as mullets and clupeids. They are also reported to feed on crustaceans and other bottom-dwelling organisms. Observations of sawfish feeding behavior indicate that they attack fish by slashing sideways through schools, and often impale the fish on their rostral (saw) teeth (Breder 1952). The fish are subsequently scraped off the teeth by rubbing them on the bottom and then ingested whole (NMFS 2009b).

Sawfish are related to sharks and share similar life history characteristics. They are long-lived, slow growing, slow to mature, and bear few young (NMFS 2009a). These traits make all sawfish extremely vulnerable to overfishing and slow to recover from depletion (NMFS 2009a). Smalltooth sawfish can grow very large, up to 18 feet (5.5 meters) long and 700 pounds (315 kilograms) (FWC 2014). Simpfendorfer (2000) estimated age at maturity between 10 and 20 years and a maximum age of 30 to 60 years. Unpublished data from Mote Marine Laboratory (MML) and NMFS indicate male Smalltooth sawfish do not reach maturity until they reach 133 in (340 cm).

Juvenile Smalltooth sawfish generally inhabit the shallow coastal waters of bays, banks, estuaries, and river mouths, particularly shallow mud banks and mangrove habitats. Most encounters of both very small and small juveniles have been within 1,641 ft (500 m) of shore (Simpfendorfer, 2006). Simpfendorfer (2001) concludes that shallow coastal waters represent key habitat for the species and in particular that waters less than 3.3 ft (1 m) may be very important as nursery areas. Juveniles will also travel many miles up rivers if freshwater inflow is reduced. Sawfish use some portions of their nurseries, called hotspots, for months at a time, and researchers have observed movement between hotspots when environmental conditions such as changes in river flow cause them to relocate within the nursery. Larger animals [males > 106in (>270 cm) and females > 142 in (>330 cm)] can be found in the same habitat, but are also found offshore at depths up to at least 122 meters (NMFS 2009a). The encounter data suggest that adult sawfish occur from shallow coastal waters to deeper shelf waters. Poulakis and Seitz (2004) observed that nearly half of the encounters with adult-sized sawfish in Florida Bay and the Florida Keys occurred in depths from 200 to 400 ft (70 to 122 m) (NMFS 2009b).

Biologists know little about the species' reproductive cycle, but preliminary data indicates that females reproduce every other year and return to the same nurseries to give birth. Smalltooth sawfish have internal fertilization, and embryos grow inside the mother until they are born alive. Biologists don't know the length of the Smalltooth sawfish's gestation period, but the Largetooth sawfish (*Pristis pristis*) has a gestation period of approximately five months. Smalltooth sawfish in Florida waters give birth primarily in April and May. Females can give birth to up to 20 young measuring 2 to 2.7 feet (0.6 to 0.8 meters) long. Prior to birth, the calcified teeth on the rostrum (saw) are covered in tissue to prevent injury to the mother. The tissue covering the teeth completely disappears about two weeks after birth so the young sawfish can feed effectively and defend themselves (FWC 2014).

### **Population Dynamics**

The Smalltooth sawfish has been reported from Brazil through the Caribbean and Central America, the Gulf of Mexico, the Atlantic coast of the U.S. and Bermuda (Bigelow and Schroeder 1953). Smalltooth sawfish were once prevalent throughout Florida and commonly encountered from Texas to North Carolina. Currently, Smalltooth sawfish can only be found with any regularity in south Florida between the Caloosahatchee River and the Florida Keys. Based on the contraction in range and anecdotal data, it is likely that the population is currently at a level less than 5% of its size at the time of European settlement (NMFS 2009a).

The U.S. region that has always harbored the largest numbers of Smalltooth sawfish lies in south and southwest Florida from Charlotte Harbor through the Dry Tortugas. Smalltooth sawfish also occur on the west coast of Florida north of Charlotte Harbor, but historically appear to never have been as common in this region as in the east coast lagoons and south Florida. Records of Smalltooth sawfish in the Florida Panhandle exhibit a seasonal pattern of occurrence with more than two-thirds of the records from April through August (NMFS 2009b). This pattern is consistent with research that indicates that water temperatures no lower than 16-18 °C and the availability of appropriate coastal habitat serve as the major environmental constraints limiting the northern movements of Smalltooth sawfish in the western North Atlantic. Most specimens captured along the Atlantic coast north of Florida have also been large (> 9 ft or 3 m) adults and likely represent seasonal migrators, wanderers, or colonizers from a core population(s) to the south rather than being members of a continuous, even-density population (Bigelow and Schroeder 1953, NMFS 2009a).

The primary reason for the decline of the Smalltooth sawfish population has been bycatch in various commercial and recreational fisheries, with habitat loss and degradation a secondary reason for the decline. Other threats to the species include entanglement in marine debris, injury from saw removal, pollution, and disturbance of natural behavior by divers and other marine activities. Life history characteristics are a limiting factor for the species' ability to recover. Smalltooth sawfish habitat has been degraded or modified throughout the southeastern U.S. from agriculture, urban development, commercial activities, channel dredging, boating activities, and the diversion of freshwater runoff. While the degradation and modification of habitat is not likely the primary reason for the decline of smalltooth sawfish abundance and their contracted distribution, it has likely been a contributing factor and almost certainly hampers the species' recovery (NMFS 2010). Sawfish are slow growing, late maturing, and produce small numbers of young; hence, recovery will take decades, even if all threats are effectively eliminated.

#### **Species Occurrence in Action Area**

Encounter data and research efforts indicate a resident, reproducing population of Smalltooth sawfish exists only in southwest Florida (Simpfendorfer and Wiley, 2005). Most specimens captured in other areas of the Florida coast were large adults (greater than 10 ft or 3 m) captured in spring and summer. These captures are thought to represent migrants, wanderers, or colonizers from a core or resident

population(s) to the south rather than being resident members of a continuous, even-density population (Bigelow and Schroeder, 1953).

The spatial distribution of Smalltooth sawfish encounters within Florida has varied annually. Encounter data indicates that there have been three distribution groups of juvenile Smalltooth sawfish in Florida; the first group consisted of scattered individual encounters with no indication of repeat or multiple use of an area. This group was found in areas north of Charlotte Harbor, in the panhandle of Florida, and along the east coast of Florida (Norton et al. 2012). The northernmost encounter on the west coast occurred in 2005 near Pensacola (30.3° N). Most encounters reported from the Panhandle between 2001 and 2006 were associated with sandy beaches or in deeper water (NMFS 2009a). These types of areas are not consistent with the characteristics of the proposed project location.

# **Environmental Baseline**

## St Andrew Bay System Environmental Baseline

#### **Geology and Substrates**

The project area lies within the geological division known as the West Florida Coast Strip that extends from the mouth of the Ochlockonee River west to the Mississippi River. This strip consists primarily of coastal islands and narrow peninsulas along the coast. East Bay is an attached embayment to St. Andrews Bay and is a protected shallow embayment generally less than 49 feet (15 meters). Though land based construction would be confined to the immediate shoreline, soils at the project site are classified as Arents, 0 to 5 percent slopes. The Soil Survey for Bay County identifies the estuarine waters of the project area as "East Bay" and no soils data is provided (USDA, 1984). A study at Tyndall Air Force Base indicates that sediments in East Bay range from fine sands to silts (NOAA, 1997).

#### Hydrology and Water Quality

St. Andrews Bay is the receiving waterbody for the largest drainage basin in Bay County. The area drained is from the Apalachicola River west to the Choctawhatchee River (FDEP 1991). There are nine major streams that flow into St. Andrews Bay. St. Andrews Bay is central in the St. Andrews Bay system. The bay opens directly to the Gulf of Mexico through East and West Passes. Connecting embayments include North, West, and East Bays, as well as Grand Lagoon and St. Andrews Sound. Tides in the estuary are typically diurnal with a mean range of 1.6 feet, with a longer ebb flow than flood flow (Murphy and Valle-Levinson, 2008).

The Clean Water Act requires that the surface waters of each state be classified according to designated uses. Florida has six classes with associated designated uses, which are arranged in order of degree of protection required. According to Rule 62-302.400, Florida Administrative Code, East Bay is designated as Class II waters. Therefore, standards to meet the following uses apply to the project area: Shellfish Propagation or Harvesting.

### Living Coastal and Marine Resources

The project is on a peninsula with small strips of sandy beach and a parking lot. To the West, the 4-lane State route 98 bridge crosses East Bay. To the landward side, the area is residential with landscaped yards with some open and wooded lots interspersed. The site is situated on East Bay, a connected embayment to St. Andrews Bay, and consists of open estuarine waters. Nearly 20,000 acres of seagrasses extend through St. Andrews Bay and St. Josephs Bay to the southeast, the most extensive and diverse seagrass habitat in the Florida Panhandle (NWFWMD n.d.). At the project site, there is a large area of continuous seagrass habitat to the east of the peninsula while a narrow strip of discontinuous seagrass exists along the southwest and west side of the peninsula (Figure 8).

Seagrasses, or submerged aquatic vegetation (SAV), are rooted vascular plants that grow in fresh, brackish, and brackish, and saltwater in areas dominated by soft substrates such as sand or mud. Marine species of seagrasses, grow in the littoral (intertidal) and sublittoral (subtidal) zones of oceans. Freshwater and brackish seagrass species are important components of estuary systems and inland waters. In the northern Gulf of Mexico six species of seagrasses are common (Table 1).



Figure 8. Map illustrating the seagrass present near the project area.

| Species Common Name | Scientific Name       |
|---------------------|-----------------------|
| Manatee grass       | Syringodium filiforme |
| Shoal grass         | Halodule wrightii     |
| Turtle grass        | Thalassia testudinum  |
| Widgeon grass       | Ruppia maritima       |
| Paddle grass        | Halophila decipiens   |
| Star grass          | Halophila engelmannii |

| Table 1. | <b>Common seagrass</b> | species of the | Gulf of Mexico  |
|----------|------------------------|----------------|-----------------|
| THOIC TO | Common Sengrass        | species of the | Oun of the lite |

The presence and productivity of seagrasses in nearshore environments largely depends upon light availability. Although seagrasses have been recorded at 230-foot depths in clear waters, they are more generally restricted to shallow ocean or estuarine waters due to the rapid decline of light with depth. In addition to the availability of light, a number of other factors also affect seagrasses. These include water temperature, salinity, sediment and water nutrient content, wave fetch (length of open water over which the wind can blow unimpeded), turbidity, and water depth (FWS 1999a; Koch 2001; Merino et al. 2005).

Seagrasses, as well as freshwater and brackish SAV, provide essential food, shelter, and nursery habitats for commercial- and recreational-fishery species and for the many other organisms such as shrimp that

live and feed in seagrass beds or shallow marshes. In addition, seagrass beds can serve as Essential Fish Habitat (EFH) for federally managed species. A single acre of seagrass can produce more than 10 tons of leaves per year and can support as many as 40,000 fish and 50,000,000 invertebrates (Dawes et al. 2004). More than 70 percent of recreationally and commercially important fish and invertebrates in the Gulf of Mexico spend some portion of their lives in seagrass systems. Besides offering habitat, food, and shelter for many species, seagrasses filter contaminants and sediments, improve water quality, produce and export organic matter, dampen wave energy and currents, and improve the overall ecosystem through landscape-level biodiversity (Dawes et al. 2004).

Estuaries are extremely diverse and complex systems and provide spawning, nursery, and forage grounds for many species of fish and invertebrates. Within East Bay resident fish species include species such as bay anchovy, code goby, sheepshead minnow, silversides, and silver perch (NOAA 1997). Other transient species include Atlantic croaker, blue runner, bluefish, Gulf flounder, Gulf Menhaden, pinfish, red drum, Spanish mackerel, spotted seatrout, striped mullet (FL DNR 1991; NOAA 1997). Some of the invertebrates found within the bay include bay scallop, bay squid, blue crab, brown shrimp, eastern oyster, grass shrimp, and pink shrimp, as well as various species of marine worms and amphipods etc. (FL DNR 1991; NOAA 1997). Within the bay "hard" habitats such as piers, docks, seawalls, and rock jetties also contain tropical species such as cocoa damsels, angelfishes, parrotfishes, spadefishes, and butterfly fishes. Wrasses, groupers, and snappers are also found along these hard substrates (FL DNR 1991).

# **Other Consultations in Action Area to Date**

At this time, no additional consultations in the action area have been identified.

# **Effect of the Proposed Action**

## **Gulf Sturgeon**

The proposed action was evaluated for impacts to Gulf sturgeon and their critical habitat. Gulf sturgeon mortality may occur from certain in-water activities including boat traffic associated with the placement of the pier's pilings and associated construction activity. Mortality due to boat collisions is rare, but can occur especially in shallow waters. However, Gulf sturgeon are mobile and will likely avoid any in-water project work area as a result of noise and activity. To avoid potential impacts to migrating Gulf sturgeon, the proposed construction activities may be scheduled to avoid the months of the years in which Gulf sturgeon are more likely to use estuarine areas and in-water construction guidelines from the *Sea turtle and Smalltooth Sawfish Construction Conditions* (NOAA, 2006 – See Appendix B) will be adhered to during in-water activity periods. As a result of the limited expected potential for project activity interaction with Gulf sturgeon and incorporation of the guidelines for in-water work, impacts to Gulf sturgeon are not likely be detectable or measurable so would be insignificant.

## **Critical Habitat**

The project is not located within a Gulf sturgeon critical habitat unit.

# **Sea Turtles**

The proposed action was evaluated for impacts to 5 threatened or endangered sea turtles and their critical habitat (Green, Loggerhead, Hawksbill, Leatherback, and Kemp's Ridley). The proposed project action area does not contain suitable nesting habitat for sea turtles; therefore no effects are anticipated to nesting

sea turtles. However, in-water impacts to sea turtles using the proposed action area could occur. Based on nesting surveys, it is unlikely that Hawksbill, Green, or Kemp's Ridley sea turtles will occur within the project action area (see discussion above). Nesting surveys indicate minimal use of beaches on the Gulf of Mexico near the project area and foraging habitat within the project area is limited for the Loggerhead and Leatherback sea turtles; therefore, their occurrence within the project action area is likely to be rare.

Sea turtle mortality may occur from certain in-water activities including boat traffic. Mortality due to boat collisions is rare, but can occur especially in shallow waters. Potential impacts from operation of boats and barges associated with the fishing pier construction may be avoided by requiring compliance during all in-water activities with the *Sea turtle and Smalltooth Sawfish Construction Conditions* (NOAA, 2006).

Sea turtles are mobile and will likely avoid the area due to project activity and noise. Project components would be constructed close to the shoreline and are therefore not expected to impede sea turtle migratory routes. In summary, impacts to these species, if any, would be short-term and minor. If any sea turtles are found to be present in the immediate project area during restoration activities, construction would be halted until species moves away from project area. The *Sea Turtle and Smalltooth Sawfish Construction Conditions* (NOAA, 2006 – Appendix B) also include construction personnel education, use of "no wake/idle" speeds in proper locations, adhering to protection guidelines when a sea turtle is within 100 yards or activities, and reporting turtle injuries will be utilized to prevent and minimize impacts to sea turtles. As a result, of the consideration of the possible presence of sea turtles along with the limited scope of in-water work and adherence to relevant construction guidelines, adverse effects to sea turtles due to the proposed project are not likely to be detectable or measurable so would be insignificant.

### **Critical Habitat**

The project is not located within any sea turtle critical habitat areas.

## **Smalltooth Sawfish**

Encounter data indicate a resident population of Smalltooth sawfish exists only in southwest Florida (Simpfendorfer and Wiley, 2005). Only scattered individual encounters of species have occurred in areas north of Charlotte Harbor (Norton et al. 2012). In addition, most of the encounters reported from the Panhandle between 2001 and 2006 were associated with sandy beaches or in deeper water (NMFS 2009). Due to the lack of suitable habitat at the proposed location and extremely rare occurrence of Smalltooth sawfish in the project area, exposure to the proposed project is unlikely. In addition, adverse effects due to the proposed project are not likely to be detectable or measurable due to the proposed implementation of NMFS's *Sea Turtle and Smalltooth Sawfish Construction Conditions* (NOAA, 2006). In addition, Smalltooth sawfish are mobile and will likely avoid any in-water project work area as a result of noise and activity. Therefore, effects to Smalltooth sawfish due to the proposed project would be insignificant.

# **Conservation Measures**

Project components may be constructed in the months of May-October to avoid Gulf sturgeon interriverine migration movements, although the need for this timing restriction seems minimized given the project's location outside of a critical habitat area for the species and its location adjacent to a boat ramp and the nearby Intracoastal waterway. In addition, the implementation of the *Sea turtle and Smalltooth Sawfish Construction Conditions* (NOAA, 2006) (Appendix B) and the *Standard Manatee Conditions for In-water Work* (FWC, 2011) (Appendix C) will be implemented to minimize risks to the evaluated species.

# **Determination of Effect**

Based upon the findings of this BA, the proposed action "may affect, but is not likely to adversely affect" the following species under the purview of the NOAA Fisheries:

- Gulf Sturgeon The restoration operations associated with this project may affect, but not likely to adversely affect and will not jeopardize the continued existence of the species.
- Gulf Sturgeon Critical Habitat The project footprint does not fall within a Gulf sturgeon critical habitat unit.
- Green Sea Turtle The restoration operations associated with this project may affect, but not likely to adversely affect and will not jeopardize the continued existence of the species.
- Loggerhead Sea Turtle The restoration operations associated with this project may affect, but not likely to adversely affect and will not jeopardize the continued existence of the species.
- Hawksbill Sea Turtle The restoration operations associated with this project may affect, but not likely to adversely affect and will not jeopardize the continued existence of the species.
- Leatherback Sea Turtle The restoration operations associated with this project may affect, but not likely to adversely affect and will not jeopardize the continued existence of the species.
- Kemp's Ridley Sea Turtle The restoration operations associated with this project may affect, but not likely to adversely affect and will not jeopardize the continued existence of the species.
- Smalltooth Sawfish The restoration operations associated with this project may affect, but not likely to adversely affect and will not jeopardize the continued existence of the species.

# References

Abele, L.G. and Kim, W. 1986. An Illustrated Guide to the Marine Decapod Crustaceans of Florida, Part 2. Department of Biological Sciences, Florida State University, Tallahassee, FL.

Barrett, P. 2013. Personal communication between Pearce Barrett, Florida Department of Environmental Protection, and Spence Smith, the Louis Berger Group. September 23, 2013.

Berg, James Joseph 2004. Population Assessment of the Gulf of Mexico Sturgeon in the Yellow River, Florida. A thesis presented to the Graduate School of the University of Florida in partial fulfillment of the requirements for the degree of Master of Science. 77p.

Berg, J.J., M.S. Allen, and K.J. Sulak. 2007. Population Assessment of the Gulf of Mexico Sturgeon in the Yellow River, Florida. American Fisheries Society Symposium 56:365-379.

Bernardo, J. and P.T. Plotkin. 2007. An evolutionary perspective on the arribada phenomenon and reproductive behavior polymorphism of olive ridley sea turtles (Lepidochelys olivacea). Pages 59-87 in Plotkin, P.T. (editor). Biology and Conservation of Ridley Sea Turtles. John Hopkins University Press, Baltimore, Maryland.

Bigelow, H.B. and W.C. Schroeder. 1953. Fishes of the Western North Atlantic, Part 2. Sawfishes, Guitarfishes, Skates, Rays, and Chimaeroids. pp. 1–514. Mem. Sears Found. Mar. Res., Yale University, New Haven, CT, 514 pp.

Bolten, A.B. 2003. Active Swimmers - Passive Drifters: The Oceanic Juvenile Stage of Loggerheads in the Atlantic System. Pages 63-78 in Bolten, A.B. and B.E. Witherington (editors). Loggerhead Sea Turtles. Smithsonian Books, Washington D.C.

Boschung, H (ed.). 1976. Endangered and threatened plants and animals of Alabama. Bulletin Alabama Museum of Natural History. Number 2. University of Alabama. Page 57.

Breder, C.M. 1952. On the utility of the saw of the sawfish. Copeia 1952(2):90-91.

Carr, A.F. 1952. Handbook of turtles: the turtles of the United States, Canada and Baja California. Comstock Publ. Assoc., Cornell University Press, Ithaca, NY.

Carr, A. 1983. All the way down upon the Suwannee River. Audubon Magazine. p. 80-101.

Carr, S.H, F. Tatman, and F.A. Chapman. 1996. Observations on the natural history of the Gulf of Mexico sturgeon (Acipenser oxyrinchus desotoi, Vladykov 1955) in the Suwannee River, southeastern United States. Ecology of Freshwater Fisheries 5:169-174.

Clugston, J.P., A.M. Foster, and S.H. Carr. 1995. Gulf sturgeon, Acipenser oxyrhynchus desotoi, in the SuwanneeRiver, Florida, USA. Proc. Of International Symposium on Sturgeons. Moscow, Russia. Editors: A.D. Gershanovich and T.I.J. Smith. Sept. 6-11, 1993. 370 pp.

Corliss, L.A., J.I. Richardson, C. Ryder, and R. Bell. 1989. The hawksbills of Jumby Bay, Antigua, West Indies. Pages 33-35 in Eckert, S.A., K.L. Eckert, and T.H. Richardson (compilers). Proceedings of the Ninth Annual Workshop on Sea Turtle Conservation and Biology. NOAA Technical Memorandum NMFS-SEFC-232.

Craft, N. M., Russell, B., and Travis, S., 2001, Identification of Gulf sturgeon spawning habitats and migratory patterns in the Yellow and Escambia River systems: Final Report to the Florida Marine Research Institute, Fish and Wildlife Conservation Commission, 19 p.

Department of Interior, Fish and Wildlife Service and Department of Commerce, NOAA 2003. Endangered and Threatened Wildlife and Plants; Designation of Critical Habitat for the Gulf Sturgeon; Final Rule. 50 CFR Part 226: 13370-13495. Federal Register Vol. 68, No. 53, Wednesday, March 19, 2003.

Dawes C.J., R.C. Phillips, and G. Morrison. 2004. Seagrass Communities of the Gulf Coast of Florida: Status and Ecology. Florida Fish and Wildlife Conservation Commission Fish and Wildlife Research Institute and the Tampa Bay Estuary Program. St. Petersburg, FL. iv + 74 pp.

Dodd, C.K., Jr. 1988. Synopsis of the biological data on the loggerhead sea turtle Caretta caretta (Linnaeus 1758). U.S. Fish and Wildlife Service, Biological Report 88(14).

Duncan, M.S., B.M. Wrege, F.M. Parauka, and J.J. Isely. 2011. Seasonal distribution of Gulf of Mexico sturgeon in the Pensacola Bay System, Florida. Journal of Applied Ichthyology 27(2011):316-321.

Eckert, K. L. 1995. Hawksbill sea turtle (Eretmochelys imbricata). National Marine Fisheries Service and U.S. Fish and Wildlife Service Status Reviews for Sea Turtles Listed under the Endangered Species Act of 1973. Silver Spring, Maryland: National Marine Fisheries Service, pp. 76-108.

Edwards, R.E., K.J. Sulak, M.T. Randall, and C.B. Grimes. 2003. Movements of Gulf sturgeon (Acipenser oxyrinchus desotoi) in nearshore habitat as determined by acoustic telemetry. Gulf of Mexico Science 21(1):59-70.

Ehrhart, L.M. 1989. Status report of the loggerhead turtle. Pages 122-139 in Ogren, L., F. Berry, K. Bjorndal, H. Kumpf, R. Mast, G. Medina, H. Reichart, and R. Witham (editors). Proceedings of the Second Western Atlantic Turtle Symposium. NOAA Technical Memorandum NMFS-SEFC-226.

Ehrhart, L.M., D.A. Bagley, and W.E. Redfoot. 2003. Loggerhead turtles in the Atlantic Ocean: geographic distribution, abundance, and population status. Pages 157-174 in Bolten, A.B. and B.E. itherington (editors). Loggerhead Sea Turtles. Smithsonian Books, Washington D.C.

Ernst, C. H., R. W. Barbour, & J. E. Lovich. 1994. Turtles of the United States and Canada. Smithsonian Institution Press: Washington, D. C. 578 pp.

Federal Register. 2003. 68 Federal Register 13369-13418; Department of the Interior, Fish and Wildlife Service, 50 CFR (Code of Federal Regulations) Part 17; Department of Commerce, National Oceanic and Atmospheric Administration, 50 CFR Part 226. *Endangered and Threatened Wildlife and Plants, Designation of Critical Habitat for the Gulf Sturgeon, Final Rule*. March 19, 2003.

Florida Department of Natural Resources (FDNR). 1991. St. Andrews State Park Aquatic Preserve Management Plan.

Florida Fish and Wildlife Conservation Commission (FWC), 2011. Standard Manatee Conditions for Inwater Work.

Florida Fish and Wildlife Conservation Commission (FWC) 2013a. 2012 Statewide Nesting Totals. <u>http://www.myfwc.com/research/wildlife/sea-turtles/nesting/statewide/</u> accessed on 11/12/2013.

Florida Fish and Wildlife Conservation Commission (FWC) 2013b. Statewide Nesting Beach Survey Program Green Turtle Nesting Data, 2008-2012. http://www.mvfwc.com/media/2078426/GreenTurtleNestingData.pdf. Accessed 11/12/2013.

Florida Fish and Wildlife Conservation Commission (FWC) 2013c. Statewide Nesting Beach Survey Program Loggerhead Nesting Data, 2008-2012. http://www.mvfwc.com/media/2078432/LoggerheadNestingData.pdf. Accessed 11/12/2013.

Florida Fish and Wildlife Conservation Commission (FWC) 2013d. Florida Sea Turtle Nesting Beach Monitoring Program, Interactive Atlas: <u>http://ocean.floridamarine.org/SeaTurtle/nesting/FlexViewer/</u>. Accessed 11/12/2013.

Florida Fish and Wildlife Conservation Commission (FWC) 2013e. Leatherback nesting in Florida. http://www.myfwc.com/research/wildlife/sea-turtles/nesting/leatherback/. Accessed 11/12/2013. Florida Fish and Wildlife Conservation Commission (FWC) 2013f. Statewide Nesting Beach Survey Program Leatherback Nesting Data, 2008-2012. http://www.mvfwc.com/media/2078429/LeatherbackNestingData.pdf. Accessed 11/12/2013.

Florida Fish and Wildlife Conservation Commission (FWC) 2013g. Trends in Nesting by Florida Loggerheads. <u>http://myfwc.com/research/wildlife/sea-turtles/nesting/loggerhead-trends/</u>. Accessed 11/12/2013.

Florida Fish and Wildlife Conservation Commission (FWC) 2014. General Information on Smalltooth Sawfish. <u>http://mvfwc.com/research/saltwater/fish/sawfish/general-information/</u>. Accessed 1/14/2014.

Foley, A., B. Schroeder, and S. MacPherson. 2008. Post-nesting migrations and resident areas of Florida loggerheads. Pages 75-76 in Kalb, H., A. Rohde, K. Gayheart, and K. Shanker (compilers). Proceedings of the Twenty-fifth Annual Symposium on Sea Turtle Biology and Conservation. NOAA Technical Memorandum NMFS-SEFSC-582.

Foster, A.M. 1993. Movement of Gulf sturgeon, Acipenser oxyrinchus desotoi in the Suwannee River, Florida. Master Thesis, University of Florida, Gainesville, FL. 131 pp.

Foster, A. M., and Clugston, J. P, 1997, Seasonal migration of Gulf sturgeon in the Suwannee River, Florida: American Fisheries Society Transactions, v. 126, p. 302-308.

Fox, D.A., J.E. Hightower, and F.M. Parauka. 2002. Estuarine and nearshore marine habitat use by Gulf sturgeon from the Choctawhatchee River system, Florida., Pages 111-126 in W. Van Winkle, P.J. Anders, D.H. Secor, and D.A. Dixon, editors, Biology, protection, and management of North American sturgeon. American Fisheries Society, Symposium 28, Bethesda, Maryland.

Fox, D. A., Hightower, J. E., and Parauka, F. M, 2000, Gulf sturgeon spawning migration and habitat in the Choctawhatchee River System, Alabama-Florida: American Fisheries Society Transactions, v. 129, p. 811-826.

Fox, D. A., Hightower, J. E., and Parauka, F. M., 2002, Estuarine and nearshore marine habitat use by Gulf sturgeon from the Choctawhatchee River system, Florida: American Fisheries Society Symposium, v. 28, p. 111-126.

Frair, W., R.G. Ackerman, and N. Mrosovsky. 1972. Body temperature of Dermochelys coriacea: warm water turtle from cold water. Science 177:791-793.

Greer, A.E., J.D. Lazell, Jr., and R.M. Wright. 1973. Anatomical evidence for counter-current heat exchanger in the leatherback turtle (Dermochelys coriacea). Nature 244:181

Groombridge, B., 1982. The IUCN Amphibia-Reptilia red data book, part I. Testudines, Crocodylia, Rhynchocephalia. IUCN; Gland, Switzerland.

Harris, J.E., D.C. Parkyn, and D.J. Murie. 2005. Distribution of Gulf of Mexico sturgeon in relation to benthic invertebrate prey resources and environmental parameters in the Suwannee River estuary, Florida. Transactions of the American Fisheries Society. 134:975-990.

Herrington, K. and A. Kaeser. 2013. Personal communication between Karen Herrington, Adama Kaeser, Holly Herod, and Channing St. Aubin regarding Gulf sturgeon population size. August 26, 2013.

32

Hirth, H.F. 1997. Synopsis of the biological data on the green turtle Chelonia mydas (Linnaeus 1758). U.S. Fish and Wildlife Service, Biological Report 97(1).

Huff, J.A. 1975. Life history of the Gulf of Mexico sturgeon, Acipenser oxyrhynchus desotoi, inSuwannee River, Florida. Mar. Res. Publ. No. 16. 32 pp.

Koch, E.W. 2001. Beyond light: physical, geological, and geochemical parameters as possible submersed aquatic vegetation habitat requirements. Estuaries 24: 1-17.

Lorio, W. 2000. Proceedings of the Gulf of Mexico sturgeon (Acipenser oxyrinchus desotoi) status of the subspecies workshop. Mississippi State University, Stennis Space Center, MS.

Magnuson, J.J., K.A. Bjorndal, W.D. Dupaul, G.L. Graham, D.W. Ownes, C.H. Peterson, P.H Pritchard, J.I. Richardson, G.E. Saul, and C.W. West. 1990 Decline of the sea turtles: Causes and prevention. National Academy Press, Washington, D.C., 259 pp.

Marquez-Millan, R., A. Villanueva O., and P.M. Burchfield. 1989. Nesting population and production of hatchlings of Kemp's ridley sea turtle at Rancho Nuevo, Tamaulipas, Mexico. Pages 16-19 in Caillouet, Jr., C.W. and A.M. Landry, Jr. (editors). Proceedings of the First international Symposium on Kemp's Ridley Sea Turtle Biology, Conservation, and Management.

Mason, W.T. and J.P. Clugston. 1993. Foods of the Gulf sturgeon in the Suwannee River, Florida. Transactions of the American Fisheries Society 122:378-385.

McDonald, D., P.H. Dutton, and R.H. Boulon. 1991. Tagging and nesting research on leatherback sea turtles *(Dermochelys coriacea)* on Sandy Point, St. Croix, U.S. Virgin Islands. Contract Rept. PC-PNR-287-91 to U.S. Virgin Islands Department of Planning and Natural Resources, October 1991.

Merino, J.H., J.A. Nyman, and T. Michot. 2005. Effects of season and marsh management on submerged aquatic vegetation in coastal Louisiana brackish marsh ponds. Ecological Restoration 23(4):235-243.

Meylan, A. 1992. Hawksbill turtle Eretmochelys imbricata. Pages 95-99 in Moler, P.E. (editor). Rare and Endangered Biota of Florida, Volume III. University Press of Florida, Gainesville, Florida.

Meylan, A., B. Schroeder, and A. Mosier. 1995. Sea turtle nesting activity in the State of Florida 1979-1992. Florida Marine Research Publications Number 52, St. Petersburg, Florida.

Meylan, A.B., and M. Donnelly. 1999. Status justification for listing the hawksbill turtle (Eretmochelys imbricata) as critically endangered on the 1996 IUCN Red List of Threatened Animals. Chelonian Conservation and Biology 3(2): 200-204.

Mortimer, J.A. 1982. Feeding ecology of sea turtles. In: K.A. Bjorndal (ed). Biology and conservation of sea turtles. Smithsonian Institution Press, Washington, D.C. 103-09.

Murphy, P.L. and A. Valle-Levinson. 2008. Tidal and residual circulation in the St. Andrew Bay system, Florida. Continental Shelf Research 28 (2008) 2678-2688.

Musick, J. 1979. The marine turtles of Virginia with notes on identification and natural history. Educational Series No. 24. Sea Grant Program, Virginia Institute of Marine Sciences, Gloucester Point. National Marine Fisheries Service (NMFS), Office of Protected Resources 2013a. Loggerhead Turtle (Caretta caretta). <u>http://www.nmfs.noaa.gov/pr/species/turtles/loggerhead.htm</u>. Accessed 11/12/2013.

National Marine Fisheries Service (NMFS), Office of Protected Resources 2013b. Hawksbill Turtle (*Eretmochelys imbricate*). <u>http://www.nmfs.noaa.gov/pr/species/turtles/hawksbill.htm</u>. Accessed 11/12/2013.

National Marine Fisherics Service (NMFS), Office of Protected Resources 2013c. Leatherback Turtle (*Dermochelys coriacea*). <u>http://www.nmfs.noaa.gov/pr/species/turtles/leatherback.htm</u>. Accessed 11/12/2013.

National Marine Fisheries Service (NMFS), Office of Protected Resources 2013d. Kemp's Ridley Turtle (*Lepidochelys kempii*). <u>http://www.nmfs.noaa.gov/pr/species/turtles/kempsridley.htm. Accessed</u> <u>11/12/2013</u>.

National Marine Fisheries Service (NMFS) 2010. Smalltooth Sawfish (*Pristis pectinata* Latham) 5-Year Review: Summary and Evaluation. St. Petersburg, Florida. http://www.nmfs.noaa.gov/pr/pdfs/species/smalltoothsawfish\_5vearreview.pdf.

National Marine Fisheries Service (NMFS). 2009a. Recovery Plan for Smalltooth Sawfish (*Prists pectinata*). Prepared by the Smalltooth Sawfish Recovery Team for the National Marine Fisheries Service. Silver Spring, Maryland.

National Marine Fisheries Service (NMFS) 2009b. Endangered and Threatened Species; Critical Habitat for the Endangered Distinct Population Segment of Smalltooth Sawfish. 50 CFR Part 226 Federal Register/Vol. 74, No. 169; September 2, 2009.

National Marine Fisheries Service and U.S. Fish and Wildlife Service. 2008. Recovery Plan for the Northwest Atlantic Population of the Loggerhead Sea Turtle (Caretta caretta), Second Revision. National Marine Fisheries Service, Silver Spring, MD

National Marine Fisheries Service and the U. S. Fish and Wildlife Service (NMFS and FWS). 1993. Recovery plan for hawksbill turtle (Eretmochelys imbricata) in the U.S. Caribbean, Atlantic, and Gulf of Mexico. National Marine Fisheries Service, St. Petersburg, Florida.

National Marine Fisheries Service and the U. S. Fish and Wildlife Service (NMFS and FWS). 1992. Recovery plan for leatherback turtles (Dermochelys coriacea) in the U.S. Caribbean, Atlantic, and Gulf of Mexico. National Marine Fisheries Service, Washington, D.C.

National Marine Fisheries Service and the U. S. Fish and Wildlife Service (NMFS and FWS). 1991. Recovery plan for U.S. population of Atlantic green turtle (Chelonia mydas). National Marine Fisheries Service, Washington, D.C.

National Oceanic and Atmospheric Administration (NOAA). 1997. Tyndall Air Force Base Bay County, Florida, CERCLIS #FL1570024124 in Coastal Hazardous Waste Site Reviews December 1997. Editors: Gayle Garman and Lori Harris NOAA/HAZMAT/Coastal Resource Coordination Branch.

NOAA National Marine Fisheries Service (NOAA), 2006. Sea Turtle and Smalltooth Sawfish Construction Conditions.

http://sero.nmfs.noaa.gov/pr/endangered%20species/Sea%20Turtle%20and%20Smalltooth%20Sawfish% 20Construction%20Conditions%203-23-06.pdf. Accessed August 15, 2013.

Norton, Shelley L., Tonya R. Wiley, John K. Carlson, Amanda L. Frick, Gregg R. Poulakis & Colin A. Simpfendorfer (2012) Designating Critical Habitat for Juvenile Endangered Smalltooth Sawfish in the United States, Marine and Coastal Fisheries: Dynamics, Management, and Ecosystem Science, 4:1, 473-480, DOI: <u>10.1080/19425120.2012.676606</u>.

Northwest Florida Water Management District (NFWMD). n.d The Big Picture: The St. Andrew Bay Watershed including St. Joseph Bay. Public Information Bulletin 01-4.

Odenkirk, J.S. 1989. Movements of Gulf of Mexico sturgeon in the Apalachicola River, Florida. Proc. Annu. Conf. Southeastern Assoc. Fish and Wildlife Agencies 43: 230-238.

Parauka, F. M., W. J. Troxel, F. A. Chapman, and L. G. McBay. 1991. Hormone-induced ovulation and artificial spawning Gulf of Mexico sturgeon Acipenser oxyrinchus desotoi. Progressive Fish-Culturist 53: 113–117.

Parauka, F.M., S.K. Alam, and D.A. Fox. 2001. Movement and habitat use of subadult Gulf sturgeon in Choctawhatchee Bay, Florida. Proceedings Annual Conference of the Southeastern Association of Fish and Wildlife Agencies. 55:280-297.

Parauka, F. M., M.S. Duncan, and P.A. Lang. 2011. Winter coastal movement of Gulf of Mexico sturgeon throughout northwest Florida and southeast Alabama. Journal of Applied Ichthyology. 27(2011):343-350.

Poulakis, G.R. and J.C. Seitz. 2004. Recent occurrence of the smalltooth sawfish, Pristis pectinata (Elasmobranchiomorphi: Pristidae), in Florida Bay and the Florida Keys, with comments on sawfish ecology. Florida Scientist 67:27–35.

Pritchard, P.C.H. 1977. Marine turtles of Micronesia. Chelonia Press, San Francisco, CA.

Pritchard, P.C.H. 1992. Leatherback turtle Dermochelys coriacea. Pages 214-218 in Moler, P.E. (editor). Rare and Endangered Biota of Florida, Volume III. University Press of Florida; Gainesville, Florida.

Rebel, T.P. 1974. Sea turtles and the turtles industry of the West Indies, Florida, and the Gulf of Mexico revised edition. University of Miami Press, Coral Gables, FL Ross, J.P. 1981. Historical decline of Loggerhead, Ridley, and Leatherback sea turtles, p. 189-195, In K.A. Bjorndal, 1981.

Reynolds, C.R. 1993. Gulf sturgeon sightings, historic and recent - a summary of public responses. U.S. Fish and Wildlife Service. Panama City, Florida. 40 pp.

Rogillio, H.E., E.A. Rabalais, J.S. Forester, C.N. Doolittle, W.J. Granger, and J.P. Kirk. 2001. Status, movement, and habitat use of Gulf sturgeon in the Lake Pontchartrain basin, Louisiana. Louisiana Department of Wildlife and Fisheries and National Fish and Wildlife Foundation, Shell Marine Habitat Program, Final Report, Baton Rouge.

Ross, S.T., R.J. Heise, W.T. Slack, and M. Dugo. 2001a. Habitat requirements of Gulf Sturgeon (Acipenser oxyrinchus desotoi) in the northern Gulf of Mexico. Department of Biological Sciences,

University of Southern Mississippi and Mississippi Museum of Natural Science. Funded by the Shell Marine Habitat Program, National Fish and Wildlife Foundation. 26 pp.

Ross, S.T., R.J. Heise, M.A. Dugo, and W.T. Slack. 2001b. Movement and habitat use of the Gulf sturgeon (Acipenser oxyrinchus desotoi) in the Pascagoula drainage of Mississippi: year 5. Department of Biological Sciences, University of Southern Mississippi, and Mississippi Museum of Natural Science. Funded by U.S. Fish and Wildlife Service, Project No. E-1, Segment 16.

Ross, S.T., W.T. Slack, R.J. Heise, M.A. Dugo, H. Rogillio, B.R. Bowen, P. Mickle, and R.W. Heard. 2009. Estuarine and coastal habitat use of Gulf Sturgeon (Acipenser oxyrinchus desotoi) in the North-Central Gulf of Mexico. Estuaries and Coasts 32:360-374.

Rostal, D.C. 2007. Reproductive physiology of the ridley sea turtle. Pages 151-165 in Plotkin P.T. (editor). Biology and Conservation of Ridley Sea Turtles. Johns Hopkins University Press, Baltimore, Maryland.

Rostal, D.C., J.S. Grumbles, R.A. Byles, R. Marquez-M., and D.W. Owens. 1997. Nesting physiology of Kemp's ridley sea turtles, Lepidochelys kempi, at Rancho Nuevo, Tamaulipas, Mexico, with observations on population estimates. Chelonian Conservation and Biology 2(4):538-547.

Schroeder, B.A., A.M. Foley, and D.A. Bagley. 2003. Nesting patterns, reproductive migrations, and adult foraging areas of loggerhead turtles. Pages 114-124 in Bolten, A.B. and B.E. Witherington (editors). Loggerhead Sea Turtles. Smithsonian Books, Washington D.C.

Simpfendorfer, C.A. 2006. Movement and habitat use of smalltooth sawfish. Mote Marine Laboratory Technical Report (1070).

Simpfendorfer, C.A. 2001. Essential Habitat for smalltooth sawfish (Pristis pectinata). Mote Marine Laboratory Technical Report (786).

Simpfendorfer, C.A. 2000. Predicting recovery rates for endangered western Atlantic sawfishes using demographic analysis. Environmental Biology of Fishes 58:371–377.

Simpfendorfer, C.A. and T.R. Wiley. 2005. Determination of the distribution of Florida's remnant sawfish population and identification of areas critical to their conservation. Final Report. Florida Fish and Wildlife Conservation Commission, Tallahassee, Florida.

Snover, M.L., A.A. Hohn, L.B. Crowder, and S.S. Heppell. 2007. Age and growth in Kemp's ridley sea turtles: evidence from mark-recapture and skeletochronology. Pages 89-106 in Plotkin P.T. (editor). Biology and Conservation of Ridley Sea Turtles. John Hopkins University Press, Baltimore, Maryland.

Sternberg, J. 1981. The worldwide distribution of sea turtle nesting beaches. Center for Environmental Education, Washington, D.C.

Sulak, K.J. and J.P. Clugston. 1999. Recent advances in life history of Gulf of Mexico sturgeon Acipenser oxyrinchus desotoi in the Suwannee River, Florida, U.S.A.: a synopsis. J. Appl. Ichth. 15: 116-128.

Sulak, K.J., M.T. Randall, R.E. Edwards, T.M. Summers, K.E. Luke, W.T. Smith, A.D. Norem, W.M. Harden, R.H. Lukens, F. Parauka; S. Bolden, and R. Lehnert. 2009. Defining winter trophic habitat of

juvenile Gulf Sturgeon in the Suwannee and Apalachicola rivermouth estuaries, acoustic telemetry investigations. Journal of Applied Ichthyology 25(2009): 505-515.

Turtle Expert Working Group (TEWG). 2007. An assessment of the leatherback turtle population in the Atlantic Ocean. NOAA Technical Memorandum NMFS-SEFSC-555.

Turtle Expert Working Group (TEWG). 1998. An assessment of the Kemp's ridley (Lepidochelys kempii) and loggerhead (Caretta caretta) sea turtle populations in the western North Atlantic. NOAA Technical Memorandum NMFS-SEFSC-409.

U.S. Army Corps of Engineers. 2006. Draft Biological Assessment: Impacts of USACE Navigational Projects on the Gulf Sturgeon in Louisiana. NewOrleans, Louisiana 43 pp.

United States Department of Agriculture (USDA). 1984. Soil Survey of Bay County Florida.

U.S. Fish and Wildlife Service. 1991. Endangered and threatened wildlife ~determination of threatened status for the Gulf sturgeon. Federal Register 56(189): 49653-49658.

U.S. Fish and Wildlife Service and National Marine Fisheries Service. 2009. Gulf sturgeon (Acipenser oxyrinchus desotoi) 5-Year Review: Summary and Evaluation. Panama City Florida. http://ecos.fws.gov/docs/five\_year\_review/doc2620.pdf. 49 pp.

U.S. Fish and Wildlife Service (FWS). 2010. Final report on the Mexico/United States of America population restoration project for the Kemp's ridley sea turtle, Lepidochelys kempii, on the coasts of Tamaulipas and Veracruz, Mexico.

U.S. Fish and Wildlife Service (FWS). 2009. Final report on the Mexico/United States of America population restoration project for the Kemp's ridley sea turtle, Lepidochelys kempii, on the coasts of Tamaulipas and Veracruz, Mexico.

U.S. Fish and Wildlife Service and National Marine Fisheries Service (FWS and NMFS). 1992. Recovery plan for the Kemp's ridley sea turtle (Lepidochelys kempii). U.S. Fish and Wildlife Service, Albuquerque, New Mexico.

U.S. Fish and Wildlife Service (USFWS) 1998. Fisheries Resources Annual Report. U.S. Fish and Wildlife Service Field Office, Panama City, Florida. Annual Report for 1998. 34 pp

Weishampel, J.F., D.A. Bagley, and L.M. Ehrhart. 2006. Intra-annual loggerhead and green turtle spatial nesting patterns. Southeastern Naturalist 5(3):453-462.

Wibbles, T. 2011b. Leatherback Sea Turtle. Alabama Department of Conservation and Natural Resources, Watchable Wildlife Series. < http://outdooralabama.com/watchable-wildlife/Reptiles/Turtles/leather.cfm>. Accessed September 13, 2013.

Williams-Walls, N., J. O'Hara, R.M. Gallagher, D.F. Worth, B.D. Peery, and J.R. Wilcox. 1983. Spatial and temporal trends of sea turtle nesting on Hutchinson Island, Florida, 1971-1979. Bulletin of Marine Science 33(1):55-66.

Witherington, B.E. 2002. Ecology of neonate loggerhead turtles inhabiting lines of downwelling near a Gulf Stream front. Marine Biology 140:843-853.

37

Wooley, C.M., and E.J. Crateau. 1985. Movement, microhabitat, exploitation and management of Gulf of Mexico sturgeon, Apalachicola River, Florida. N. Amer. J. Fish. Manage. Pages 590-605.

Zug, G.R. and J.F. Parham. 1996. Age and growth in leatherback turtles, Dermochelys coriacea (Testidines: Dermochelyidae): a skeletochronological analysis. Chelonian Conservation and Biology 2(2):244-249.

### Appendix A CONSTRUCTION GUIDELINES FOR MINOR PILING SUPPORTED STRUCTURES

### Construction Guidelines in Florida for Minor Piling-Supported Structures Constructed in or over Submerged Aquatic Vegetation (SAV), Marsh or Mangrove Habitat U.S. Army Corps of Engineers/National Marine Fisheries Service August 2001

Submerged Aquatic Vegetation:

1. Avoidance. The piling-supported structure shall be aligned so as to minimize the size of the footprint over SAV beds.

2. The height of piling-supported structure shall be a minimum of 5 feet above MHW/OHW as measured from the top surface of the decking.

3. The width of the piling-supported structure is limited to a maximum of 4 feet. A turnaround area is allowed for pilingsupported structures greater than 200 feet in length. The turnaround is limited to a section of the piling-supported structure no more than 10 feet in length and no more than 6 feet in width. The turnaround shall be located at the midpoint of the piling-supported structure.

4. Over-SAV bed portions of the piling-supported structure shall be oriented in a north-south orientation to the maximum extent that is practicable.

5. a. If possible, terminal platforms shall be placed in deep water, waterward of SAV beds or in an area devoid of SAV beds.

b. If a terminal platform is placed over SAV areas and constructed of grated decking, the total size of the platform shall be limited to 160 square feet. The grated deck material shall conform to the specifications stipulated below. The configuration of the platform shall be a maximum of 8 feet by 20 feet. A minimum of 5 feet by 20 feet shall conform to the 5-foot height requirement; a 3 feet by 20 feet section may be placed 3 feet above MHW to facilitate boat access. The long axis of the platform should be aligned in a north-south direction to the maximum extent that is practicable.

c. If the terminal platform is placed over SAV areas and constructed of planks, the total size of the platform shall be limited to 120 square feet. The configuration of the platform shall be a maximum of 6 feet by 20 feet of which a minimum 4-foot wide by 20-foot long section shall conform to the 5-foot height requirement. A section may be placed 3 feet above MHW to facilitate boat access. The 3 feet above MHW section shall be cantilevered. The long axis of the platform should be aligned in a north-south direction to the maximum extent that is practicable. If the 3 feet above MHW section is constructed with grating material, it may be 3 feet wide.

6. One uncovered boat lift area is allowed. A narrow catwalk (2 feet wide if planks are used, 3 feet wide if grating is used ) may be added to facilitate boat maintenance along the outboard side of the boat lift and a 4-foot wide walkway may be added along the stem end of the boat lift, provided all such walkways are elevated 5 feet above MHW. The catwalk shall be cantilevered from the outboard mooring pilings (spaced no closer than 10 feet apart).

7. Pilings shall be installed in a manner which will not result in the formation of sedimentary deposits("donuts" or "halos") around the newly installed pilings. Pile driving is the preferred method of installation, but jetting with a low pressure pump may be used.

8. The spacing of pilings through SAV beds shall be a minimum of 10 feet on center.

9. The gaps between deckboards shall be a minimum of ½ inch.

#### Marsh:

Grid Specifications and Suppliers Section modified in October 2002 to add an additional vendor of materials. February 2003 – Manufacturer name changed from ChemGrate to FiberGrate May 2003 – The terms dock and pier were removed and replaced by the term piling-supported structure, to clarify our intent. March 2008 – Added requirement for 43% open space in grids; added additional manufacturer of grating. – 1. The piling-supported structure shall be aligned so as to have the smallest over-marsh footprint as practicable.

2. The over-marsh portion of the piling-supported shall be elevated to at least 4 feet above the marsh floor.

3. The width of the piling-supported is limited to a maximum of 4 feet. Any exceptions to the width must be accompanied by an equal increase in height requirement.

#### Mangroves.

1. The width of the piling-supported structure is limited to a maximum of 4 feet.

2. Mangrove clearing is restricted to the width of the piling-supported structure.

3. The location and alignment of the piling-supported structure should be through the narrowest area of the mangrove fringe.

#### Grid Specifications and Suppliers

The following information does not constitute a U.S. Army Corps of Engineers endorsement or advertisement for any particular provider and is provided only as an example for those interested in obtaining these materials for piling-supported structure construction. Light-transmitting materials are made of various materials shaped in the form of grids, grates, lattices, etc., to allow the passage of light through the open spaces. All light-transmitting materials used in construction for minor piling-supported structures shall have a minimum of forty-three (43) percent open space.

A type of fiberglass grate panel is manufactured by SeaSafe (Lafayette, LA; phone: 1-800-326-8842) and FiberGrate (1-800-527-4043). A type of plastic grating is manufactured by ThruFlow Interlocking Panels (1-888-478-3569). Plastic grate panels are also distributed by Southern Pine Lumber Company (Stuart, FL; 772-692-2300). Panels are available in a variety of sizes and thicknesses. For safety, the grate should contain an anti-slip texture which is integrally molded into the top surface. The manufacturer or local distributor should be consulted to ensure that the load-bearing capacity of the selected product is sufficient to support the intended purpose. Contact the manufacturer(s) for product specifications and a list of regional distributors.

### **Appendix B** SEA TURTLE AND SMALLTOOTH SAWFISH CONSTRUCTION CONDITIONS



UNITED STATES DEPARTMENT OF COMMERCE National Oceanic and Atmospheric Administration NATIONAL MARINE FISHERIES SERVICE Southeast Regional Office 263 13th Avenue South St. Petersburg, FL 33701

#### SEA TURTLE AND SMALL TOOTH SAWFISH CONSTRUCTION CONDITIONS

The permittee shall comply with the following protected species construction conditions:

- a. The permittee shall instruct all personnel associated with the project of the potential presence of these species and the need to avoid collisions with sea turtles and smalltooth sawfish. All construction personnel are responsible for observing water-related activities for the presence of these species.
- b. The permittee shall advise all construction personnel that there are civil and criminal penalties for harming, harassing, or killing sea turtles or smalltooth sawfish, which are protected under the Endangered Species Act of 1973.
- c. Siltation barriers shall be made of material in which a sea turtle or smalltooth sawfish cannot become entangled, be properly secured, and be regularly monitored to avoid protected species entrapment. Barriers may not block sea turtle or smalltooth sawfish entry to or exit from designated critical habitat without prior agreement from the National Marine Piskeries Service's Protected Resources Division, St. Petersburg, Florida.
- d. All vessels associated with the construction project shall operate at "no wake/idle" speeds at all times while in the construction area and while in water depths where the draft of the vessel provides less than a four-foot clearance from the bottom. All vessels will preferentially follow deep-water routes (e.g., marked channels) whenever possible.
- e. If a sea turtle or smalltooth sawfish is seen within 100 yards of the active daily construction/dredging operation or vessel movement, all appropriate precautions shall be implemented to ensure its protection. These precautions shall include cessation of operation of any moving equipment closer than 50 feet of a sea turtle or smalltooth sawfish. Operation of any mechanical construction equipment shall cease immediately if a sea turtle or smalltooth sawfish is seen within a 50-ft radius of the equipment. Activities may not resume until the protected species has departed the project area of its own volition.
- f. Any collision with and/or injury to a sea turtle or smalltooth sawfish shall be reported immediately to the National Marine Fisheries Service's Protected Resources Division (727-824-5312) and the local authorized sea turtle stranding/rescue organization.
- g. Any special construction conditions, required of your specific project, outside these general conditions, if applicable, will be addressed in the primary consultation.

Revised: March 23, 2006 O:\forms\Sea Turtle and Smalltooth Sawfish Construction Conditions.doc



41

### **Appendix C STANDARD MANATEE CONSTRUCTION CONDITIONS FOR IN WATER WORK**

# STANDARD MANATEE CONDITIONS FOR IN-WATER WORK 2011

The permittee shall comply with the following conditions intended to protect manatees from direct project effects:

- a. All personnel associated with the project shall be instructed about the presence of manatees and manatee speed zones, and the need to avoid collisions with and injury to manatees. The permittee shall advise all construction personnel that there are civil and criminal penalties for harming, harassing, or killing manatees which are protected under the Marine Mammal Protection Act, the Endangered Species Act, and the Florida Manatee Sanctuary Act.
- b. All vessels associated with the construction project shall operate at "Idle Speed/No Wake" at all times while in the immediate area and while in water where the draft of the vessel provides less than a four-foot clearance from the bottom. All vessels will follow routes of deep water whenever possible.
- c. Siltation or turbidity barriers shall be made of material in which manatees cannot become entangled, shall be properly secured, and shall be regularly monitored to avoid manatee entanglement or entrapment. Barriers must not impede manatee movement.
- d. All on-site project personnel are responsible for observing water-related activities for the presence of manatee(s). All in-water operations, including vessels, must be shutdown if a manatee(s) comes within 50 feet of the operation. Activities will not resume until the manatee(s) has moved beyond the 50-foot radius of the project operation, or until 30 minutes elapses if the manateo(s) has not reappeared within 50 feet of the operation. Animals must not be herded away or harassed into leaving.
- e. Any collision with or injury to a manatee shall be reported immediately to the Florida Fish and Wildlife Conservation Commission (FWC) Hotline at 1-888-404-3922. Collision and/or injury should also be reported to the U.S. Fish and Wildlife Service in Jacksonville (1-904-731-3336) for north Florida or in Vero Beach (1-772-562-3909) for south Florida, and emailed to FWC at <u>ImperiledSpecies@mvFWC.com</u>.
- f. Temporary signs concerning manatees shall be posted prior to and during all in-water project activities. All signs are to be removed by the permittee upon completion of the project. Temporary signs that have already been approved for this use by the FWC must be used. One sign which reads *Caution: Boaters* must be posted. A second sign measuring at least 8½" by 11" explaining the requirements for "Idle Speed/No Wake" and the shut down of in-water operations must be posted in a location prominently visible to all personnel engaged in water-related activities. These signs can be viewed at <u>http://www.mvfwc.com/WILDLIFEHABITATS/manatee\_sign\_vendors.htm</u>. Questions concerning these signs can be forwarded to the email address listed above.

# **Appendix D** VESSEL STRIKE AVOIDANCE MEASURES AND REPORTING FOR MARINERS



Vessel Strike Avoidance Measures and Reporting for Mariners NOAA Fisheries Service, Southeast Region

### Background

The National Marine Fisheries Service (NMFS) has determined that collisions with vessels can injure or kill protected species (e.g., endangered and threatened species, and marine manimals). The following standard measures should be implemented to reduce the risk associated with vessel strikes or disturbance of these protected species to discountable levels. NMFS should be contacted to identify any additional conservation and recovery issues of concern, and to assist in the development of measures that may be necessary.

### **Protected Species Identification Training**

Vessel crews should use an Atlantic and Gulf of Mexico reference guide that helps identify protected species that might be encountered in U.S. waters of the Atlantic Ocean, including the Caribbean Sea, and Gulf of Mexico. Additional training should be provided regarding information and resources available regarding federal laws and regulations for protected species, ship strike information, critical habitat, migratory routes and seasonal abundance, and recent sightings of protected species.

### Vessel Strike Avoidance

In order to avoid causing injury or death to marine mammals and sea turtles the following measures should be taken when consistent with safe navigation:

- Vessel operators and crews shall maintain a vigilant watch for marine mammals and sea turtles to avoid striking sighted protected species.
- 2. When whales are sighted, maintain a distance of 100 yards or greater between the whale and the vessel.
- 3. When sea turtles or small cetaceans are sighted, attempt to maintain a distance of 50 yards or greater between the animal and the vessel whenever possible.
- 4. When small cetaceans are sighted while a vessel is underway (e.g., bow-riding), attempt to remain parallel to the animal's course. Avoid excessive speed or abrupt changes in direction until the cetacean has left the area.
- 5. Reduce vessel speed to 10 knots or less when mother/calf pairs, groups, or large assemblages of cetaceans are observed near an underway vessel, when safety permits. A single cetacean at the surface may indicate the presence of submerged animals in the vicinity, therefore, prudent precautionary measures should always be exercised. The vessel shall attempt to route around the animals, maintaining a minimum distance of 100 yards whenever possible.

NMFS Southeast Region Vessel Strike Avoidance Measures and Reporting for Mariners; revised February 2008.

6. Whales may surface in unpredictable locations or approach slowly moving vessels. When an animal is sighted in the vessel's path or in close proximity to a moving vessel and when safety permits, reduce speed and shift the engine to neutral. Do not engage the engines until the animals are clear of the area.

### Additional Requirements for the North Atlantic Right Whale

- If a sighted whale is believed to be a North Atlantic right whale, federal regulation requires a minimum distance of 500 yards be maintained from the animal (50 CFR 224.103 (c)).
- Vessels entering North Atlantic right whale critical habitat are required to report into the Mandatory Ship Reporting System.
- 3. Mariners shall check with various communication media for general information regarding avoiding ship strikes and specific information regarding North Atlantic right whale sighting locations. These include NOAA weather radio, U.S. Coast Guard NAVTEX broadcasts, and Notices to Mariners. Commercial mariners calling on United States ports should view the most recent version of the NOAA/USCG produced training CD entitled "A Prudent Mariner's Guide to Right Whale Protection" (contact the NMFS Southeast Region, Protected Resources Division for more information regarding the CD).
- Injured, dead, or entangled right whales should be immediately reported to the U.S. Coast Guard via VHF Channel 16.

### Injured or Dead Protected Species Reporting

Vessel crews shall report sightings of any injured or dead protected species immediately, regardless of whether the injury or death is caused by your vessel.

Report marine mammals to the Southeast U.S. Stranding Hotline: 877-433-8299 Report sea turtles to the NMFS Southeast Regional Office: 727-824-5312

If the injury or death of a marine mammal was caused by a collision with your vessel, responsible parties shall remain available to assist the respective salvage and stranding network as needed. NMFS' Southeast Regional Office shall be immediately notified of the strike by email (takereport.nmfsser@noaa.gov) using the attached vessel strike reporting form.

### For additional information, please contact the Protected Resources Division at:

NOAA Fisheries Service Southeast Regional Office 263 13 Avenue South

St. Petersburg, FL 33701 Tel: (727) 824-5312 Visit us on the web at http://sero.nmfs.noaa.gov

NMFS Southeast Region Vessel Strike Avoidance Measures and Reporting for Mariners; revised February 2008.

# NMFS Endangered Species Act Section 7 Checklist for Federal Action Agencies

# A) Project Identification

| Lead Action Agency: NOAA Restoration Center |   |  |  |
|---|---|--|--|
| Agency Contact: (I                          | Phone, E-mail) Jamie Schubert, 409-621-1248, jamie.schubert@noaa.gov  |  |  |
| Applicant Name:                             | Prepared by Stratus Consulting (representing the State of Florida Natural Resource Trustees – The Florida<br>Department of Environmental Protection and the Florida Fish and Wildlife Conservation Commissions) |  |  |
| Project Name & ID                           | #: City of Parker - Oakshore Drive Pier   |  |  |

# **B)** Project Location

1. Address and description of property (i.e., public, residential, commercial, industrial, etc.):

The property is near 6509-6599 Oakshore Dr Panama City, FL 32404. It is a public boat launch and parking area.

2. Latitude & Longitude:

i. Decimal Degrees and Datum [e.g., 27.71622° N, 80.25174° W (NAD83)]

ii. Online conversion: <u>http://transition.fcc.gov/mb/audio/bickel/DDDMMSS-decimal.html</u>

i. See attached figure, "ParkerPier\_detail.jpg". This figure includes latitude and longitude coordinates for the property where the pier will be located. The associated Oakshore\_pier\_orientation-2014-03-20.pdf below provides the current conceptual drawing with the orientation of the pier.

### 3. Waterbody:

i. Name of the body of water on which the project is located (e.g., St. Johns River, Tampa Bay, Suwannee River)

ii. If riverine or estuarine, approximate navigable distance from marine environment (e.g., Atlantic, Gulf of Mexico)

i. The project is located on Saint Andrew Bay in Bay County FL. ii. Saint Andrew Bay is a marine environment connected to the Gulf of Mexico. See attached figure, "ParkerPier\_detail.jpg".

# C) Project Description

1. Existing Structures: (Describe current and historical structures in project area.)

- i. Marina, seawall, riprap, dock, etc.
- ii. Number of slips, size (area of overwater structures), liner footage, location, orientation, etc.

i. There is an existing boat launch, a small dock, and nearby parking area in the project area.

ii. The boat launch is approximately 15 feet wide and 50 feet long. The existing dock is a reverse L-shaped and is approximately 100 feet long and 5 feet wide (see ParkerPier\_detail.jpg).

### 2. Existing Conditions: (Describe the project area.)

i. Substrate type, water quality, depth, current, etc.

i. The in-water habitat is open-water marine and shoreline habitat. Substrate in the area is generally sand with a sand bar in the area of the project that accumulates as a result of strong currents in the area off the point. The Intracoastal Waterway also runs offshore of the point beyond the area shown in the ParkerPier\_detail.jpg.

3. Seagrasses & Other Marine Vegetation:

- i. If a benthic survey was conducted, provide date of survey and a copy of the report.
- ii. Species area of coverage estimates and density of species coverage (percentage) estimates.
- iii. Location relative to proposed structures. Provide detailed sketch of action area and location of seagrasses.

Seagrass is present near the project area and can be seen in the image Oakshore\_pier\_orientation-2014-03-20.pdf.

i. A site-specific benthic survey has not been conducted but a submerged aquatic vegetation survey will be completed before work begins. as part of the process to develop final designs.

ii. Results presented in the Seagrass Integrated Mapping and Monitoring Report No. 1 (FWC, 2011, http://myfwc.com/media/1590785/ St\_Andrew\_Bay.pdf ) indicate that seagrass is present in the general project area. However specific percentage coverage estimates are not provided. iii. The final pier location will be determined in final project design and will take into account results of the submerged aquatic vegetation (SAV) survey. The image Oakshore\_pier\_orientation-2014-03-20.pdf provides the current planned orientation of the pier which is intended to avoid SAV areas.

4. Mangroves:

i. Species (red, black, or white)

ii. Area (square footage and linear footage). Provide detailed sketch of action area and location of mangroves.

N/A, no mangroves are present.

5. Corals:

- i. Species area of coverage estimates (percentage) and density of species estimates.
- ii. Location relative to proposed structures. Provide detailed sketch of action area and location of corals.

N/A, no corals are present.

# **D) Project Construction Methods**

1. Methods:

- i. Construction methodology (Please provide detail)
- ii. Demolition/removal of existing structures/debris
- iii. Location of work (e.g., barge, upland, or both)

i.

Final plans the proposed fishing pier have not been completed. However, a limited set of conceptual drawings is available that provides approximate dimensions and a proposed orientation of the pier on the project site. Based on this drawing, the proposed fishing pier would be approximately 500 feet long and 16 feet wide extending southwest from end of Oak Shore Drive adjacent to and on the south side of the existing boat ramp. At the end of the pier a small section would be oriented perpendicular to the rest of the pier and have dimensions of approximately 60 feet long by 16 feet wide. Based on these dimensions the pier would have an overall total area of 8,960 square feet.

However, the exact dimensions of the pier will be ultimately determined during the final design for the project. The orientation of the pier will also be evaluated as part of the effort to develop final plans. As part of this engineering and orientation assessment, a survey of submerged aquatic vegetation (SAV) in the area would be completed. Existing information suggests SAV is in the area around the point where the pier will be constructed (see Oakshore\_pier\_orientation-2014-03-20.pdf). Should the site assessment for the project identify SAV in the proposed project area, the conditions in the Construction Guidelines in Florida for Minor Piling-Supported Structures Constructed in or over Submerged Aquatic Vegetation (SAV), Marsh or Mangrove Habitat (U.S. Army Corps of Engineers/National Marine Fisheries Service, 2001) would be implemented. Among other elements this would require placing pilings for the dock expansion a minimum of 10 feet apart.

Orientation options for the fishing pier will also consider site specific features such as the generation of the shallow sand bars off the point (see Figure 2) and the Intracoastal Waterway which runs offshore of the point. As the view of the site shows, see Oakshore\_pier\_orientation-2014-03-20.pdf, the SAV coverage at the point is not complete as the combination of current and other conditions leave an area off of the South of the point going out into deeper water where there is effectively a "path" that is free of SAV. As presented in that image, the current plan is to construct the pier in this path to avoid impacts to SAV habitat at the site. Because of this SAV free path at the site, there is confidence the pier can be built without affecting the SAV habitat.

Based on conceptual plans for similar fishing piers it is assumed that the pier will be constructed using 8" diameter fiberglass pilings that are pre-filled with concrete. Based on the length and shape of the pier up to 150 pilings may be required. These pilings will be placed using a combination of water-jetting to initially set the piles to within 5 feet of their desired final depth. For the remaining five feet, the pilings will be set using a vibratory hammer. Final construction plans will also consider and account for options would minimize disruption to the aquatic environment including available BMPs (e.g., use of bubble curtains). All decking, cross members and railings for the pier will be made of timber. Following placement of the pilings the timber cross members will be placed from the water and then the rest of the pier will be built out from shore. In total, the in-water work associated with this project is expected to last no more than 6 months.

During all in-water construction activity, the conditions and guidelines of the Sea Turtle and Smalltooth Sawfish Construction Conditions (NOAA, 2006) would be implemented and adhered to. Among the significant aspects of these provisions is the requirement to stop operation of any equipment if sea turtles or smalltooth sawfish come within 50 feet of the equipment until the time when animals leave the project area of their own volition.

During construction BMPs for erosion control would also be implemented and maintained at all times during upland activity to prevent

siltation and turbid discharges into surface waters. Methods could include, but are not limited to, the use of staked hay bales, staked filter cloth, sodding, seeding, and mulching; staged construction; and installation of turbidity screens around the immediate project site. The direct goal of these actions is to limit sediment discharges into the water that would adversely affect turbidity. Staging of most construction materials would occur in the parking area. With the potential that some materials may be delivered by barge for installation (as noted before, the Intracoastal Waterway is offshore at the project site).

Finally, prior to the opening of the pier to the public, fixed signs that are consistent with National Oceanic and Atmospheric Administration (NOAA) and State of Florida guidelines with instructions on what to do in the event of hooking a listed species (e.g., sea turtle) would be placed at the entrance to the fishing pier and strategically at fixed intervals along its length. Additionally, a kiosk/booth would be placed at the entrance to the pier with additional information for best practices on catch and release and other fishing practices (e.g., placing cut line and hooks for disposal in trash cans, not feeding dolphins) designed to limit potential adverse impacts to species. The signage in this kiosk would include the NMFS "Dolphin Friendly Fishing and Viewing Tips" sign with NMFS' "Protect Dolphin" signs along the pier. Monofilament recycling bins will be installed at regular intervals along the pier. These would be emptied regularly by city/county staff as part of the project maintenance activities, and fishing line recycled. Further, any lighting installed on the pier or addressed as part of the project will be wildlife friendly and comply with the guidance provided in the current edition of the FWC's Lighting Technical Manual. Finally, no fish cleaning stations will be included in the design and construction of these piers to help mitigate/avoid issues of species attraction to the pier.

Total construction time is estimated to take approximately 12 months. The Florida Fish and Wildlife Commission (FWC) and Department of Environmental Protection (DEP) recognize that conducting the in-water construction elements of this project from May to September could reduce risk of adverse impacts to Gulf sturgeon as they are generally in freshwater riverine habitats during this period. However, the FWC and DEP currently face considerable uncertainty regarding project implementation timing as a result of multiple sequential factors including: the need to finalize the draft ERP/PEIS, reach agreements on project stipulations with BP, receive initial funding from BP, develop bid and procurement documents and select contractors. As a result of these and other factors, such as the additional cost that would be associated with shutting down projects and timing issues with other species, FWC and DEP are unable to commit to conducting in-water activities during the period from May to September. However, as previously noted, in order to mitigate any increased risk arising from conducting in-water work outside of the May to September period, FWC and DEP will ensure the conditions included in NOAA's Sea Turtle and Smalltooth Sawfish Construction Conditions (NOAA, 2006) and Vessel Strike Avoidance Measures and Reporting for Mariners (NOAA, 2008) are implemented and adhered to during periods of in-water project-related activity.

### ii.

liii

No demolition is planned as part of the project to develop the fishing pier.

Work will take place both from the uplands and in-water.

2. Docks:

- i. Is this a fishing pier? (public or private)
  - 1. If so, how many people are expected to fish per day?
  - 2. How do you plan to address hook and line captures?

### ii. Type of decking

1. Grated (In Florida) -

Dock Guidelines - http://sero.nmfs.noaa.gov/pr/endangered%20species/Section%207/DockGuidelines.pdf Dock Key - http://sero.nmfs.noaa.gov/pr/endangered%20species/Section%207/DockKey.pdf

- a. Grating type/design
- b. Manufacturer's name and address
- c. Percent light transmittance (%LT)
- 2. Wooden planks or composite planks
  - a. Proposed spacing between boards (0.50-inch, 0.75-inch, etc.)
- ii. Height above Mean High Water (MHW) elevation
- iii. Directional orientation
- iv. Shading impacts (calculate square footage)
- v. Sea Turtle and Smalltooth Sawfish Construction Conditions, dated March 23, 2006

http://sero.nmfs.noaa.gov/pr/endangered%20species/Sea%20Turtle%20and%20Smalltooth%20Sawfish%20Construction% 20Conditions%203-23-06.pdf

i. Yes - the purpose of this project is to construct a public fishing pier.

1)Specific studies to develop projections of the future use of the pier over different time periods (e.g., annual, seasonal) have not been completed. However, discussions with the local project proponent emphasized that the proposed pier would address a gap in available recreational fishing access infrastructure in the project area - particularly for the Tyndall Air Force Base community.

2) A)Fixed signs that are consistent with NOAA's and the State of Florida's current guidance with instructions on what to do in the event of hooking a listed species (e.g., sea turtle) will be placed at entrance to the proposed ADD NAME fishing pier and strategically at fixed intervals along its length; B) At the entrance to the pier there will also be kiosk/booth with additional information for best practices on catch and release and other fishing practices (e.g., placing cut line and hooks for disposal in trash cans) designed to limit potential adverse impacts to creatures. Any facilities (e.g., trash cans) needed to help anglers comply with these recommendations will also be provided.

ii. Grating design, manufacturer's information, %LT, the type of decking material and spacing will be determined in the final project design. To the extent the SAV survey identifies areas of SAV that cannot be avoided the guidance and conditions within the Construction Guidelines in Florida for Minor Piling-Supported Structures Constructed in or over Submerged Aquatic Vegetation (SAV), Marsh or Mangrove Habitat (U.S. Army Corps of Engineers/National Marine Fisheries Service, 2001) would be implemented. ii. The height above MHW will be determined in the final project design.

iii. The pier will be approximately perpendicular to the shoreline, the exact orientation will be defined in the final project design although the current planned orientation, to help avoid SAV impacts, is presented in the attached

Oakshore\_pier\_orientation-2014-03-20.pdf.

iv. Shading impacts will be mitigated by the height of the pier and compliance with the guidelines noted in section ii above if SAV is identified in the project area.

v. The Sea Turtle and Smalltooth Sawfish Construction Conditions will be followed.

### 3. Pilings & Sheetpiles

- i. Construction methodology (i.e., pile driving, vibratory hammer, jetting).
- ii. Must provide piling size, material, and number of pilings.
- iii. Have potential impacts to species been adequately addressed (including marine vegetation)?

#### i.

Pilings will be placed using a combination of water-jetting to initially set the piles to within 5 feet of their desired final depth. For the remaining five feet, the pilings will be set using a vibratory hammer.

Based on conceptual plans for similar fishing piers, it is assumed that the pier will be constructed using 8" diameter fiberglass pilings that are pre-filled with concrete. Based on the length and shape of the pier up to 150 pilings may be required.

Potential impacts to species are being adequately addressed with the proposed construction methods, implementation of BMPs and adherence to relevant in-water construction and equipment operation guidelines, this includes marine vegetation noting an SAV survey will be completed as part of final design (see Section D.1 for detail). In addition, the incorporation of informational signs will help mitigate potential adverse impacts to species.

### 4. Boat Slips

- i. Number and size of new slips, change from existing
- ii. High-and-dry boat storage: vessel storage capacity
- iii. Estimated shadow effect of the boat (square footage of shaded area beneath boat)

N/A, no boat slips will be constructed.

### 5. Boat Ramp

- i. Number of ramps and size of ramps
- ii. Number of vessels that can be moored (i.e., staging area)
- iii. Trailer parking lot capacity

N/A, no boat ramp work is planned.

### 6. Shoreline Armoring: Seawalls, jetties, etc.

i. Project description, linear footage, square footage, material, etc. Provide detailed sketch of action area and location of structure.

N/A, the project does not include shoreline armoring.

### 7. Dredging

- i. Dredge type (hopper, cutterhead, clamshell, etc.)
- ii. Depth of cut
- iii. Area (square feet) to be dredged
- iv. Volume of material (cubic yards)
- v. Spoil disposition plans (i.e., where is dredged material being disposed of? Location of disposal area (upland/openwater/ beneficial use site), sediment type at disposal area, thickness of fill placement)
- vi. Hydrodynamic description (i.e., average current speed/direction)

N/A, the project does not include dredging.

i. Explosive weights ii. Blasting plan

N/A, the project does not include blasting.

### 9. Artificial Reefs

Please refer to the Section 7 Checklist procedures for directions on how to complete this question. For additional information and detailed guidance on artificial reefs, please refer to the *Guidelines and Management Practices for Artificial Reef Siting, Use, Construction, and Anchoring in Southeast Florida* http://www.dep.state.fl.us/coastal/programs/coral/reports/MICCI/MICCI\_18\_19.pdf

N/A, the project does not include artificial reef work.

### 10. Construction Schedule

i. In-water work

ii. Number of days/weeks/months

i. The in-water work associated with this project for the placing of pilings and initial placement of cross pieces is expected to last no more than 6 months.

ii. Total construction time is estimated to take approximately 12 months.

### 11. Mitigation/ Protective Measures:

Will the project follow the August 2001 (2008 Revision) Dock Construction Guidelines?

Will the project follow the October 2002 Johnson's Seagrass Key?

Will the project follow the March 2006 Sea Turtle and Smalltooth Sawfish Construction Conditions?

| N/A |  |
|-----|--|
| N/A |  |
| Yes |  |

If NO, please explain why the deviation is necessary for this project.

# E) Effects of the Project

1. Listed Species and Critical Habitat within the Action Area (see effects determination guidance)

| Not Likely to Adversely Effect           | Green Sea Turtles         |
|--|---------------------------|
| Critical Habitat Not in Critical Habitat |                           |
| Not Likely to Adversely Effect           | Hawksbill Sea Turtles     |
| Critical Habitat Not in Critical Habitat |                           |
| Not Likely to Adversely Effect           | Kemp's Ridley Sea Turtles |
| Critical Habitat No Critical Habitat     |                           |
| Not Likely to Adversely Effect           | Leatherback Sea Turtles   |
| Critical Habitat Not in Critical Habitat |                           |
| Not Likely to Adversely Effect           | Loggerhead Sea Turtles    |
| Critical Habitat No Critical Habitat     |                           |
| Not Likely to Adversely Effect           | Olive Ridley Sea Turtle   |
| Critical Habitat No Critical Habitat     |                           |

| Not Likely to Adversely Effect          | Smalltooth sawfish          |
|---|-----------------------------|
| Critical Habitat Not in Critical Habita |                             |
| Species Not in Action Area              | Largetooth sawfish          |
| Critical Habitat No Critical Habitat    |                             |
| Species Not in Action Area              | Shortnose sturgeon          |
| Critical Habitat No Critical Habitat    |                             |
| Species Not in Action Area              | Atlantic sturgeon           |
| Critical Habitat No Critical Habitat    |                             |
| Not Likely to Adversely Effect          | Gulf sturgeon               |
| Critical Habitat Not in Critical Habita | t                           |
| Not Likely to Adversely Effect          | Johnson's seagrass          |
| Critical Habitat Not in Critical Habita | t                           |
| Species Not in Action Area              | Staghorn coral              |
| Critical Habitat No Critical Habitat    |                             |
| Species Not in Action Area              | Elkhorn coral               |
| Critical Habitat No Critical Habitat    |                             |
| Species Not in Action Area              | Pillar coral                |
| Critical Habitat No Critical Habitat    |                             |
| Species Not in Action Area              | Lobed star coral            |
| Critical Habitat No Critical Habitat    |                             |
| Species Not in Action Area              | Mountainous star coral      |
| Critical Habitat No Critical Habitat    |                             |
| Species Not in Action Area              | Knobby star coral           |
| Critical Habitat No Critical Habitat    |                             |
| Species Not in Action Area              | Rough cactus coral          |
| Critical Habitat No Critical Habitat    |                             |
| Species Not in Action Area              | Lamarck's sheet coral       |
| Critical Habitat No Critical Habitat    |                             |
| Species Not in Action Area              | Elliptical star coral       |
| Critical Habitat No Critical Habitat    | <u></u>                     |
| Species Not in Action Area              | North Atlantic right whales |
| Critical Habitat Not in Critical Habita | t                           |
| Species Not in Action Area              | Humpback whales             |
| Critical Habitat No Critical Habitat    |                             |
| Species Not in Action Area              | Blue whales                 |
| Critical Habitat No Critical Habitat    | <u></u>                     |
| Species Not in Action Area              | Fin whales                  |
| Critical Habitat No Critical Habitat    |                             |
| Species Not in Action Area              | Sei whales                  |
| Critical Habitat No Critical Habitat    |                             |
|   |                             |

### 2. Effects to Species

- i. Explain potential effects to each species checked above
- ii. Consider vessel traffic impacts, speed zones (if present), anchoring impacts, keel/propeller impacts
- iii. Noise impacts from construction (i.e., pile driving, blasting, etc.)

# Gulf Sturgeon

The proposed action was evaluated for impacts to Gulf sturgeon and their critical habitat. Gulf sturgeon impacts may occur from certain in-water activities including boat traffic associated with the placement of the pier's pilings and associated construction activity. Mortality due to boat collisions is rare, but can occur especially in shallow waters. However, Gulf sturgeon are mobile and will likely avoid any in-water project work area as a result of noise and activity. To avoid potential impacts to migrating Gulf sturgeon, the proposed construction activities may be scheduled to avoid the months of the years in which Gulf sturgeon are more likely to use estuarine areas and in-water construction guidelines from the Sea turtle and Smalltooth Sawfish Construction Conditions (NOAA, 2006) will be adhered to during in-water activity periods. As a result of the limited expected potential for project activity interaction with Gulf sturgeon and incorporation of the guidelines for in-water work, impacts to Gulf sturgeon are not likely be detectable or measurable so would be insignificant.

### Sea Turtles

The proposed action was evaluated for impacts to 5 threatened or endangered sea turtles and their critical habitat (Green, Loggerhead, Hawksbill, Leatherback, and Kemp's Ridley). The proposed project action area does not contain suitable nesting habitat for sea turtles; therefore no effects are anticipated to nesting sea turtles. However, in-water impacts to sea turtles using the proposed action area could occur. Based on nesting surveys, it is unlikely that Hawksbill, Green, or Kemp's Ridley sea turtles will occur within the project action area. Nesting surveys indicate minimal use of beaches on the Gulf of Mexico near the project area and foraging habitat within the project area is limited for the Loggerhead and Leatherback sea turtles; therefore, their occurrence within the project action area is likely to be rare.

Sea turtle impacts may occur from certain in-water activities including boat traffic. Mortality due to boat collisions is rare, but can occur especially in shallow waters. Potential impacts from operation of boats and barges associated with the fishing pier construction may be avoided by requiring compliance during all in-water activities with the Sea turtle and Smalltooth Sawfish Construction Conditions (NOAA, 2006).

Sea turtles are mobile and will likely avoid the area due to project activity and noise. Project components would be constructed relatively close to the shoreline and are therefore not expected to impede sea turtle migratory routes. In summary, impacts to these species, if any, would be short-term and minor. If any sea turtles are found to be present in the immediate project area during restoration activities, construction would be halted until species moves away from project area. The Sea Turtle and Smalltooth Sawfish Construction Conditions (NOAA, 2006) also include construction personnel education, use of "no wake/idle" speeds in proper locations, adhering to protection guidelines when a sea turtle is within 100 yards or activities, and reporting turtle injuries will be utilized to prevent and minimize impacts to sea turtles. As a result, of the consideration of the possible presence of sea turtles along with the limited scope of inwater work and adherence to relevant construction guidelines, adverse effects to sea turtles due to the proposed project are not likely to be detectable or measurable so would be insignificant.

### Smalltooth Sawfish

Encounter data indicate a resident population of Smalltooth sawfish exists only in southwest Florida. Only scattered individual encounters of species have occurred in areas north of Charlotte Harbor. In addition, most of the encounters reported from the Panhandle between 2001 and 2006 were associated with sandy beaches or in deeper water. Due to the lack of suitable habitat at the proposed location and extremely rare occurrence of Smalltooth sawfish in the project area, exposure to the proposed project is unlikely. In addition, adverse effects due to the proposed project are not likely to be detectable or measurable due to the proposed implementation of NMFS's Sea Turtle and Smalltooth Sawfish Construction Conditions (NOAA, 2006). In addition, Smalltooth sawfish are mobile and will likely avoid any in-water project work area as a result of noise and activity. Therefore, effects to Smalltooth sawfish due to the proposed project would be insignificant.

### ii.

No change in vessel traffic is expected outside of the construction period. Guidelines for in-water work address the operation of boats and equipment to reduce the potential for adverse species impacts. iii.

Noise will increase temporarily as a result of construction. However, use of water jetting and vibratory hammers to place the pilings will minimize potential adverse impacts associated with the noise from construction.

### 3. Effects to Critical Habitat:

- i. Identify which essential feature(s) are present, if they will be impacted, and how they will be impacted
   ii. Size of area affected (square footage) Mangroves (linear footage of shoreline)
   iii. How will the habitat be changed/altered as a result of the action

i. N/A - the project will not occur within any identified critical habitat areas for the identified species.

Revised on: May 16, 2013





Conceptual design and initial proposed location for the proposed Oak Shore Drive Pier.